

DEPARTMENT OF PLANNING AND COMMUNITY DEVELOPMENT

1010 10TH Street, Suite 3400, Modesto, CA 95354 Planning Phone: (209) 525-6330 Fax: (209) 525-5911 Building Phone: (209) 525-6557 Fax: (209) 525-7759

Referral Early Consultation

Date: December 7, 2023

To: Distribution List (See Attachment A)

From: Kristy Doud, Deputy Director of Planning

Planning and Community Development

Subject: USE PERMIT APPLICATION NO. PLN2023-0134 – LUCKY STAR LOGISTICS,

INC.

Respond By: December 22, 2023

****PLEASE REVIEW REFERRAL PROCESS POLICY****

The Stanislaus County Department of Planning and Community Development is soliciting comments from responsible agencies under the Early Consultation process to determine: a) whether or not the project is subject to CEQA and b) if specific conditions should be placed upon project approval.

Therefore, please contact this office by the response date if you have any comments pertaining to the proposal. Comments made identifying potential impacts should be as specific as possible and should be based on supporting data (e.g., traffic counts, expected pollutant levels, etc.). Your comments should emphasize potential impacts in areas which your agency has expertise and/or jurisdictional responsibilities.

These comments will assist our Department in preparing a staff report to present to the Planning Commission. Those reports will contain our recommendations for approval or denial. They will also contain recommended conditions to be required should the project be approved. Therefore, please list any conditions that you wish to have included for presentation to the Commission as well as any other comments you may have. Please return all comments and/or conditions as soon as possible or no later than the response date referenced above.

Thank you for your cooperation. Please call (209) 525-6330 if you have any questions.

Applicant: Rajinder Bhullar, Lucky Star Logistics, Inc.

Project Location: 1005 E Greenway Avenue, south of Highway 99, between Lander and Golf

Roads, in the Turlock area.

APN: 044-028-011

Williamson Act

Contract: N/A

General Plan: Agriculture

Current Zoning: General Agriculture (A-2-10)

Project Description: Request to permit an existing truck parking operation on a 1.5-acre portion of a 10.3± acre parcel, in the General Agriculture (A-2-10) zoning district. The truck parking operation will include up to 12 truck-tractors and up to 24 trailers, all owned by the applicant. Proposed hours of operation are 8:00 am to 5:00 pm seven days a week. The trucks will transport general dry freight, such as seeds, sweet potatoes, and hay. No supply deliveries, loading, or unloading will occur as part of the project. Routine maintenance such as tire changes will be performed on-site. Up to eight employees will park passenger vehicles on-site while out on long-haul assignments. No structures will be built as part of the project. The existing 1,920± square-foot detached shop will provide restroom facilities for the employees. The trucks will utilize County-

maintained E Greenway Road to access the parking area via a gravel driveway. Storm drainage will be maintained on-site via a storm drainage basin. The site is developed with a single-family dwelling and a detached shop, garage, and shed. The site is served by a private well and a private septic system. The site has two driveways; one paved driveway which provides access to the single-family dwelling which is lined with four-foot-tall chain link fencing and shrubs, and a second driveway which is graveled and provides access for the trucks and is lined with redwood trees. This use permit was submitted in response to an active Code Enforcement case for truck parking (CE 23-0452).

Full document with attachments available for viewing at: http://www.stancounty.com/planning/pl/act-projects.shtm



DEPARTMENT OF PLANNING AND COMMUNITY DEVELOPMENT

USE PERMIT APPLICATION NO. PLN2023-0134 – LUCKY STAR LOGISTICS, INC.

Attachment A

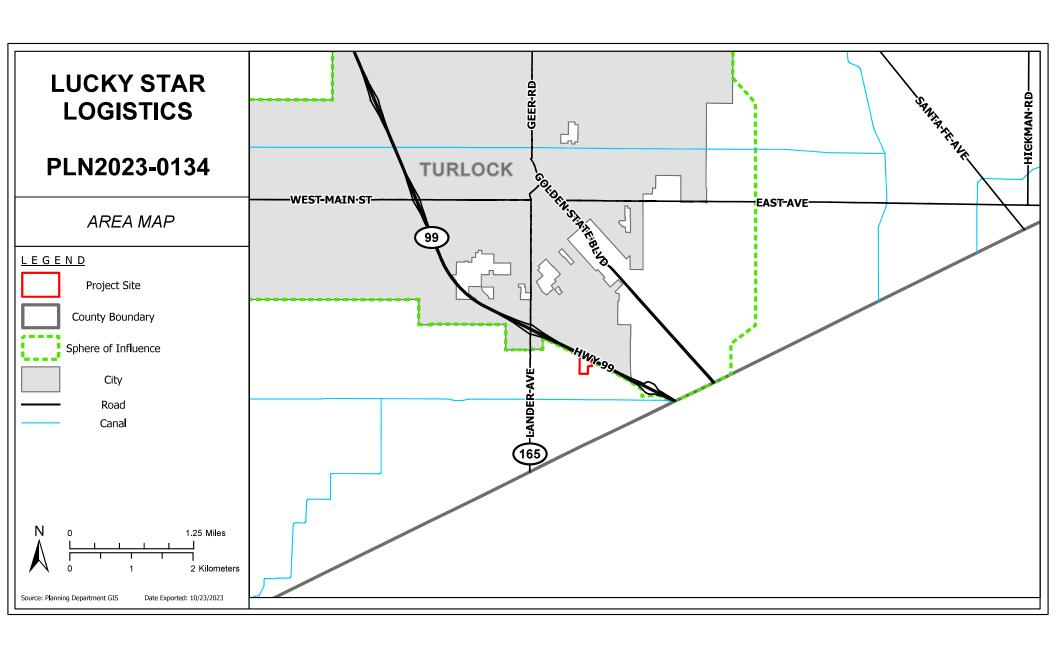
Distribution List

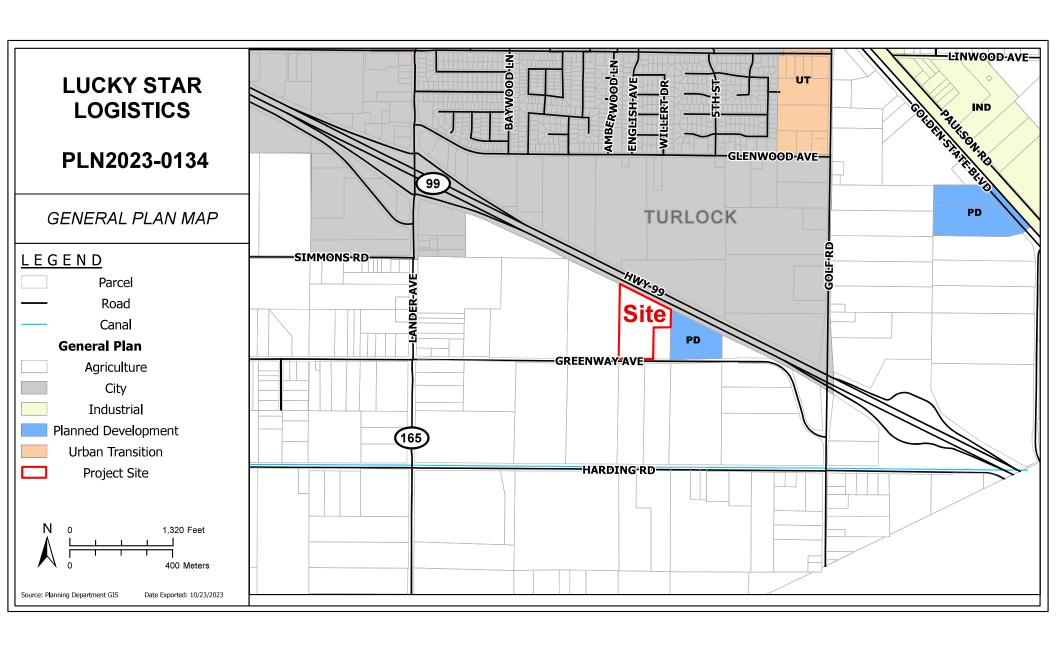
Distri	bution List		
	CA DEPT OF CONSERVATION Land Resources / Mine Reclamation		STAN CO ALUC
Х	CA DEPT OF FISH & WILDLIFE		STAN CO ANIMAL SERVICES
	CA DEPT OF FORESTRY (CAL FIRE)	Х	STAN CO BUILDING PERMITS DIVISION
Х	CA DEPT OF TRANSPORTATION DIST 10	Х	STAN CO CEO
Χ	CA OPR STATE CLEARINGHOUSE		STAN CO CSA
Х	CA RWQCB CENTRAL VALLEY REGION	Х	STAN CO DER
	CA STATE LANDS COMMISSION		STAN CO ERC
	CEMETERY DISTRICT	Х	STAN CO FARM BUREAU
	CENTRAL VALLEY FLOOD PROTECTION	Х	STAN CO HAZARDOUS MATERIALS
Х	CITY OF: TURLOCK		STAN CO PARKS & RECREATION
	COMMUNITY SERVICES DIST:	Х	STAN CO PUBLIC WORKS
Х	COOPERATIVE EXTENSION		STAN CO RISK MANAGEMENT
	COUNTY OF:	Х	STAN CO SHERIFF
Х	DER GROUNDWATER RESOURCES DIVISION	Х	STAN CO SUPERVISOR DIST # 2: CHIESA
Χ	FIRE PROTECTION DIST: KEYES	Х	STAN COUNTY COUNSEL
Х	GSA: WEST TURLOCK SUBBASIN		StanCOG
	HOSPITAL DIST:	Х	STANISLAUS FIRE PREVENTION BUREAU
Χ	IRRIGATION DIST: TID	Х	STANISLAUS LAFCO
Х	MOSQUITO DIST: TURLOCK	Х	STATE OF CA SWRCB DIVISION OF DRINKING WATER DIST. 10
Х	STANISLAUS COUNTY EMERGENCY MEDICAL SERVICES		SURROUNDING LANDOWNERS
Х	MUNICIPAL ADVISORY COUNCIL: KEYES		INTERESTED PARTIES
Χ	PACIFIC GAS & ELECTRIC	Х	TELEPHONE COMPANY: AT&T
	POSTMASTER:		TRIBAL CONTACTS (CA Government Code §65352.3)
Х	RAILROAD: UNION PACIFIC		US ARMY CORPS OF ENGINEERS
Х	SAN JOAQUIN VALLEY APCD	Х	US FISH & WILDLIFE
Х	SCHOOL DIST 1: KEYES UNION SCHOOL DISTRICT		US MILITARY (SB 1462) (7 agencies)
Х	SCHOOL DIST 2: TURLOCK UNIFIED		USDA NRCS
	WORKFORCE DEVELOPMENT		
Х	STAN CO AG COMMISSIONER		
	TUOLUMNE RIVER TRUST		
		_	

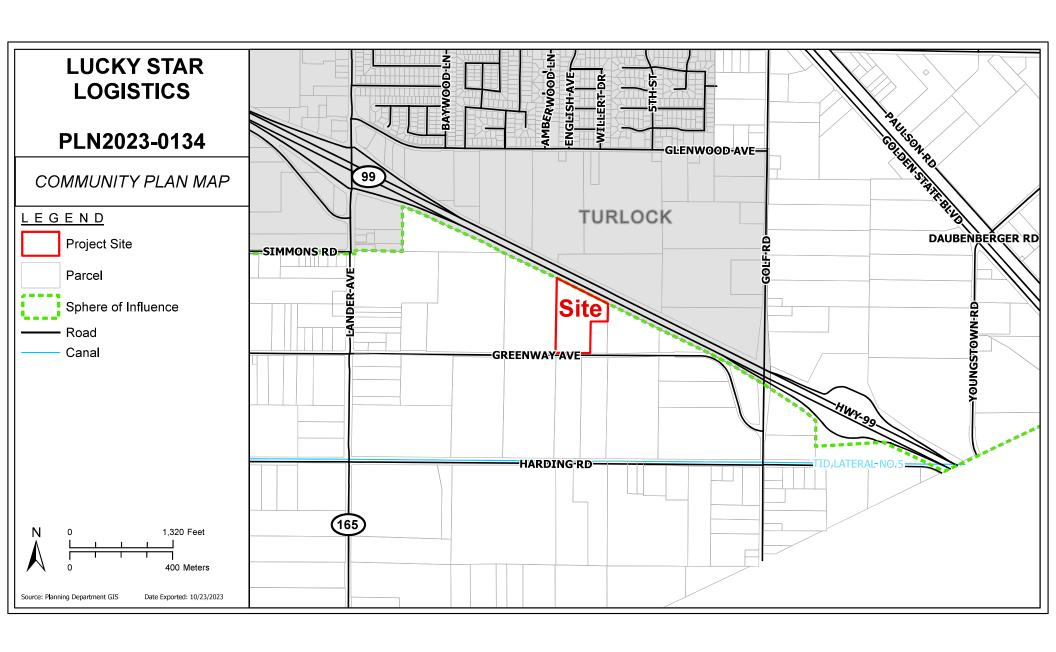
STANISLAUS COUNTY CEQA REFERRAL RESPONSE FORM

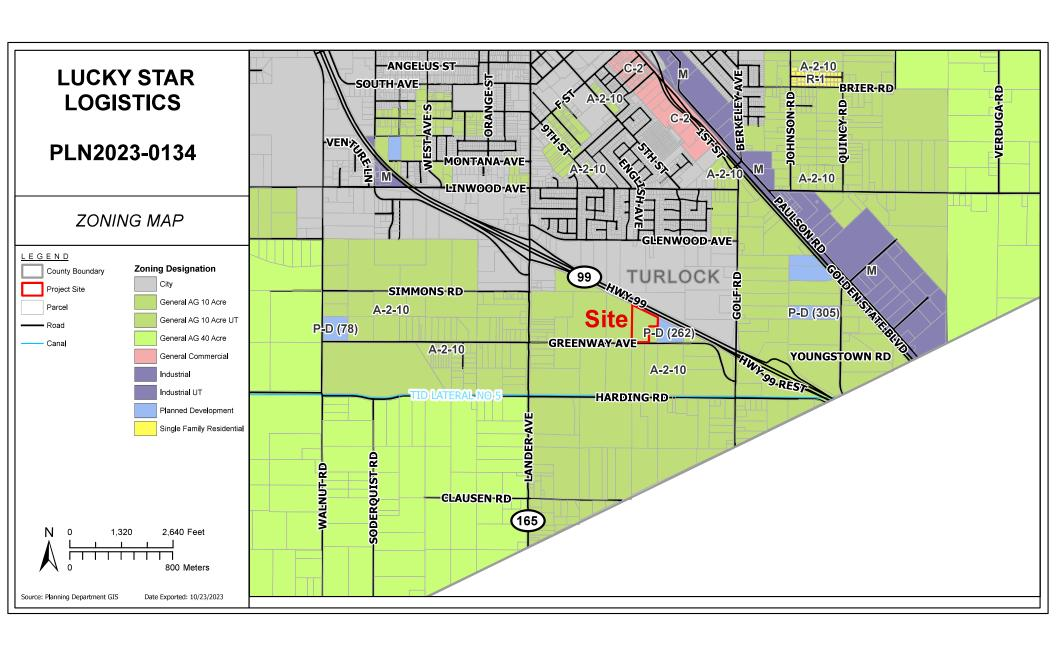
TO:

TO:	1010 10 th Street,	anislaus County Planning & Community Development 10 10 th Street, Suite 3400 odesto, CA 95354				
FROM:						
SUBJECT:	USE PERMIT API	PLICATION NO. PLN2023-013	2023-0134 – LUCKY STAR LOGISTICS,			
Based on this project:	s agency's particul	ar field(s) of expertise, it is o	ur position the above-described			
		gnificant effect on the environm ficant effect on the environmen				
		s which support our determinat tc.) – (attach additional sheet if	ion (e.g., traffic general, carrying necessary)			
Listed below a	E WHEN THE MIT		sted impacts: PLEASE BE SURE IEEDS TO BE IMPLEMENTED A BUILDING PERMIT, ETC.):			
	ır agency has the fo	ollowing comments (attach add	itional sheets if necessary).			
Response pre	epared by:					
Name		Title	Date			







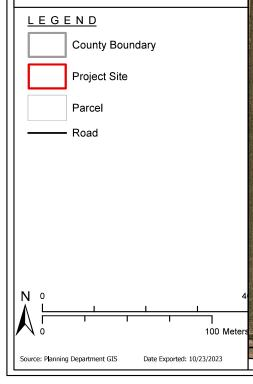


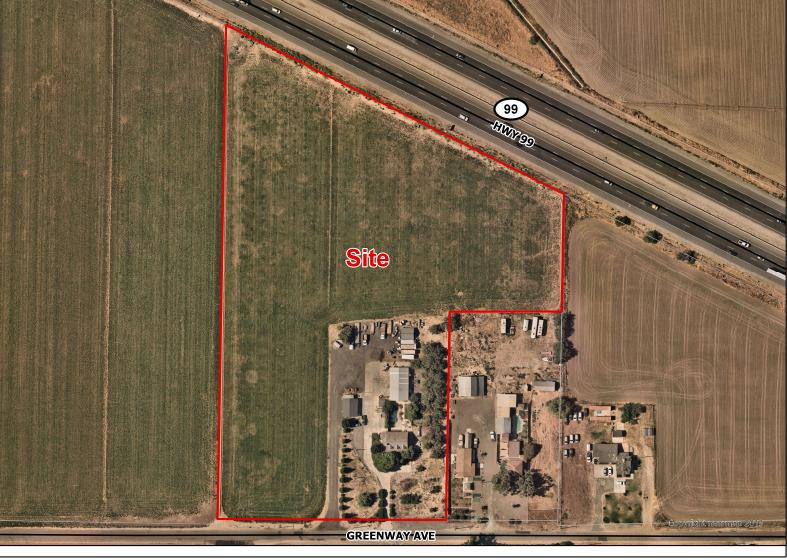


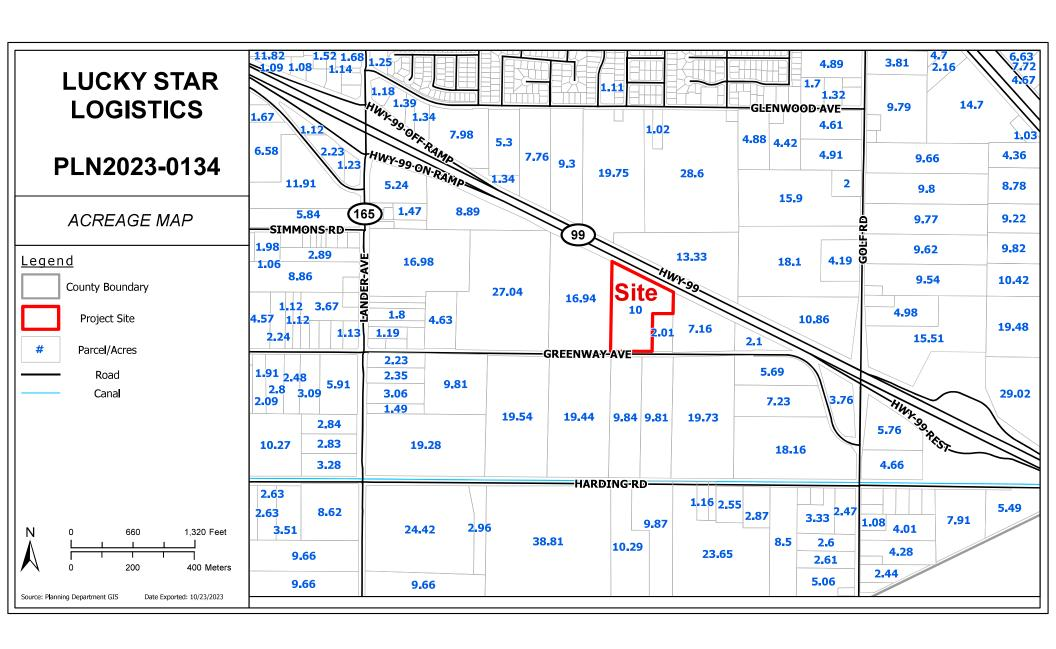
LUCKY STAR LOGISTICS

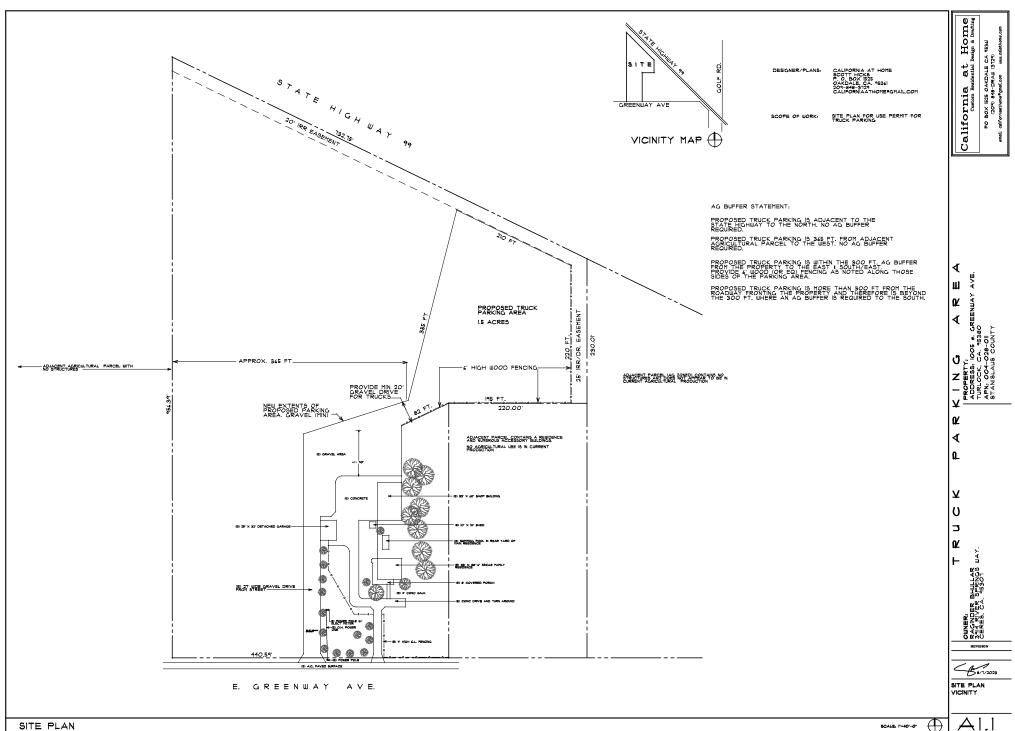
PLN2023-0134

AERIAL SITE MAP









SCALE: 1'=40'-0"



DEPARTMENT OF PLANNING AND COMMUNITY DEVELOPMENT

1010 10TH Street, Suite 3400, Modesto, CA 95354 Planning Phone: (209) 525-6330 Fax: (209) 525-5911 Building Phone: (209) 525-6557 Fax: (209) 525-7759

Form Available Online: http://www.stancounty.com/planning/applications.shtm

APPLICATION QUESTIONNAIRE

	Please Check all applicable boxes PLANNING STAFF USE ONLY:							
APPI	LICATION FOR:	Application No(s): UP PLN 2023-0134						
Staff i	s available to assist you with determ	Date: 10/20/23						
		S 26 T 5 R 10						
	General Plan Amendment	☐ Subdi	vision Map	GP Designation: Agriculture				
	Rezone	☐ Parce	I Мар	Zoning: A-2-10				
×	Use Permit	_		Fee: \$5559 .00				
		•	Exception	Receipt No				
	Variance	☐ Willia	mson Act Cancellation	Received By: KA				
	Historic Site Permit	☐ Other		Notes:				
and appli be n mee nece all th	In order for your application to be considered COMPLETE, please answer all applicable questions on the following pages, and provide all applicable information listed on the checklist on pages i – v. Under State law, upon receipt of this application, staff has 30 days to determine if the application is complete. We typically do not take the full 30 days. It may be necessary for you to provide additional information and/or meet with staff to discuss the application. Pre-application meetings are not required, but are highly recommended. An incomplete application will be placed on hold until all the necessary information is provided to the satisfaction of the requesting agency. An application will not be accepted without all the information identified on the checklist.							
Plea we c		30 to discus	s any questions you may hav	e. Staff will attempt to help you in any way				
	an.		s any questions you may hav					
PRO impraddi	DJECT DESCRIPTION: rovements, proposed uses or betional sheets as necessary) ase note: A detailed project	(Describe to usiness, ope	ne project in detail, including rating hours, number of emplants is essential to the reviews.	g physical features of the site, proposed oyees, anticipated customers, etc. – Attach				
PRO impraddi *Ple apprinto "Fin so t	DJECT DESCRIPTION: Tovements, proposed uses or be tional sheets as necessary) ase note: A detailed project prove a project, the Planning or mation available to be able to the dings". It is your responsible that staff can recommend that	(Describe to usiness, open commission on make very ility as an apart the Commission on the Commission of the Commission	ne project in detail, including rating hours, number of employed in the sessential to the review of a specific statements about a pplicant to provide enough mission or the Board make an be used as a guide for pro-	g physical features of the site, proposed oyees, anticipated customers, etc. – Attach ing process of this request. In order to rs must decide whether there is enough the project. These statements are called information about the proposed project, the required Findings. Specific project reparing your project description. (If you				
PRO impraddi *Ple apprinfo "Finiso to Finisare	PROJECT DESCRIPTION: rovements, proposed uses or betional sheets as necessary) ase note: A detailed project rove a project, the Planning or rmation available to be able to dings". It is your responsibilities that staff can recommend that dings are shown on pages 17	(Describe to usiness, open commission on make very ility as an apart the Commission on the Commission of the Commission	ne project in detail, including rating hours, number of employed in the sessential to the review of a specific statements about a pplicant to provide enough mission or the Board make an be used as a guide for pro-	g physical features of the site, proposed oyees, anticipated customers, etc. – Attach ing process of this request. In order to rs must decide whether there is enough the project. These statements are called information about the proposed project, the required Findings. Specific project reparing your project description. (If you				
PRO impraddi *Ple apprinfo "Finiso to Finisare	PROJECT DESCRIPTION: rovements, proposed uses or betional sheets as necessary) ase note: A detailed project rove a project, the Planning or a dings". It is your responsibility that staff can recommend that staff can recommend that applying for a Variance or Exceptions.	(Describe to usiness, open commission on make very ility as an apart the Commission on the Commission of the Commission	ne project in detail, including rating hours, number of employed in the sessential to the review of a specific statements about a pplicant to provide enough mission or the Board make an be used as a guide for pro-	g physical features of the site, proposed oyees, anticipated customers, etc. – Attach ing process of this request. In order to rs must decide whether there is enough the project. These statements are called information about the proposed project, the required Findings. Specific project reparing your project description. (If you				
PRO impraddi *Ple apprinfo "Finiso to Finisare	PROJECT DESCRIPTION: rovements, proposed uses or betional sheets as necessary) ase note: A detailed project rove a project, the Planning or a dings". It is your responsibility that staff can recommend that staff can recommend that applying for a Variance or Exceptions.	(Describe to usiness, open commission on make very ility as an apart the Commission on the Commission of the Commission	ne project in detail, including rating hours, number of employed in the sessential to the review of a specific statements about a pplicant to provide enough mission or the Board make an be used as a guide for pro-	g physical features of the site, proposed oyees, anticipated customers, etc. – Attach ing process of this request. In order to rs must decide whether there is enough the project. These statements are called information about the proposed project, the required Findings. Specific project reparing your project description. (If you				
PRO impraddi *Ple apprinfo "Finiso to Finisare	PROJECT DESCRIPTION: rovements, proposed uses or betional sheets as necessary) ase note: A detailed project rove a project, the Planning or a dings". It is your responsibility that staff can recommend that staff can recommend that applying for a Variance or Exceptions.	(Describe to usiness, open commission on make very ility as an apart the Commission on the Commission of the Commission	ne project in detail, including rating hours, number of employed in the sessential to the review of a specific statements about a pplicant to provide enough mission or the Board make an be used as a guide for pro-	g physical features of the site, proposed oyees, anticipated customers, etc. – Attach ing process of this request. In order to rs must decide whether there is enough the project. These statements are called information about the proposed project, the required Findings. Specific project reparing your project description. (If you				

PROJECT SITE INFORMATION

Complete and accurate information saves time and is vital to project review and assessment. Please complete each section entirely. If a question is not applicable to your project, please indicated this to show that each question has been carefully considered. Contact the Planning & Community Development Department Staff, 1010 10th Street – 3rd Floor, (209) 525-6330, if you have any questions. Pre-application meetings are highly recommended.

ASSESSOR'S PARCEL	. NUMBER(S)	: Book)44	_ Page	028	Parcel	011
Additional parcel numbers: Project Site Address or Physical Location:	1005 E. Gred	1005 E. Greenway Avenue Turlock, CA 95380						
Property Area:	Acres:	10	or	Square	feet:	435,600		
Current and Previous Land U	lse: (Explain exi	sting and	l previou	s land use	e(s) of site	e for the last to	en years)	
Cropland farming, Alfalfa, e	etc.	_						
List any known previous p project name, type of project, an None			nis site,	such as	a Use Po	ermit, Parcel	Map, etc.:	(Please identify
Existing General Plan & Zo	ning: General	AG 10 A	cre (A-2	2-10)				
Proposed General Plan & Z (if applicable)	Coning: Same a	s existin	g					
ADJACENT LAND US direction of the project site)	E: (Describe a	djacent I	and use	s within 1	1,320 fee	t (1/4 mile) a	and/or two pa	arcels in each
East: HWY 99 Golf rd ov	erpass, Homes	with lar	nd, row	crops, tru	ıck parki	ng site by go	olf rd overpa	SS.
West: Turlock Airpark, row	crop farming, sin	igle famil	y resider	nce, Truck	Parking,	landscaping :	supply store.	
North: HWY 99, Morgan F	Ranch Master p	lan prop	perties o	urrently i	n row cr	ops, Single f	amily housir	ng.
South: Single family house	ing on AG land	, farms t	hat are	in row cro	ops or al	mond trees.		
WILLIAMSON ACT CO								- -
Yes □ No 🗵	Is the proper Contract Nu							
	If yes, has a	Notice o	f Non-Re	enewal be	en filed?			
	Date Filed:							

Yes No [☑ Do you	propose to cancel any po	rtion of the Contr	act?	
Yes □ No □		ere any agriculture, conse the project site. (Such ea			
	If yes,	please list and provide a r	ecorded copy:		
SITE CHARA	CTERISTICS: (Ch	eck one or more)	Flat 🗷 F	Rolling	Steep
VEGETATIO	N: What kind of plants	are growing on your prop	erty? (Check one	e or more)	
Field crops	Orchard \square	Pasture/Grassla	nd 🗆 s	Scattered trees	
Shrubs \square	Woodland E	River/Riparian		Other \square	
Explain Other:					
Yes 🔲 No 🛚		o remove any trees? (If y e information regarding transp			planned for removal on plot
GRADING:					
Yes 🗵 No		to do any grading? (If y se show areas to be graded o			
STREAMS, L	AKES, & PONDS:				
Yes 🔲 No	Are there any on plot plan)	streams, lakes, ponds or	other watercours	ses on the prop	perty? (If yes, please show
Yes 🗆 No		ct change any drainage p			- provide additional sheet if
Yes □ No	Are there any	gullies or areas of soil ero	sion? (If yes, plea	se show on plot	plan)
Yes No	low lying area	s, seeps, springs, streams	, creeks, river ba	nks, or other ar	s, ditches, gullies, ponds, rea on the site that carries show areas to be graded on
					btain authorization from Department of Fish and

STRUC	TUR	ES:						
Yes 🗵	No		Are there structures property lines and oth			on plot plan.	Show a relat	ionship to
Yes 🗆	No	X	Will structures be mo	ved or demolishe	ed? (If yes, indicate on	plot plan.)		
Yes 🛚	No	X	Do you plan to build r	new structures?	(If yes, show location a	nd size on plot p	olan.)	
Yes 🗆	No	X	Are there buildings o size on plot plan.)					ocation and
PROJE	CT S	SITE CO	VERAGE:					
Existing E	Buildir	ng Cover	age: <u>1,937</u>	Sq. Ft.	Landscap	ed Area:		Sq. Ft.
Proposed	l Build	ding Cove	erage: 0	Sq. Ft.	Paved Su	rface Area:	65,340 +/-	Sq. Ft.
Building I	heigh	t in feet (I	ch building: <u>►</u>	to highest point): (Provide additional s	heets if necessa	ary)NA	
			enances, excluding buetc.): (Provide additional			ghest point (i.e	e., antennas, r	nechanical
Proposed material to	be u	sed)	erial for parking area	•	_	control measu	res if non-asph	alt/concrete
			RIGATION FACIL	ITIES:				
Yes 🗵	No		Are there existing puyes, show location and		lities on the site? Inc	cludes telepho	one, power, wa	ter, etc. (If
Who pro	vides,	, or will p	rovide the following se	rvices to the prop	perty?			
Electrica	l:		TID		Sewer*:		Septic	
Telephor	ne:		AT&T	 	Gas/Propane:	lı	ndependent	
Water**:			Private Well		Irrigation:		TID	

Please Note: A "will serve" letter is required if the water source is a City, Irrigation District, Water District, etc., and the water purveyor may be required to provide verification through an Urban Water Management Plan that an adequate water supply exists to service your proposed development. Will any special or unique sewage wastes be generated by this development other than that normally associated with resident or employee restrooms? Industrial, chemical, manufacturing, animal wastes? (Please describe:) No Please Note: Should any waste be generated by the proposed project other than that normally associated with a single family residence, it is likely that Waste Discharge Requirements will be required by the Regional Water Quality Control Board. Detailed descriptions of quantities, quality, treatment, and disposal may be required. Yes No 🗵 Are there existing irrigation, telephone, or power company easements on the property? (If yes, show location and size on plot plan.) Yes No 🗵 Do the existing utilities, including irrigation facilities, need to be moved? (If yes, show location and size on plot plan.) Yes 🔲 No 🗵 Does the project require extension of utilities? (If yes, show location and size on plot plan.) AFFORDABLE HOUSING/SENIOR: Yes No 🗵 Will the project include affordable or senior housing provisions? (If yes, please explain) **RESIDENTIAL PROJECTS: (Please complete if applicable – Attach additional sheets if necessary) Total No. Lots:_____ Total Dwelling Units:____ Total Acreage:____ Gross Density per Acre: Net Density per Acre: _____ Sinale Two Family Multi-Family Multi-Family Condominium/ (complete if applicable) Family Duplex Apartments Townhouse Number of Units: Acreage: COMMERCIAL, INDUSTRIAL, MANUFACTURING, RETAIL, USE PERMIT, OR OTHER **PROJECTS:** (Please complete if applicable – Attach additional sheets if necessary) Square footage of each existing or proposed building(s): Existing Single Family Residence 1,937sqft Storage garage 1 approx 1,500+/- sqft, storage garage 2 approx 1,200 sqft. Type of use(s): Residence and Agricultural use.

*Please Note: A "will serve" letter is required if the sewer service will be provided by City, Sanitary District,

Community Services District, etc.

Days and hours of operation: 7 days a week 8am-6pm	
Seasonal operation (i.e., packing shed, huller, etc.) months a	nd hours of operation: NA
Occupancy/capacity of building: Existing single family residence	e for up to 6 people
Number of employees: (Maximum Shift):4	(Minimum Shift):
Nama	time:
Estimated number of truck deliveries/loadings per day:	No loading/ unloading on site
Estimated hours of truck deliveries/loadings per day:	No loading/ unloading on site
Estimated percentage of traffic to be generated by trucks: _	15%
Estimated number of railroad deliveries/loadings per day:	Not Applicable
Square footage of: Office area: 350+/- sqft in SFR	Warehouse area:
Sales area:	Storage area:
Loading area:	Manufacturing area:
Other: (explain type of area) Restroom (Half bath	in SFR)
Yes No Will the proposed use involve toxic of	or hazardous materials or waste? (Please explain)
	
ROAD AND ACCESS INFORMATION:	
What County road(s) will provide the project's main access? Stanislaus County road Greenway Ave	(Please show all existing and proposed driveways on the plot plan)

Yes		No	X	Are there private or public road or access easements on the property now? (If yes, show location and size on plot plan)
Yes		No	X	Do you require a private road or easement to access the property? (If yes, show location and size on plot plan)
Yes	X	No		Do you require security gates and fencing on the access? (If yes, show location and size on plot plan)
appı	oval	of ar	n Ехсер	that do not front on a County-maintained road or require special access may require tion to the Subdivision Ordinance. Please contact staff to determine if an exception is the necessary Findings.
STO	ORM	DR	AINAG	E:
How	will y	our p	oroject h	andle storm water runoff? (Check one) Drainage Basin Direct Discharge Direct Discharge
	Other	: (ple	ease exp	olain)
lf dir	ect di	ischa	rge is pr	roposed, what specific waterway are you proposing to discharge to?
Wate with ERC	er Qu you DSIC	rality rapp ON C	Contro	
				by be required to obtain an NPDES Storm Water Permit from the Regional Water Quality repare a Storm Water Pollution Prevention Plan.
ADI	DITI	ONA	L INF	ORMATION:
				to provide any other information you feel is appropriate for the County to consider during review of ech extra sheets if necessary)

SUPPLEMENTAL CHECKLIST FOR TRACTOR-TRAILER PARKING

Does the property owner live on the property? X Yes No
PRODUCTS BEING HAULED:
 ✓ Dry Goods / Freight Gasoline / Propane Hazardous Materials _ Refrigerated Goods Produce Livestock / Animals _ Other
Specify types of materials and products being hauled: only general dry goods are being transporated Furniture, almonds, dry food, and household goods. All goods are dry and non-hazard.
ON-SITE TRUCK-TRACTOR AND TRAILER INFORMATION:
Number of truck-tractors (please list): 12
Number of trailers (please list): 15
Number of truck-tractors and trailers owned by property owner (please list make & model): Please see the attachment.
Number of truck-tractors and trailers not owned by property owner (please list make & model): N/A
SITE IMPROVEMENTS:
Total size of parking area: 1.5 Acres
Proposed surface material for parking area: GRAVEL
Size of office (if applicable, please show location on site plan):
OPERATIONS:
Operating hours and season: 8am to 5pm
ADDITIONAL NOTES (attach additional sheets as necessary):