



1010 10TH Street, Suite 3400, Modesto, CA 95354 Planning Phone: (209) 525-6330 Fax: (209) 525-5911 Building Phone: (209) 525-6557 Fax: (209) 525-7759

Referral Early Consultation

Date: October 27, 2023

To: Distribution List (See Attachment A)

From: Emily DeAnda, Assistant Planner

Planning and Community Development

Subject: STAFF APPROVAL APPLICATION NO. PLN2022-0142 – ZANDY

INVESTMENTS, LLC

Respond By: November 13, 2023

****PLEASE REVIEW REFERRAL PROCESS POLICY****

The Stanislaus County Department of Planning and Community Development is soliciting comments from responsible agencies under the Early Consultation process to determine: a) whether or not the project is subject to CEQA and b) if specific conditions should be placed upon project approval.

Therefore, please contact this office by the response date if you have any comments pertaining to the proposal. Comments made identifying potential impacts should be as specific as possible and should be based on supporting data (e.g., traffic counts, expected pollutant levels, etc.). Your comments should emphasize potential impacts in areas which your agency has expertise and/or jurisdictional responsibilities.

These comments will assist our Department in preparing the conditions for a Staff Approval. Therefore, please list any conditions that you wish to have included as well as any other comments you may have. Please return all comments and/or conditions as soon as possible or no later than the response date referenced above.

Thank you for your cooperation. Please call (209) 525-6330 if you have any questions.

Applicant: Zandy Investments, LLC

Project Location: 2800 Paulson Road, between Nowlin Court and the Stanislaus County and

Merced County border, in the Turlock area.

APN: 044-037-008

Williamson Act

Contract: N/A

General Plan: Industrial

Current Zoning: Industrial (M)

Project Description: Request to install a 189 kilo Watt (kW) ground mount solar panel system to supplement electrical power for an existing residential treatment facility and a single-family dwelling located on a 14.32± acre parcel in the Industrial (M) zoning district. The current parcel is divided between both Stanislaus and Merced Counties with 11.94± acres on the Stanislaus side and 3.36± acres on the Merced side. All of the proposed ground mount solar panels will be located within an area of the parcel that is located within Stanislaus County. The existing residential treatment facility will be powered by the solar panels located within Stanislaus County, and the single-family dwelling that will also receive power from the solar panels is located within Merced County. The existing treatment facility was permitted in 2015 (BLD2015-2070) and is served by a Public Water System, and private septic system. The site has access via Paulson Road, a Countymaintained road. (Full document with attachments available for viewing at:

http://www.stancounty.com/planning/pl/act-projects.shtm)



STAFF APPROVAL APPLICATION NO. PLN2022-0142 – ZANDY INVESTMENTS, LLC Attachment A

Distribution List

Х	CA DEPT OF TRANSPORTATION DIST 10	Х	STAN CO PUBLIC WORKS
Х	COUNTY OF: MERCED	Х	STAN CO BUILDING PERMITS DIVISION
Х	STAN CO DER	Х	FIRE DIST: TURLOCK RURAL

STANISLAUS COUNTY CEQA REFERRAL RESPONSE FORM

Stanislaus County Planning & Community Development

TO:

	1010 10 th Street, Suite 3400 Modesto, CA 95354						
FROM:							
SUBJECT:	STAFF APPROVAL INVESTMENTS, LLC	APPLICATION	NO.	PLN2022-0142	- ZANDY		
Based on th project:	nis agency's particular fiel	d(s) of expertise,	it is ou	r position the ab	ove described		
	Will not have a significaMay have a significant of No Comments.						
	v are specific impacts whic il types, air quality, etc.) – (neral, carrying		
Listed below TO INCLUD	vare possible mitigation m DE WHEN THE MITIGAT RECORDING A MAP, PRI	ION OR CONDIT	TON NE	EEDS TO BE IN	<i>IPLEMENTED</i>		
In addition, c	our agency has the followir	ng comments (attac	ch addit	ional sheets if ne	cessary).		
Response pi	repared by:						
Namo	e	Title			Date		

ZANDY INVESTMENTS LLC PLN2022-0142

AREA MAP

LEGEND

Project Site

Sphere of Influence

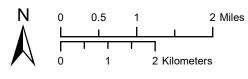
County Boundary

City

Road

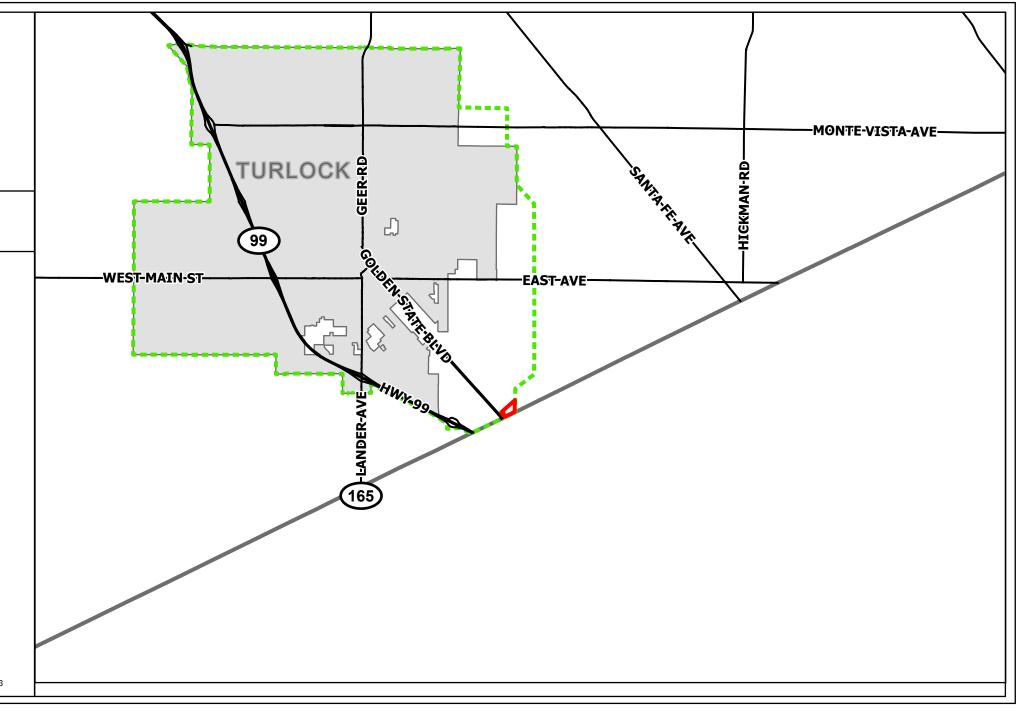
Rivers

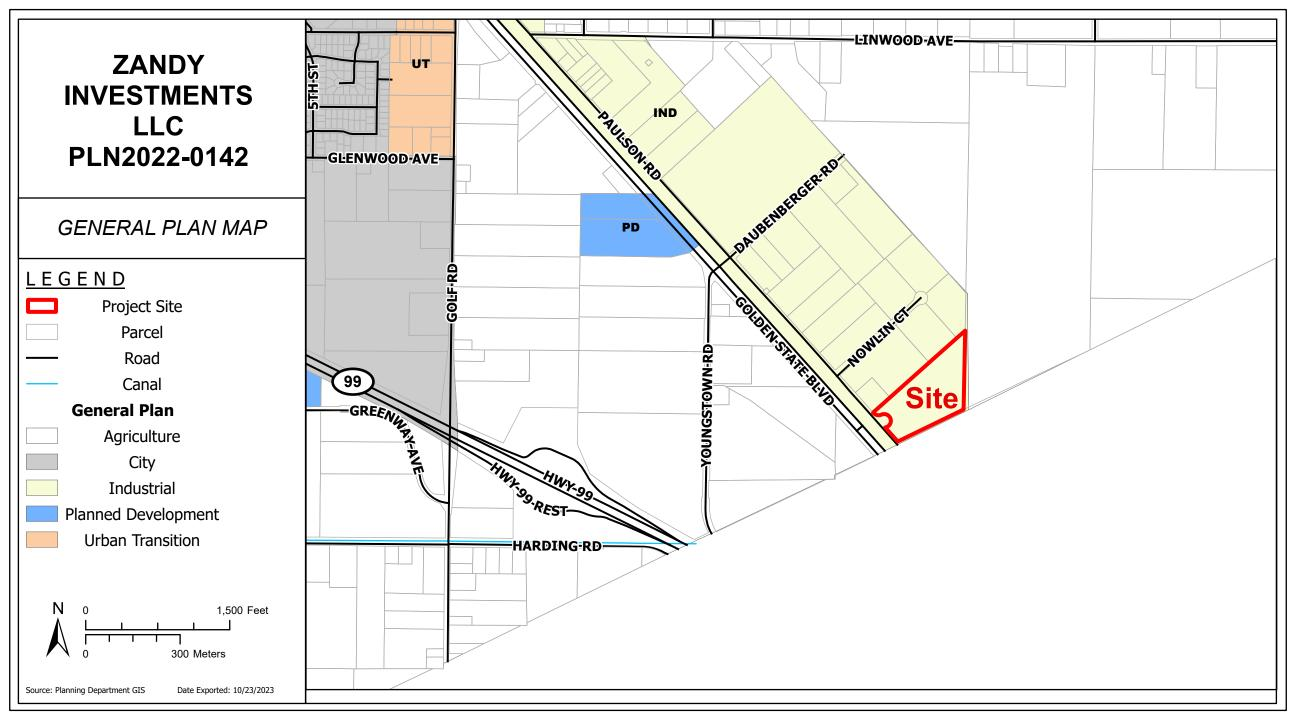
Tavers

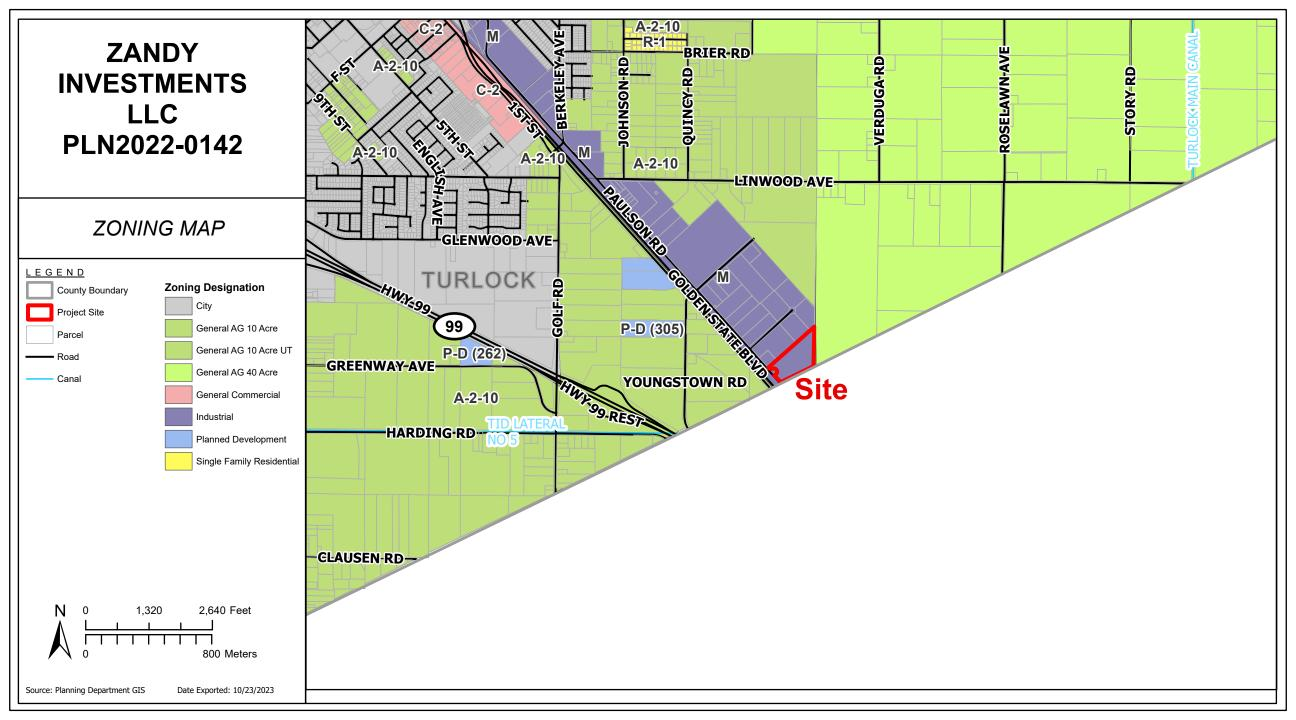


Source: Planning Department GIS

Date Exported: 10/23/2023







ZANDY INVESTMENTS LLC PLN2022-0142

AERIAL AREA MAP

LEGEND

County Boundary

Project Site

Parcel

. 4.00

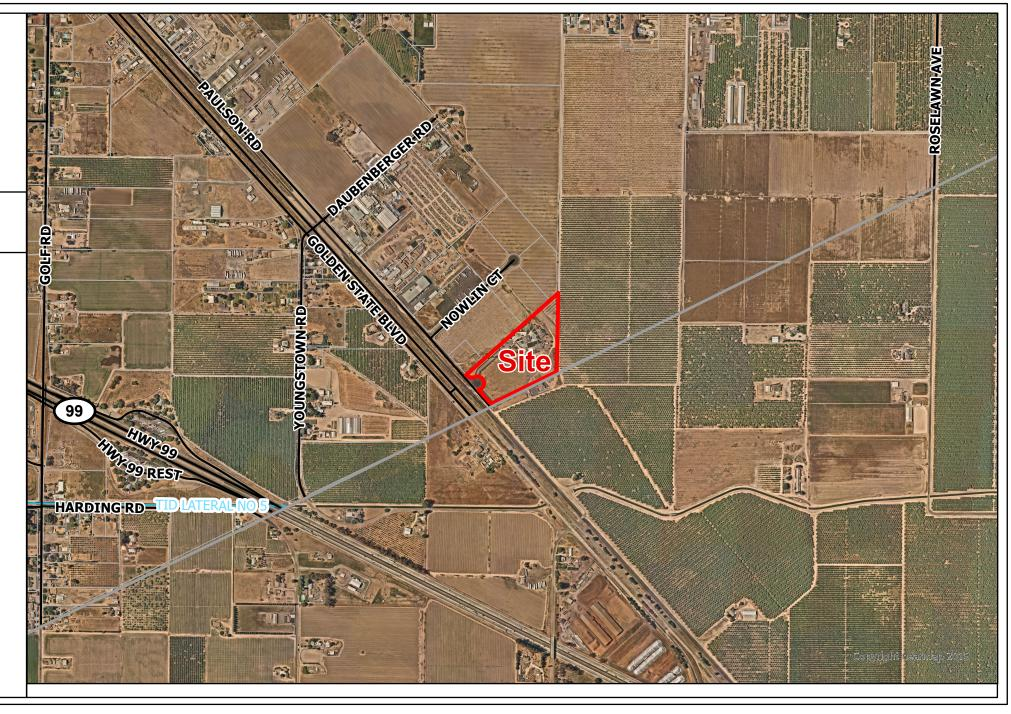
Road

- Canal



Source: Planning Department GIS

Date Exported: 10/23/2023



ZANDY INVESTMENTS LLC PLN2022-0142

AERIAL SITE MAP

LEGEND

County Boundary

Project Site

Parcel

----- Road

