# STANISLAUS COUNTY PLANNING COMMISSION

March 20, 2025

### STAFF REPORT

### **USE PERMIT APPLICATION NO. PLN2019-0075** MASROC FARMS

REQUEST:

TO LEGALIZE THE EXPANSION OF LEGAL NON-CONFORMING (LNC) ALMOND HULLING FACILITY BY PERMITTING SHELLING ACTIVITIES. CONSTRUCTION OF A 2,500 SQUARE-FOOT OFFICE AND BREAKROOM. CONVERSION OF A 5,400 SQUARE-FOOT AGRICULTURAL STORAGE BUILDING, AND EXPANSION OF OUTDOOR STORAGE, ON TWO PARCELS TOTALING 36.84± ACRES IN THE GENERAL AGRICULTURE (A-2-40) ZONING DISTRICT.

### **APPLICATION INFORMATION**

Applicant:	Dave Zwald, Masroc Farms
Property owner:	Scott Masellis, Douglas and Nicole Rocha
Agent:	George Petrulakis
Location:	616 and 610 North Hopper Road, on the
	southeast corner of North Hopper Road and
	Creekside Lane in the Modesto area

Section, Township, Range: 25-3-10 Supervisorial District: District 1 (Supervisor B. Condit) 009-016-024 and 009-016-025 Assessor's Parcel: Referrals:

See Exhibit I

**Environmental Review Referrals** Area of Parcel(s): 36.84± total acres

APN: 009-016-024: 4.64± acres APN: 009-016-025: 32.20± acres

Water Supply: Private Well

Sewage Disposal: Private Septic System

General Plan Designation: Agriculture Community Plan Designation: N/A

**Existing Zoning:** General Agriculture (A-2-40)

Sphere of Influence: N/A Williamson Act Contract No.: N/A

**Environmental Review:** Mitigated Negative Declaration

Present Land Use: Almond hulling and shelling facility, a singlefamily dwelling, accessory structures, and

almond orchard.

Rural ranchettes, residential and agricultural Surrounding Land Use:

accessory structures, and irrigated orchard in all directions; a horse boarding facility and Dry Creek to the north; and State Route 132 (Yosemite Boulevard) and the MID Main

Canal to the south.

### **RECOMMENDATION**

Staff recommends the Planning Commission approve this request based on the discussion below and on the whole of the record provided to the County. If the Planning Commission decides to approve this project, Exhibit A provides an overview of all the findings required for project approval, which includes use permit findings.

### PROJECT DESCRIPTION

The project is a request to legalize the expansion and permit additional modification to an existing legal nonconforming (LNC) almond hulling facility, currently operating on two parcels totaling 36.84± acres, in the General Agriculture (A-2-40) zoning district. The project parcels are identified as Assessor Parcel Numbers (APNs) 009-016-024 and 009-016-025. The facility was initially established in 1968 on APN 009-016-024, a 4.64± acre parcel, and became LNC due to the use being established prior to the requirement of a use permit, which went into effect when the parcel's zoning changed from Unclassified (A-1) to General Agriculture (A-2) in 1973.

As allowed by Stanislaus County Zoning Ordinance Section 21.80.080, Staff Approval Permits have been previously issued to modify the LNC facility, including Staff Approval (SA) No. 92-03 allowing for equipment and almond bin storage, and SA No. PLN2017-0036 allowing installation of photovoltaic solar panels to off-set the facility's energy usage; however, the facility has further expanded over the years in terms of increases in throughput, seasonal hours, months of operation, physical expansion in structures and outdoor storage areas, and accompanying vehicle trips, without the required land use permits. Due to the facility having physically and operationally expanded by more than 25% of the LNC use, a new use permit is required. While the project is LNC and the County's Zoning Ordinance contains provisions to allow a LNC use to expand via a new use permit, the proposed facility also meets the criteria of a Tier One use as allowed with a use permit in the General Agriculture (A-2) zoning district. Tier One uses, such as hulling, shelling, and storage of farm produce are uses closely related to production agriculture and considered to be necessary for a healthy agricultural economy.

This use permit application is a request for a Tier One use permit to legalize the expansion of the LNC facility by permitting the following features which have already incorporated into the facility operation without permits:

- the addition of shelling equipment and activities within the existing hulling building;
- the on-site fumigation of almonds;
- the conversion of the 5,400 square-foot personal storage structure to bobtail truck and related equipment storage;
- construction of a 2,500 square-foot office and breakroom;
- installation of an auger line; and
- expansion of the facility onto APN 009-016-025 by utilizing a 6-acre footprint of the 32.20± acre parcel for outside stockpiles of shells and hulls, bobtail trailer storage, and a stormwater retention basin.

The request also includes the expansion of the existing facility by proposing the following future improvements on APN 009-016-025:

- extension of the existing auger line; and
- removal of 2± acres of orchard to allow expansion of outside stockpile and storage areas.

The project includes outdoor almond bin storage, typically stacked along the northern, southern, and western edge of the huller facility's graveled footprint on APN 009-016-024. With the exception of a proposed extension to the existing auger, no new construction is proposed as part of this request; however, non-permitted structures and/or structures with a change in use will be subject to a condition of approval requiring the operator to obtain building permits.

Per the applicant, the historical operation included seven employees during peak season from August to December, and up to four part-time truck drivers. Historic operation included approximately 1,000 annual field run vehicle trips in 30-foot bobtail trucks, transporting up to three to 4.5 million meat pounds depending on annual crop size.

This request includes legalizing the facility's current peak and off-peak seasonal operation. During peak season, the facility operates with seven employees (four full-time and three part-time), 24 hours per-day, daily from mid-August to the end of November; however, equipment may be run into the off-season until February to complete that season's crop. Off-peak operation occurs from December to mid-August, Monday through Saturday, from 7:00 a.m. to 4:00 p.m., with two full-time employees. The precise start and end of peak seasonal operation is typically dictated by the almond harvest season, which varies annually depending on factors such as weather and disease. The facility currently processes between five to seven million meat pounds annually.

During the peak season, facility operations consist of trucks delivering field-run almonds (i.e. unhulled and unshelled almonds delivered directly from orchards in bob-tail trailers) to the site. Once delivered, the almonds are either stored in storage piles on APN: 009-016-025, or are unloaded directly into a pit which feeds into the pre-cleaning equipment within the 5,400 square-foot building labeled "existing huller" on the site plan (see Exhibit B – *Maps and Site Plan*). The almonds which are stored within piles are fumigated as needed, while the almonds that are diverted for pre-cleaning are removed of twigs, stones, dirt, and sticks and subsequently hulled. Hulled almonds may then be shelled in the same building, or be reserved as the outbound product. Shelled and in-shell outbound almonds are then placed in bins which are stored in the huller building for pick-up by processors. Hulls and shells are then transported via auger to outdoor storage piles on 009-016-025 which remain on-site for an approximately 15 week period during the off-season.

As with all hulling and shelling operations, there is a hull, shell, and hash biproduct which are often are sold to local dairies. Hash is the residual and fragmented pieces of almond meats that are naturally produced during the shelling process. Per the applicant, biproducts generated by the facility is rerun through the precleaning, grading, and sorting machinery to remove any twigs or stone that may remain before leaving the site. Pre-cleaning, grading, sorting, packaging, fumigation, sale and storage of hulls, shells, and hash as a biproduct are not considered new activities on-site. Moreover, the generation of these biproducts are considered incidental and accessory to hulling and shelling and warehousing activities. No processing (i.e. "value-adding"

activities such as roasting, toasting, flavoring, slicing, dicing, or otherwise combining with other ingredients), which is considered a Tier Two activity, of any kind takes place on-site.

Access to the facility is provided via a paved driveway onto County-maintained North Hopper Road. During peak season, vehicle trips are represented via the following: seven daily passenger vehicle trips occur by employees; 640 total truck trips occur for inbound almonds and outbound shelled and in-shell hulled almonds, consisting of 14 daily trips at most; and ten customer trips per week. In addition, from mid-August until February, 170 total truck trips occur for outbound shells, consisting of two truck trips daily. Over the course of a year, hulls are transported off-site as the operator is able to sell them, consisting of up to 200 annual truck trips total. In January and February, over the course of approximately one to two days, up to 85 trips occur for trash disposal. In addition to these vehicle trips, two daily employee trips occur during the off-season.

No pasteurization occurs on-site, nor is water used nor wastewater generated in on-site activities. Fumigation of tarped almond stockpiles occurs as needed, during years where navel orangeworm affects the local almond industry. Additionally, fumigation is permitted accessory and incidental to hulling operation as standard industry practice. The site is served by an existing on-site domestic well and septic tank. Stormwater runoff is handled by the existing on-site stormwater retention basin located on APN 009-016-025. Access to the facility occurs via a paved driveway onto North Hopper Road.

### SITE DESCRIPTION

The 36.84± acre project site consists of two adjoining parcels (APNs 009-016-024 and 009-016-025) located at 616 North Hopper Road, in the Modesto area. APN 009-016-024 is presently improved with: a 900 square-foot single-family dwelling and 500 square-foot detached garage; a 5,400 square-foot personal storage structure; a 2,150 square-foot barn; a 2,500 square-foot office and breakroom; a 2,100 square-foot agricultural storage structure; a 5,400 square-foot huller building; and two equipment sheds (3,150 and 6,670 square feet in size) that are permitted for equipment storage in conjunction with the hulling operation. A 10,000 gallon water tank for fire suppression, two bag houses (which have been installed to meet air quality requirements) are also located on this parcel.

APN 009-016-025 is improved with a 6-acre dirt area where stockpiles of almonds, hulls, and shells occur, a stormwater retention basin, a ground-mounted photovoltaic array system, and 24 acres of almond orchard which is irrigated with water from Modesto Irrigation District (MID). An auger which transports hulls from the huller building to the outdoor storage piles crosses the project parcels.

The project site is surrounded by rural ranchettes, residential and agricultural accessory structures, and irrigated orchard in all directions; a horse boarding facility and Dry Creek to the north; and State Route 132 (Yosemite Boulevard) and the MID Main Canal to the south. The facility is in an area that is predominantly zoned General Agriculture (A-2-40, 40 Acres Minimum) with a high concentration of ranchette parcels along North Hopper Road, Georgia Lane, and Creekside Lane which share singular access to State Route 132 (Yosemite Boulevard) via Hopper Road. Maps and site plans of the project can be viewed in Exhibit B.

### **ISSUES**

Since the application was received in 2019, eight individuals, including one realtor and seven residents/landowners of surrounding properties, have contacted County staff both by phone and letters expressing concerns about the proposed project with regards to noise, increased truck traffic and speeding issues, health risk from dust and fumigants, unpermitted expansion, incompatibility of the character of use with the surrounding neighborhood, and unpermitted discharge of water into the Modesto Irrigation District (MID) canal. Staff has worked with the applicant over the years to address these concerns, which included the preparation of noise analyses and health risk assessments, cessation of discharge of stormwater overflow into the MID canal, and through incorporating a higher degree of specificity into the operational parameters of the project description. Additionally, the applicant has increased frequency of maintenance of machinery on-site to reduce potential noise. The applicant's attempt to address these concerns have been incorporated into the mitigation measures incorporated into the project (see Exhibit E – *Amended Mitigation Monitoring and Reporting Program*).

Speaking to issues that neighbors feel have not been adequately addressed, two letters were submitted in response to the project's Initial Study referral, a checklist inventory pursuant to the California Environmental Quality Act (CEQA) identifying a project's environmental impacts (see Exhibit D – *Amended Initial Study, with Attachments*). These two letters were submitted by landowners and residents of 9161 Creekside Lane, located approximately two parcels to the northeast, and 548 North Hopper Road, located two parcels to the south and summarize complaints received over the course of the application review period (see Exhibit H – *Correspondence*).

The following discussion covers the concerns and issues that have been raised since the applicant's submittal of the use permit application and additional measures have been incorporated into the project to address aforementioned concerns:

### **Unpermitted Expansion**

As discussed in the *Project Description* section of this report, the almond hulling facility was initially established on APN 009-016-024 in 1968 and became an LNC use in 1973 when the property's zoning designation changed. Over the years, the facility has expanded without obtaining all required land use entitlements, building, or grading permits for the various operational and physical changes made to the facility. The subject application was submitted in response to a Code Enforcement investigation opened on the property in response to a complaint relating to noise, and an increase in months of operation, number of trucks, and size of almond hull storage piles. Planning staff subsequently reached out to the applicant requesting submittal of a use permit application to legalize the changes to the LNC facility, which resulted in submittal of the subject application. To address physical changes to the facility such as the unpermitted auger, conversion of personal storage to agricultural storage used by the facility, and construction of the office and breakroom, building permits will need to be obtained within six months of project approval and finaled within a year as required by Condition of Approval No. 9. An unpermitted stormwater retention basin installed on APN 009-016-025 will be required to obtain a grading permit pursuant to Condition of Approval No. 17.

### Noise

The foremost complaint received regarding the existing facility's operation is over squeaking generated from the auger line, noise generated from drop points where almonds are fed into the precleaning machinery in the huller building, operation of the hulling and shelling equipment and baghouses, vehicle back-up alarms, and manual banging on trailers to loosen materials. Over the course of project review, equipment from the huller have elicited noise complaints numerous times due to increases in facility-generated sound, which was noted by an adjacent residence as creating "whirrr-ing", squeaking, banging, and humming sounds, and generating vibrations at the window of the residence at 548 Hopper Road. The primary source of noise was noted by the applicant and noise studies prepared for the project as wood bearings on the auger in need of greasing and/or replacement, motors on top of the huller building, and bag house fan exhausts.

In response to noise concerns expressed towards the project, a noise study was required to analyze the ambient noise environment and noise generated from the facility in light of the nature of complaints received. A noise study, dated April 3, 2020, was prepared by Bollard Acoustical Consultants, Inc. (BAC) which assumed that the facility was exempted under the County's Right-to-Farm Ordinance (Stanislaus County Health and Safety Ordinance Section 9.32.030 – *Nuisance*), which declares agricultural activity operating in a manner consistent with proper and accepted customs and standards as not a nuisance for the purposes of generating noise, dust, or odor, hulling, shelling, and similar activities. However, staff required revisions to the document as this code only exempts nuisances associated with cultivation, harvesting, and transport activities for food and fiber.

Accordingly, updated noise memos by BAC were submitted on July 28, 2021 and October 14, 2021 following various measures and sound controls implemented at the facility to reduce sound; however, both documents identified that the facility exceeded the nighttime noise limit standard at the residence to the south and recommended that the site limit its operations to daytime hours (7:00 a.m. to 10:00 p.m. daily) so as not to exceed the County's General Plan Noise Element nighttime standards (10:00 p.m. to 7:00 a.m. daily).

A final Noise Study by BAC, dated October 25, 2024, identified mitigation to reduce sound levels below that of the ambient noise environment via replacement of wood bearings on the auger line with greaseable bearings, use of almond crates to create sound barriers along the facility boundaries, replacement of noisy motors on the roof of the huller building, installation of rubber surfaces at metal nut drop points, sound barriers at rooftop elevators, acoustic enclosures installed around the auger line motor, and installation of silencers on the bag house fan exhaust. These measures have been permanently integrated into the project through Mitigation Measure No. 1, which requires equal or stronger noise attenuation standards to be maintained on-site. Mitigation Measure No. 2 required replacement of a quieter motor as was indicated planned in the 2025 off-season, and Mitigation Measure No. 3 established additional measures to require further noise studies and sound control measures to be applied in the event that a verified noise complaint is received related to facility noise (see Exhibit E – *Amended Mitigation Monitoring and Reporting Program*).

Additionally, Condition of Approval No. 13 has been added to require alternative methods to striking or banging on the sides of trailers to be used to loosen materials being unloaded from trailers. Per the applicant, this action has already been significantly lessened or outright

eliminated from use on-site. While the project proposes an extension to the existing auger line, Condition of Approval No. 10 has been added requiring the submittal of a Staff Approval Permit and accompanying noise analysis to adequately address potential noise resulting from the extension of the auger line prior to issuance of an associated building permit.

Exhibit G contains correspondence from Tim Douglas and Debbie Whitmore responding, in part, to the noise analysis provided in the Initial Study and expressing concerns related to Mitigation Measure No. 3's language related to enforcement of sound controls and verification of exceedances in noise standards. Mitigation Measure No. 3 has been amended to more clearly establish parameters for cessation of the noise-generating activity noise exceedances occur, and staff believes that existing mitigation sufficiently addresses concerns and provide avenues to implement additional sound controls in the event that additional noise issues arise.

### **Project Description**

Concerns that the project description does not clearly restrict or accurately characterize on-site activities, including concerns that hulling and shelling should be clearly restricted so as not to occur year-round and that the facility should not be permitted to process hash on-site as it has been characterized by neighbors as a processing activity. The facility presently hulls and shells field-run almonds during almond harvest season and does not propose to conduct year-round hulling and shelling activities, which mirrors industry standard practice for almond hullers and shellers. Hulling and shelling activities occur during peak season, and continue to run into the off-season only to process the remainder of the field-run almonds are run through the facility. Almond hulls, shells, and hash are biproducts generated during the standard course of operation. Shelling equipment is utilized during a portion of the off-season, up until the end of February at the latest, to clean the shell byproduct to further separate remaining almond meats from the shells, which is known as hash. Hash is a biproduct of hulling and shelling activities, it is considered accessory and incidental to the requested Tier One use permit. Although the Initial Study was circulated with information to reflect that hash is not generated on-site, clarifying information related to the has since been received regarding the almond handling process. The Initial Study has been amended, as indicated in the Environmental Review section of this report, to clarify that hash is not considered a product of a processing activity as regulated by the County's A-2 Zoning Ordinance.

### Character of Use Being Inappropriate for Area

Additionally, several complainants have asserted that the facility should not be permitted to expand due to the facility being an industrial use operating in an agricultural area and therefore not appropriate for the area which is primarily characterized by A-2 zoned ranchette parcels along Hopper Road, Creekside Lane, and Georgia Lane. They cited the County's findings required for approval of Tier Two use permits, which require that "the establishment as proposed will not create a concentration of commercial and industrial uses in the vicinity" (Stanislaus County Zoning Ordinance Section 21.20.030[B][2]). As the proposed use is a Tier One use, which allows uses such as agricultural produce warehouses, hullers, shellers, nurseries, and feed dehydrators, and other commercial or industrial uses which are closely related to agriculture in the A-2 zoning district, this finding is not required to be made to approve the use as proposed.

### Truck Traffic

Truck traffic from the facility is also cited from resident concerns, relating to the intensification of traffic on Hopper Road due to its condition and narrowness, the narrowness of the bridge crossing of the Modesto Irrigation District Lateral Canal resulting in difficulty with vehicles passing facility trucks, difficult turning movements for truck traffic coming onto and off of Yosemite Boulevard (State Route 132), and speeding concerns. Residents have requested that the applicant be required to widen Hopper Road and the bridge crossing, and expressed concerns over the degraded condition of Hopper Road due to the truck traffic generated from the Masroc Farms facility. Complainants have also requested that the facility be required to improve the State Route (SR) 132/Hopper Road intersection to Surface Transportation Assistance Act (STAA) standards as the existing intersection dimensions result in trucks swinging into oncoming lanes to turn onto and off of Hopper Road. STAA trucks which are trucks that, due to their larger size and associated turning radius exceeding that of "California legal" trucks, are limited to traveling on state highways and local roads which are designated as approved STAA access routes based on meeting standards accommodating necessary turn-arounds and turning movements to safely facilitate STAA truck traffic. Under State of California Vehicle Code, STAA vehicles are not permitted on non-STAA-approved routes.

Hopper Road is a County-maintained Local Road which is characterized by approximately 20 feet width of pavement and a Pavement Condition Index (PCI) of 81, which is characterized as Good condition. The project was referred to both Caltrans and Department of Public Works. Caltrans expressed no issues with the project as proposed, and indicated that upgrading the SR-132/Hopper Road intersection to STAA standards would only be triggered in the event the facility utilized STAA-rated trucks; however, per the applicant, vehicles accessing the Masroc Farms facility, primarily bob-tail tractor-trailers, do not meet STAA standards.

### Health Hazard

In response to the project's Early Consultation referral which is a notice of the project soliciting feedback on project requirements and potential environmental impacts on the project, community members expressed concerns over the health risk posed from the facility's fumigation activities and dust generated from the site. To address these concerns, in accordance with San Joaquin Valley Air Pollution Control District (Air District) guidance, a Prioritization Screening was conducted to analyze the project's carcinogenic and non-carcinogenic health risk to nearby sensitive receptors and determined the project's health risk to be less than significant. The Air District reviewed and concurred with the findings of the Prioritization Screening. Additionally, the Agricultural Commissioner's Office, who regulates spray and fumigation permits, indicated that the project is required to maintain a fumigation permit for the activities, which has been added as Condition of Approval No. 18.

### Direct Discharge into Canal

Early in the project review process, a neighbor complaint was received alleging the facility was discharging process wastewater from the facility into the MID canal which adjoins the parcel to the south. The applicant has provided clarification to staff that the facility has discharged excess stormwater overflowing from the on-site well during heavy rains, but that the on-site hulling and shelling activities are a dry process and that no water is utilized and no wastewater is generated

as part of facility operation. The issue was brought to the attention of MID who indicated that the applicant would need to obtain a license agreement prior to further discharge of stormwater into their canal. This requirement has been added as Condition of Approval No. 25.

No other issues have been identified as a part of this request. Standard conditions of approval, along with the mitigation measures discussed in the *Environmental Review* section of this report, have been added to the project.

### **GENERAL PLAN CONSISTENCY**

The site is currently designated "Agriculture" in the Stanislaus County General Plan. The agricultural designation recognizes the value and importance of agriculture by acting to preclude incompatible urban development within agricultural areas. This designation establishes agriculture as the primary use in land so designated, but allows dwelling units, limited agriculturally-related commercial services, agriculturally-related light industrial uses, and other uses which by their unique nature are not compatible with urban uses, provided they do not conflict with the primary use.

Goal One, Objective 1.2 of the General Plan's Agricultural Element encourages vertical integration of agriculture by organizing uses requiring use permits into three tiers based on the type of uses and their relationship to agriculture. Tier One uses include agriculture-related commercial and industrial uses, such as nut hulling, shelling, drying and warehouses for storage of grain and other farm produce. An assessment of the proposed use's compliance with the findings required for approval of a nut hulling and shelling facility is provided in the *Zoning Ordinance Consistency* section of this report.

To minimize conflicts between agricultural and non-agricultural operations, Buffer and Setback Guidelines (Appendix A of the Agricultural Element) have been adopted. The purpose of these guidelines is to protect the long-term health of local agriculture by minimizing conflicts resulting from normal agricultural practices as a consequence of new or expanding uses approved in or adjacent to the A-2 zoning district. Appendix A of these guidelines states that all projects shall incorporate a minimum 150-foot-wide buffer setback for low people intensive uses. Permitted uses within a buffer area shall include: public roadways, utilities, drainage facilities, rivers and adjacent riparian areas, landscaping, parking lots, and similar low people intensive uses. The facility footprint meets the 150-foot agricultural buffer to adjacent parcels in agricultural production, with the exception of the adjacent parcel to the north. The existing buildings are setback only 120 feet from the 1-acre parcel to the north, but provide a setback of approximately 225 feet from the 10± acre parcel to the west, 200 feet to the 4± acre parcel to the south, and over 900 feet from the 37± acre parcel to the east, all of which are planted in orchard. The project was referred to the Agricultural Commissioner's Office who did not identify concerns with the project as proposed. As a Tier One use, the project is not subject to agricultural buffers, unless the Planning Commission determines that it is a people intensive use. The facility currently operates with 15 employees on a maximum shift during harvest season. Staff believes the project can be considered a low people intensive use.

Staff believes this use can be determined by the County to be consistent with the Stanislaus County General Plan.

### **ZONING ORDINANCE CONSISTENCY**

The site is currently zoned General Agriculture (A-2-40). In accordance with Section 21.20.030(A) of the Stanislaus County Zoning Ordinance, Tier One uses, including nut hulling, shelling, drying, and storage of agriculture products, may be allowed by use permit when the Planning Commission makes the following findings:

- 1. The establishment, maintenance, and operation of the proposed use or building applied for is consistent with the General Plan designation of "Agriculture" and will not, under the circumstances of the particular case, be detrimental to the health, safety, and general welfare of persons residing or working in the neighborhood of the use and that it will not be detrimental or injurious to property and improvements in the neighborhood or to the general welfare of the County.
- 2. The use as proposed will not be substantially detrimental to or in conflict with agricultural use of other property in the vicinity.

No new exterior lighting, signage, or buildings are proposed with this request, and the project is a request to legalize an expansion of an existing permitted facility. The project will maintain zoning consistency by adhering to the development standards established by the A-2 zoning district, and through compliance with conditions of approval and mitigation measures. Staff believes the establishment as proposed will not be substantially detrimental to or in conflict with agricultural use of other property in the vicinity. There is no indication that this project, as mitigated and conditioned, will be detrimental to the health, safety and general welfare of persons residing or working in the neighborhood of the use and that it will not be detrimental or injurious to property and improvements in the neighborhood or the general welfare of the County.

### **ENVIRONMENTAL REVIEW**

Pursuant to the California Environmental Quality Act (CEQA), the proposed project was circulated to interested parties and responsible agencies for review and comment and no environmental issues were raised with the exception of those (traffic, noise, and health risk) discussed in the *Issues* section of this report (see Exhibit I – *Environmental Review Referrals*). An Initial Study was circulated from January 22, 2025 to February 26, 2025.

A Mitigation Monitoring and Reporting Program (MMRP) identifies measures to mitigate potentially significant noise-related impacts resulting from the project (see Exhibit E – Amended Mitigation Monitoring and Reporting Program). The mitigation includes Mitigation Measure No. 1 which requires the applicant to maintain sound attenuation features that have already been implemented to bring noise impacts to less than significant, such as: greaseable bearings and acoustical screens on the auger line, bag house exhaust silencers, rubber surfaces on metal droppoints, and equipment shielding. Mitigation Measure No. 2 requires installation of a quieter auger line motor prior to the 2025 almond harvest season. A response to the Initial Study referral was received from Tim Douglas and Debbie Whitmore expressing concerns over lack of clear requirements in Mitigation Measure No. 3 for the facility to cease operation during temporal periods where noise exceedances are verified to have occurred. Mitigation Measure No. 3 has been amended to add clarifying details to establish a mechanism to require additional noise

analysis in the event that complaints or noise readings meeting certain thresholds demonstrate exceedances of noise standards and incorporation of new sound controls if needed. The measure also establishes requirements for cessation of equipment that is identified as a source of exceeded noise levels, and provides an avenue for the applicant to avoid triggering additional noise analysis provided noise issues are addressed quickly and effectively. Mitigation Measure No. 3 was incorporated, not to mitigate a specific impact but to address neighborhood concerns over future unforeseeable noise issues that may arise that have not yet been identified.

Amendments to initial studies and mitigation measures may be made without recirculation provided they are providing clarifying information only and in the case of mitigation measures can be found to be equivalent or more effective in mitigating or avoiding potential significant effects and will not cause any potentially significant effect on the environment. Additionally, the *Agriculture and Forest Resources* section of the Initial Study has been amended to accurately reflect that almond hash is a biproduct of the shelling activities and not a separate value-adding processing activity. The edits made to the Amended Initial Study and Mitigation Monitoring and Reporting Program will not create new significant impacts and are considered to be clarifying in nature. Accordingly, the amended documents are not required to be re-circulated and have been included as Exhibits D and E of this report for consideration (see Exhibit D – *Amended Initial Study, with Attachments* and Exhibit E - *Amended Mitigation Monitoring and Reporting Program*).

The project is considered to have a less than significant impact with mitigation measures included. Accordingly, a Mitigated Negative Declaration has been prepared for adoption, prior to action on the project (see Exhibit F – *Mitigated Negative Declaration*). Development Standards reflecting referral responses have also been placed on the project (see Exhibit C – *Conditions of Approval and Mitigation Measures*).

\*\*\*\*\*

**Note:** Pursuant to California Fish and Game Code Section 711.4, all project applicants subject to the California Environmental Quality Act (CEQA) shall pay a filing fee for each project; therefore, the applicant will further be required to pay \$3,025.75 for the California Department of Fish and Wildlife (formerly the Department of Fish and Game) and the Clerk-Recorder filing fees. The attached Conditions of Approval ensure that this will occur.

Contact Person: Kristen Anaya, Senior Planner, (209) 525-6330

#### Attachments:

Exhibit A - Findings and Actions Required for Project Approval

Exhibit B - Maps and Site Plan

Exhibit C - Conditions of Approval and Mitigation Measures

Exhibit D - Amended Initial Study, with Attachments

Exhibit E - Amended Mitigation Monitoring and Reporting Program

Exhibit F - Mitigated Negative Declaration Exhibit G - Applicant's Project Description

Exhibit H - Correspondence

Exhibit I - Environmental Review Referrals

Exhibit J - Levine Act Disclosures

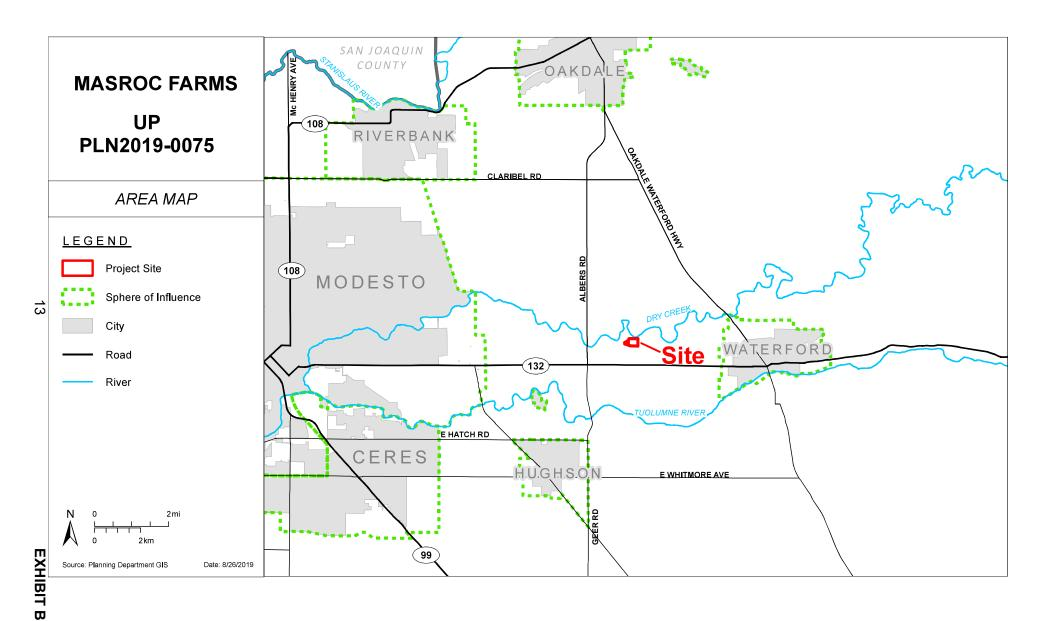
### Findings and Actions Required for Project Approval

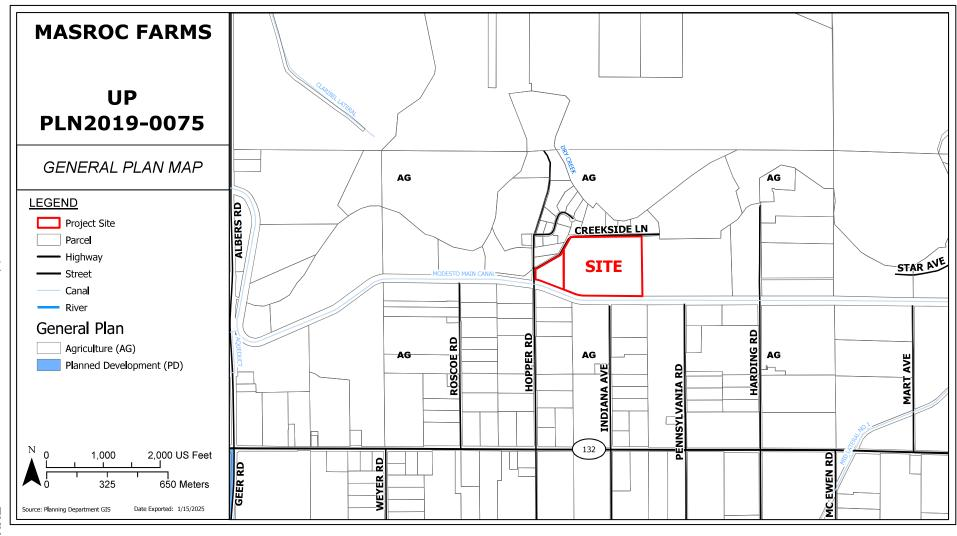
- Adopt the Mitigated Negative Declaration pursuant to CEQA Guidelines Section 15074(b), by finding that on the basis of the whole record, including the Amended Initial Study, Amended Mitigation Monitoring and Reporting Program, and any comments received, that there is no substantial evidence the project will have a significant effect on the environment and that the Mitigated Negative Declaration reflects Stanislaus County's independent judgment and analysis.
- 2. Find that the Amended Mitigation Monitoring and Reporting Program is equivalent or more effective in mitigating or avoiding potential significant effects and that it in itself will not cause any potentially significant effect on the environment.

### Find that:

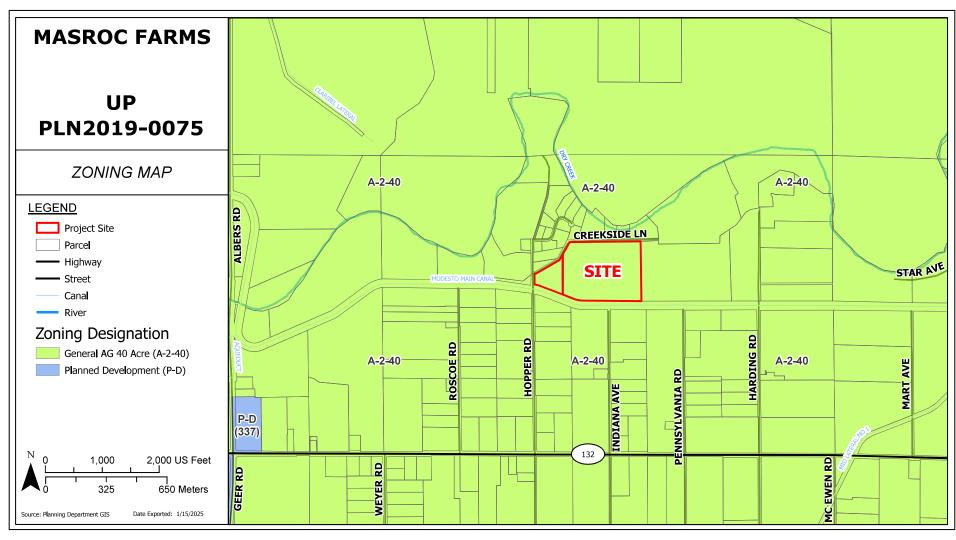
- a. The establishment, maintenance and operation of the proposed use or building applied for is consistent with the General Plan and will not, under the circumstances of the particular case, be detrimental to the health, safety and general welfare of persons residing or working in the neighborhood of the use and that it will not be detrimental or injurious to property and improvements in the neighborhood or to the general welfare of the county;
- b. The use as proposed will not be substantially detrimental to or in conflict with agricultural use of other property in the vicinity;
- c. That the proposed Tier One use is "low-people intensive" and not subject to the agricultural buffer.
- 4. Approve Use Permit Application No. PLN2019-0075 Masroc Farms, subject to the attached Conditions of Approval and Mitigation Measures.

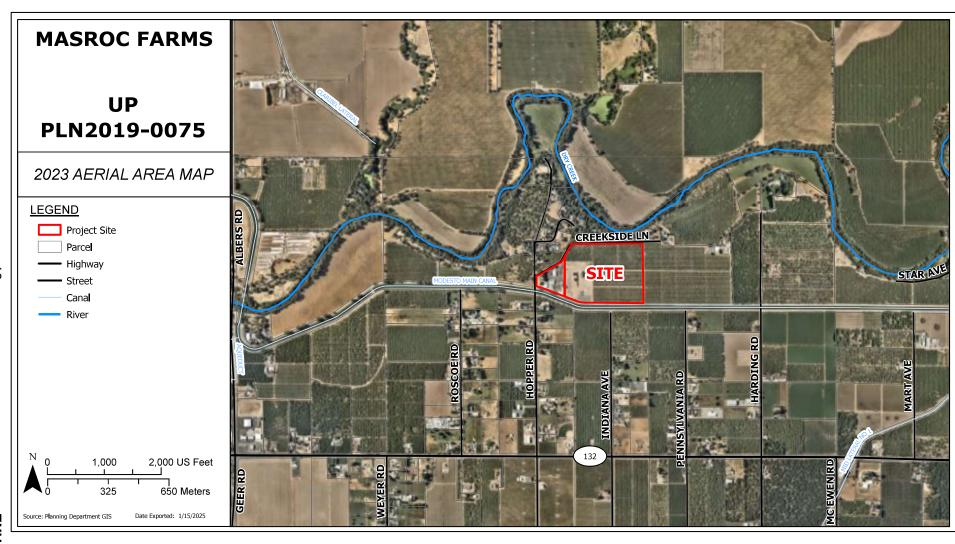
12 EXHIBIT A

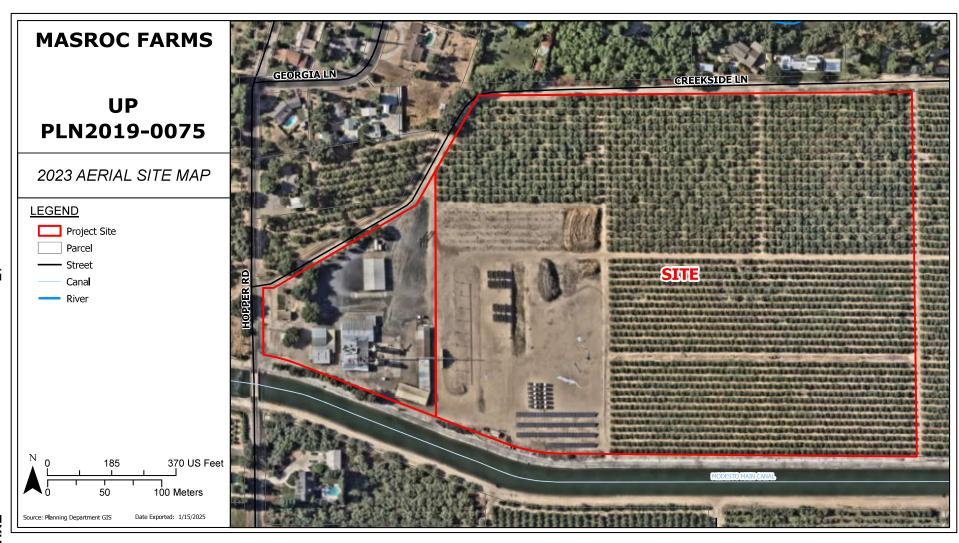


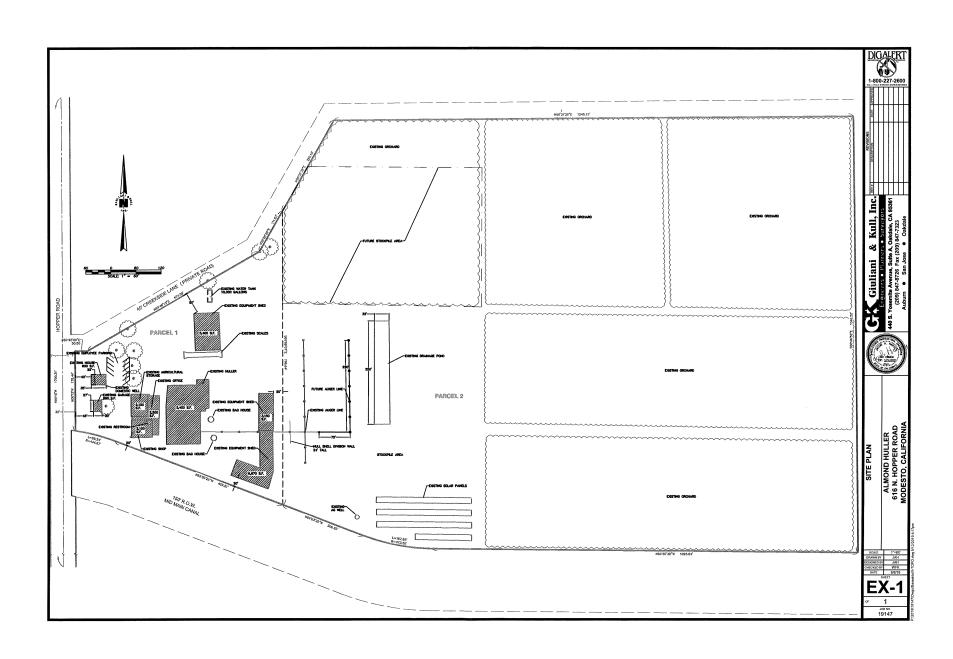












NOTE: Approval of this application is valid only if the following conditions are met. This permit shall expire unless activated within 18 months of the date of approval. In order to activate the permit, it must be signed by the applicant and one of the following actions must occur: (a) a valid building permit must be obtained to construct the necessary structures and appurtenances; or, (b) the property must be used for the purpose for which the permit is granted. (Stanislaus County Ordinance 21.104.030)

# **CONDITIONS OF APPROVAL**

# USE PERMIT APPLICATION NO. PLN2019-0075 MASROC FARMS

### **Department of Planning and Community Development**

- 1. Use(s) shall be conducted as described in the application and supporting information (including the plot plan) as approved by the Planning Commission and/or Board of Supervisors and in accordance with other laws and ordinances.
- 2. That all conditions of approval associated with Staff Approval Permits Nos. 92-03, 2007-83, and PLN2017-0036 shall remain in effect.
- 3. Pursuant to Section 711.4 of the California Fish and Game Code, the applicant is required to pay a California Department of Fish and Wildlife fee at the time of filing a "Notice of Determination." Within five (5) days of approval of this project by the Planning Commission or Board of Supervisors, the applicant shall submit to the Department of Planning and Community Development a check for \$3,025.75, made payable to Stanislaus County, for the payment of California Department of Fish and Wildlife and Clerk-Recorder filing fees.

Pursuant to Section 711.4 (e) (3) of the California Fish and Game Code, no project shall be operative, vested, or final, nor shall local government permits for the project be valid, until the filing fees required pursuant to this section are paid.

- 4. Developer shall pay all Public Facilities Impact Fees and Fire Facilities Fees as adopted by Resolution of the Board of Supervisors. The fees shall be payable at the time of issuance of a building permit for any construction in the development project and shall be based on the rates in effect at the time of building permit issuance.
- 5. The applicant/owner is required to defend, indemnify, or hold harmless the County, its officers, and employees from any claim, action, or proceedings against the County to set aside the approval of the project which is brought within the applicable statute of limitations. The County shall promptly notify the applicant of any claim, action, or proceeding to set aside the approval and shall cooperate fully in the defense.

19 EXHIBIT C

- 6. Should any archeological or human remains be discovered during development, work shall be immediately halted within 150 feet of the find until it can be evaluated by a qualified archaeologist. If the find is determined to be historically or culturally significant, appropriate mitigation measures to protect and preserve the resource shall be formulated and implemented. The Central California Information Center shall be notified if the find is deemed historically or culturally significant.
- 7. The Department of Planning and Community Development shall record a Notice of Administrative Conditions and Restrictions with the County Recorder's Office within 30 days of project approval. The Notice includes: Conditions of Approval/Development Standards and Schedule; any adopted Mitigation Measures; and a project area map.
- 8. Prior to installation of any new exterior lighting, a photometric lighting plan shall be submitted for review and approval by the Planning Department for any additional exterior lighting. All exterior lighting shall be designed (aimed down and toward the site) to provide adequate illumination without a glare effect. This shall include, but not be limited to, the use of shielded light fixtures to prevent skyglow (light spilling into the night sky) and the installation of shielded fixtures to prevent light trespass (glare and spill light that shines onto neighboring properties). The height of the lighting fixtures should not exceed 17 feet above grade.
- 9. Within six months of project approval, building permits for the conversion of the 5,400 square-foot personal storage building, construction of the 2,500 square-foot office and breakroom, and the auger line, shall be applied for and finaled within one year of project approval. An easement between APNs 009-016-024 and 009-016-025 shall be recorded for the auger line crossing the shared property lines. An extension may be approved by the Planning Director provided evidence is submitted of the following: continued progress with permit submittals; inspections associated with issued permits in progress; or unforeseen or unavoidable condition outside of the applicant's control.
- 10. Prior to issuance of a building permit for any extension of the existing auger line, additional noise analysis shall occur by a qualified professional, with any required sound control measures needed to comply with noise standards to be memorialized through issuance of a Staff Approval Permit.
- 11. The use shall not be conducted on the premises in such a manner as to cause an unreasonable amount of noise, odor, dust, smoke, vibration, electrical interference, or other nuisance condition detectable off the site.
- 12. A business license shall be maintained by the facility operator at all times.
- 13. Alternative methods shall be used for loosening materials in trailers unloading on-site in lieu of directly striking, banging, or impacting the trailer sides so as not to create noise or vibration detectable off-site.

### **Building Permits Division**

14. All required building permits shall conform to the California Code of Regulations, Title 24, and any other applicable standards.

### **Department of Public Works**

- 15. No parking, loading or unloading of vehicles will be permitted within the County road right-of-way.
- 16. The developer will be required to install or pay for the installation of any street signs and/or markings, if warranted.
- 17. A grading, drainage, and erosion/sediment control plan for the project site shall be submitted for the on-site stormwater retention basin. The grading and drainage plan shall include the following information:
  - a. The plan shall contain drainage calculations and enough information to verify that runoff from project will not flow onto adjacent properties and Stanislaus County road right-of-way. Public Works will review and approve the drainage calculations.
  - b. For projects greater than one acre in size, the grading drainage and erosion/sediment control plan shall comply with the current State of California National Pollutant Discharge Elimination System (NPDES) General Construction Permit. A Waste Discharge Identification Number (WDID) and a copy of the Notice of Intent (NOI) and the project's Storm Water Pollution Prevention Plan (SWPPP) shall be provided prior to the approval of any grading, if applicable.
  - c. The applicant of the grading permit shall pay the current Stanislaus County Public Works weighted labor rate for review of the grading plan.
  - d. The applicant of the grading permit shall pay the current Stanislaus County Public Works weighted labor rate for all on-site inspections. The Public Works inspector shall be contacted 48 hours prior to the commencement of any grading or drainage work on-site.

### **Agricultural Commissioner's Office**

18. A fumigation permit shall be maintained for all on-site fumigation activities.

### Department of Environmental Resources – Hazardous Materials Division

- 19. The applicant shall determine, to the satisfaction of the Department of Environmental Resources (DER), that a site containing (or formerly containing) residences or farm buildings, or structures, has been fully investigated (via Phase I study, and if necessary, Phase II study) prior to the issuance of a grading permit. Any discovery of underground storage tanks, former underground storage tank locations, buried chemicals, buried refuse, or contaminated soil shall be brought to the immediate attention of DER.
- 20. The applicant shall contact the Department of Environmental Resources Hazardous Materials Division regarding regulatory requirements for hazardous materials and/or wastes prior to operation.

## <u>Department of Environmental Resources – Environmental Health Division</u>

- 21. Prior to final inspection of any building permit for the expansion, the applicant(s) shall demonstrate and secure any necessary permits for the destruction and/or relocation of all on-site wastewater treatment systems (OWTS) and/or water wells impacted or proposed by this project, under the direction of the Stanislaus County Department of Environmental Resources (DER).
- 22. Prior to issuance of any grading or building permit for the expansion, the applicant(s) shall submit a site plan that includes the location, layout and design of all-existing and proposed on-site wastewater treatment systems (OWTS) and the Future 100% Expansion (Replacement) Areas.
- 23. All applicable County Local Agency Management Program (LAMP) standards and required setbacks are to be met.
- 24. Any new building requiring an on-site wastewater treatment system (OWTS), shall be designed according to type and/or maximum occupancy of the proposed structure to the estimated waste/sewage design flow rate.

### Modesto Irrigation District (MID)

25. No direct discharge of stormwater into the MID Canal shall occur without a license agreement between the property owner and MID having first been obtained.

### San Joaquin Valley Air Pollution Control District

- 26. Any construction resulting from this project shall comply with standardized dust control adopted by the San Joaquin Valley Air Pollution Control District (SJVAPCD) and may be subject to additional regulations/permits, as determined by the SJVAPCD.
- 27. The proposed project shall be subject to SJVAPCD Rules and Regulations in place at the time of grading or building permit issuance. Prior to issuance of a grading or building permit, the applicant shall contact the SJVAPCD's Small Business Assistance Office to determine if any SJVAPCD permits are required, including but not limited to an Authority to Construct (ATC).

### **Central Valley Regional Water Quality Control Board**

28. Prior to issuance of a building permit, applicant/developer shall be responsible for contacting the Central Valley Regional Water Quality Control Board and obtaining any necessary permits.

# **MITIGATION MEASURES**

29. Noise control measures, consisting of noise barriers, greaseable bearings, rubber surfaces, bag house exhaust silencers, acoustic screens, and equipment shielding, as identified in the Environmental Noise Assessment Update by Bollard Acoustical Consultants, Inc. dated October 25, 2024 shall be implemented and maintained during facility operations where noise-generating hulling, shelling, sorting equipment, and auger

lines are used, unless alternative measures providing equivalent or greater noise attenuation are approved and implemented pursuant to Mitigation Measure No. 3.

- 30. Prior to start of the 2025 almond harvest season, the existing auger line motor shall be replaced with a quieter model, subject to all applicable building permitting requirements.
- 31. Noise levels associated with on-site activities shall comply with all applicable Stanislaus County noise standards. In the event that a documented noise complaint is received by the County, for noise resulting from activities associated with Use Permit No. PLN2019-0075, such complaint shall be investigated to determine if the allowable noise standards were exceeded. A documented noise complaint shall be considered one of the following:
  - A) Multiple bona fide complaints received during a 24-hour period from more than one property owner and/or resident of the surrounding area; or,
  - B) Receipt of noise measurements showing exceeded noise standards from a noise consultant determined by the County Planning Director to be qualified; or,
  - C) Receipt of results from noise monitoring equipment calibrated by a noise consultant determined by the County Planning Director to be qualified and showing exceeded noise standards.

Upon receipt of a documented noise complaint, the County shall require additional noise analysis to be conducted, at the operator's/property owner's expense, in order to determine if noise standards may have been exceeded or, to identify sound control measures to reduce the noise if the documented complaint via the methods identified in B or C above identified exceeded noise standards.

An exception to the noise analysis may be allowed by the County if the applicant has identified the source of the noise exceedance and provided verification of operational changes within 48 hours of being notified by the County, and the complaining party makes no further bona fide complaints for 48 hours.

Any additional noise analysis required to be conducted, including review, acceptance, development of recommended sound controls, and/or inspection associated with noise mitigation, shall be conducted by a qualified noise consultant, whose contract shall be procured either by the County Planning Department or by the operator/property owner. Should the County Planning Department procure the contract, a deposit based on actual cost of the noise analysis shall be made with the Planning Department, by the operator/property owner, prior to any work being conducted. Should the operator/property owner choose to procure their own noise consultant, they shall be responsible to pay the County's costs to hire a third party to review the noise analysis if determined necessary. Upon receiving written notice from the County of the need for additional noise analysis or third-party review, the operator/property owner shall submit a deposit, in the amount determined necessary by the County, within 30-days of the deposit amount being identified by the County. The property owner/operator shall implement any new or additional sound control measures required to reduce noise to allowable levels within 30 days of the County having accepted the analysis as adequate. Additional time to implement County-approved sound control measures may be approved at the discretion

Page 6

**DRAFT** 

of the Planning Director upon written request outlining the need for additional time and the interim steps to be taken to address the noise issues.

In the event the facility is determined to have exceeded noise standards, all equipment determined to be the source of exceedances shall cease operation during the daytime (7:00 a.m. to 10:00 p.m.) or nighttime (10:00 p.m. to 7:00 a.m.) period where exceedances occurred until sound reductions to comply with sound limits are achieved.

\*\*\*\*\*\*

Please note: If Conditions of Approval/Development Standards are amended by the Planning Commission or Board of Supervisors, such amendments will be noted in the upper right-hand corner of the Conditions of Approval/Development Standards; new wording will be in bold font and deleted wording will be in strikethrough text.



#### DEPARTMENT OF PLANNING AND COMMUNITY DEVELOPMENT

1010 10<sup>TH</sup> Street, Suite 3400, Modesto, CA 95354 Planning Phone: (209) 525-6330 Fax: (209) 525-5911 Building Phone: (209) 525-6557 Fax: (209) 525-7759

# AMENDED CEQA INITIAL STUDY

(New text is in bold font and deleted text is in strikethrough)
Adapted from CEQA Guidelines APPENDIX G Environmental Checklist Form, Final Text, January 1, 2020

1. **Project title:** Use Permit Application No. PLN2019-0075

Masroc Farms

2. Lead agency name and address: Stanislaus County

1010 10<sup>th</sup> Street, Suite 3400 Modesto, CA 95354

3. Contact person and phone number: Kristen Anaya, Senior Planner

(209) 525-6330

4. **Project location:** 616 North Hopper Road, on the southeast

corner of Hopper Road and Creekside Lane, north of the Modesto Irrigation District Main Canal, in the Modesto area (APNs: 009-016-

024 and 009-016-025).

**5. Project sponsor's name and address:** David Zwald, Masroc Farms

6. General Plan designation: Agriculture

7. Zoning: General Agriculture (A-2-40)

8. Description of project:

Request to expand and modify an existing legal nonconforming (LNC) almond hulling facility currently permitted to operate on a 4.64± acre parcel (Assessor Parcel Number [APN]: 009-016-024) in the General Agriculture (A-2-40) zoning district. The facility was established in the 1968 and became LNC due to the use being established prior to the requirement of a use permit, when the parcel's zoning changed from Unclassified (A-1) to General Agriculture (A-2) in 1973. The site is currently improved with the following: a 900 square-foot single-family dwelling and 500 square-foot detached garage; a 5,400 square-foot personal storage structure; a 2,150 square-foot barn; a 2,500 square-foot office and breakroom; a 2,100 square-foot agricultural storage structure that has been permitted under Staff Approval Permit No. 92-03 for equipment and almond bin storage; a 5,400 square-foot huller building; and two equipment sheds (3,150 and 6,670 square feet in size) that are permitted for equipment storage in conjunction with the hulling operation. A 10,000 gallon water tank for fire suppression, two bag houses (which have been installed to meet air quality requirements), as well as an auger which transports hulls to outdoor storage piles have also been installed on the project site.

The facility has expanded over the years in terms of vehicles trips accompanied by increases in throughput, seasonal hours, months of operation, and physical expansion in structures and outdoor storage areas without the required land use permits. This use permit application is a request to legalize the expansion of the LNC facility by entitling: the addition of shelling equipment and activities within the existing hulling building; the onsite fumigation of almonds; the conversion of the 5,400 square-foot personal storage structure to bobtail truck and related equipment storage; construction of a 2,500 square-foot office and breakroom; installation of the auger line and a future proposed extension; and use of a 7.5-acre footprint on the adjoining 32.20± acre parcel (APN: 009-016-025) for outside stockpiles of shells and hulls, and bobtail trailer storage. The project includes outdoor bin storage, typically stacked along the north and western edge of the facility's graveled footprint. APN: 009-016-025 is also improved with an unpermitted drainage pond and an existing ground-mounted photovoltaic array system off-setting the Masroc Farms facility, permitted under Staff Approval Permit No. PLN2017-0036.

25 EXHIBIT D

The balance of the parcel, approximately 24.5± acres, is improved with an existing almond orchard. With the exception of an extension to the existing auger, no new construction is proposed as part of this request; however, non-permitted structures and/or structures with a change in use will be subject to a condition of approval requiring the operator to obtain building permits.

The permitted LNC operation included seven employees during peak season from August to December, and up to four part-time truck drivers. Historic operation included approximately 1,000 annual field run vehicle trips in 30-foot bobtail trucks, transporting up to three to 4.5 million meat pounds depending on annual crop.

The facility currently operates with peak and off-peak seasonal operation, processing between five to seven million meat pounds annually. During peak season, the facility operates with seven employees (four full-time and three part-time) 24 hours per-day daily from mid-August to the end of November. Off-peak operation occurs from December to mid-August, Monday through Saturday from 7:00 a.m. to 4:00 p.m., with two full-time employees.

Peak season begins around August annually, with facility operations consisting of trucks delivering field-run almonds (i.e. unhulled and unshelled almonds delivered directly from orchards in bob-tail trailers) to the site. Once delivered, the almonds are either stored in storage piles on APN: 009-016-025, or are unloaded directly into a pit which feeds into the pre-cleaning equipment within the 5,400-square-foot building labeled "existing huller" on the site plan. The almonds which are stored within piles are fumigated as needed, while the almonds that are diverted for pre-cleaning are removed of twigs, stones, dirt, and sticks followed and subsequently hulled. Hulled almonds may then be shelled in the same building, or be reserved as the outbound product. Shelled and in-shell outbound almonds are then placed in bins which are stored in the huller building for pick-up by processors. Hulls and shells are then transported via auger to outdoor storage piles on 009-016-025 which remain on-site for an approximately 15 week period during the off-season. These biproducts are sold to local dairies, and may be run through the pre-cleaning equipment to remove any twigs or stone that may remain before leaving the site. No processing (i.e. "value-adding" activities such as roasting, toasting, flavoring, slicing, dicing, or otherwise combining with other ingredients) of any kind takes place on-site. Pre-cleaning, fumigation, sale and storage of hulls, and-shells, and hash as a biproduct created during the shelling and hulling process are all incidental and accessory to Tier One hulling and shelling and warehousing activities.

Access to the facility is provided via a paved driveway onto County-maintained North Hopper Road. During peak season, vehicle trips are represented via the following: seven daily passenger vehicle trips occur by employees; 640 total truck trips occur for inbound almonds and outbound shelled and in-shell hulled almonds, consisting of 14 daily trips at most; and ten customer trips per week. In addition, from mid-August until February, 170 total truck trips occur for outbound shells, consisting of two truck trips daily. Over the course of a year, hulls are transported off-site as the operator is able to sell them, consisting of up to 200 annual truck trips total. In January and February, over the course of approximately one to two days, up to 85 trips occur for trash disposal. During off-peak operation, two daily employee trips occur.

No pasteurization occurs on-site, nor is water used nor wastewater generated in on-site processes. Fumigation of tarped almond stockpiles occurs as needed, during years where navel orangeworm affects the local almond industry. Although fumigation is not explicitly identified on prior land use permits, it is considered a use accessory and incidental to the permitted on-site hulling activities as part of standard industry practice and therefore is considered a permitted land use activity as part of existing activities. The site is served by an existing on-site domestic well and septic tank. Stormwater runoff is handled by the existing on-site drainage basin located on APN: 009-016-025.

### 9. Surrounding land uses and setting:

Rural ranchettes, residential and agricultural accessory structures, irrigated pasture and orchard in all directions; a horse boarding facility and Dry Creek to the north; and State Route 132 (Yosemite Boulevard) and the MID Main Canal to the south.

- 10. Other public agencies whose approval is required (e.g., permits, financing approval, or participation agreement.):
- 11. Attachments:

Stanislaus County Department of Public Works Stanislaus County Department of Planning & Community Development - Building Permits Division

San Joaquin Valley Air Pollution Control District

I. Environmental Noise Assessment,
prepared by Bollard Acoustical

- Consultants, Inc., dated April 3, 2020
  II. Environmental Noise Assessment
  Update, prepared by Bollard
  Acoustical Consultants, Inc., dated
  July 28, 2021
- III. Environmental Noise Assessment Update, prepared by Bollard Acoustical Consultants, Inc., dated October 14, 2021
- IV. Environmental Noise Assessment Update, prepared by Bollard Acoustical Consultants, Inc., dated October 25, 2024
- V. Health Risk Assessment, prepared by Johnson Johnson and Miller Air Quality Consulting Services, dated August 2, 2021 and revised June 2022
- VI. Mitigation Monitoring and Reporting Program, dated January 22, 2025

# **ENVIRONMENTAL FACTORS POTENTIALLY AFFECTED:**

	ed below would be potentially affected icant Impact" as indicated by the check	I by this project, involving at least one list on the following pages.
□Aesthetics	☐ Agriculture & Forestry Resources	☐ Air Quality
□Biological Resources	☐ Cultural Resources	□ Energy
□Geology / Soils	☐ Greenhouse Gas Emissions	☐ Hazards & Hazardous Materials
☐ Hydrology / Water Quality	☐ Land Use / Planning	☐ Mineral Resources
Noise	☐ Population / Housing	☐ Public Services
☐ Recreation	☐ Transportation	☐ Tribal Cultural Resources
☐ Utilities / Service Systems	☐ Wildfire	☐ Mandatory Findings of Significance
I find that although the propose ENVIRONMENTAL IMPACE In find that the propose ENVIRONMENTAL IMPACE In find that the proposed unless mitigated impact an earlier document pursue measures based on the expense REPORT is required, but I find that although the proposed in potentially significant expectation of the proposed in the propose	ion:  If project COULD NOT have a significate will be prepared.  Proposed project could have a significate in this case because revisions in the part of the part	nt effect on the environment, there will project have been made by or agreed to ON will be prepared.  effect on the environment, and an earlier impact" or "potentially significant fect 1) has been adequately analyzed in d 2) has been addressed by mitigation sheets. An ENVIRONMENTAL IMPACT main to be addressed.  effect on the environment, because all ately in an earlier EIR or NEGATIVE been avoided or mitigated pursuant to
<mark>Signature on file.</mark> Prepared by Kristen Anaya, Senior F		<del>2025</del> March 12, 2025

#### **EVALUATION OF ENVIRONMENTAL IMPACTS:**

- 1) A brief explanation is required for all answers except "No Impact" answers that are adequately supported by the information sources a lead agency cites in the parentheses following each question. A "No Impact" answer is adequately supported if the referenced information sources show that the impact simply does not apply to projects like the one involved (e.g., the project falls outside a fault rupture zone). A "No Impact" answer should be explained where it is based on project-specific factors as well as general standards (e.g., the project will not expose sensitive receptors to pollutants, based on a project-specific screening analysis).
- 2) All answers must take account of the whole action involved, including off-site as well as on-site, cumulative as well as project-level, indirect as well as direct, and construction as well as operational impacts.
- 3) Once the lead agency has determined that a particular physical impact may occur, then the checklist answers must indicate whether the impact is potentially significant, less than significant with mitigation, or less than significant. "Potentially Significant Impact" is appropriate if there is substantial evidence that an effect may be significant. If there are one or more "Potentially Significant Impact" entries when the determination is made, an EIR is required.
- 4) "Negative Declaration: Less Than Significant With Mitigation Incorporated" applies where the incorporation of mitigation measures has reduced an effect from "Potentially Significant Impact" to a "Less Than Significant Impact." The lead agency must describe the mitigation measures, and briefly explain how they reduce the effect to a less than significant level (mitigation measures from may be cross-referenced).
- 5) Earlier analyses may be used where, pursuant to the tiering, program EIR, or other CEQA process, an effect has been adequately analyzed in an earlier EIR or negative declaration.

Section 15063(c)(3)(D). In this case, a brief discussion should identify the following:

- a) Earlier Analysis Used. Identify and state where they are available for review.
- b) Impacts Adequately Addressed. Identify which effects from the above checklist were within the scope of and adequately analyzed in an earlier document pursuant to applicable legal standards, and state whether such effects were addressed by mitigation measures based on the earlier analysis.
- c) Mitigation Measures. For effects that are "Less than Significant with Mitigation Measures Incorporated," describe the mitigation measures which were incorporated or refined from the earlier document and the extent to which they address site-specific conditions for the project.
- 6) Lead agencies are encouraged to incorporate into the checklist references to information sources for potential impacts (e.g., general plans, zoning ordinances). References to a previously prepared or outside document should, where appropriate, include a reference to the page or pages where the statement is substantiated.
- 7) Supporting Information Sources: A source list should be attached, and other sources used or individuals contacted should be cited in the discussion.
- 8) This is only a suggested form, and lead agencies are free to use different formats; however, lead agencies should normally address the questions from this checklist that are relevant to a project's environmental effects in whatever format is selected.
- 9) The explanation of each issue should identify:
  - a) the significant criteria or threshold, if any, used to evaluate each question; and
  - b) the mitigation measure identified, if any, to reduce the impact to less than significant.

### **ISSUES**

I. AESTHETICS – Except as provided in Public Resources Code Section 21099, could the project:	Potentially Significant Impact	Less Than Significant With Mitigation Included	Less Than Significant Impact	No Impact
a) Have a substantial adverse effect on a scenic vista?			X	
b) Substantially damage scenic resources, including, but not limited to, trees, rock outcroppings, and historic buildings within a state scenic highway?				x
c) In non-urbanized areas, substantially degrade the existing visual character or quality of public views of the site and its surroundings? (Public views are those that are experienced from publicly accessible vantage point). If the project is in an urbanized area, would the project conflict with applicable zoning and other regulations governing scenic quality?			X	
d) Create a new source of substantial light or glare which would adversely affect day or nighttime views in the area?			х	

**Discussion:** The site itself is not considered to be a scenic resource or unique scenic vista. The site is currently improved with residential and agricultural structures consisting of the following: a 900 square-foot single-family dwelling and 500 square-foot detached garage; a 5,400 square-foot personal storage structure; a 2,150 square-foot barn; a 2,500 square-foot office and breakroom; a 2,100 square-foot agricultural storage structure; a 5,400 square-foot huller building; and two equipment sheds (3,150 and 6,670 square feet in size); a 10,000 gallon water tank, two bag houses; as well as an auger which transports hulls to outdoor storage piles. The site is not located in the vicinity of a state scenic highway. Interstate 5 is the only designed scenic highway in Stanislaus County and is located over 23 miles from the project site to the west. The area surrounding the site consists of rural ranchettes, residential and agricultural accessory structures, irrigated pasture and orchard in all directions; a horse boarding facility and Dry Creek to the north; and State Route 132 (Yosemite Boulevard) and the MID Main Canal to the south.

No new construction, with the exception of a future extension to the existing auger, is proposed. All existing structures, with the exception of solar panels and a portion of the existing auger are located on APN: 009-016-024. The height of the existing buildings range from 12 to 24 feet tall, with the two baghouses up to 30 feet tall. The footprint immediately surrounding the huller building is paved; however, the balance of the property is graveled and dirt. There are scattered trees located around the parcel at the facility boundaries. When present, the outdoor hull and shell stockpiles are located within a 7.5-acre open dirt portion of APN: 009-016-025. The balance of the parcel, approximately 24.5± acres, is improved with an existing almond orchard. Existing exterior on-site lighting consists of 13-foot-tall building-mounted lights and a 17-foot-tall free-standing light pole. A condition of approval requiring all on-site lighting be pointed down or shielded to prevent glare, sky glow, and to prevent light spillage onto neighboring parcels will be incorporated into the project. There are no federal or local plans, policies, regulations, or laws pertaining to aesthetics applicable to the proposed project. However, a condition of approval requiring that the site be well-maintained in a clean fashion, free from litter or debris, will be added to the project.

If approved, the project will permit a change in use of existing permitted buildings, permit existing structures that did not obtain land use entitlements or building permits, and permit a future proposed auger line extension. The existing structures are comprised of similar materials of other residential and agricultural accessory structures located within the surrounding area, which is currently comprised of rural ranchette properties and properties in agricultural production. The Stanislaus County General Plan treats agriculture as a source of employment and economic development, and not as a visual resource that should be protected for aesthetic reasons. With conditions of approval in place, no adverse impacts to the existing visual character of the site or its surroundings are anticipated. Development of the site will have to comply with applicable County development standards for the General Agriculture (A-2) zoning district and the County's development standards for signage and off-street parking requirements at the time of applying for a building permit.

Mitigation: None.

**References:** Application information; Stanislaus County Zoning Ordinance; the Stanislaus County General Plan; and Support Documentation<sup>1</sup>.

II. AGRICULTURE AND FOREST RESOURCES: In	Potentially	Less Than	Less Than	No Impact
determining whether impacts to agricultural resources are	Significant	Significant	Significant	
significant environmental effects, lead agencies may refer	Impact	With Mitigation Included	Impact	
to the California Agricultural Land Evaluation and Site		meradea		
Assessment Model (1997) prepared by the California				
Department of Conservation as an optional model to use in				
assessing impacts on agriculture and farmland. In				
determining whether impacts to forest resources, including				
timberland, are significant environmental effects, lead				
agencies may refer to information compiled by the				
California Department of Forestry and Fire Protection				
regarding the state's inventory of forest land, including the				
Forest and Range Assessment Project and the Forest				
Legacy Assessment project; and forest carbon				
measurement methodology provided in Forest Protocols				
adopted by the California Air Resources Board Would the				
project:				
a) Convert Prime Farmland, Unique Farmland, or				
Farmland of Statewide Importance (Farmland), as				
shown on the maps prepared pursuant to the			Х	
Farmland Mapping and Monitoring Program of the			^	
California Resources Agency, to non-agricultural				
use?				
b) Conflict with existing zoning for agricultural use, or			Х	
a Williamson Act contract?			^	
c) Conflict with existing zoning for, or cause rezoning				
of, forest land (as defined in Public Resources Code				
section 12220(g)), timberland (as defined by Public				x
Resources Code section 4526), or timberland zoned				^
Timberland Production (as defined by Government				
Code section 51104(g))?				
d) Result in the loss of forest land or conversion of				х
forest land to non-forest use?				^
e) Involve other changes in the existing environment				
which, due to their location or nature, could result			X	
in conversion of Farmland, to non-agricultural use			^	
or conversion of forest land to non-forest use?				

**Discussion:** The project site consists of two parcels totaling 36.84± acres in size; however, only a 12.14± acre footprint is improved with the Masroc Farms hulling and shelling facility. The project site consists of a 4.64± acre parcel (APN: 009-016-024) which contains a single-family residence, detached garage, and several agricultural accessory structures, and a 32.20± acre parcel (APN: 009-016-025) which has 7.5± acres of open ground for storage of equipment and almond hull stockpiles and the remaining 24.7± acres planted in almond orchard. The project site currently receives irrigation water directly from Modesto Irrigation District via the MID Main Canal which adjoins the site to the south. The 4.64-acre APN: 009-016-024 is designated as Semi-Agricultural and Rural Commercial Land, and the 32.20-acre APN: 009-016-024 is designated Prime Farmland by the California State Department of Conservation Farmland Mapping and Monitoring Program. The Natural Resources Conservation Service Soil Survey designates the site as being comprised of: Hanford fine sandy loam (HbA), 0 to 3 percent slopes; Hanford fine sandy loam (MoA), 0 to 1 percent slopes; Oakdale sandy loam (OaA), 0 to 3 percent slopes; and Snelling sandy loam (SnA), 0 to 3 percent slopes. All on-site soils have a California Revised Storie Index Grade 1 rating ranging from 81 to 100, which is considered to be prime soil. The project site is not enrolled in a Williamson Act Contract.

A total of 24.7± acres of the project site are actively farmed, and the remaining acreage is used in conjunction with the single-family dwelling and Masroc Farms hulling and shelling facility operations. The parcels immediately north, west, and south of APN: 009-016-024 and the parcel immediately east of APN: 009-016-025 are planted in orchard. The nearest parcels enrolled in an active Williamson Act Contract are a 10 and 17-acre parcel planted in orchard, also located immediately west and southeast, respectively, of the facility. Undersized ranchette parcels are located to the north and south of the project site, and scatter the area.

The project site and surrounding area is zoned General Agriculture (A-2-40) and has a General Plan designation of Agriculture. This project is considered to be a Tier One use. In the A-2 zoning district, the County has determined that certain uses related to agricultural production, such as Tier One uses of on-site hulling, shelling, and storage of nuts, are "necessary for a healthy agricultural economy," provided it is found that the proposed use "will not be substantially detrimental to or in conflict with the agricultural use of other property in the vicinity". This use permit application is a request to legalize the expansion of the LNC facility by permitting: the addition of shelling equipment and activities within the existing hulling building; on-site fumigation of almonds; the conversion of the existing 5,400 square-foot personal storage structure to bobtail truck and related equipment storage; permitting conversion of the existing 2,500 square-foot accessory structure for an office and breakroom; the installation of the existing auger line and a future proposed extension; and facility's expansion onto a 7.5-acre footprint on the adjoining 32.20± acre parcel (APN: 009-016-025) for outside stockpiles of shells and hulls and bobtail trailer storage. This request also includes outdoor bin storage, typically stacked along the north and western edge of the facility's graveled footprint. The existing buildings used as an office, shop, huller/sheller enclosure, and equipment storage consist of prefabricated steel frames enclosed with vinyl and metal covering and have been placed on concrete pads.

During peak season which begins around August annually, facility operations consist of trucks delivering field-run almonds (e.g., unhulled and unshelled almonds delivered directly from orchards in bob-tail trailers) to the site and either storing them within storage piles on APN: 009-016-025, or unloading them directly into a pit which feeds into the pre-cleaning equipment stored within the 5,400 square-foot building labeled "existing huller." The almonds which are stored within piles are fumigated as needed, while the almonds that are diverted for pre-cleaning are removed of twigs, stones, dirt, and sticks followed and subsequently hulled. Hulled almonds may then be shelled or be reserved as the outbound product. Shelled and in-shell outbound almonds are then placed in bins which are stored in the huller building for pick-up by processors. Hulls and shells are then transported via auger to outdoor storage piles which remain on-site for an approximately 15 week period. These biproducts are sold to local dairies, and may be run through the pre-cleaning equipment to remove any twigs or stone that may remain before leaving the site. No processing (e.g., "value-adding" activities such as roasting, flavoring, slicing, or otherwise combining with other ingredients) of any kind takes place on-site, nor does pasteurization-or creation of "hash". Pre-cleaning, fumigation, sale and storage of hulls, and-shells, and hash as a biproduct are all incidental and accessory to Tier One hulling and shelling and warehousing activities.

The permitted LNC operation included seven employees during peak season from August to December, and up to four part-time truck drivers. Historic operation included approximately 1,000 annual field run vehicle trips in 30-foot bobtail trucks, transporting up to three to four and a half million meat pounds depending on annual crop. The facility currently operates with peak and off-peak seasonal operation, processing between five to seven million meat pounds annually. During peak season, the facility operates with seven employees (four full-time and three part-time) daily from mid-August to the end of November. As discussed in Section XIII – *Noise*, although the facility is currently operating 24 hours per-day, a mitigation measure has been applied to the project restricting in hours of operation from 7:00 a.m. to 10:00 p.m. daily in order to bring the facility into compliance with adopted nighttime noise standards pursuant to Stanislaus County's General Plan Noise Element. During peak seasonal operation if additional sound controls are developed to bring the nighttime noise generated by the facility into compliance with County standards then 24-hour operation may be permitted. Off-peak operation occurs from December to mid-August with hours of operation of Monday through Saturday 7:00 a.m. to 4:00 p.m., with two full-time employees. No retail sales are proposed as part of this project, nor will customers be permitted on-site.

Policy 2.15 of the County Agricultural Element of the General Plan requires mitigation for the conversion of agricultural land resulting from a discretionary project requiring a General Plan or Community Plan amendment from Agriculture to a residential land use designation at a 1:1 ratio with agricultural land of equal quality located in Stanislaus County. The project does not propose residential development and therefore the requirement for agricultural mitigation does not apply.

Additionally, the County's implementation of the Right-to-Farm Ordinance (Section 9.32.52 – *Right-to-Farm Notice*), as enforced by the County Agricultural Commissioner's Office, protects agricultural operations from complaints and nuisance suits as a result of normal farming practices. Buffer and Setback Guidelines are applicable to new or expanding uses approved in or adjacent to the General Agriculture (A-2) zoning district and are required to be designed to physically avoid

conflicts between agricultural and non-agricultural uses. General Plan Amendment No. 2011-01 – *Revised Agricultural Buffers* was approved by the Board of Supervisors on December 20, 2011, to modify County requirements for buffers on agricultural projects. As this is a Tier One use, if not considered people-intensive by the Planning Commission, the project is not subject to agricultural buffers. During the harvest period, August to November, the number of employees on the project site are anticipated to be up to seven per-day. During off-season periods, December to August, the number of employees on-site are anticipated to be two per-day. The project was referred to the Stanislaus County Agricultural Commissioner, and no comments have been received to date. Therefore, staff believes the project can be considered low people-intensive, thus not subject to the County's Agricultural Buffer requirements.

The adjacent farmed parcels to the north, east, west, southwest, and southeast all have valid spray permits obtained through the County Agricultural Commissioner's Office. There are no regulatory requirements that necessitate leaving a buffer of physical distance from farming operations and agricultural processors. Most pesticides may have some buffer requirements which the user must evaluate at the time of application. Given there are ranchette parcels in the vicinity and that the Masroc Farms facility is existing, the impact from the proposed operation on adjacent farming operations would not be significantly impacted from baseline. Good management practice, off-target movement during application of sprays can be prevented by the applicator shutting off air blast before the orchard line terminates and not spraying when turning. This off-target movement should be prevented by applicators regardless of adjacent use. Further, these precautions are unlikely to be any different than precautions growers of adjacent orchards already take to prevent pesticide drift onto cars on adjacent roadways, or onto rural residences in the surrounding area.

During review of the project, a complaint was received by Planning staff that the facility was discharging excess water from the on-site domestic well into the Modesto Irrigation District (MID) Canal which had overflowed after a period of extensive rainfall. MID staff was notified and indicated that prior permission is required to be obtained prior to overflow rainwater being discharged into the canal. No other concerns were identified by MID and staff and the applicant was notified of this requirement. Accordingly, a condition of approval has been added by staff reflecting this regulatory requirement that permission from MID staff shall be obtained prior to any future direct discharge of the well into the canal.

There are no forest resources on the site or in the surrounding area. Impacts to agriculture and forest resources are considered to be less than significant.

Mitigation: None.

**References:** United States Department of Agriculture Natural Resources Conservation Service Soil Survey; Application information; Eastern Stanislaus Soil Survey (1957); California State Department of Conservation Farmland Mapping and Monitoring Program - Stanislaus County Farmland 2018; Stanislaus County Zoning Ordinance and General Plan and Support Documentation<sup>1</sup>.

III. AIR QUALITY: Where available, the significance criteria established by the applicable air quality management district or air pollution control district may be relied upon to make the following determinations Would the project:	Potentially Significant Impact	Less Than Significant With Mitigation Included	Less Than Significant Impact	No Impact
a) Conflict with or obstruct implementation of the applicable air quality plan?			x	
b) Result in a cumulatively considerable net increase of any criteria pollutant for which the project region is non-attainment under an applicable federal or state ambient air quality standard?			X	
c) Expose sensitive receptors to substantial pollutant concentrations?			х	
d) Result in other emissions (such as those odors adversely affecting a substantial number of people?			x	

**Discussion:** The proposed project is located within the San Joaquin Valley Air Basin (SJVAB) and, therefore, falls under the jurisdiction of the San Joaquin Valley Air Pollution Control District (SJVAPCD). In conjunction with the Stanislaus Council of Governments (StanCOG), the SJVAPCD is responsible for formulating and implementing air pollution control strategies. The SJVAPCD's most recent air quality plans are the 2007 PM10 (respirable particulate matter) Maintenance Plan, the 2008 PM2.5 (fine particulate matter) Plan, and the 2007 Ozone Plan. These plans establish a comprehensive air pollution

control program leading to the attainment of state and federal air quality standards in the SJVAB, which has been classified as "extreme non-attainment" for ozone, "attainment" for respirable particulate matter (PM-10), and "non-attainment" for PM 2.5, as defined by the Federal Clean Air Act.

The primary source of air pollutants generated by this project would be classified as being generated from "mobile" sources. Mobile sources would generally include dust from roads, farming, and automobile exhausts. Mobile sources are generally regulated by the Air Resources Board of the California EPA which sets emissions for vehicles and acts on issues regarding cleaner burning fuels and alternative fuel technologies. During peak season, the facility operates with seven employees (four full-time and three part-time) daily from mid-August to the end of November. As discussed in Section XIII – *Noise*, although the facility is currently operating 24 hours per-day, a mitigation measure has been applied to the project restricting in hours of operation from 7:00 a.m. to 10:00 p.m. daily in order to bring the facility into compliance with adopted nighttime noise standards pursuant to Stanislaus County's General Plan Noise Element. Twenty-four hour operation may be permitted during peak seasonal operation if additional sound controls are developed to bring the nighttime noise generated by the facility into compliance with County standards. Off-peak operation occurs from December to mid-August with hours of operation of Monday through Saturday 7:00 a.m. to 4:00 p.m., with two full-time employees.

Access to the facility is provided via a paved driveway onto County-maintained North Hopper Road. During peak season, vehicle trips are represented via the following: seven daily passenger vehicle trips occur by employees; 640 total truck trips occur for inbound almonds and outbound shelled and in-shell hulled almonds, consisting of 14 daily trips at most; and 10 customer trips per week. From the mid-August until February, 170 total truck trips occur for outbound shells, consisting of two truck trips daily. Over the course of a year, hulls are transported off-site as the operator is able to sell them, consisting of up to 200 annual truck trips total. In January and February, over the course of approximately one to two days, up to 85 trips occur for trash disposal. During off-peak operation, two daily employee trips occur. As such, the SJVAPCD has addressed most criteria air pollutants through basin wide programs and policies to prevent cumulative deterioration of air quality within the SJVAB. The project will increase traffic in the area; however, as discussed below, the project is not expected to exceed or contribute to any significant impact to air quality.

Potential impacts on local and regional air quality are anticipated to be less than significant, falling below SJVAPCD thresholds, as a result of the nature of the proposed project and project's operation. Implementation of the proposed project would fall below the SJVAPCD significance thresholds for any short-term construction and long-term operational emissions, as discussed below. Because construction and operation of the project would not exceed the SJVAPCD significance thresholds, the proposed project would not increase the frequency or severity of existing air quality standards or the interim emission reductions specified in the air plans.

This project was referred to SJVAPCD and a response letter was received specifying that the project's specific annual emissions of criteria pollutants are not expected to exceed any of the SJVAPCD's significance thresholds for carbon monoxide (CO), oxides of nitrogen (NOx), reactive organic gases (ROG), oxides of sulfur (SOx), particulate matter of 10 microns or less (PM10) and would therefore have a less than significant impact on air quality. Upon further consultation with SJVAPCD staff, they requested a Health Risk Assessment (HRA) be conducted in order for the SJVAPCD to assess the project's potential health impacts from toxic air contaminants (TACs) on nearby sensitive receptors.

Richard Miller of Johnson Johnson and Miller Air Quality Consulting Services prepared the Health Risk Assessment (HRA) for the project, evaluating risk potential on sensitive receptors (see Attachment I). The document uses the United States Environmental Protection Agency (EPA) AERMOD (versions 19191 and 21112) air dispersion model to quantify and assess project-generated emissions of toxic air contaminants (TACs) such as diesel particulate matter (DPM) and respirable particulate matter (PM10) from fugitive dust and diesel engine exhaust resulting from various mobile sources such as vehicle travel and exhaust. The document assessed the unmitigated potential carcinogenic and non-carcinogenic health risk to receptors resulting from facility operations, based on the following thresholds set by SJVACPD:

- The potential chronic carcinogenic risk falls below the significance threshold of 20 in one million
- The hazard index for the potential chronic non-cancer risk falls below the significance threshold of 1.0
- The hazard index for the potential acute non-cancer risk falls below the significance threshold of 1.0

The screening method is calculated based on the procedures set forth in the California Air Pollution Control Officer's Association (CAPCOA) Prioritization Guidelines, which have been adopted by the SJVAPCD, and produces a "prioritization score." The prioritization score places consideration on potency, toxicity, and quantity of TAC emissions and proximity to sensitive receptors such as hospitals, daycare centers, schools, and residences. In the case of carcinogens, the threshold for cancer risk from emissions resulting from the project is expressed as excess cancer cases per one million exposed

persons in a 70-year exposure scenario. Non-carcinogenic risk is expressed as a hazard index via a ratio of expected exposure levels to acceptable exposure levels. The nearest known sensitive receptor or "maximally exposed individual" (MEI) is an on-site residence. The nearest off-site MEI is a single residence approximately 176 feet to the north of the facility. Additional sensitive receptors include a single-family residence 511 feet to the north-northwest, a single-family residence 362 feet to the south-southwest, and another single-family residence 198 feet to the south. Based on TAC emissions from the project and the distance to the nearest sensitive receptor, the facility's cumulative prioritization score at the most-impacted sensitive receptor (per metric) from both permitted and non-permitted (non-permitted meaning mobile equipment or equipment that does not require air district permits) sources is the following: a chronic hazard index of 0.321; an acute hazard index of 0.940; and a maximum potential cancer risk (per million) of 19.51. Accordingly, the document found that the cancer risk and acute hazard index at all receptor locations were predicted to be below the SJVAPCD significance threshold, and the chronic hazard index was well below the non-cancer thresholds at all locations.

The SJVAPCD provided a response to the submitted HRA, concurring with the conclusions established in the reports that the proposed project is below the SJVAPCD's thresholds of significance for emissions. The HRA has been included as an attachment to this report.

The SJVAPCD's referral response also identified that the project is subject to SJVAPCD Rule 2201 (New and Modified Stationary Source Review Rule) and 2010 (Permits Required) which requires SJVAPCD Authority to Construct prior to installation of equipment that controls or emits air contaminants. Additionally, they identified that the proposed project may be subject to SJVAPCD Rules including, but not limited to, Regulation VIII (Fugitive PM10 Prohibitions), 4102 (Nuisance), 4601 (Architectural Coatings), and 4641 (Cutback, Slow Cure, and Emulsified Asphalt, paving and Maintenance Operations). A condition of approval requiring compliance with all applicable SJVAPCD regulatory requirements has been added to the project. With conditions in place, the proposed project would not conflict with applicable regional plans or policies adopted by agencies with jurisdiction over the project and would be considered to have a less than significant impact.

Construction activities associated with new development can temporarily increase localized PM10, PM2.5, volatile organic compound (VOC), nitrogen oxides (NOX), sulfur oxides (SOX), and carbon monoxide (CO) concentrations within a project's vicinity. The primary source of construction-related CO, SOX, VOC, and NOX emission is gasoline and diesel-powered, heavy-duty mobile construction equipment. Primary sources of PM10 and PM2.5 emissions are generally clearing and demolition activities, grading operations, construction vehicle traffic on unpaved ground, and wind blowing over exposed surfaces. Construction activities associated with the proposed project would consist primarily of construction/installation of the proposed auger extension. These activities would not require any substantial use of heavy-duty construction equipment and would require little or no grading as the project area is presently already improved and considered to be topographically flat. Consequently, emissions would be minimal. Furthermore, all construction activities would occur in compliance with all SJVAPCD regulations; therefore, construction emissions would be less than significant without mitigation.

Because of this, the project is not considered to pose a potential health risk to nearby sensitive receptors. Additionally, air impacts associated with the project are considered to be less than significant with conditions of approval requiring that all applicable SJVAPCD permits be obtained applied to the project. Based on the analysis prepared for the project impacts to air quality are considered to be less than significant.

Mitigation: None.

**References:** Revised Health Risk Assessment, prepared by Johnson Johnson and Miller Air Quality Consulting Services, dated August 2, 2021 and revised June 2022; Referral response from the San Joaquin Valley Air Pollution Control District, dated November 20, 2019 and January 13, 2022; E-mail correspondence from the San Joaquin Valley Air Pollution Control District, dated December 17, 2019 and June 23, 2022; San Joaquin Valley Air Pollution Control District - Regulation VIII Fugitive Dust/PM-10 Synopsis; www.valleyair.org; and the Stanislaus County General Plan and Support Documentation<sup>1</sup>.

IV. I	IOLOGICAL RESOURCES Would the project:	Potentially Significant Impact	Less Than Significant With Mitigation Included	Less Than Significant Impact	No Impact
•	Have a substantial adverse effect, either directly or through habitat modifications, on any species identified as a candidate, sensitive, or special status species in local or regional plans, policies, or regulations, or by the California Department of Fish and Game or U.S. Fish and Wildlife Service?			X	
ı	Have a substantial adverse effect on any riparian habitat or other sensitive natural community identified in local or regional plans, policies, regulations, or by the California Department of Fish and Game or U.S. Fish and Wildlife Service?			x	
•	Have a substantial adverse effect on state or federally protected wetlands (including, but not limited to, marsh, vernal pool, coastal, etc.) through direct removal, filling, hydrological interruption, or other means?			x	
	) Interfere substantially with the movement of any native resident or migratory fish or wildlife species or with established native resident or migratory wildlife corridors, or impede the use of native wildlife nursery sites?			x	
	) Conflict with any local policies or ordinances protecting biological resources, such as a tree preservation policy or ordinance?			x	
1				Х	

**Discussion:** It does not appear this project will result in impacts to endangered species or habitats, locally designated species, or wildlife dispersal or mitigation corridors. The project is located within the Waterford Quad of the United States Geological Survey 7.5-minute quadrangle maps. When cross-referenced with the Department of Fish and Wildlife's California Natural Diversity Database (CNDD) within the California Department of Fish and Wildlife (CDFW)'s Biogeographic Information and Observation System (BIOS), the following federal or state-listed special-status species, and unlisted species of special concern that have known or historical occurrences within the Waterford Quad include: Swainsons hawk, tricolored blackbird, burrowing owl, riffle sculpin, Sacramento hitch, hardhead, Pacific lamprey, chinook salmon, valley elderberry longhorn beetle, Colusa grass, San Joaquin Valley Orcutt grass, and Greenes tuctoria. There has been no known sensitive or protected species or natural community located on the site. The nearest recorded occurrence of a special status species is the American bumble bee located 0.55± miles west of the project site and presumed extant. San Joaquin Valley Orcutt grass, Colusa grass, and Greenes tuctoria are located 1.33± miles to the northeast and is identified as extirpated; and steelhead salmon and hardhead are located 1.6± miles to the south within the Tuolumne River and are presumed extant; and valley elderberry longhorn beetle was also identified along the Tuolumne River, approximately 1.6± miles to the southeast, and is also presumed extant.

The 4.64± acre portion of the project site located on APN: 009-016-024, and 7.5± acre portion of the project site located on (009-016-025) (for an overall 12.14± acre project site) has been historically disturbed with agricultural production with the 24.7± acre balance planted in orchard. Surrounding uses to the site include: rural ranchettes, residential and agricultural accessory structures, irrigated pasture and orchard in all directions; a horse boarding facility and Dry Creek to the north; and State Route 132 (Yosemite Boulevard) and the MID Main Canal to the south.

The project will not conflict with a Habitat Conservation Plan, a Natural Community Conservation Plan, or other locally approved conservation plans. Impacts to endangered species or habitats, locally designated species, or wildlife dispersal or mitigation corridors are considered to be less than significant.

An Early Consultation was referred to the California Department of Fish and Wildlife and no response was received to date.

Mitigation: None.

**References:** California Department of Fish and Wildlife Natural Diversity Database Biogeographic Information and Observation System (BIOS) California Natural Diversity Database; Stanislaus County General Plan and Support Documentation<sup>1</sup>.

V. CULTURAL RESOURCES Would the project:	Potentially Significant Impact	Less Than Significant With Mitigation Included	Less Than Significant Impact	No Impact
<ul> <li>a) Cause a substantial adverse change in the significance of a historical resource pursuant to in § 15064.5?</li> </ul>			х	
b) Cause a substantial adverse change in the significance of an archaeological resource pursuant to § 15064.5?			х	
c) Disturb any human remains, including those interred outside of formal cemeteries?			x	

**Discussion:** As this project is not a General Plan Amendment it was not referred to the tribes listed with the Native American Heritage Commission (NAHC), in accordance with SB 18. Tribal notification of the project was not referred to any tribes in conjunction with AB 52 requirements, as Stanislaus County has not received any requests for consultation from the tribes listed with the NAHC. It does not appear that this project will result in significant impacts to any archaeological or cultural resources. The project site is already developed and the proposed construction is within the area which has already been disturbed. However, standard conditions of approval regarding the discovery of cultural resources during the construction process will be added to the project.

Mitigation: None.

**References:** Stanislaus County General Plan and Support Documentation<sup>1</sup>.

VI. ENERGY Would the project:	Potentially Significant Impact	Less Than Significant With Mitigation Included	Less Than Significant Impact	No Impact
a) Result in potentially significant environmental impact due to wasteful, inefficient, or unnecessary consumption of energy resources, during project construction or operation?			х	
b) Conflict with or obstruct a state or local plan for renewable energy or energy efficiency?			х	

**Discussion:** The CEQA Guidelines Appendix F states that energy consuming equipment and processes, which will be used during construction or operation such as: energy requirements of the project by fuel type and end use, energy conservation equipment and design features, energy supplies that would serve the project, total estimated daily vehicle trips to be generated by the project, and the additional energy consumed per-trip by mode, shall be taken into consideration when evaluating energy impacts. Additionally, the project's compliance with applicable state or local energy legislation, policies, and standards must be considered.

All construction activities and existing structures requiring a building permit for a change in use shall be in compliance with all San Joaquin Valley Air Pollution Control District (SJVAPCD) regulations and with Title 24, Green Building Code, which includes energy efficiency requirements. The operation proposes to operate out of existing buildings and proposes to construct an extension to the existing auger for which a building permit will be required. Any future construction activities will be required to occur in compliance with all SJVAPCD regulations.

Access to the facility is provided via a paved driveway onto County-maintained North Hopper Road. During peak season, vehicle trips are represented via the following: seven daily passenger vehicle trips occur by employees; 640 total truck trips occur for inbound almonds and outbound shelled and in-shell hulled almonds, consisting of 14 daily trips at most; and ten customer trips per-week. From the mid-August until February, 170 total truck trips occur for outbound shells, consisting of two truck trips daily. Over the course of a year, hulls are transported off-site as the operator is able to sell them, consisting of up to 200 annual truck trips total. In January and February, over the course of approximately one to two days, up to 85 trips occur for trash disposal. During off-peak operation, two daily employee trips occur.

Energy consuming equipment and processes include equipment, trucks, and the employee and customer vehicles. Trucks are the main consumers of energy associated with this project but shall be required to meet all SJVAPCD regulations, including rules and regulations that increase energy efficiency for heavy trucks. Consequently, emissions would be minimal. Therefore, consumption of energy resources would be less than significant without mitigation for the proposed project.

This project was referred to SJVAPCD and a response letter was received specifying that the project's specific annual emissions of criteria pollutants are not expected to exceed any of the SJVAPCD's significance thresholds for carbon monoxide (CO), oxides of nitrogen (NOx), reactive organic gases (ROG), oxides of sulfur (SOx), particulate matter of 10 microns or less (PM10) and would therefore have a less than significant impact on air quality.

Impacts to energy are considered to be less than significant.

Mitigation: None.

**References:** Application information; Referral response from the San Joaquin Valley Air Pollution Control District, dated November 20, 2019 and January 13, 2022; Revised Health Risk Assessment, prepared by Johnson Johnson and Miller Air Quality Consulting Services, dated August 2, 2021 and revised June 2022; E-mail correspondence from the San Joaquin Valley Air Pollution Control District, dated December 17, 2019 and June 23, 2022; San Joaquin Valley Air Pollution Control District - Regulation VIII Fugitive Dust/PM-10 Synopsis; <a href="https://www.valleyair.org">www.valleyair.org</a>; and the Stanislaus County General Plan and Support Documentation<sup>1</sup>.

VII. GEOLOGY AND SOILS Would the project:	Potentially Significant Impact	Less Than Significant With Mitigation Included	Less Than Significant Impact	No Impact
<ul> <li>a) Directly or indirectly cause potential substantial adverse effects, including the risk of loss, injury, or death involving:</li> </ul>				
i) Rupture of a known earthquake fault, as delineated on the most recent Alquist-Priolo Earthquake Fault Zoning Map issued by the State Geologist for the area or based on other substantial evidence of a known fault? Refer to Division of Mines and Geology Special Publication 42.			X	
ii) Strong seismic ground shaking?			Х	
iii) Seismic-related ground failure, including liquefaction?			Х	
iv) Landslides?			Х	
b) Result in substantial soil erosion or the loss of topsoil?			Х	
c) Be located on a geologic unit or soil that is unstable, or that would become unstable as a result of the project, and potentially result in on- or off-site landslide, lateral spreading, subsidence, liquefaction or collapse?			X	

d) Be located on expansive soil, as defined in Table 18- 1-B of the Uniform Building Code (1994), creating substantial direct or indirect risks to life or property?	
e) Have soils incapable of adequately supporting the use of septic tanks or alternative waste water disposal systems where sewers are not available for the disposal of waste water?	
f) Directly or indirectly destroy a unique paleontological resource or site or unique geologic feature?	

**Discussion:** The USDA Natural Resources Conservation Service's Eastern Stanislaus County Soil Survey indicates that the site as being comprised of: Hanford fine sandy loam (HbA), 0 to 3 percent slopes; Hanford fine sandy loam, moderately deep over silt (HbpA), 0 to 1 percent slopes; Hanford fine sandy loam (HbsA), deep over silt, 0 to 1 percent slopes; Modesto loam (MoA), 0 to 1 percent slopes; Oakdale sandy loam (OaA), 0 to 3 percent slopes; and Snelling sandy loam (SnA), 0 to 3 percent slopes. As contained in Chapter 5 of the General Plan Support Documentation, the areas of the County subject to significant geologic hazard are located in the Diablo Range, west of Interstate 5; however, as per the California Building Code, all of Stanislaus County is located within a geologic hazard zone (Seismic Design Category D, E, or F) and a soils test may be required at building permit application. Results from the soils test will determine if unstable or expansive soils are present. If such soils are present, special engineering of the structure will be required to compensate for the soil deficiency. Any structures resulting from this project will be designed and built according to building standards appropriate to withstand shaking for the area in which they are constructed. Any on-site grading which requires a grading, drainage, and erosion/sediment control plan will be subject to Public Works review and Standards and Specifications. Likewise, any addition or expansion of a septic tank or alternative wastewater disposal system would require the approval of the Department of Environmental Resources (DER) through the building permit process, which also takes soil type into consideration within the specific design requirements.

The project site is not located near an active fault or within a high earthquake zone. Landslides are not likely due to the flat terrain of the area.

DER, Public Works, and the Building Permits Division review and approve any building or grading permit to ensure their standards are met. Conditions of approval regarding these standards will be applied to the project and will be triggered when a building permit is requested.

Mitigation: None.

**References:** Application information; Referral response from the Department of Environmental Resources (DER), dated November 22, 2019; Referral response from the Stanislaus County Department of Public Works dated November 4, 2019; Stanislaus County General Plan and Support Documentation<sup>1</sup>.

VIII. GREENHOUSE GAS EMISSIONS Would the project:	Potentially Significant Impact	Less Than Significant With Mitigation Included	Less Than Significant Impact	No Impact
a) Generate greenhouse gas emissions, either directly or indirectly, that may have a significant impact on the environment?			X	
b) Conflict with an applicable plan, policy or regulation adopted for the purpose of reducing the emissions of greenhouse gases?			X	

**Discussion:** The principal Greenhouse Gasses (GHGs) are carbon dioxide (CO2), methane (CH4), nitrous oxide (N2O), sulfur hexafluoride (SF6), perfluorocarbons (PFCs), hydrofluorocarbons (HFCs), and water vapor (H2O). CO2 is the reference gas for climate change because it is the predominant greenhouse gas emitted. To account for the varying warming potential of different GHGs, GHG emissions are often quantified and reported as CO2 equivalents (CO2e). In 2006, California passed the California Global Warming Solutions Act of 2006 (Assembly Bill [AB] No. 32), which requires

the California Air Resources Board (ARB) design and implement emission limits, regulations, and other measures, such that feasible and cost-effective statewide GHG emissions are reduced to 1990 levels by 2020. Two additional bills, SB 350 and SB32, were passed in 2015 further amending the states Renewables Portfolio Standard (RPS) for electrical generation and amending the reduction targets to 40% of 1990 levels by 2030.

The permitted LNC operation included seven employees during peak season from August to December, and up to four part-time truck drivers. Historic operation included approximately 1,000 annual field run vehicle trips in 30-foot bobtail trucks, transporting up to three to 4.5 million meat pounds depending on annual crop. The facility currently operates with peak and off-peak seasonal operation, processing between five to seven million meat pounds annually. During peak season, the facility operates with seven employees (four full-time and three part-time) daily from mid-August to the end of November. As discussed in Section XIII – *Noise*, although the facility is currently operating 24 hours per-day, a mitigation measure has been applied to the project restricting in hours of operation from 7:00 a.m. to 10:00 p.m. daily in order to bring the facility into compliance with adopted nighttime noise standards pursuant to Stanislaus County's General Plan Noise Element. Twenty-four hour operation may be permitted during peak seasonal operation if additional sound controls are developed to bring the nighttime noise generated by the facility into compliance with County standards. Off-peak operation occurs from December to mid-August with hours of operation of Monday through Saturday 7:00 a.m. to 4:00 p.m., with two full-time employees.

Access to the facility is provided via a paved driveway onto County-maintained North Hopper Road. During peak season, vehicle trips are represented via the following: seven daily passenger vehicle trips occur by employees; 640 total truck trips occur for inbound almonds and outbound shelled and in-shell hulled almonds, consisting of 14 daily trips at most; and 10 customer trips per-week. From the mid-August until February, 170 total truck trips occur for outbound shells, consisting of two truck trips daily. Over the course of a year, hulls are transported off-site as the operator is able to sell them, consisting of up to 200 annual truck trips total. In January and February, over the course of approximately one to two days, up to 85 trips occur for trash disposal. During off-peak operation, two daily employee trips occur.

The project was referred to the SJVAPCD who responded that the project's annual emissions are not expected to exceed any of the SJVAPCD's significant thresholds and that the proposed construction will require an Authority to Construct (ATC) Permit and may be subject to the following SJVAPCD Rules: Regulation VIII, Rule 4102, Rule 4601, Rule 4641, Rule 4002, Rule 4500, and Rule 4570. Staff will include a condition of approval on the project requiring that the applicant be in compliance with the SJVAPCD's rules and regulations.

No new construction is proposed with the exception of the future installation of an extension to the existing auger; when construction is to occur in the future all applicable SJVAPCD permits would be required to be obtained and all SJVAPCD standards will be required to be met. Additionally, any future construction or building permits to change the use of an existing structure must meet California Green Building Standards Code (CALGreen Code), which includes mandatory provisions applicable to all new residential, commercial, and school buildings. The intent of the CALGreen Code is to establish minimum statewide standards to significantly reduce the greenhouse gas emissions from new construction. The CALGreen Code includes provisions to reduce water use, wastewater generation, and solid waste generation, as well as requirements for bicycle parking and designated parking for fuel-efficient and carpool/vanpool vehicles in commercial development. It is the intent of the CALGreen Code that buildings constructed pursuant to the CALGreen Code achieve at least a 15 percent reduction in energy usage when compared to the state's mandatory energy efficiency standards contained in Title 24. The CALGreen Code also sets limits on VOCs (volatile organic compounds) and formaldehyde content of various building materials, architectural coatings, and adhesives.

Senate Bill 743 (SB743) requires that the transportation impacts under the California Environmental Quality Act (CEQA) evaluate impacts by using Vehicle Miles Traveled (VMT) as a metric. Stanislaus County has currently not adopted any significance thresholds for VMT, and projects are treated on a case-by-case basis for evaluation under CEQA. However, the project was submitted prior to SB 743 passing and therefore is not subject to VMT thresholds.

Mitigation: None.

**References:** Application information; Referral response from the San Joaquin Valley Air Pollution Control District, dated November 20, 2019; Stanislaus County General Plan and Support Documentation<sup>1</sup>.

IX. HAZARDS AND HAZARDOUS MATERIALS Would the project:	Significant Impact	Less Than Significant With Mitigation Included	Less Than Significant Impact	No Impact
a) Create a significant hazard to the public or the environment through the routine transport, use, or disposal of hazardous materials?			X	
b) Create a significant hazard to the public or the environment through reasonably foreseeable upset and accident conditions involving the release of hazardous materials into the environment?			X	
c) Emit hazardous emissions or handle hazardous or acutely hazardous materials, substances, or waste within one-quarter mile of an existing or proposed school?			X	
d) Be located on a site which is included on a list of hazardous materials sites compiled pursuant to Government Code Section 65962.5 and, as a result, would it create a significant hazard to the public or the environment?			x	
e) For a project located within an airport land use plan or, where such a plan has not been adopted, within two miles of a public airport or public use airport, would the project result in a safety hazard or excessive noise for people residing or working in the project area?				х
f) Impair implementation of or physically interfere with an adopted emergency response plan or emergency evacuation plan?			Х	
g) Expose people or structures, either directly or indirectly, to a significant risk of loss, injury or death involving wildland fires?			Х	

**Discussion:** The project was referred to the DER Hazardous Materials (Haz Mat) Division who responded saying that the facility is regulated under the California Electronic Reporting System (CERS) as a handler of hazardous materials due to on-site storage of diesel and gasoline storage tanks and must submit any updates to the CERS database, including any changes in the location or storage capacities of regulated tanks. The applicant is required to use, store, and dispose of any hazardous materials in accordance with all applicable federal, state, and local regulations. These requirements will be applied to the conditions of approval for the project.

Buffer and Setback Guidelines are applicable to new or expanding uses approved in or adjacent to the General Agriculture (A-2) zoning district and are required to be designed to physically avoid conflicts between agricultural and non-agricultural uses. General Plan Amendment No. 2011-01 – *Revised Agricultural Buffers* was approved by the Board of Supervisors on December 20, 2011, to modify County requirements for buffers on agricultural projects. As this is a Tier One use, if not considered people-intensive by the Planning Commission, the project is not subject to agricultural buffers. During the harvest period, August to November, the number of employees on the project site are anticipated to be up to seven perday. During off-season periods, December to August, the number of employees on-site are anticipated to be two per-day. The project was referred to the Stanislaus County Agricultural Commissioner, and no comments have been received to date. Therefore, staff believes the project can be considered low people-intensive, thus not subject to the County's Agricultural Buffer requirements.

Pesticide exposure is a risk in areas located in the vicinity of agriculture. Sources of exposure include contaminated groundwater, which is consumed, and drift from spray applications. Application of sprays is strictly controlled by the Agricultural Commissioner and can only be accomplished after first obtaining permits. A 24.7± acre portion of the project site is in almond orchard for which there are valid spray permits. The next nearest agricultural parcels under separate ownership include a two-acre parcel located north across Creekside Lane, a 10-acre parcel to the west across Hopper Road, and a 17-acre parcel to the southeast across the MID Main Canal, all planted in almond orchard with valid spray

permits. A three-acre parcel planted in orchard trees is also located immediately to the south, but no currently valid spray permits are on record. As mentioned, the project was referred to the Stanislaus County Agricultural Commissioner and no comments have been received to date.

The project site is not listed on the EnviroStor database managed by the CA Department of Toxic Substances Control nor within the vicinity of any airport. The project does not interfere with the Stanislaus County Local Hazard Mitigation Plan, which identifies risks posed by disasters and identifies ways to minimize damage from those disasters. The site is located in a Local Responsibility Area (LRA) for fire protection and is served by Stanislaus Consolidated Protection District. The project was referred to the District, however no response was received. Any building permits for new construction or a change in use will be reviewed by Fire Prevention Bureau staff for conformance with District standards and regulatory fire requirements.

Project impacts related to Hazards and Hazardous Materials are considered to be less-than significant impact with mitigation.

Mitigation: None.

**References:** Application information; California Electronic Reporting System; Referral response from the Department of Environmental Resources – Hazardous Materials Division, dated November 14, 2019; Stanislaus County General Plan and Support Documentation<sup>1</sup>.

X. HYDROLOGY AND WATER QUALITY Would the project:	Potentially Significant Impact	Less Than Significant With Mitigation Included	Less Than Significant Impact	No Impact
<ul> <li>a) Violate any water quality standards or waste discharge requirements or otherwise substantially degrade surface or ground water quality?</li> </ul>			х	
b) Substantially decrease groundwater supplies or interfere substantially with groundwater recharge such that the project may impede sustainable groundwater management of the basin?			X	
c) Substantially alter the existing drainage pattern of the site or area, including through the alteration of the course of a stream or river or through the addition of impervious surfaces, in a manner which would:				
<ul> <li>i) result in substantial erosion or siltation on- or off-site;</li> </ul>			х	
ii) substantially increase the rate of amount of surface runoff in a manner which would result in flooding on- or off-site.			х	
iii) create or contribute runoff water which would exceed the capacity of existing or planned stormwater drainage systems or provide substantial additional sources of polluted runoff; or			х	
iv) impede or redirect flood flows?			Х	
d) In flood hazard, tsunami, or seiche zones, risk release of pollutants due to project inundation?			х	
e) Conflict with or obstruct implementation of a water quality control plan or sustainable groundwater management plan?			х	

**Discussion:** Areas subject to flooding have been identified in accordance with the Federal Emergency Management Act (FEMA). The project site is located in FEMA Flood Zone X, which includes areas determined to be outside the 0.2% annual chance floodplains. All flood zone requirements will be addressed by the Building Permits Division during the building permit process. Current standards require that all of a project's stormwater be maintained on-site. As part of the unpermitted expansion of the legal non-conforming (LNC) portion of the facility onto the adjoining parcel (APN: 009-016-025) for the storage of hull and shell piles, a stormwater drainage basin was developed. As a condition of approval, a grading permit will be required to be submitted to ensure the basin meets all applicable standards and specifications for on-site water retention. Accordingly, runoff associated with the construction at the proposed project site will be reviewed as part of the grading review process and be required to be maintained on-site.

The site is served by an existing on-site domestic well. Existing restroom facilities for employees are located on the Assessor Parcel Number (APN) 027-010-009, which is also operated by the applicant. However, if any future new wells are to be constructed on-site, they will be subject to review under the County's Well Permitting Program, which will determine whether a new well will require environmental review. A referral response received from DER stated they have no comments on the project.

The Sustainable Groundwater Management Act (SGMA) was passed in 2014 with the goal of ensuring the long-term sustainable management of California's groundwater resources. SGMA requires agencies throughout California to meet certain requirements including forming Groundwater Sustainability Agencies (GSAs), developing Groundwater Sustainability Plans (GSP), and achieving balanced groundwater levels within 20 years. The site is located in the Stanislaus and Tuolumne Rivers Groundwater Basin Association GSA, which manages the Modesto Subbasin. The GSAs adopted the GSP on December 13, 2019, and submitted the GSP to the California Department of Water Resources (DWR) on January 31, 2022. Currently, the GSAs are preparing for GSP implementation.

Further, during review of the project, a complaint was received by Planning staff that the facility was discharging excess water from the on-site domestic well into the Modesto Irrigation District (MID) Canal which had overflowed after a period of extensive rainfall. MID staff was notified and indicated that while discharge from wells into the canal may be allowed, a license agreement is required to be obtained prior to overflow rainwater being discharged into the canal. No other concerns were identified by MID and staff and the applicant was notified of this requirement. Accordingly, a condition of approval has been added by staff reflecting this regulatory requirement that permission from MID staff shall be obtained prior to any future direct discharge of the well into the canal. As a result of the conditions of approval required for this project, impacts associated with drainage, water quality, and runoff are expected to have a less than significant impact. The project was referred to Regional Water and the GSAs; however, no responses have been received to date. The project was also referred to the Modesto Irrigation District (MID); however, no other comments regarding irrigation or domestic water were received.

As a result of the project details, impacts associated with drainage, water quality, and runoff are expected to have a less than significant impact.

Mitigation: None.

**References:** Application material; Stanislaus and Tuolumne Rivers Groundwater Basin Association (STRGBA) Groundwater Sustainability Agency and County of Tuolumne Groundwater Sustainability Agency Groundwater Sustainability Plan; E-mail correspondence from Modesto Irrigation District, dated September 20, 2021; Referral response from the Modesto Irrigation District, dated November 15, 2019 and revised November 22, 2019; Referral response from Department of Environmental Resources dated November 22, 2019; Stanislaus County General Plan and Support Documentation<sup>1</sup>.

XI. LAND USE AND PLANNING Would the project:	Potentially Significant Impact	Less Than Significant With Mitigation Included	Less Than Significant Impact	No Impact
<ul> <li>a) Physically divide an established community?</li> </ul>			Χ	
b) Cause a significant environmental impact due to a conflict with any land use plan, policy, or regulation adopted for the purpose of avoiding or mitigating an environmental effect?			х	

Discussion: This is a request to expand and modify an existing legal non-conforming (LNC) almond hulling facility currently permitted to operate on a 4.64± acre parcel (Assessor Parcel Number [APN]: 009-016-024) in the General Agriculture (A-2-40) zoning district. The facility was established in the 1968 and became LNC due to the use being established prior to the requirement of a use permit, when the parcel's zoning changed from Unclassified (A-1) to General Agriculture (A-2) in 1973. This use permit application is a request to legalize the expansion of the LNC facility by permitting: the addition of shelling equipment within the existing hulling building; memorialize the on-site fumigation of almonds; the conversion of the 5,400 square-foot personal storage structure to bobtail truck and related equipment storage; construction of a 2,500 square-foot office and breakroom; installation of an auger line and a future proposed extension; and use of a 7.5acre footprint on the adjoining 32.20± acre parcel (APN: 009-016-025) for outside stockpiles of shells and hulls, and bobtail trailer storage. This request also includes outdoor bin storage, typically stacked along the north and western edge of the facility's graveled footprint. APN: 009-016-025 is also improved with a drainage pond and an existing ground-mounted photovoltaic array system off-setting the Masroc Farms facility, permitted under Staff Approval Permit No. PLN2017-0036. The balance of the parcel, approximately 24.5± acres, is improved with an existing almond orchard. With the exception of an extension to the existing auger, no new construction is proposed as part of this request; however, non-permitted structures and/or structures with a change in use will be subject to a condition of approval requiring the operator to obtain building permits.

The permitted LNC operation included seven employees during peak season from August to December, and up to four part-time truck drivers. Historic operation included approximately 1,000 annual field run vehicle trips in 30-foot bobtail trucks, transporting up to three to 4.5 million meat pounds depending on annual crop. The facility currently operates with peak and off-peak seasonal operation, processing between five to seven million meat pounds annually. During peak season, the facility operates with seven employees (four full-time and three part-time) daily from mid-August to the end of November 24 hours a day. As discussed in Section XIII – *Noise*, the facility must be into compliance with adopted daytime and nighttime noise standards pursuant to Stanislaus County's General Plan Noise Element.

The project site and surrounding area is zoned General Agriculture (A-2-40) and has a General Plan designation of Agriculture. In Section 21.20.030 of the Stanislaus County Zoning Code regulating permitted uses subject to a Use Permit in the General Agriculture zoning district, warehouses for storage of farm produce, as well as nut hulling, shelling, and drying are Tier One uses which are closely related to agriculture. The proposed use is considered a Tier One use, which are those uses closely related to agriculture and are necessary for a healthy agricultural economy. Tier One uses may be allowed when the Planning Commission finds that:

- 1. The use as proposed will not be substantially detrimental to or in conflict with agricultural use of other properties in the vicinity.
- The establishment, maintenance, and operation of the proposed use or building applied for is consistent with the General Plan designation of "Agriculture" and will not, under the circumstances of the particular case, be detrimental to the health, safety, and general welfare of persons residing or working in the neighborhood of the use and that it will not be detrimental or injurious to property and improvements in the neighborhood or to the general welfare of the County.

General Plan Amendment No. 2011-01 - Revised Agricultural Buffers was approved by the Board of Supervisors on December 20, 2011, to modify County requirements for buffers on agricultural projects. As this is a Tier One use, if not considered people intensive by the Planning Commission, the project is not subject to agricultural buffers. As the applicant anticipates a maximum of seven employees during the peak harvest periods and takes place indoors with the exception of outdoor storage piles, staff would consider the project to be low people intensive and not subject to the agricultural buffer requirement.

The project will not physically divide an established community nor conflict with any habitat conservation plans.

Mitigation: None.

**References:** Application Materials; Stanislaus County Zoning Ordinance (Title 21); Stanislaus County General Plan and Support Documentation<sup>1</sup>.

XII. MINERAL RESOURCES Would the project:	Potentially Significant Impact	Less Than Significant With Mitigation Included	Less Than Significant Impact	No Impact
a) Result in the loss of availability of a known mineral resource that would be of value to the region and the residents of the state?			x	
b) Result in the loss of availability of a locally- important mineral resource recovery site delineated on a local general plan, specific plan or other land use plan?			x	

**Discussion:** The location of all commercially viable mineral resources in Stanislaus County has been mapped by the State Division of Mines and Geology in Special Report 173. There are no known significant resources on the site, nor is the project site located in a geological area known to produce resources.

Mitigation: None.

**References:** Stanislaus County General Plan and Support Documentation<sup>1</sup>.

XIII. N	OISE Would the project result in:	Potentially Significant Impact	Less Than Significant With Mitigation Included	Less Than Significant Impact	No Impact
a)	Generation of a substantial temporary or permanent increase in ambient noise levels in the vicinity of the project in excess of standards established in the local general plan or noise ordinance, or applicable standards of other agencies?		х		
b)	Generation of excessive groundborne vibration or groundborne noise levels?			х	
c)	For a project located within the vicinity of a private airstrip or an airport land use plan or, where such a plan has not been adopted, within two miles of a public airport or public use airport, would the project expose people residing or working in the project area to excessive noise levels?				х

**Discussion:** The project site is surrounded by rural ranchettes, residential and agricultural accessory structures, irrigated pasture and orchard in all directions; a horse boarding facility and Dry Creek to the north; and State Route 132 (Yosemite Boulevard) and the MID Main Canal to the south. Noise-generating activities associated with the project include project-related vehicle traffic, hulling, shelling, and pre-cleaning equipment within the huller building, bag houses installed on the eastern exterior of the huller building, and the auger line which transports hulls and shells to the exterior storage area located on Assessor Parcel Number (APN) 009-016-025. The huller building's primary opening and intake area for inbound almonds is such that is faces the southern portion of the site with minimal barriers between the structure and the parcels to the south.

During peak season, the facility operates 24 hours per-day from mid-August to the end of November. Off-peak operation occurs from December to mid-August with hours of operation of Monday through Saturday 7:00 a.m. to 4:00 p.m. The baghouses and equipment within the huller building are primarily used during peak season, with infrequent, sporadic operation during off-season for maintenance or equipment checks.

The site itself is impacted by the noise generated from local farming operations during harvest season but is otherwise not impacted by intense noise-generating uses within the vicinity. The area's ambient noise level will temporarily increase during construction of the future auger extension; otherwise, no new construction is proposed in association with this project. The project will be conditioned to abide by County regulations related to hours and days of construction.

Prior to and during project review, several complaints were received by the Department of Planning and Community Development - Planning Division from surrounding residents regarding noise coming from equipment used in conjunction with the existing facility. An Early Consultation referral response from Stanislaus County Environmental Review Committee required an acoustical study be prepared to assess the facility's compliance with applicable County noise standards. A Noise Analysis prepared by Bollard Acoustical Consultants, Inc. (BAC), dated April 2, 2020 was prepared for the project, and was updated on July 28, 2021 and again on October 14, 2021. The Stanislaus County General Plan identifies noise levels up to 75 dB Ldn (or CNEL) as the normally acceptable level of noise for industrial and agricultural uses. The Stanislaus County General Plan Noise Element identifies daytime (7:00 a.m. to 10:00 p.m.) maximum allowable average noise exposure for stationary noise sources to be an hourly average of 50 decibels and maximum level of 70 decibels, and nighttime (10:00 p.m. to 7:00 a.m.) to be an hourly average of 45 decibels and maximum of 65 decibels, measured at residential or other noise-sensitive land use on neighboring properties. The nearest noise-sensitive land uses consist of single-family dwellings, located to the north and south on Assessor Parcel Numbers (APNs) 009-016-002 and 009-017-043 respectively. In response to these complaints, during project review the operator implemented several noise-attenuating measures: replacement of wood bearings with greaseable bearings, the use of almond crates to create sound barriers along substantial portions of the southern, western and northern site boundaries, replacement of four noisy motors on the roof of the huller building, installation of rubber surfaces at nut drop points (the nuts previously fell on metal hoppers), and installation bag house fan exhaust silencers. BAC took long-term noise level measurements at the two identified nearest residences during peak facility operations, which were continuous during the noise survey period with the exception of a short period on one of the monitored days. Of the days the facility was in continuous operation, the facility's measure daytime noise levels attributable to the facility were in compliance with the County's daytime noise standards of 50 dB L<sub>50</sub> and 70 dB L<sub>max</sub>, and several short term noise level survey locations. The measured daytime noise levels attributable to the facility were in compliance with the County's 50 dB L<sub>50</sub> and 70 dB L<sub>max</sub> daytime noise standards at the nearest residences. However, the measured median nighttime noise generated by the facility was found to exceed the 45 db L<sub>50</sub> nighttime standard by 1-4 decibels. Accordingly, the previous recommendation from BAC was to restrict hours of operation for the facility to daytime hours only, from 7:00a.m. to 10:00p.m. in order to bring the facility into compliance with all applicable standards.

Following the September 2021 noise analysis, Masroc Farms utilized additional stacking of almond crates to serve as noise barriers, they installed plywood noise barriers at rooftop elevators, created an acoustic screen using rubber belts by the precleaner, and constructed an acoustic enclosure around a loud motor on the auger line. In addition, Masroc plans to replace that louder motor during the next off-season with a quieter motor. A mitigation measure has been incorporated into the project requiring that the motor be replaced prior to onset of the 2025 operating season.

In September of 2024, BAC returned to Masroc Farms and conducted additional noise measurements at the nearest neighboring property to the south. To quantify the ambient noise environment at the nearest residence to the south of the Masroc Farms facility, BAC conducted a long-term (72-consecutive hour) noise level measurements at the location identified on Figure 1 of the October 2024 Noise Assessment. Noise measurements were taken from September 3rd through 6th, 2024; during which time the Masroc facility was in continuous operation. The measured daytime noise levels attributable to the facility were in compliance with the County's 50 dB  $L_{50}$  and 70 dB  $L_{max}$  daytime noise standards at the nearest residences. In addition, the measured maximum noise levels generated by the facility were determined to be in compliance with the County's 65 dB  $L_{max}$  nighttime standard at those residences.

Although the noise survey results indicate that measured median ( $L_{50}$ ) nighttime noise levels averaged 47 dBA at the noise survey location, which exceeds the 45 dBA  $L_{50}$  noise standard at the nearest residence to the south, it is important to note that those measured levels also included ambient background noise from sources unrelated to Masroc Farms (i.e. distant traffic, wind in trees, insects, etc.). Because the measured sound levels included ambient noise sources unrelated to Masroc Farms operations, and because the measured sound levels were within 2 dBA of the County's nighttime noise standard, this analysis concludes that noise generated by operations at the Masroc Farms facility in isolation, were effectively within compliance with the Stanislaus County daytime and nighttime noise level standards. This analysis also concludes that the noise mitigation measures implemented by Masroc Farms have led to a successful reduction in overall facility sound generation at existing residences in the immediate vicinity. Based on ambient noise level measurements conducted by BAC, Masroc Farms facility hulling and shelling operations noise exposure is considered to be in compliance with the applicable Stanislaus County Noise Ordinance daytime and nighttime noise level limits at the nearest residential use to the south of the facility.

Staff has incorporated mitigation measures requiring the facility operations keep these noise attenuation measures in place in order to maintain compliance with the County's noise standards. Additionally, a mitigation measure has been incorporated into the project outlining the steps to be taken in the event that a verified noise complaint is received by staff.

The site is not located within an airport land use plan. Noise impacts associated with the proposed project are considered to be less than significant with mitigation included.

#### Mitigation:

- 1. Noise control measures, consisting of noise barriers, greaseable bearings, rubber surfaces, bag house exhaust silencers, acoustic screens, and equipment shielding, as identified in the Environmental Noise Assessment Update by Bollard Acoustical Consultants, Inc. dated October 25, 2024 shall be implemented and maintained during facility operations where noise-generating hulling, shelling, sorting equipment, and auger lines are used, unless alternative measures providing equivalent or greater noise attenuation are approved and implemented pursuant to Mitigation Measure No. 3.
- 2. Prior to start of the 2025 almond harvest season, the existing auger line motor shall be replaced with a quieter model, subject to all applicable building permitting requirements.
- 3. Noise levels associated with on-site activities shall comply with all applicable Stanislaus County noise standards. In the event that a documented noise complaint is received by the County, for noise resulting from activities associated with Use Permit No. PLN2019-0075, such complaint shall be investigated to determine if the allowable noise standards were exceeded. A documented noise complaint shall be considered one of the following:
  - **A)** mMultiple bona fide complaints received during a 24-hour period from more than one property owner and/or resident of the surrounding area; or,
  - **B)** rReceipt of noise measurements showing exceeded noise standards from a noise consultant determined by the County Planning Director to be qualified; or,
  - **C)** rReceipt of results from noise monitoring equipment calibrated by a noise consultant determined by the County Planning Director to be qualified and showing exceeded noise standards.

Upon receipt of a documented noise complaint, the County mayshall require additional noise analysis to be conducted, at the operator's/property owner's expenseeest, in order to determine if noise standards may have been exceeded or, to identify sound control measures to reduce the noise if the documented complaint via the methods identified in B or C above identified exceeded noise standards.

An exception to the noise analysis may be allowed by the County if the applicant has identified the source of the noise exceedance and provided verification of operational changes within 48 hours of being notified by the County, and the complaining party makes no further bona fide complaints for 48 hours.

Any additional noise analysis required to be conducted, including review, acceptance, development of recommended sound controls, and/or inspection associated with noise mitigation, shall be conducted by a qualified noise consultant, whose contract shall be procured either by the County Planning Department or by the operator/property owner. Should the County Planning Department procure the contract, a deposit based on actual cost of the noise analysis shall be made with the Planning Department, by the operator/property owner, prior to any work being conducted. Should the operator/property owner choose to procure their own noise consultant, they shall be responsible to pay the County's costs to hire a third party to review the noise analysis if determined necessary. Upon receiving written notice from the County of the need for additional noise analysis or third-party review, the operator/property owner shall submit a deposit, in the amount determined necessary by the County, within 30-days of the deposit amount being identified by the County. The property owner/operator shall implement any additional sound control measures required to reduce noise to allowable levels within 30 days of the County having accepted the analysis as adequate. Additional time to implement County-approved sound control measures may be approved at the discretion of the Planning Director upon written request outlining the need for additional time and the interim steps to be taken to address the noise issues.

In the event the facility is determined to have exceeded noise standards, all equipment determined to be the source of exceedances shall cease operation during the daytime (7:00 a.m. to 10:00 p.m.) or nighttime

(10:00 p.m. to 7:00 a.m.) period where exceedances occurred until sound reductions to comply with sound limits are achieved.

**References:** Environmental Noise Assessment, prepared by Bollard Acoustical Consultants, Inc (BAC), dated April 3, 2020; Environmental Noise Assessment Update, prepared by Bollard Acoustical Consultants, Inc (BAC), dated July 28, 2021; Environmental Noise Assessment Update, prepared by Bollard Acoustical Consultants, Inc (BAC), dated October 14, 2021; Environmental Noise Assessment Update, prepared by Bollard Acoustical Consultants, Inc (BAC), dated October 25, 2024; Referral response from Stanislaus County Environmental Review Committee, dated November 19, 2019; Stanislaus County General Plan and Support Documentation<sup>1</sup>.

XIV. POPULATION AND HOUSING Would the project:	Potentially Significant Impact	Less Than Significant With Mitigation Included	Less Than Significant Impact	No Impact
a) Induce substantial unplanned population growth in an area, either directly (for example, by proposing new homes and businesses) or indirectly (for example, through extension of roads or other infrastructure)?			x	
b) Displace substantial numbers of existing people or housing, necessitating the construction of replacement housing elsewhere?			X	

**Discussion:** The site is not included in the vacant sites inventory for the 2016 Stanislaus County Housing Element, which covers the 5<sup>th</sup> cycle Regional Housing Needs Allocation (RHNA) for the County and will therefore not impact the County's ability to meet their RHNA. No population growth will be induced nor will any existing housing be displaced as a result of this project.

Mitigation: None.

**References:** Stanislaus County General Plan and Support Documentation<sup>1</sup>.

XV. PUBLIC SERVICES	Potentially Significant Impact	Less Than Significant With Mitigation Included	Less Than Significant Impact	No Impact
a) Would the project result in the substantial adverse physical impacts associated with the provision of new or physically altered governmental facilities, need for new or physically altered governmental facilities, the construction of which could cause significant environmental impacts, in order to maintain acceptable service ratios, response times or other performance objectives for any of the public services:				
Fire protection?			X	
Police protection?			X	
Schools?			X	
Parks?			X	
Other public facilities?			X	

**Discussion:** The County has adopted Public Facilities Fees, as well as Fire Facility Fees on behalf of the appropriate fire district, to address impacts to public services. No buildings are proposed as part of this project; however, a building permit will be required for the conversion of the 5,400 square-foot personal storage structure to bobtail truck and related equipment storage, permitting the 2,500 square-foot office and breakroom; the installation of the existing auger line and a future proposed extension. All applicable, adopted public facility fees will be required to be paid at the time of building permit issuance.

This project was circulated to all applicable school, fire, police, irrigation, and public works departments and districts during the Early Consultation referral period and no concerns were identified with regard to public services.

Mitigation: None.

**References:** Stanislaus County General Plan and Support Documentation<sup>1</sup>.

XVI. RECREATION	Potentially Significant Impact	Less Than Significant With Mitigation Included	Less Than Significant Impact	No Impact
a) Would the project increase the use of existing neighborhood and regional parks or other recreational facilities such that substantial physical deterioration of the facility would occur or be accelerated?			x	
b) Does the project include recreational facilities or require the construction or expansion of recreational facilities which might have an adverse physical effect on the environment?			X	

**Discussion:** This project will not increase demands for recreational facilities, as such impacts typically are associated with residential development.

Mitigation: None.

**References:** Stanislaus County General Plan and Support Documentation<sup>1</sup>.

XVII. TRANSPORTATION Would the project:	Potentially Significant Impact	Less Than Significant With Mitigation Included	Less Than Significant Impact	No Impact
<ul> <li>a) Conflict with a program plan, ordinance or policy addressing the circulation system, including transit, roadway, bicycle and pedestrian facilities?</li> </ul>			x	
b) Would the project conflict or be inconsistent with CEQA Guidelines section 15064.3, subdivision (b)?			х	
c) Substantially increase hazards due to a geometric design feature (e.g., sharp curves or dangerous intersections) or incompatible uses (e.g., farm equipment)?			х	
d) Result in inadequate emergency access?			Х	

**Discussion:** This use permit application is a request to legalize the expansion of the legal non-conforming (LNC) almond hulling facility, located on the southeast corner of County-maintained North Hopper Road and private Creekside Lane, by permitting: the addition of shelling equipment within the existing hulling building; on-site fumigation of almonds; the conversion of the 5,400 square-foot personal storage structure to bobtail truck and related equipment storage; permitting the 2,500 square-foot office and breakroom; the installation of the existing auger line and a future proposed extension; and facility's expansion onto a 7.5-acre footprint on the adjoining 32.20± acre parcel (APN 009-016-025) for outside stockpiles of shells and hulls, and bobtail trailer storage. This request also includes outdoor bin storage, typically stacked along the north and western edge of the facility's graveled footprint.

The permitted LNC operation included seven employees during peak season from August to December, and up to four part-time truck drivers. Historic operation included approximately 1,000 annual field run vehicle trips in 30-foot bobtail trucks, transporting up to three to 4.5 million meat pounds depending on annual crop. The facility currently operates with peak and off-peak seasonal operation, processing between five to seven million meat pounds annually. During peak season, the facility operates with seven employees (four full-time and three part-time) daily from mid-August to the end of November.

As discussed in Section XIII – *Noise*, although the facility is currently operating 24 hours per-day, a mitigation measure has been applied to the project restricting in hours of operation from 7:00 a.m. to 10:00 p.m. daily in order to bring the facility into compliance with adopted nighttime noise standards pursuant to Stanislaus County's General Plan Noise Element. 24 hour operation may be permitted during peak seasonal operation if additional sound controls are developed to bring the nighttime noise generated by the facility into compliance with County standards. Off-peak operation occurs from December to mid-August with hours of operation of Monday through Saturday 7:00 a.m. to 4:00 p.m., with two full-time employees.

Access to the facility is provided via a paved driveway onto County-maintained North Hopper Road. During peak season, vehicle trips are represented via the following: seven daily passenger vehicle trips occur by employees; 640 total truck trips occur for inbound almonds and outbound shelled and in-shell hulled almonds, consisting of 14 daily trips at most; and 10 customer trips per-week. From the mid-August until February, 170 total truck trips occur for outbound shells, consisting of two truck trips daily. Over the course of a year, hulls are transported off-site as the operator is able to sell them, consisting of up to 200 annual truck trips total. In January and February, over the course of approximately one to two days, up to 85 trips occur for trash and dirt disposal. During off-peak operation, two daily employee trips occur.

Although Senate Bill 743 (SB743) requires that the transportation impacts under the California Environmental Quality Act (CEQA) evaluate impacts by using Vehicle Miles Traveled (VMT) as a metric, the proposed project was submitted and determined complete prior to the bill's adoption; accordingly, the project's impacts to traffic are based on Level of Service (LOS). Stanislaus County has currently not adopted any significance thresholds for VMT, and projects are treated on a case-by-case basis for evaluation under CEQA. The stated trip generation would be consistent with a locally serving use classification for the purposes of analyzing VMT and per the 2018 OPR guidelines, locally serving uses would not be considered a significant impact. North Hopper Road is considered a two lane 60-foot rural local road, which has a level of service thresholds of 350 vehicles per-day per lane to be considered LOS A. Based on traffic counts taken for North Hopper Road, which occurred during harvest season for almond orchards and peak operating season for Masroc Farms, traffic on North Hopper Road, is approximately 193 max trips per-day, which is classified as LOS A. Taking into account the facility's unpermitted expansion, the facility does not contribute to a cumulative impact on North Hopper Road that results in a reduction of LOS.

During project review, several complaints were received by surrounding residents regarding the number of vehicle trips associated with the Masroc Farms facility, citing concerns about: the width of the MID canal not accommodating two-way traffic and providing limited visibility; the intersection of Yosemite Boulevard (State Highway 132) and North Hopper Road not accommodating truck traffic due to the required turning radius resulting in unintentional cross-over into the opposite travel lanes to fully turn onto and off of North Hopper Road; the width and condition of the road pavement on North Hopper Road: the quantity and frequency of truck traffic associated with the facility; truck traffic accessing the site from Creekside Lane; truck traffic accessing the site via the MID canal right-of-way; and the condition of the existing driveway on North Hopper Road. The complaints received from residents about the project's potential impacts to the County-maintained North Hopper Road and Yosemite Boulevard facilities were forwarded to the Department of Public Works and California Department of Transportation (Caltrans) who did not identify any concerns with the proposed project. Specifically, Public Works ordered traffic counts during a three week period on North Hopper Lane in October 2020 during peak season, partially in response to the submitted complaints. The traffic count results account for both facility traffic, as well as all traffic traveling to other destinations along North Hopper Road, Georgia Lane, and Creekside Lane. Of these measurements, based on the busiest seven day period (October 2, 2020 to October 8, 2020), the results indicated an average of 15 hourly peak trips in the morning, and 17 hourly peak trips in the PM. The average daily truck trips ranged from 67 to 85; however, the data does not attribute the number of vehicles or trucks to specific destinations. The maximum number of hourly trips on any given measured day was 24 trips from the hour of 5:00 p.m. to 6:00 p.m. Based on this data, both Caltrans and the Department of Public Works characterized the overall traffic volume as low and not triggering any additional analysis. A Department of Public Works staff inspected the project site's driveway condition and indicated a replacement driveway was not warranted based on the condition, but added a condition of approval prohibiting parking, loading, or unloading in the County right-of-way, and for the operator to pay for installation of any signs or marking if necessary.

With respect to concerns about accessing the site from the MID right-of-way, the complaint was referred to MID staff who indicated that access is prohibited without express authorization from MID's Board. This requirement has been added as a condition of approval and relayed to the applicant.

Increased traffic resulting from the proposed use of the site is insignificant; therefore, staff has no evidence to support that this project will significantly impact Yosemite Avenue (State Highway 132).

Mitigation: None.

**References:** Referral response from Caltrans, dated November 1, 2019; Referral response from Department of Public Works, dated November 4, 2019; Referral response from Modesto Irrigation District, dated November 22, 2019; Department of Public Works 2020 traffic counts; Stanislaus County General Plan and Support Documentation<sup>1</sup>.

XVIII. TRIBAL CULTURAL RESOURCES Would the project:	Potentially Significant Impact	Less Than Significant With Mitigation Included	Less Than Significant Impact	No Impact
a) Cause a substantial adverse change in the significance of a tribal cultural resource, defined in Public Resources Code section 21074 as either a site, feature, place, cultural landscape that is geographically defined in terms of the size and scope of the landscape, sacred place, or object with cultural value to a California native American tribe, and that is:				
i) Listed or eligible for listing in the California Register of Historical Resources, or in a local register of historical resources as defined in Public Resources Code section 5020.1(k), or			x	
ii) A resource determined by the lead agency, in its discretion and supported by substantial evidence, to be significant pursuant to criteria set for the in subdivision (c) of Public Resource Code section 5024.1. In applying the criteria set forth in subdivision (c) of Public Resource Code section 5024.1, the lead agency shall consider the significance of the resource to a California Native American tribe.			X	

**Discussion:** It does not appear that this project will result in significant impacts to any archaeological or cultural resources. The project site is currently developed with an existing almond hulling facility, single-family dwelling, and planted in almond orchard. The total developed area consists of approximately 3± acres, which will be enclosed from the remaining balance of the parcel by a chain link fence. In accordance with SB 18 and AB 52, this project was not referred to the tribes listed with the Native American Heritage Commission (NAHC) as the project is not a General Plan Amendment and no tribes have requested consultation or project referral noticing. A condition of approval regarding the discovery of cultural resources during the construction process will be added to the project.

Mitigation: None.

**References:** Application Materials; Stanislaus County General Plan and Support Documentation<sup>1</sup>.

XIX. UTILITIES AND SERVICE SYSTEMS Would the project:	Potentially Significant Impact	Less Than Significant With Mitigation Included	Less Than Significant Impact	No Impact
a) Require or result in the relocation or construction of new or expanded water, wastewater treatment or storm water drainage, electric power, natural gas, or telecommunications facilities, the construction or relocation of which could cause significant environmental effects?			X	
b) Have sufficient water supplies available to serve the project and reasonably foreseeable future development during normal, dry and multiple dry years?			х	

c)	Result in a determination by the wastewater treatment provider which serves or may serve the project that it has adequate capacity to serve the project's projected demand in addition to the provider's existing commitments?	х	
d)	Generate solid waste in excess of State or local standards, or in excess of the capacity of local infrastructure, or otherwise impair the attainment of solid waste reduction goals?	x	
е)	Comply with federal, state, and local management and reduction statutes and regulations related to solid waste?	х	

**Discussion:** Limitations on providing services have not been identified. As stated in Sections VII – *Geology and Soils* and X – *Hydrology and Water Quality*, the proposed project will not include any new water or wastewater facilities. The project's restroom facilities for employees are located in the existing office and breakroom on Assessor Parcel Number (APN) 009-016-024 and are served by an existing septic tank and domestic well. However, if any future new wells are to be constructed on-site, they will be subject to review under the County's Well Permitting Program, which will determine whether a new well will require environmental review. Additionally, any future development of a septic tank or alternative wastewater disposal system would require the approval of the Department of Environmental Resources (DER) through the building permit process, which also takes soil type into consideration within the specific design requirements. Department of Environmental Resources staff reviewed the project and had no comments.

The project proposes to handle stormwater drainage via an existing on-site drainage basin located on APN 009-016-025. A condition of approval requiring a grading, drainage, and erosion and sediment control plan to be submitted for the basin will be required, subject to Public Works review and Standards and Specifications. Additionally, drainage easements will be required if any stormwater is to be channeled to the adjacent parcel. Accordingly, runoff associated with the project will be reviewed as part of the grading review process and be required to be maintained on-site.

The project was referred to the Regional Water Quality Control Board who provided a standard response requiring regulatory permits to be obtained if triggered. A condition of approval will be added to the project requiring the operator to obtain all applicable permits from their agency.

The project site is served by Modesto Irrigation District (MID) for electrical service. A response was received from the MID that the project would not impact any MID electrical facilities; however, no discharge to the MID Main Canal may occur without authorization from MID's Board. This has been added as a condition of approval.

The project is not anticipated to have a significant impact to utilities and service systems.

Mitigation: None.

**References:** Referral response from Regional Water Quality Control Board, dated November 8, 2019; Referral response from the Department of Environmental Resources, dated November 22, 2019; Referral response from Modesto Irrigation District, dated November 22, 2019; Stanislaus County General Plan and Support Documentation<sup>1</sup>.

XX. WILDFIRE – If located in or near state responsibility areas or lands classified as very high fire hazard severity zones, would the project:	Potentially Significant Impact	Less Than Significant With Mitigation Included	Less Than Significant Impact	No Impact
a) Substantially impair an adopted emergency response plan or emergency evacuation plan?			x	
b) Due to slope, prevailing winds, and other factors, exacerbate wildfire risks, and thereby expose project occupants to, pollutant concentrations from a wildfire or the uncontrolled spread of a wildfire?			X	

c) Require the installation of maintenance of associated infrastructure (such as roads, fuel breaks, emergency water sources, power lines or other utilities) that may exacerbate fire risk or that may result in temporary or ongoing impacts to the environment?	х	
d) Expose people or structures to significant risks, including downslope or downstream flooding or landslides, as a result of runoff, post-fire slope instability, or drainage changes?	Х	

**Discussion:** The Stanislaus County Local Hazard Mitigation Plan identifies risks posed by disasters and identifies ways to minimize damage from those disasters. The terrain of the site is relatively flat, and the site has access to a County-maintained Road, North Hopper Road. The site is located in a Local Responsibility Area (LRA) for fire protection and is served by the Stanislaus Consolidated Fire Protection District. The project was referred to the Stanislaus Consolidated Fire Protection District, and no comments have been received to date. California Building and Fire Code establishes minimum standards for the protection of life and property by increasing the ability of a building to resist intrusion of flame and burning embers. The project site is currently improved with a 10,000-gallon water tank for fire suppression. Building permits for change of use of the structures and installation of the auger extension will be required as conditions of approval for the project and will be reviewed by the County's Building Permits Division and Fire Prevention Bureau to ensure all State of California Building and Fire Code requirements are met prior to issuance of a building permit. If an increase in on-site water storage needs is identified, it will be required at the time of obtaining building permits.

Wildfire risk and risks associated with postfire land changes are considered to be less than significant.

Mitigation: None.

**References:** Stanislaus County General Plan and Support Documentation<sup>1</sup>.

XXI. N	IANDATORY FINDINGS OF SIGNIFICANCE	Potentially Significant Impact	Less Than Significant With Mitigation Included	Less Than Significant Impact	No Impact
a)	Does the project have the potential to substantially degrade the quality of the environment, substantially reduce the habitat of a fish or wildlife species, cause a fish or wildlife population to drop below self-sustaining levels, threaten to eliminate a plant or animal community, substantially reduce the number or restrict the range of a rare or endangered plant or animal or eliminate important examples of the major periods of California history or prehistory?			X	
b)	Does the project have impacts that are individually limited, but cumulatively considerable? ("Cumulatively considerable" means that the incremental effects of a project are considerable when viewed in connection with the effects of past projects, the effects of other current projects, and the effects of probable future projects.)			х	
c)	Does the project have environmental effects which will cause substantial adverse effects on human beings, either directly or indirectly?			х	

**Discussion:** The 12.14± acre project site is designated Agriculture by the Stanislaus County General Plan land use diagrams and zoned General Agriculture (A-2-40). The project sites soil Hanford fine sandy loam (HbA), 0 to 3 percent slopes; Hanford fine sandy loam, moderately deep over silt (HbpA), 0 to 1 percent slopes; Hanford fine sandy loam (HbsA),

deep over silt, 0 to 1 percent slopes; Modesto loam (MoA), 0 to 1 percent slopes; Oakdale sandy loam (OaA), 0 to 3 percent slopes; and Snelling sandy loam (SnA), 0 to 3 percent slopes. All on-site soils have a California Revised Storie Index Grade 1 rating ranging from 81 to 100.

The proposed use is considered a Tier One use, falling under the categories of warehouse for agricultural produce and a nut huller and sheller, which are agriculturally related industries. Policy 2.15 of the County Agricultural Element of the General Plan requires mitigation for the conversion of agricultural land resulting from a discretionary project requiring a General Plan or Community Plan amendment from agriculture to a residential land use designation at a 1:1 ratio with agricultural land of equal quality located in Stanislaus County. The project does not propose residential development and therefore the requirement for agricultural mitigation does not apply. Furthermore, the proposed project is for almond hulling, shelling, storage, and accessory uses which are considered agriculture-related uses in the A-2 zoning district; therefore, the project's expansion onto the adjoining parcel (APN: 009-016-025) would not constitute conversion of prime farmland to a non-agricultural use.

The project will not conflict with a Habitat Conservation Plan, a Natural Community Conservation Plan, or other locally approved conservation plans. Impacts to endangered species or habitats, locally designated species, or wildlife dispersal or mitigation corridors are considered to be less than significant.

It does not appear that this project will result in significant impacts to any archaeological or cultural resources. The project site has already been disturbed. Standard conditions of approval regarding the discovery of cultural resources during any future construction resulting from this request will be added to the project.

The project will not physically divide an established community. The surrounding area is composed of rural ranchettes, residential and agricultural accessory structures, irrigated pasture and orchard in all directions; a horse boarding facility and Dry Creek to the north; and State Route 132 (Yosemite Boulevard) and the MID Main Canal to the south. Any further development of the surrounding area would be subject to the permitted uses of the applicable zoning district or would require additional land use entitlements and environmental review.

The permitted LNC operation included seven employees during peak season from August to December, and up to four part-time truck drivers. Historic operation included approximately 1,000 annual field run vehicle trips in 30-foot bobtail trucks, transporting up to three to 4.5 million meat pounds depending on annual crop. The facility currently operates with peak and off-peak seasonal operation, processing between five to seven million meat pounds annually. During peak season, the facility operates with seven employees (four full-time and three part-time) daily from mid-August to end of November. As discussed in Section XIII – *Noise*, although the facility is currently operating 24 hours per-day, a mitigation measure has been applied to the project restricting in hours of operation from 7:00 a.m. to 10:00 p.m. daily in order to bring the facility into compliance with adopted nighttime noise standards pursuant to Stanislaus County's General Plan Noise Element. Twenty-four hour operation may be permitted during peak seasonal operation if additional sound controls are developed to bring the nighttime noise generated by the facility into compliance with County standards. Off-peak operation occurs from December to mid-August with hours of operation of Monday through Saturday 7:00 a.m. to 4:00 p.m., with two full-time employees. As these numbers below the threshold of significance for traffic as discussed in Section XVII - *Transportation*, no significant impacts from vehicle and truck trips to transportation are anticipated.

Review of this project has not indicated any features which might significantly impact the environmental quality of the site and/or the surrounding area.

Mitigation: None.

**References:** Initial Study; Stanislaus County General Plan and Support Documentation<sup>1</sup>.

<sup>&</sup>lt;sup>1</sup>Stanislaus County General Plan and Support Documentation adopted in August 23, 2016, as amended. *Housing Element* adopted on April 5, 2016.

### **Environmental Noise Assessment**

## Masroc Farms Hulling and Shelling Operations

Modesto (Stanislaus County), California

BAC Job # 2019-256

Prepared For:

Masroc Farms

Attn: David Zwald 616 North Hopper Road Modesto, CA 95357

Prepared By:

**Bollard Acoustical Consultants, Inc.** 

Paul Bollard, President

April 3, 2020



**ATTACHMENT I** 

### Introduction

The Masroc Farms property is located at 616 North Hopper Road in Modesto (Stanislaus County), California (APN: 009-016-024 & 025). The property contains existing almond orchards and a hulling and shelling facility with associated processing buildings. Existing uses in the vicinity of the facility include agricultural with residences. The Masroc Farms facility and immediate surrounding area is shown on Figure 1.

Due to concerns expressed by local residents regarding the noise generation of the facility, the County of Stanislaus has requested that a noise analysis be conducted. Pursuant to that request, Bollard Acoustical Consultants, Inc. (BAC) was retained by the project applicant to prepare this noise analysis. Specifically, the purposes of this analysis are to quantify noise levels associated with facility hulling and shelling operations, and to compare those levels against the applicable Stanislaus County standards for acceptable noise exposure for residential uses.

## Noise Fundamentals and Terminology

Noise is often described as unwanted sound. Sound is defined as any pressure variation in air that the human ear can detect. If the pressure variations occur frequently enough (at least 20 times per second), they can be heard and are designated as sound. The number of pressure variations per second is called the frequency of sound and is expressed as cycles per second, or Hertz (Hz). Definitions of acoustical terminology are provided in Appendix A.

Measuring sound directly in terms of pressure would require a very large and awkward range of numbers. To avoid this, the decibel scale was devised. The decibel scale uses the hearing threshold (20 micropascals of pressure) as a point of reference, defined as 0 dB. Other sound pressures are then compared to the reference pressure, and the logarithm is taken to keep the numbers in a practical range. The decibel scale allows a million-fold increase in pressure to be expressed as 120 dB. Noise levels associated with common noise sources are provided in Figure 2.

The perceived loudness of sounds is dependent upon many factors, including sound pressure level and frequency content. However, within the usual range of environmental noise levels, perception of loudness is relatively predictable and can be approximated by filtering the frequency response of a sound level meter by means of the standardized A-weighting network. There is a strong correlation between A-weighted sound levels (expressed as dBA) and community response to noise. For this reason, the A-weighted sound level has become the standard tool of environmental noise assessment. All noise levels reported in this section are in terms of A-weighted levels.





Long-Term Noise Measurement Locations



**Short-Term Noise Measurement Locations** 



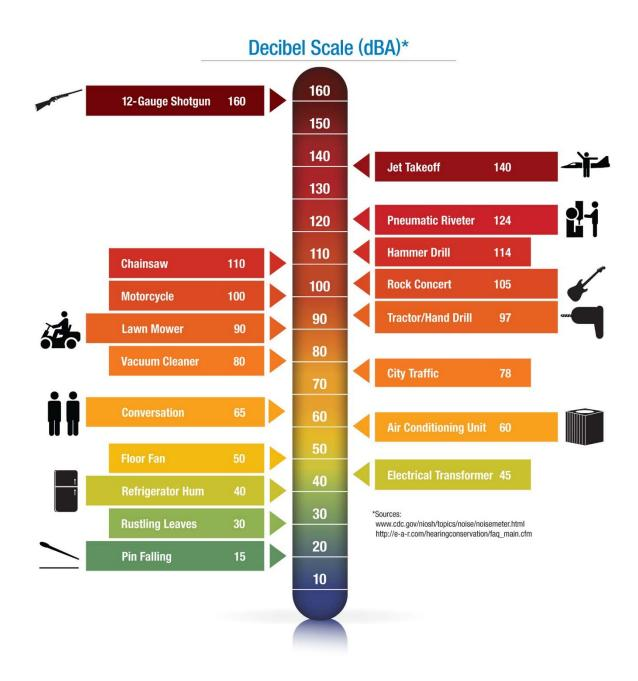
Hulling & Shelling Operations Stanislaus County, California

Site Vicinity & Noise Measurement Locations

Figure 1



Figure 2
Noise Levels Associated with Common Noise Sources



Community noise is commonly described in terms of the ambient noise level, which is defined as the all-encompassing noise level associated with a given noise environment. A common statistical tool to measure the ambient noise level is the average, or equivalent, sound level ( $L_{eq}$ ), over a given time period (usually one hour). The  $L_{eq}$  is the foundation of the composite noise descriptors, day-night average level ( $L_{dn}$ ) and the community noise equivalent level (CNEL) and shows very good correlation with community response to noise for the average person. The median noise level descriptor, denoted  $L_{50}$ , represents the noise level which is exceeded 50% of the hour. In other words, half of the hour ambient conditions are higher than the  $L_{50}$  and the other half are lower than the  $L_{50}$ .

## Criteria for Acceptable Noise Exposure

#### **Stanislaus County Noise Ordinance**

Section 10.46 of the Stanislaus County Code contains the County's Noise Ordinance. The sections of the County's Noise Ordinance which would be applicable to this evaluation are reproduced below.

#### 10.46.050 Exterior Noise Level Standards

- A. It is unlawful for any person at any location within the unincorporated area of the county to create any noise or to allow the creation of any noise which causes the exterior noise level when measured at any property situated in either the incorporated or unincorporated area of the county to exceed the noise level standards as set forth below (in Table 1):
  - 1. Unless otherwise provided herein, the following exterior noise level standards shall apply to all properties within the designated noise zone:

Table 1
Exterior Noise Level Standards

	Daytime	Nighttime
Designated Noise Zone	(7:00 a.m. to 10:00 p.m.)	(10:00 p.m. to 7:00 a.m.)
Noise Sensitive	45	45
Residential	50	45
Commercial	60	55
Industrial	75	75

2. Exterior noise levels shall not exceed the following cumulative duration allowance standards (shown in Table 2):

Table 2
Cumulative Duration Allowance Standards

Cumulative Duration	Allowance Decibels
Equal to or greater than 30 minutes per hour	Table 1 plus 0 dB
Between 15 and 30 minutes per hour	Table 1 plus 5 dB
Between 5 and 15 minutes per hour	Table 1 plus 10 dB
Between 1 and 5 minutes per hour	Table 1 plus 15 dB
Less than 1 minute per hour	Table 1 plus 20 dB
Source: Stanislaus County Code Section 10.46.050, Table B.	

- Pure Tone Noise, Speech and Music. The exterior noise level standards set forth in Table A shall be reduced by five dB(A) for pure tone noises, noises consisting primarily of speech or music, or reoccurring impulsive noise.
- 4. In the event the measured ambient noise level exceeds the applicable noise level standard above, the ambient noise level shall become the applicable exterior noise level standard.

#### B. Noise Zones Defined.

- 1. Noise Sensitive. Any public or private school, hospital, church convalescent home, cemetery, sensitive wildlife habitat, or public library regardless of its location within any land use zoning district.
- 2. Residential. All parcels located within a residential land use zoning district.
- 3. Commercial. All parcels located within a commercial or highway frontage land use zoning district.
- 4. Industrial. All parcels located within an industrial land use zoning district.
- 5. The noise zone definition of any parcel not located within a residential, commercial, highway frontage, or industrial land use zoning district shall be determined by the director of Stanislaus County planning and community development department, or designee, based on the permitted uses of the land use zoning district in which the parcel is located. (Ord. CS 1070 §2, 2010).

### 10.46.080 **Exemptions**

The following sources are exempt from the provisions of this chapter:

H. Agricultural activity, as such term is defined in Section 9.32.010(B), and any operation, facility or appurtenances thereof, that are conducted or maintained on agricultural lands for commercial purposes in a manner consistent with proper and accepted customs and standards as established and followed by similar agricultural operations in Stanislaus County.

In addition to the Noise Ordinance Provisions of County Code Section 10.46 (Noise Control), additional information regarding agricultural uses is provided in Section 9.32 (Agricultural Land Policies). The pertinent section of this part of the County Code is reproduced below.

#### 9.32.050 Right-to-farm notice.

A. To provide all property owners with consecutive notice of Stanislaus County's right-to-farm policy, the ordinance codified in this chapter shall be recorded with the clerk recorder of the county.

All persons purchasing lots within the boundaries of this approved map should be prepared to accept the inconveniences associated with agricultural operations, such as noise, odors, flies, dust or fumes. Stanislaus County has determined that such inconveniences shall not be considered to be a nuisance if agricultural operations are consistent with accepted customs and standards.

F. The "right-to-farm notice" shall contain, and be substantially in the form of, the following:

#### **Stanislaus County Right-to-Farm Notice**

The County of Stanislaus recognizes and supports the right to farm agricultural lands in a manner consistent with accepted customs and standards. Residents of property on or near agricultural land should be prepared to accept the inconveniences or discomforts associated with agricultural operations, including but not limited to noise, odors, flies, dust, the operation of machinery of any kind during any 24-hour period (including aircraft), the storage and disposal of manure, and the application by spraying or otherwise of chemical fertilizers, soil amendments, herbicides and pesticides. Stanislaus County has determined that inconveniences or discomforts associated with such agricultural operations shall not be considered to be a nuisance if such operations are consistent with accepted customs and standards.

In light of Code Section 10.46.080, which exempts agricultural uses from the provisions of the Noise Ordinance (including the exterior noise standards), and the County's Right-to-Farm Ordinance, it does not appear that the Masroc Farms seasonal hulling and shelling operations would be subject to a specific noise standard. As a result, the following section pertaining to the noise generation of the Masroc Farms operations is provided for informational purposes only.

### Masroc Farms Noise Survey Methodology and Results

To quantify the ambient noise environment at the two nearest residences within the Masroc Farms facility vicinity, BAC conducted a long-term (24-hour) noise level measurements at the locations identified on Figure 1 from December 22-23, 2019. In addition to the long-term noise surveys, short-term (1-minute) noise level measurements were conducted at the locations identified on Figure 1 on December 21, 2019. The short-term noise level survey locations are identified as sites ST-1 through ST-7 on Figure 1. Photographs of the noise level survey locations are provided in Appendix B.

Larson-Davis Laboratories (LDL) Models 820 and 831 precision integrating sound level meters were used to complete the noise level measurement surveys. The meters were calibrated immediately before and after use with an LDL Model CAL200 acoustical calibrator to ensure the accuracy off the measurements. The equipment used meets all pertinent specifications of the American National Standards Institute for Type 1 sound level meters (ANSI S1.4).

The long-term noise level measurement survey results are summarized in Table 3. The detailed results of the ambient long-term noise level survey are contained in Appendix C in tabular format and graphically in Appendix D. Results from the short-term noise level measurement survey are presented in Table 4.

Table 3
Summary of Long-Term Noise Survey Measurement Results – December 22-23, 2019<sup>1</sup>

			Average M	easured Hou	ırly Noise Le	evels, dBA <sup>3</sup>
			Dayt	ime <sup>4</sup>	Night	ttime <sup>5</sup>
Site <sup>2</sup>	Date	L <sub>dn</sub>	L <sub>eq</sub>	L <sub>max</sub>	$L_{eq}$	L <sub>max</sub>
LT-1: Adjacent to residence at 700	12/22/19	52	51 (40-56)	58 (52-64)	43 (38-48)	57 (48-73)
N. Hopper Road	12/23/19	61	63 (40-74)	63 (53-90)	39 (35-43)	52 (44-66)
LT-2: Adjacent to residence at 585	12/22/19	50	48 (39-52)	58 (49-70)	42 (37-49)	55 (49-78)
N. Hopper Road	12/23/19	57	59 (39-61)	65 (50-80)	39 (34-46)	50 (43-72)

<sup>&</sup>lt;sup>1</sup> Detailed summaries of the noise monitoring results are provided in Appendices C and D.

Source: Bollard Acoustical Consultants, Inc. (2019)

Table 4
Summary of Short-Term Noise Survey Measurement Results – December 21, 2019

	_	Measured Noise Levels, dBA		
Site <sup>1</sup>	Time	$L_{eq}$	L <sub>max</sub>	Notes
ST-1	12:04 p.m.	70	70	Building air handling unit primary noise source
ST-2	12:06 p.m.	75	75	Nearest facility bag house primary noise source
ST-3:	12:08 p.m.	71	72	Facility bag houses primary noise source
ST-4:	12:10 p.m.	76	78	Facility bag houses primary noise source
ST-5:	12:12 p.m.	77	75	Facility bag houses primary noise source
ST-6:	12:14 p.m.	74	75	Facility bag houses primary noise source
ST-7:	12:17 p.m.	88	89	Inside processing building

<sup>&</sup>lt;sup>1</sup> Short-term noise survey locations are identified on Figure 1.

Source: Bollard Acoustical Consultants, Inc. (2019)

<sup>&</sup>lt;sup>2</sup> Long-term noise survey locations are identified on Figure 1.

<sup>&</sup>lt;sup>3</sup> Presented in terms of: Average (Low-High)

<sup>&</sup>lt;sup>4</sup> Daytime hours: 7:00 a.m. to 10:00 p.m.

<sup>&</sup>lt;sup>5</sup> Nighttime hours: 10:00 p.m. to 7:00 a.m.

## **Analysis of Noise Measurement Results**

Inspection of the Appendix D data indicated that the Masroc facility was in operation between approximately 8 am and 5 pm on Monday, December 23<sup>rd</sup>, 2019. Because the facility operations occurred continuously during the 8-am-5 pm period, the county noise standard applicable to noise present between 30 and 60 minutes out of the hour would be appropriate for this evaluation. As noted in Table 1, that standard is 50 dB at nearby residential zones.

Because the project site and neighboring parcels are zoned for agricultural land uses, it is important to note that the Masroc operations would not be subject to the noise standards applicable to residentially zoned lands. As a result, the following analysis is provided for informational purposes only.

As noted on Appendix D, the measured median noise levels associated with Masroc operations were approximately 54 dB and 60 dB at the nearest residences to the north and south, respectively, while the facility equipment was in operation. If the neighboring land uses were subject to the standards applicable to residentially zoned lands, then noise generated by the Masroc facility operations would exceed those standards by approximately 10 dB during daytime hours and 15 dB during nighttime hours at the nearest residence to the south.

As indicated in Table 4, the primary source associated with facility operations during the short-term noise level survey was determined to be the facility bag houses. Specifically, BAC staff noted that the bag house exhaust fans were the primary sources of facility operations noise during the survey.

Should the County determine that noise from Masroc Farms operations is compatible with the intent of the Right-to-Farm Notice, it is likely that noise from hulling and shelling operations at the Masroc facility would be exempted from the noise standards established in the General Plan. However, if the County determines that the Right-to-Farm Notice is not applicable to Masroc Farms operations noise, consideration of noise mitigation measures for the facility equipment would be warranted.

As mentioned previously, the primary noise source associated with facility operations was determined to be the bag house exhaust fans. In order to reduce bag house exhaust fan noise levels, the following equipment mitigation measures could be implemented:

- The construction of localized noise barriers around the bag house exhaust fans.
- The implementation of acoustic curtains and/or sound absorptive panels in the immediate vicinity of the noisiest plant equipment.
- The installation of duct silencers for the bag house exhaust fans.

Should the County determine that Masroc Farms noise levels are excessive at the nearby residences located on neighboring agricultural properties, additional equipment-specific noise measurements and analysis would need to be conducted to determine where such treatments would be required.

### Conclusions and Recommendations

Based on ambient noise level measurements conducted by BAC, Masroc Farms facility hulling and shelling operations noise exposure exceeded Stanislaus County General Plan daytime and nighttime noise level limits at the nearest residential uses. However, the County's Noise Ordinance and Right-to-Farm Ordinance appear to exempt noise generated by agricultural operations such as Masroc Farms. If the County determines that the Right-to-Farm Notice is not applicable to Masroc Farms operations noise, and that the Noise Ordinance provisions do apply to this facility, consideration of noise mitigation measures for the facility equipment would be warranted. In order to comply with the applicable Stanislaus County General Plan noise level limits at the nearest residential uses, a site-specific equipment noise analysis would need to be conducted so that appropriate noise control measures could be identified.

This concludes BAC's environmental noise analysis of Masroc Farms facility hulling and shelling operations in Modesto (Stanislaus County), California. Please contact BAC at (916) 663-0500 or <a href="mailto:paulb@bacnoise.com">paulb@bacnoise.com</a> with any questions regarding this assessment.

## Appendix A Acoustical Terminology

**Acoustics** The science of sound.

Ambient Noise The distinctive acoustical characteristics of a given space consisting of all noise sources

audible at that location. In many cases, the term ambient is used to describe an existing

or pre-project condition such as the setting in an environmental noise study.

**Attenuation** The reduction of an acoustic signal.

**A-Weighting** A frequency-response adjustment of a sound level meter that conditions the output

signal to approximate human response.

**Decibel or dB** Fundamental unit of sound. A Bell is defined as the logarithm of the ratio of the sound

pressure squared over the reference pressure squared. A Decibel is one-tenth of a

Bell.

CNEL Community Noise Equivalent Level. Defined as the 24-hour average noise level with

noise occurring during evening hours (7 - 10 p.m.) weighted by a factor of three and

nighttime hours weighted by a factor of 10 prior to averaging.

**Frequency** The measure of the rapidity of alterations of a periodic signal, expressed in cycles per

second or hertz.

**IIC** Impact Insulation Class (IIC): A single-number representation of a floor/ceiling partition's

impact generated noise insulation performance. The field-measured version of this

number is the FIIC.

Ldn Day/Night Average Sound Level. Similar to CNEL but with no evening weighting.

**Leq** Equivalent or energy-averaged sound level.

**L**max The highest root-mean-square (RMS) sound level measured over a given period of time.

**Loudness** A subjective term for the sensation of the magnitude of sound.

**Masking** The amount (or the process) by which the threshold of audibility is for one sound is

raised by the presence of another (masking) sound.

**Noise** Unwanted sound.

**Peak Noise** The level corresponding to the highest (not RMS) sound pressure measured over a

given period of time. This term is often confused with the "Maximum" level, which is the

highest RMS level.

RT<sub>60</sub> The time it takes reverberant sound to decay by 60 dB once the source has been

removed.

STC Sound Transmission Class (STC): A single-number representation of a partition's noise

insulation performance. This number is based on laboratory-measured, 16-band (1/3-octave) transmission loss (TL) data of the subject partition. The field-measured version

of this number is the FSTC.









### Legend

A: LT-1: Looking south towards facility (37°38′53.15″ N, 120°49′44.22″ W)
B: ST-2: Looking north towards facility bag houses (37°38′47.94″ N, 120°49′42.57″ W)
C: ST-3: Looking west towards facility bag houses (37°38′49.94″ N, 120°49′40.73″ W)
D: ST-6: Looking south towards facility bag houses (37°38′50.69″ N, 120°49′41.69″ W)

Masroc Farms **Hulling & Shelling Operations** Stanislaus County, California

Photographs of Noise Survey Locations

Appendix B



# Appendix C-1 Ambient Noise Monitoring Results - Site LT-1 Masroc Farms Hulling & Shelling Operations - Stanislaus County Sunday, December 22, 2019

Hour	Leq	Lmax	L50	L90
12:00 AM	40	57	38	34
1:00 AM	38	48	37	34
2:00 AM	38	49	36	33
3:00 AM	38	52	37	34
4:00 AM	41	62	39	36
5:00 AM	44	65	42	38
6:00 AM	48	57	47	43
7:00 AM	47	57	46	41
8:00 AM	47	56	46	43
9:00 AM	49	58	48	45
10:00 AM	49	57	48	45
11:00 AM	51	63	49	46
12:00 PM	56	64	55	51
1:00 PM	53	64	52	48
2:00 PM	53	57	52	50
3:00 PM	56	62	55	50
4:00 PM	56	63	56	51
5:00 PM	45	56	44	41
6:00 PM	44	53	44	41
7:00 PM	40	52	39	37
8:00 PM	40	52	39	37
9:00 PM	40	52	38	36
10:00 PM	41	50	41	37
11:00 PM	43	73	38	35

		Statistical Summary					
		Daytime (7 a.m 10 p.m.)			Nighttime (10 p.m 7 a.m.)		
		High	Low	Average	High	Low	Average
Leq	(Average)	56	40	51	48	38	43
Lmax	(Maximum)	64	52	58	73	48	57
L50	(Median)	56	38	47	47	36	39
L90	(Background)	51	36	44	43	33	36

Computed Ldn, dB	52
% Daytime Energy	93%
% Nighttime Energy	7%

GPS Coordinates	37°38'53.15" N		
	120°49'44.22" W		



# Appendix C-2 Ambient Noise Monitoring Results - Site LT-1 Masroc Farms Hulling & Shelling Operations - Stanislaus County Monday, December 23, 2019

Hour	Leq	Lmax	L50	L90
12:00 AM	36	52	35	32
1:00 AM	36	48	35	31
2:00 AM	35	44	35	31
3:00 AM	36	46	35	32
4:00 AM	43	66	37	33
5:00 AM	40	52	40	38
6:00 AM	42	53	41	39
7:00 AM	54	60	54	44
8:00 AM	54	60	54	53
9:00 AM	55	63	55	53
10:00 AM	51	60	50	48
11:00 AM	54	59	54	53
12:00 PM	66	80	60	53
1:00 PM	74	90	69	55
2:00 PM	54	58	54	53
3:00 PM	54	65	54	53
4:00 PM	56	72	55	54
5:00 PM	55	62	55	54
6:00 PM	43	55	41	39
7:00 PM	41	54	40	38
8:00 PM	40	53	39	36
9:00 PM	40	58	39	36
10:00 PM	38	52	37	35
11:00 PM	39	57	38	36

		Statistical Summary					
	Daytim	Daytime (7 a.m 10 p.m.)			Nighttime (10 p.m 7 a.m.)		
	High	Low	Average	High	Low	Average	
Leq (Average)	74	40	63	43	35	39	
Lmax (Maximum)	90	53	63	66	44	52	
L50 (Median)	69	39	52	41	35	37	
L90 (Background)	55	36	48	39	31	34	

Computed Ldn, dB	61
% Daytime Energy	100%
% Nighttime Energy	0%

GPS Coordinates	37°38'53.15" N		
	120°49'44.22" W		



# Appendix C-3 Ambient Noise Monitoring Results - Site LT-2 Masroc Farms Hulling & Shelling Operations - Stanislaus County Sunday, December 22, 2019

Hour	Leq	Lmax	L50	L90
12:00 AM	40	59	38	33
1:00 AM	38	49	36	32
2:00 AM	37	49	34	30
3:00 AM	37	52	35	30
4:00 AM	38	56	36	32
5:00 AM	49	78	39	35
6:00 AM	42	53	41	38
7:00 AM	44	62	42	39
8:00 AM	44	56	43	39
9:00 AM	47	59	47	44
10:00 AM	46	59	45	44
11:00 AM	49	70	46	43
12:00 PM	52	66	50	47
1:00 PM	48	56	47	44
2:00 PM	49	58	49	47
3:00 PM	52	67	51	48
4:00 PM	52	60	52	49
5:00 PM	44	53	43	40
6:00 PM	44	51	44	41
7:00 PM	40	52	38	35
8:00 PM	40	52	39	36
9:00 PM	39	49	38	35
10:00 PM	40	51	39	35
11:00 PM	39	51	38	34

	ſ	Statistical Summary					
		Daytime (7 a.m 10 p.m.)			Nighttime (10 p.m 7 a.m.)		
		High	Low	Average	High	Low	Average
Leq (Average	)	52	39	48	49	37	42
Lmax (Maximui	n)	70	49	58	78	49	55
L50 (Median)		52	38	45	41	34	37
L90 (Backgro	und)	49	35	42	38	30	33

Computed Ldn, dB	50
% Daytime Energy	87%
% Nighttime Energy	13%

GPS Coordinates	37°38'45.99" N		
	120°49'42.07" W		



# Appendix C-4 Ambient Noise Monitoring Results - Site LT-2 Masroc Farms Hulling & Shelling Operations - Stanislaus County Monday, December 23, 2019

			1.50	1.00
Hour	Leq	Lmax	L50	L90
12:00 AM	36	45	34	32
1:00 AM	36	47	35	32
2:00 AM	34	43	33	31
3:00 AM	35	45	33	31
4:00 AM	46	72	36	33
5:00 AM	38	48	38	36
6:00 AM	41	51	40	38
7:00 AM	59	68	59	42
8:00 AM	61	68	61	60
9:00 AM	61	70	60	58
10:00 AM	57	69	56	55
11:00 AM	61	63	61	59
12:00 PM	61	65	61	60
1:00 PM	61	80	61	60
2:00 PM	61	79	60	59
3:00 PM	61	73	60	59
4:00 PM	60	65	60	59
5:00 PM	60	62	60	58
6:00 PM	42	54	41	38
7:00 PM	40	50	40	38
8:00 PM	40	53	39	37
9:00 PM	39	52	38	34
10:00 PM	36	47	35	32
11:00 PM	38	51	36	34

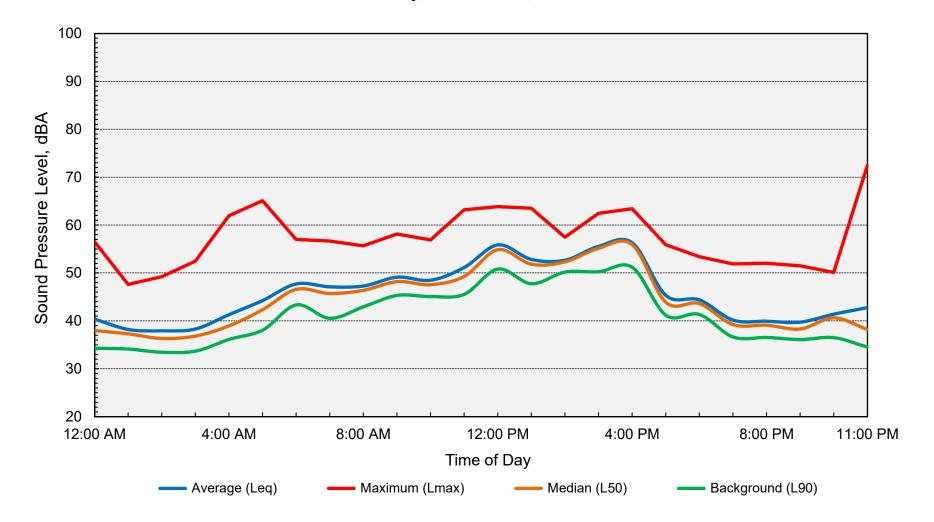
		Statistical Summary					
		Daytime (7 a.m 10 p.m.)			Nighttime (10 p.m 7 a.m.)		
		High	Low	Average	High	Low	Average
Leq	(Average)	61	39	59	46	34	39
Lmax	(Maximum)	80	50	65	72	43	50
L50	(Median)	61	38	55	40	33	35
L90	(Background)	60	34	52	38	31	33

Computed Ldn, dB	57
% Daytime Energy	99%
% Nighttime Energy	1%

GPS Coordinates	37°38'45.99" N		
	120°49'42.07" W		



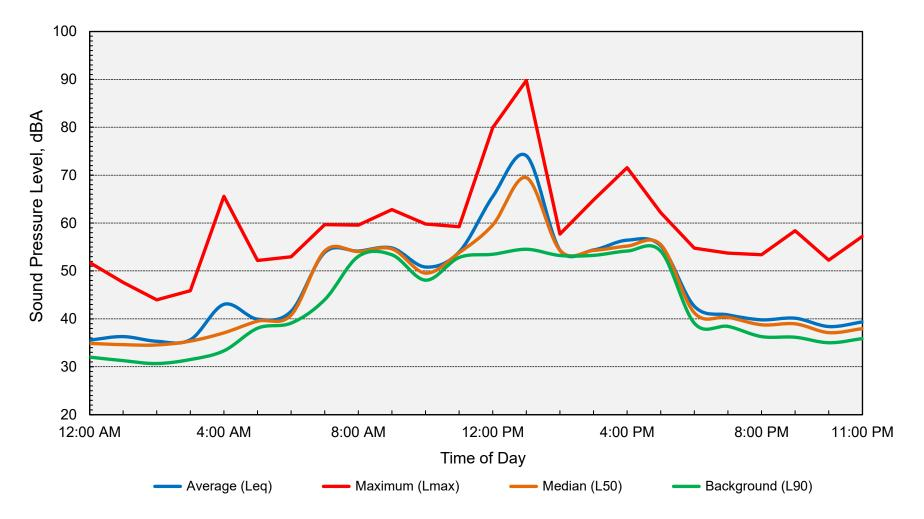
Appendix D-1
Ambient Noise Monitoring Results - Site LT-1
Masroc Farms Hulling & Shelling Operations - Stanislaus County
Sunday, December 22, 2019



Computed Ldn = 52 dB



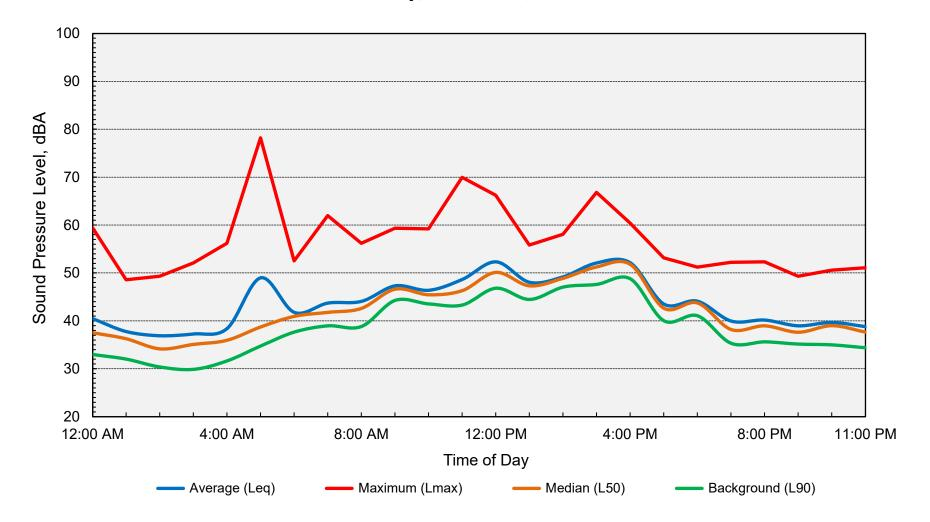
## Appendix D-2 Ambient Noise Monitoring Results - Site LT-1 Masroc Farms Hulling & Shelling Operations - Stanislaus County Monday, December 23, 2019



Computed Ldn = 61 dB



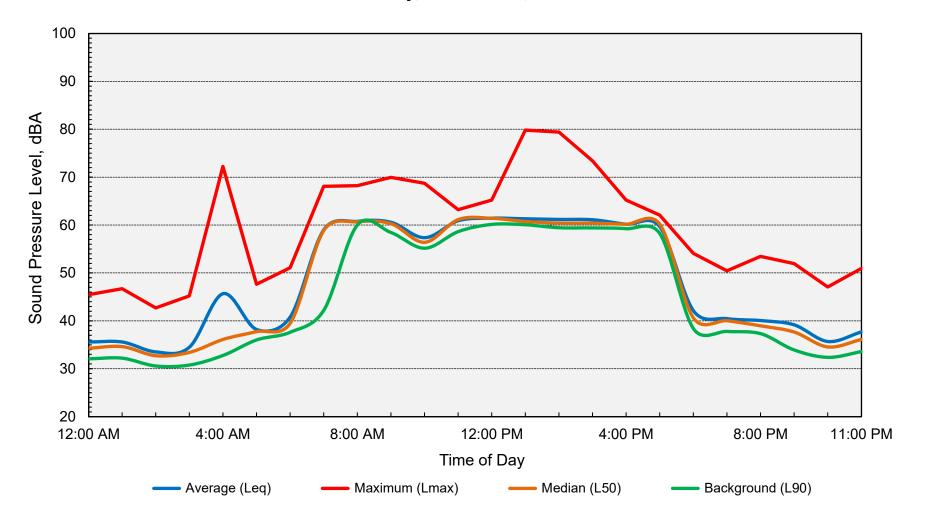
### Appendix D-3 Ambient Noise Monitoring Results - Site LT-2 Masroc Farms Hulling & Shelling Operations - Stanislaus County Sunday, December 22, 2019



Computed Ldn = 50 dB



Appendix D-4
Ambient Noise Monitoring Results - Site LT-2
Masroc Farms Hulling & Shelling Operations - Stanislaus County
Monday, December 23, 2019



Computed Ldn = 57 dB



July 28, 2021

Mr. David Zwald Masroc Farms 616 N. Hopper Road Modesto, CA. 95357

Transmitted via email:

Subject: Status update on noise compliance evaluation for Masroc Farms almond

hulling operation in Stanislaus County, CA.

**BAC Project Number: 2019-256** 

Dear Mr. Zwald:

Per your request, I have prepared this letter to present a status report and recommendations since Bollard Acoustical Consultants, Inc. (BAC) was retained to prepare a noise analysis for your project.

### April 4, 2020:

- BAC completed a written report documenting the results of our December 2019 noise survey conducted at your facility. Our report included conclusions and recommendations for noise mitigation measures.
- The noise surveys concluded that the noise generation of Masroc Farms exceeded the County's noise standards at the nearest residences to the facility by approximately 10 dB during daytime hours and 15 dB during nighttime hours.

### Non-Operational Period of 2020:

• In response to BAC's evaluation, Masroc Farms implemented several noise mitigation measures during the non-operational period (off-season) of 2020. Those measures included the replacement of wood bearings with greaseable bearings, the use of almond crates to create sound barriers along substantial portions of the southern, western and northern site boundaries, replacement of 4 noisy motors on the roof of the operations building, and installation of rubber surfaces at nut drop points (the nuts previously fell on metal hoppers). The figure below illustrates the use of almond boxes to provide acoustical shielding in the direction of nearby residences.

ATTACHMENT II



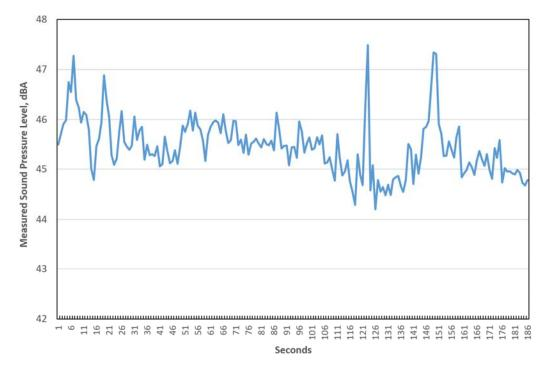
### October 2020:

Following startup of the 2020 almond harvesting/hulling season, BAC returned to Masroc Farms to conduct additional noise testing at the residence located at 548 North Hopper Road (Whitmore Residence), to evaluate the effectiveness of the noise mitigation measures and to determine the state of compliance of Masroc Operations with County noise standards. Photographs of the noise measurement location are shown below:





- The noise measurements were conducted on Friday, October 2<sup>nd</sup>, 2020, with both Debbie Whitmore (resident) and Kristen Anaya (County Planning department), present.
- The test results indicated that the measured average and maximum noise levels attributable to Masroc Farms operations were 45.6 dBA Leq and 47.5 dB dBA Lmax. A graph of the measurement results in the Whitmore backyard is provided below.



- The measured levels at this location were determined to be satisfactory relative to the County's Noise Ordinance 50 dB Leq daytime noise level limit but would have exceeded the County's 45 dB Leq nighttime noise level limit.
- BAC notified Masroc Farms of the test results and recommended that they implement the additional noise mitigation measure of installing bag-house exhaust vent fan silencers.
- Masroc Farms indicated that they would go forward with installation of those silencers during the 2021 off-season.

### November 2020:

- Saxelby Acoustics prepared a noise study report detailing results of noise measurements conducted within the backyard of the Whitmore Residence in September and October of 2020.
- The Saxelby report indicated that noise levels in the Whitmore backyard were essentially 42 dBA with the huller not operating and 48 dB with the huller operating. These data showed very good agreement with the BAC noise measurement results.
- The Saxelby report also indicated that measured average nighttime noise levels within the Whitmore backyard area were approximately 50-52 dBA during 11-day monitoring period.

### Non-Operational Period of 2021 (current period)

- You have indicated that Masroc Farms has reportedly installed the silencers on the bag house exhaust fans.
- Because the operation of the hulling equipment, including the bag houses, would generate considerably different noise levels during harvesting season when the plant is being fed with nuts, the effectiveness of the installation of the new silencers cannot feasibly be evaluated until the next operational season.
- Masroc Farms has retained us to have additional noise measurements conducted during the 2021 operational season to determine if the newly installed mitigation measures have reduced facility noise levels to a state of compliance with County noise standards.

Please contact BAC at 916-663-0500 or <a href="mailto:paulb@bacnoise.com">paulb@bacnoise.com</a> if you have any comments or questions regarding this letter.

Sincerely,

Bollard Acoustical Consultants, Inc.

Paul Bollard
President

### **Environmental Noise Assessment Update**

### Masroc Farms Hulling and Shelling Operations

Modesto (Stanislaus County), California

BAC Job # 2019-256

Prepared For:

Masroc Farms

Attn: David Zwald 616 North Hopper Road Modesto, CA 95357

Prepared By:

**Bollard Acoustical Consultants, Inc.** 

Paul Bollard, President

October 14, 2021



**ATTACHMENT III** 

### Introduction and Project History

The Masroc Farms property is located at 616 North Hopper Road in Modesto (Stanislaus County), California (APN: 009-016-024 & 025). The property contains existing almond orchards and a hulling and shelling facility with associated processing buildings. Existing uses in the vicinity of the facility include agricultural with residences. The Masroc Farms facility and immediate surrounding area is shown on Figure 1.

Due to concerns expressed by local residents regarding the noise generation of the facility, the County of Stanislaus previously requested that a noise analysis be conducted for the operation. In response to that request, Bollard Acoustical Consultants, Inc. (BAC) prepared a noise analysis dated April 2, 2020. In that report, BAC noted that Masroc noise levels exceeded the applicable Stanislaus County Noise Ordinance standards at the neighboring properties.

Following the April 2020 noise study, Masroc Farms has implemented several noise mitigation measures during the non-operational periods (off-season) of 2020 and 2021. Those measures included the replacement of wood bearings with greaseable bearings, the use of almond crates to create sound barriers along substantial portions of the southern, western and northern site boundaries, replacement of 4 noisy motors on the roof of the operations building, installation of rubber surfaces at nut drop points (the nuts previously fell on metal hoppers), and installation bag house fan exhaust silencers.

In August of 2021, BAC returned to Masroc Farms and conducted additional noise measurements at the two closest neighboring properties. This report, which is an update to the 2020 report, contains the results of the August 2021 noise level measurements in addition to acoustical fundamentals and the County's noise standards.

### Noise Fundamentals and Terminology

Noise is often described as unwanted sound. Sound is defined as any pressure variation in air that the human ear can detect. If the pressure variations occur frequently enough (at least 20 times per second), they can be heard and are designated as sound. The number of pressure variations per second is called the frequency of sound and is expressed as cycles per second, or Hertz (Hz). Definitions of acoustical terminology are provided in Appendix A.

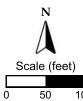
Measuring sound directly in terms of pressure would require a very large and awkward range of numbers. To avoid this, the decibel scale was devised. The decibel scale uses the hearing threshold (20 micropascals of pressure) as a point of reference, defined as 0 dB. Other sound pressures are then compared to the reference pressure, and the logarithm is taken to keep the numbers in a practical range. The decibel scale allows a million-fold increase in pressure to be expressed as 120 dB. Noise levels associated with common noise sources are provided in Figure 2.



Legend

0

Long-Term Noise Measurement Locations



Masroc Farms
Hulling & Shelling Operations
Stanislaus County, California

Site Vicinity & Noise Measurement Locations

Figure 1



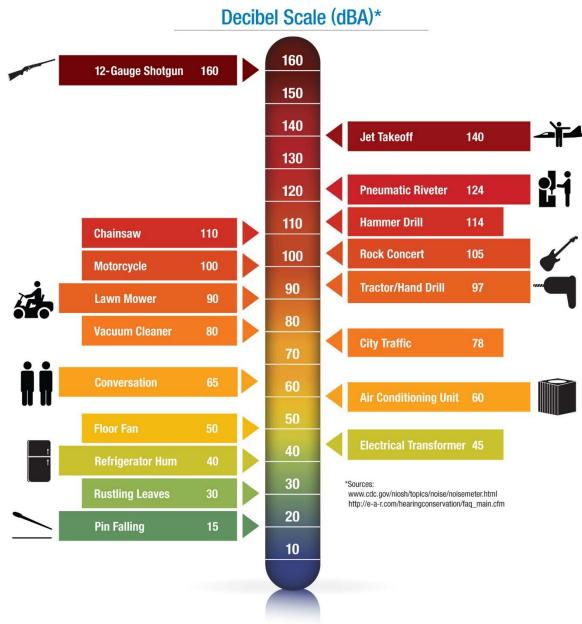


Figure 2
Noise Levels Associated with Common Noise Sources

The perceived loudness of sounds is dependent upon many factors, including sound pressure level and frequency content. However, within the usual range of environmental noise levels, perception of loudness is relatively predictable and can be approximated by filtering the frequency response of a sound level meter by means of the standardized A-weighting network. There is a strong correlation between A-weighted sound levels (expressed as dBA) and community response to noise. For this reason, the A-weighted sound level has become the standard tool of environmental noise assessment. All noise levels reported in this section are in terms of A-weighted levels.

Community noise is commonly described in terms of the ambient noise level, which is defined as the all-encompassing noise level associated with a given noise environment. A common statistical tool to measure the ambient noise level is the average, or equivalent, sound level ( $L_{eq}$ ), over a given time period (usually one hour). The  $L_{eq}$  is the foundation of the composite noise descriptors, day-night average level ( $L_{dn}$ ) and the community noise equivalent level (CNEL) and shows very good correlation with community response to noise for the average person. The median noise level descriptor, denoted  $L_{50}$ , represents the noise level which is exceeded 50% of the hour. In other words, half of the hour ambient conditions are higher than the  $L_{50}$  and the other half are lower than the  $L_{50}$ .

### Criteria for Acceptable Noise Exposure

### **Stanislaus County Noise Ordinance**

Section 10.46 of the Stanislaus County Code contains the County's Noise Ordinance. The sections of the County's Noise Ordinance which would be applicable to this evaluation are reproduced below.

### 10.46.050 Exterior Noise Level Standards

- A. It is unlawful for any person at any location within the unincorporated area of the county to create any noise or to allow the creation of any noise which causes the exterior noise level when measured at any property situated in either the incorporated or unincorporated area of the county to exceed the noise level standards as set forth below (in Table 1):
  - 1. Unless otherwise provided herein, the following exterior noise level standards shall apply to all properties within the designated noise zone:

Table 1
Exterior Noise Level Standards

	Daytime	Nighttime				
Designated Noise Zone	(7:00 a.m. to 10:00 p.m.)	(10:00 p.m. to 7:00 a.m.)				
Noise Sensitive	45	45				
Residential	50	45				
Commercial	60	55				
Industrial	75	75				
Source: Stanislaus County Code Section 10.46.050, Table A.						

2. Exterior noise levels shall not exceed the following cumulative duration allowance standards (shown in Table 2):

Table 2
Cumulative Duration Allowance Standards

Cumulative Duration	Allowance Decibels
Equal to or greater than 30 minutes per hour	Table 1 plus 0 dB
Between 15 and 30 minutes per hour	Table 1 plus 5 dB
Between 5 and 15 minutes per hour	Table 1 plus 10 dB
Between 1 and 5 minutes per hour	Table 1 plus 15 dB
Less than 1 minute per hour	Table 1 plus 20 dB
Source: Stanislaus County Code Section 10.46.050, Table B.	

- Pure Tone Noise, Speech and Music. The exterior noise level standards set forth in Table A shall be reduced by five dB(A) for pure tone noises, noises consisting primarily of speech or music, or reoccurring impulsive noise.
- 4. In the event the measured ambient noise level exceeds the applicable noise level standard above, the ambient noise level shall become the applicable exterior noise level standard.

### B. Noise Zones Defined.

- 1. Noise Sensitive. Any public or private school, hospital, church convalescent home, cemetery, sensitive wildlife habitat, or public library regardless of its location within any land use zoning district.
- 2. Residential. All parcels located within a residential land use zoning district.
- 3. Commercial. All parcels located within a commercial or highway frontage land use zoning district.
- 4. Industrial. All parcels located within an industrial land use zoning district.
- 5. The noise zone definition of any parcel not located within a residential, commercial, highway frontage, or industrial land use zoning district shall be determined by the director of Stanislaus County planning and community development department, or designee, based on the permitted uses of the land use zoning district in which the parcel is located. (Ord. CS 1070 §2, 2010).

### 10.46.080 **Exemptions**

The following sources are exempt from the provisions of this chapter:

H. Agricultural activity, as such term is defined in Section 9.32.010(B), and any operation, facility or appurtenances thereof, that are conducted or maintained on agricultural lands for commercial purposes in a manner consistent with proper and accepted customs and standards as established and followed by similar agricultural operations in Stanislaus County.

In addition to the Noise Ordinance Provisions of County Code Section 10.46 (Noise Control), additional information regarding agricultural uses is provided in Section 9.32 (Agricultural Land Policies). The pertinent section of this part of the County Code is reproduced below.

### 9.32.050 Right-to-farm notice.

A. To provide all property owners with consecutive notice of Stanislaus County's right-to-farm policy, the ordinance codified in this chapter shall be recorded with the clerk recorder of the county.

All persons purchasing lots within the boundaries of this approved map should be prepared to accept the inconveniences associated with agricultural operations, such as noise, odors, flies, dust or fumes. Stanislaus County has determined that such inconveniences shall not be considered to be a nuisance if agricultural operations are consistent with accepted customs and standards.

F. The "right-to-farm notice" shall contain, and be substantially in the form of, the following:

### **Stanislaus County Right-to-Farm Notice**

The County of Stanislaus recognizes and supports the right to farm agricultural lands in a manner consistent with accepted customs and standards. Residents of property on or near agricultural land should be prepared to accept the inconveniences or discomforts associated with agricultural operations, including but not limited to noise, odors, flies, dust, the operation of machinery of any kind during any 24-hour period (including aircraft), the storage and disposal of manure, and the application by spraying or otherwise of chemical fertilizers, soil amendments, herbicides and pesticides. Stanislaus County has determined that inconveniences or discomforts associated with such agricultural operations shall not be considered to be a nuisance if such operations are consistent with accepted customs and standards.

In light of Code Section 10.46.080, which exempts agricultural uses from the provisions of the Noise Ordinance (including the exterior noise standards), and the County's Right-to-Farm Ordinance, it remains BAC's opinion that the Masroc Farms seasonal hulling and shelling operations would be exempt from the numeric noise standards. Following the submittal of the April 2020 noise which presented the exemption and right-to-farm ordinance provisions cited above, County Planning Department Staff determined that the exemption and Right-to-Farm Ordinance cited above are not applicable to the Masroc Farms operation. As a result, this analysis addresses compliance with the County's noise standards shown in Tables 1 and 2.

### Masroc Farms Noise Survey Methodology and Results

To quantify the ambient noise environment at the two nearest residences within the Masroc Farms facility vicinity, BAC conducted a long-term (24-hour) noise level measurements at the locations identified on Figure 1 from December 22-23, 2019. In addition to the long-term noise surveys, short-term (1-minute) noise level measurements were conducted at the locations identified on Figure 1 on December 21, 2019. The short-term noise level survey locations are identified as sites ST-1 through ST-7 on Figure 1. Photographs of the noise level survey locations are provided in Appendix B.

Larson-Davis Laboratories (LDL) Model 820 precision integrating sound level meters were used to complete the August 2021 noise level measurement surveys. The meters were calibrated immediately before and after use with an LDL Model CAL200 acoustical calibrator to ensure the

accuracy of the measurements. The equipment used meets all pertinent specifications of the American National Standards Institute for Type 1 sound level meters (ANSI S1.4).

The detailed results of the ambient noise level survey are contained in Appendix C in tabular format and graphically in Appendix D.

### Analysis of Noise Measurement Results

Inspection of the Appendix D data indicated that the Masroc facility was in continuous operation during the noise survey period with the exception of Sunday, August  $29^{th}$  at 7am to Monday, August  $30^{th}$ , 2021. During the periods when the facility were in operation, the measured daytime noise levels attributable to the facility were in compliance with the County's 50 dB  $L_{50}$  and 70 dB  $L_{max}$  daytime noise standards at the nearest residences. In addition, the measured maximum noise levels generated by the facility were determined to be in compliance with the County's 65 dB  $L_{max}$  nighttime standard at those residences. However, the measured nighttime median noise levels generated by the facility were found to exceed the County's 45 dB  $L_{50}$  nighttime noise standard at the nearest residence to the south.

As mentioned previously, the facility operator has implemented several noise control measures at this facility, including the replacement of wood bearings with greaseable bearings, the use of almond crates to create sound barriers along substantial portions of the southern, western and northern site boundaries, replacement of 4 noisy motors on the roof of the operations building, installation of rubber surfaces at nut drop points (the nuts previously fell on metal hoppers), and installation bag house fan exhaust silencers.

By comparing the current noise measurement results to the 2019 measurement results, BAC determined that these noise control measures resulted in a 5 dB decrease in noise levels at the nearest residence to the north and a 10 dB decrease in noise levels at the nearest residences to the south. However, BAC is unable identify additional feasible noise mitigation measures which could be implemented to further reduce facility noise levels to a state of compliance with the County's 45 dB  $L_{50}$  nighttime noise level standard at the residence to the south. As a result, unless a variance can be obtained to allow the current operations to continue to occur during nighttime hours despite exceeding the County Noise Ordinance standard by 5 dB at the nearest residences to the south, then operations at this facility would be required to be limited to daytime hours of 7 am - 10 pm.

### Conclusions and Recommendations

Based on ambient noise level measurements conducted by BAC, Masroc Farms facility hulling and shelling operations noise exposure exceeded Stanislaus County Noise Ordinance nighttime noise level limits at the nearest residential use to the south of the facility.

At this time, BAC is unable identify additional feasible noise mitigation measures which could be implemented to further reduce facility noise levels to a state of compliance with the County's 45 dB  $L_{50}$  nighttime noise level standard at the residence to the south. As a result, unless a variance can be obtained to allow the current operations to continue to occur during nighttime hours despite exceeding the County Noise Ordinance standard by 5 dB at the nearest residences to the south, then operations at this facility would be required to be limited to daytime hours of 7 am - 10 pm.

This concludes BAC's environmental noise analysis update of Masroc Farms facility hulling and shelling operations in Modesto (Stanislaus County), California. Please contact BAC at (530) 537-2328 or <a href="mailto:paulb@bacnoise.com">paulb@bacnoise.com</a> with any questions regarding this assessment.

Appendix A

**Acoustical Terminology** 

**Acoustics** The science of sound.

Ambient Noise The distinctive acoustical characteristics of a given space consisting of all noise sources audible at that location. In many cases, the term ambient is used to describe an existing

or pre-project condition such as the setting in an environmental noise study.

**Attenuation** The reduction of an acoustic signal.

**A-Weighting** A frequency-response adjustment of a sound level meter that conditions the output signal

to approximate human response.

**Decibel or dB** Fundamental unit of sound, A Bell is defined as the logarithm of the ratio of the sound

pressure squared over the reference pressure squared. A Decibel is one-tenth of a Bell.

CNEL Community Noise Equivalent Level. Defined as the 24-hour average noise level with

noise occurring during evening hours (7 - 10 p.m.) weighted by a factor of three and

nighttime hours weighted by a factor of 10 prior to averaging.

**Frequency** The measure of the rapidity of alterations of a periodic signal, expressed in cycles per

second or hertz.

Ldn Day/Night Average Sound Level. Similar to CNEL but with no evening weighting.

**Leq** Equivalent or energy-averaged sound level.

Lmax The highest root-mean-square (RMS) sound level measured over a given period of time.

**Loudness** A subjective term for the sensation of the magnitude of sound.

Masking The amount (or the process) by which the threshold of audibility is for one sound is raised

by the presence of another (masking) sound.

Noise Unwanted sound.

Peak Noise The level corresponding to the highest (not RMS) sound pressure measured over a given

period of time. This term is often confused with the Maximum level, which is the highest

RMS level.

RT<sub>60</sub> The time it takes reverberant sound to decay by 60 dB once the source has been

removed.

Sabin The unit of sound absorption. One square foot of material absorbing 100% of incident

sound has an absorption of 1 sabin.

**SEL** A rating, in decibels, of a discrete event, such as an aircraft flyover or train passby, that

compresses the total sound energy of the event into a 1-s time period.

Threshold of Hearing

The lowest sound that can be perceived by the human auditory system, generally


considered to be 0 dB for persons with perfect hearing.

Threshold

Approximately 120 dB above the threshold of hearing.

of Pain







Legend

A: LT-1 B: LT-2 Masroc Farms
Hulling & Shelling Operations
Stanislaus County, California

Photographs of Noise Survey Locations

Appendix B



## Appendix C-1 Ambient Noise Monitoring Results Masroc Farms Huller Operations - Stanislaus County, California - Site 1 Friday, August 27, 2021

Hour	Leq	Lmax	L50	L90
12:00 AM				
1:00 AM				
2:00 AM				
3:00 AM				
4:00 AM				
5:00 AM				
6:00 AM				
7:00 AM				
8:00 AM				
9:00 AM				
10:00 AM				
11:00 AM				
12:00 PM				
1:00 PM				
2:00 PM	47	60	45	44
3:00 PM	47	65	45	44
4:00 PM	46	60	46	44
5:00 PM	48	65	46	45
6:00 PM	47	57	46	45
7:00 PM	48	62	48	47
8:00 PM	49	56	48	47
9:00 PM	49	53	49	47
10:00 PM	49	56	48	47
11:00 PM	49	53	49	48

		Statistical Summary						
		Daytime (7 a.m 10 p.m.)			Nighttim	ne (10 p.m	- 7 a.m.)	
		High	High Low Average			Low	Average	
Leq	(Average)	49	46	45	49	49	42	
Lmax	(Maximum)	65	53	60	56	53	55	
L50	(Median)	49	45	47	49	48	48	
L90	(Background)	47	44	45	48	47	47	

Computed DNL, dB	49
% Daytime Energy	75%
% Nighttime Energy	25%

GPS Coordinates	37°38'53.18"N
GPS Coordinates	120°49'43.86"W



# Appendix C-2 Ambient Noise Monitoring Results Masroc Farms Huller Operations - Stanislaus County, California - Site 1 Saturday, August 28, 2021

Hour	Leq	Lmax	L50	L90
12:00 AM	49	54	48	47
1:00 AM	47	52	47	46
2:00 AM	47	52	47	46
3:00 AM	48	51	48	47
4:00 AM	48	51	48	47
5:00 AM	48	51	48	47
6:00 AM	48	56	48	47
7:00 AM	50	62	49	48
8:00 AM	49	57	49	47
9:00 AM	48	60	48	46
10:00 AM	49	61	47	46
11:00 AM	46	54	46	45
12:00 PM	46	55	45	44
1:00 PM	47	60	46	44
2:00 PM	48	64	46	45
3:00 PM	47	58	46	44
4:00 PM	51	66	48	46
5:00 PM	49	62	47	45
6:00 PM	50	65	48	46
7:00 PM	49	63	48	46
8:00 PM	48	51	48	47
9:00 PM	48	55	48	47
10:00 PM	48	55	48	47
11:00 PM	47	51	47	46

		Statistical Summary						
		Daytime (7 a.m 10 p.m.)			Nighttim	ne (10 p.m	- 7 a.m.)	
		High	High Low Average			Low	Average	
Leq	(Average)	51	46	48	49	47	48	
Lmax	(Maximum)	66	51	59	56	51	53	
L50	(Median)	49	45	47	48	47	48	
L90	(Background)	48	44	46	47	46	47	

Computed DNL, dB	54
% Daytime Energy	65%
% Nighttime Energy	35%

GPS Coordinates	37°38'53.18"N
GPS Coordinates	120°49'43.86"W



## Appendix C-3 Ambient Noise Monitoring Results Masroc Farms Huller Operations - Stanislaus County, California - Site 1 Sunday, August 29, 2021

Hour	Leq	Lmax	L50	L90
12:00 AM	47	57	47	46
1:00 AM	47	54	47	46
2:00 AM	47	51	47	46
3:00 AM	48	53	48	47
4:00 AM	48	53	48	47
5:00 AM	48	56	48	47
6:00 AM	48	54	48	46
7:00 AM	42	54	41	38
8:00 AM	51	76	41	39
9:00 AM	44	68	39	37
10:00 AM	47	65	37	35
11:00 AM	38	55	34	31
12:00 PM	40	62	35	32
1:00 PM	40	56	35	32
2:00 PM	42	60	40	31
3:00 PM	41	51	41	32
4:00 PM	40	52	41	33
5:00 PM	40	55	40	34
6:00 PM	42	63	41	36
7:00 PM	40	56	40	36
8:00 PM	40	49	40	36
9:00 PM	40	50	39	35
10:00 PM	40	52	40	36
11:00 PM	38	51	37	33

		Statistical Summary						
		Daytime (7 a.m 10 p.m.)			Nighttim	ne (10 p.m	- 7 a.m.)	
		High	High Low Average			Low	Average	
Leq	(Average)	51	38	44	48	38	47	
Lmax	(Maximum)	76	49	58	57	51	53	
L50	(Median)	41	34	39	48	37	46	
L90	(Background)	39	31	34	47	33	44	

Computed DNL, dB	53
% Daytime Energy	44%
% Nighttime Energy	56%

GPS Coordinates	37°38'53.18"N
GPS Coordinates	120°49'43.86"W



# Appendix C-4 Ambient Noise Monitoring Results Masroc Farms Huller Operations - Stanislaus County, California - Site 1 Monday, August 30, 2021

Hour	Leq	Lmax	L50	L90
12:00 AM	37	48	35	33
1:00 AM	35	43	34	32
2:00 AM	35	45	34	33
3:00 AM	36	46	34	33
4:00 AM	37	49	35	34
5:00 AM	39	51	39	36
6:00 AM	49	60	49	46
7:00 AM		Anomalo	ous Data	
8:00 AM		Allomaid	Jus Dala	
9:00 AM	50	63	49	47
10:00 AM	50	69	48	46
11:00 AM	50	68	47	46
12:00 PM	48	62	46	45
1:00 PM	50	68	47	45
2:00 PM	49	67	47	45
3:00 PM	48	60	47	45
4:00 PM	51	68	48	46
5:00 PM	51	67	47	45
6:00 PM	48	63	47	45
7:00 PM	48	51	48	46
8:00 PM	47	53	47	46
9:00 PM	47	50	46	45
10:00 PM	47	53	47	45
11:00 PM	48	57	47	46

		Statistical Summary					
		Daytime (7 a.m 10 p.m.)			Nighttim	ne (10 p.m	- 7 a.m.)
		High	High Low Average			Low	Average
Leq	(Average)	51	47	49	49	35	44
Lmax	(Maximum)	69	50	62	60	43	50
L50	(Median)	49	46	47	49	34	39
L90	(Background)	47	45	46	46	32	38

Computed DNL, dB	51
% Daytime Energy	84%
% Nighttime Energy	16%

GPS Coordinates	37°38'53.18"N
GPS Coordinates	120°49'43.86"W



### Appendix C-5 Ambient Noise Monitoring Results Masroc Farms Huller Operations - Stanislaus County, California - Site 1 Tuesday, August 31, 2021

Hour	Leq	Lmax	L50	L90
12:00 AM	48	52	48	47
1:00 AM	49	56	49	47
2:00 AM	49	52	49	47
3:00 AM	49	53	49	48
4:00 AM	47	51	47	46
5:00 AM	48	51	48	47
6:00 AM	51	61	50	48
7:00 AM	55	64	55	48
8:00 AM	51	65	49	47
9:00 AM	50	64	48	46
10:00 AM	50	63	47	45
11:00 AM	49	62	47	45
12:00 PM	48	59	46	44
1:00 PM	49	66	46	44
2:00 PM	51	64	47	45
3:00 PM	54	63	47	44
4:00 PM				
5:00 PM				
6:00 PM				
7:00 PM				
8:00 PM				
9:00 PM				
10:00 PM				
11:00 PM				

		Statistical Summary						
		Daytime (7 a.m 10 p.m.)			Nighttim	ne (10 p.m	- 7 a.m.)	
		High	High Low Average			Low	Average	
Leq	(Average)	55	48	49	51	47	48	
Lmax	(Maximum)	66	59	63	61	51	54	
L50	(Median)	55	46	48	50	47	48	
L90	(Background)	48	44	46	48	46	47	

Computed DNL, dB	54
% Daytime Energy	69%
% Nighttime Energy	31%

GPS Coordinates	37°38'53.18"N
GPS Coordinates	120°49'43.86"W



## Appendix C-6 Ambient Noise Monitoring Results Masroc Farms Huller Operations - Stanislaus County, California - Site 2 Friday, August 27, 2021

Hour	Leq	Lmax	L50	L90
12:00 AM				
1:00 AM				
2:00 AM				
3:00 AM				
4:00 AM				
5:00 AM				
6:00 AM				
7:00 AM				
8:00 AM				
9:00 AM				
10:00 AM				
11:00 AM				
12:00 PM				
1:00 PM				
2:00 PM	51	69	50	49
3:00 PM	51	70	50	49
4:00 PM	51	71	50	49
5:00 PM	50	60	49	48
6:00 PM	50	62	50	49
7:00 PM	51	56	51	50
8:00 PM	51	57	51	50
9:00 PM	52	58	52	51
10:00 PM	52	62	52	51
11:00 PM	52	56	52	51

	Statistical Summary					
	Daytime (7 a.m 10 p.m.)			Nighttim	ne (10 p.m	- 7 a.m.)
	High	High Low Average			Low	Average
Leq (Average)	52	50	48	52	52	45
Lmax (Maximum)	71	56	63	62	56	59
L50 (Median)	52	49	50	52	52	52
L90 (Background)	51	48	49	51	51	51

Computed DNL, dB	52
% Daytime Energy	76%
% Nighttime Energy	24%

GPS Coordinates	37°38'45.81"N	
	120°49'42.49"W	



### Appendix C-7 Ambient Noise Monitoring Results Masroc Farms Huller Operations - Stanislaus County, California - Site 2 Saturday, August 28, 2021

Hour	Leq	Lmax	L50	L90
12:00 AM	52	55	52	50
1:00 AM	52	59	52	51
2:00 AM	51	58	51	50
3:00 AM	51	54	51	50
4:00 AM	51	61	51	50
5:00 AM	51	58	51	50
6:00 AM	51	61	51	50
7:00 AM	52	59	51	50
8:00 AM	51	56	51	50
9:00 AM	50	62	50	49
10:00 AM	51	62	50	49
11:00 AM	52	75	50	48
12:00 PM	53	62	50	49
1:00 PM	50	62	50	49
2:00 PM	50	59	50	49
3:00 PM	50	62	50	49
4:00 PM	51	66	50	49
5:00 PM	51	60	51	50
6:00 PM	51	60	51	50
7:00 PM	52	60	52	51
8:00 PM	52	59	52	51
9:00 PM	53	62	53	52
10:00 PM	52	63	52	51
11:00 PM	51	62	51	51

		Statistical Summary						
		Daytime (7 a.m 10 p.m.)			Nighttim	ne (10 p.m	- 7 a.m.)	
		High	High Low Average			Low	Average	
Leq	(Average)	53	50	51	52	51	51	
Lmax	(Maximum)	75	56	62	63	54	59	
L50	(Median)	53	50	51	52	51	51	
L90	(Background)	52	48	50	51	50	50	

Computed DNL, dB	58
% Daytime Energy	62%
% Nighttime Energy	38%

GPS Coordinates	37°38'45.81"N		
	120°49'42.49"W		



## Appendix C-8 Ambient Noise Monitoring Results Masroc Farms Huller Operations - Stanislaus County, California - Site 2 Sunday, August 29, 2021

Hour	Leq	Lmax	L50	L90
12:00 AM	51	55	51	50
1:00 AM	52	64	52	51
2:00 AM	52	64	52	51
3:00 AM	53	58	53	52
4:00 AM	52	66	52	51
5:00 AM	52	55	52	51
6:00 AM	53	68	53	51
7:00 AM	44	67	40	38
8:00 AM	44	61	40	37
9:00 AM	46	69	39	36
10:00 AM	47	70	36	33
11:00 AM	48	75	39	33
12:00 PM	40	58	35	32
1:00 PM	52	80	38	32
2:00 PM	48	69	35	32
3:00 PM	45	60	40	33
4:00 PM	43	57	39	34
5:00 PM	41	62	36	34
6:00 PM	41	60	37	35
7:00 PM	40	58	37	35
8:00 PM	38	50	38	37
9:00 PM	38	50	37	36
10:00 PM	39	53	38	37
11:00 PM	39	48	38	36

		Statistical Summary						
		Daytime (7 a.m 10 p.m.)			Nighttim	ne (10 p.m	- 7 a.m.)	
		High	High Low Average			Low	Average	
Leq	(Average)	52	38	46	53	39	51	
Lmax	(Maximum)	80	50	63	68	48	59	
L50	(Median)	40	35	38	53	38	49	
L90	(Background)	38	32	35	52	36	48	

Computed DNL, dB	57
% Daytime Energy	31%
% Nighttime Energy	69%

GPS Coordinates	37°38'45.81"N	
GPS Coordinates	120°49'42.49"W	



# Appendix C-9 Ambient Noise Monitoring Results Masroc Farms Huller Operations - Stanislaus County, California - Site 2 Monday, August 30, 2021

Hour	Leq	Lmax	L50	L90
12:00 AM	38	47	37	36
1:00 AM	36	42	36	35
2:00 AM	36	44	36	34
3:00 AM	35	46	35	34
4:00 AM	37	49	36	35
5:00 AM	40	50	39	37
6:00 AM	52	61	52	46
7:00 AM	53	61	53	52
8:00 AM	52	60	52	51
9:00 AM	52	58	51	50
10:00 AM	51	60	51	50
11:00 AM	51	57	50	49
12:00 PM	51	58	50	49
1:00 PM	51	58	51	50
2:00 PM	51	61	51	49
3:00 PM	52	57	51	50
4:00 PM	52	65	51	50
5:00 PM	52	66	51	50
6:00 PM	51	61	51	50
7:00 PM	52	59	51	50
8:00 PM	52	58	52	51
9:00 PM	52	57	52	51
10:00 PM	51	55	51	50
11:00 PM	52	61	52	51

		Statistical Summary						
		Daytime (7 a.m 10 p.m.)			Nighttim	ne (10 p.m	- 7 a.m.)	
		High	High Low Average			Low	Average	
Leq	(Average)	53	51	51	52	35	47	
Lmax	(Maximum)	66	57	60	61	42	50	
L50	(Median)	53	50	51	52	35	42	
L90	(Background)	52	49	50	51	34	40	

Computed DNL, dB	55
% Daytime Energy	82%
% Nighttime Energy	18%

GPS Coordinates	37°38'45.81"N	
	120°49'42.49"W	



## Appendix C-10 Ambient Noise Monitoring Results Masroc Farms Huller Operations - Stanislaus County, California - Site 2 Tuesday, August 31, 2021

Hour	Leq	Lmax	L50	L90
12:00 AM	52	67	52	51
1:00 AM	52	61	52	50
2:00 AM	53	55	53	51
3:00 AM	53	59	53	52
4:00 AM	51	53	51	50
5:00 AM	52	55	52	51
6:00 AM	53	64	53	52
7:00 AM	53	71	53	52
8:00 AM	52	67	52	51
9:00 AM	52	58	52	51
10:00 AM	51	62	51	50
11:00 AM	51	60	51	50
12:00 PM	51	59	51	50
1:00 PM	52	64	51	50
2:00 PM	51	66	51	49
3:00 PM	53	74	51	50
4:00 PM				
5:00 PM				
6:00 PM				
7:00 PM				
8:00 PM				
9:00 PM				
10:00 PM				
11:00 PM				

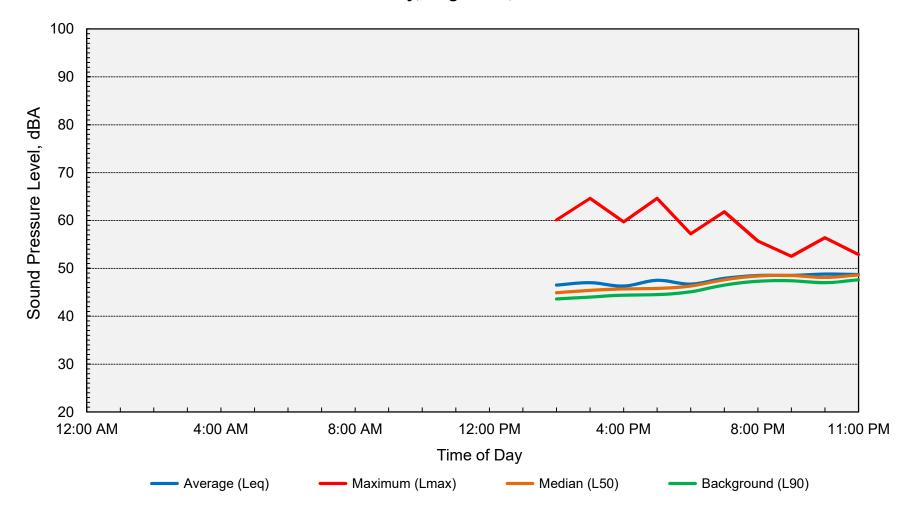
		Statistical Summary					
		Daytime (7 a.m 10 p.m.)		Nighttim	ne (10 p.m	- 7 a.m.)	
		High	Low	Average	High	Low	Average
Leq	(Average)	53	51	50	53	51	51
Lmax	(Maximum)	74	58	65	67	53	59
L50	(Median)	53	51	51	53	51	52
L90	(Background)	52	49	50	52	50	51

Computed DNL, dB	57
% Daytime Energy	55%
% Nighttime Energy	45%

GPS Coordinates	37°38'45.81"N	
	120°49'42.49"W	



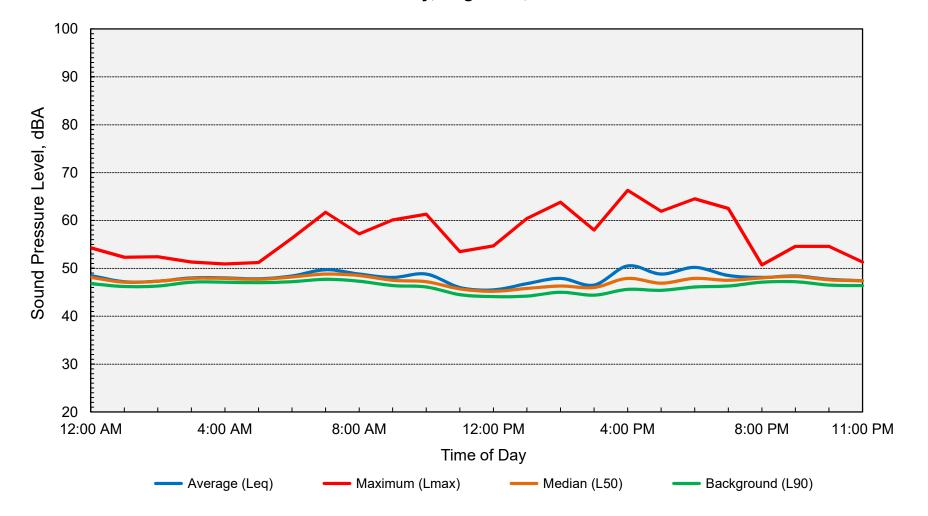
### Appendix D-1 Ambient Noise Monitoring Results Masroc Farms Huller Operations - Stanislaus County, California - Site 1 Friday, August 27, 2021



Computed DNL = 49 dB



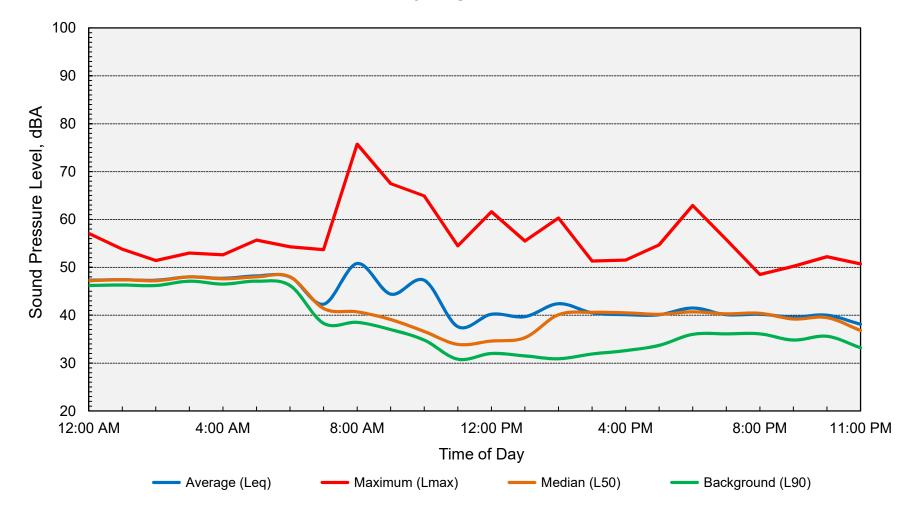
### Appendix D-2 Ambient Noise Monitoring Results Masroc Farms Huller Operations - Stanislaus County, California - Site 1 Saturday, August 28, 2021



Computed DNL = 54 dB



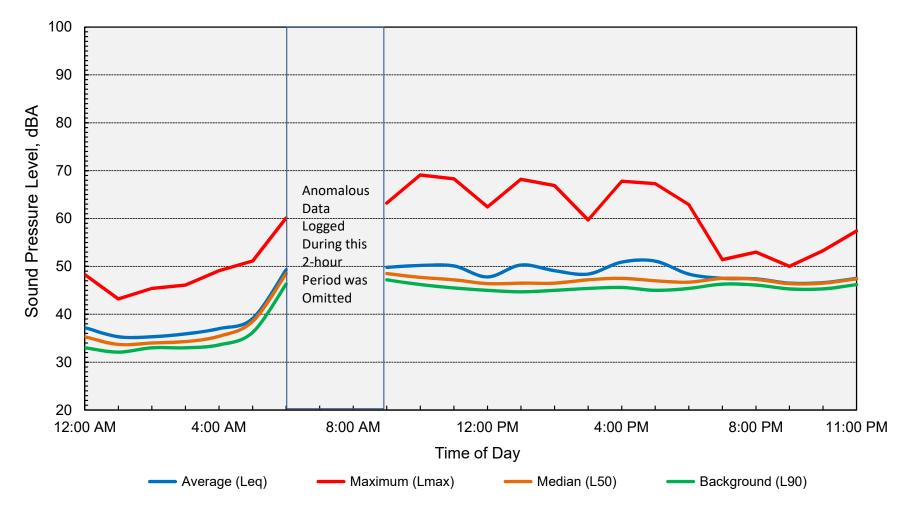
### Appendix D-3 Ambient Noise Monitoring Results Masroc Farms Huller Operations - Stanislaus County, California - Site 1 Sunday, August 29, 2021







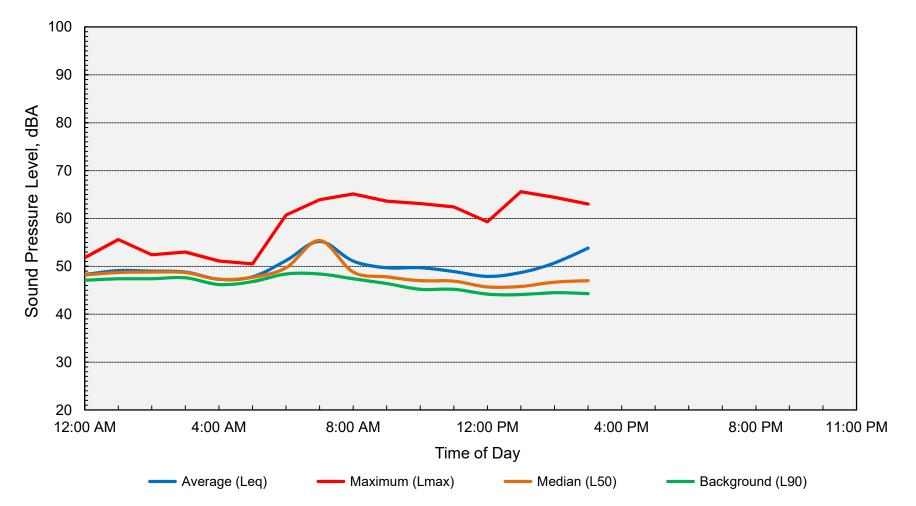
## Appendix D-4 Ambient Noise Monitoring Results Masroc Farms Huller Operations - Stanislaus County, California - Site 1 Monday, August 30, 2021



Computed DNL = 51 dB



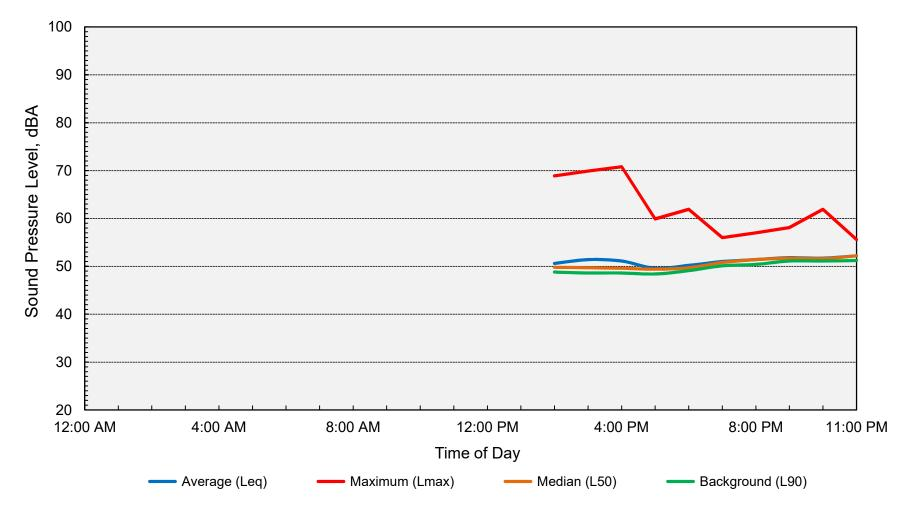
## Appendix D-5 Ambient Noise Monitoring Results Masroc Farms Huller Operations - Stanislaus County, California - Site 1 Tuesday, August 31, 2021



Computed DNL = 54 dB



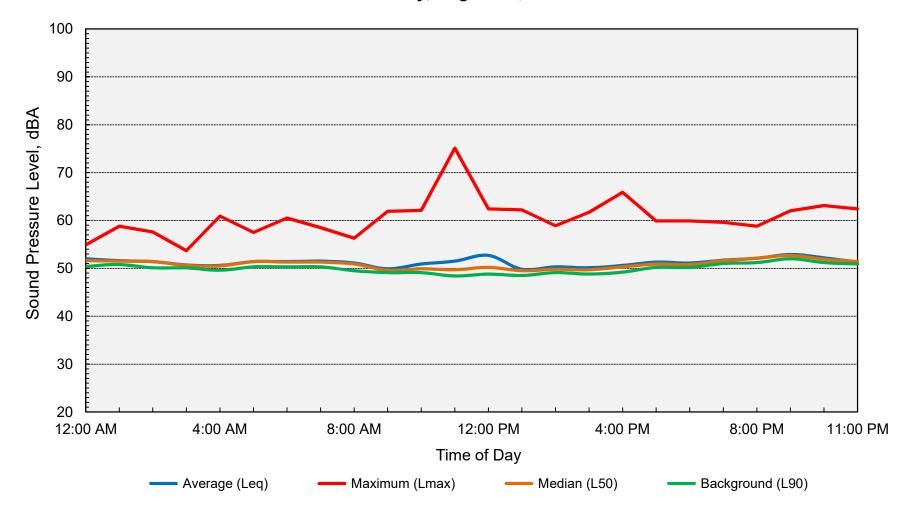
## Appendix D-6 Ambient Noise Monitoring Results Masroc Farms Huller Operations - Stanislaus County, California - Site 2 Friday, August 27, 2021



Computed DNL = 52 dB



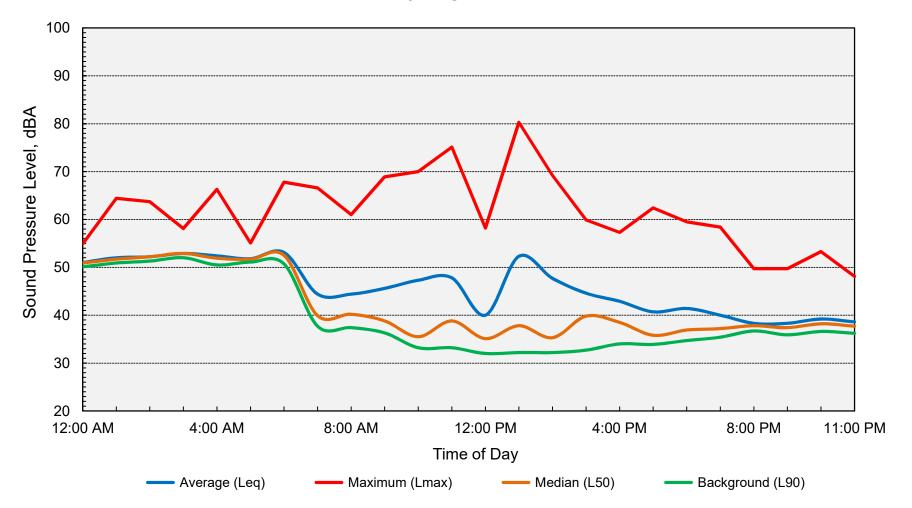
### Appendix D-7 Ambient Noise Monitoring Results Masroc Farms Huller Operations - Stanislaus County, California - Site 2 Saturday, August 28, 2021



Computed DNL = 58 dB



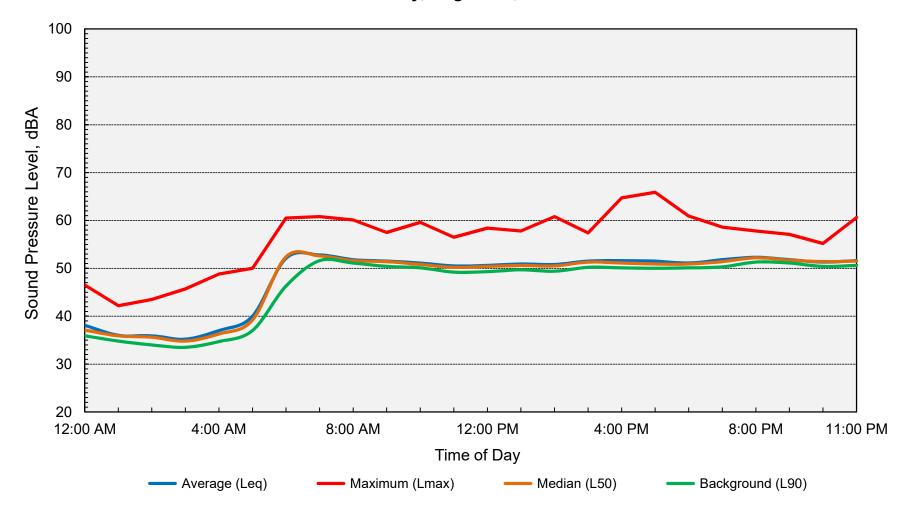
## Appendix D-8 Ambient Noise Monitoring Results Masroc Farms Huller Operations - Stanislaus County, California - Site 2 Sunday, August 29, 2021



Computed DNL = 57 dB



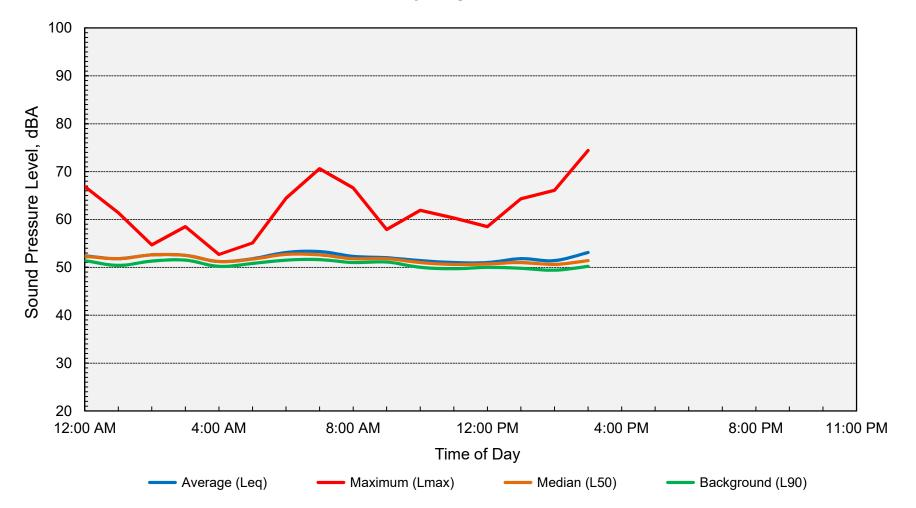
### Appendix D-9 Ambient Noise Monitoring Results Masroc Farms Huller Operations - Stanislaus County, California - Site 2 Monday, August 30, 2021



Computed DNL = 55 dB



# Appendix D-10 Ambient Noise Monitoring Results Masroc Farms Huller Operations - Stanislaus County, California - Site 2 Tuesday, August 31, 2021



Computed DNL = 57 dB



## **Environmental Noise Assessment Update**

## Masroc Farms Hulling and Shelling Operations

Modesto (Stanislaus County), California

BAC Job # 2019-256

Prepared For:

Masroc Farms

Attn: David Zwald 616 North Hopper Road Modesto, CA 95357

Prepared By:

**Bollard Acoustical Consultants, Inc.** 

Paul Bollard, President

October 25, 2024



**ATTACHMENT IV** 

## Introduction and Project History

The Masroc Farms property is located at 616 North Hopper Road in Modesto (Stanislaus County), California (APN: 009-016-024 & 025). The property contains existing almond orchards and a hulling and shelling facility with associated processing buildings. Existing uses in the vicinity of the facility include agricultural with residences. The Masroc Farms facility and immediate surrounding area is shown on Figure 1.

Bollard Acoustical Consultants, Inc. (BAC) has conducted noise level measurements at the nearest residents to Masroc Farms at various times in recent years. Those survey results indicated that Masroc noise levels exceeded the applicable Stanislaus County Noise Ordinance standards at the neighboring properties.

Following the previous noise surveys, Masroc Farms implemented several noise mitigation measures during the non-operational (off-season) periods. Those measures included the replacement of wood bearings with greaseable bearings, the use of almond crates to create sound barriers along substantial portions of the site boundaries, replacement of 4 noisy motors on the roof of the operations building, installation of rubber surfaces at nut drop points (the nuts previously fell on metal hoppers), and installation bag house fan exhaust silencers.

During the most recent period (2024) between almond harvesting seasons, Masroc Farms utilized additional stacking of almond crates to serve as noise barriers, they installed plywood noise barriers at rooftop elevators, created an acoustic screen using rubber belts by the pre-cleaner, and constructed an acoustic enclosure around a loud motor on the auger line. In addition, Masroc plans to replace that louder motor during the next off-season with a quieter motor.

In September of 2024, BAC returned to Masroc Farms and conducted additional noise measurements at the nearest neighboring property to the south. This report contains the results of the September 2024 noise level measurements in addition to acoustical fundamentals and the County's noise standards.

## Noise Fundamentals and Terminology

Noise is often described as unwanted sound. Sound is defined as any pressure variation in air that the human ear can detect. If the pressure variations occur frequently enough (at least 20 times per second), they can be heard and are designated as sound. The number of pressure variations per second is called the frequency of sound and is expressed as cycles per second, or Hertz (Hz). Definitions of acoustical terminology are provided in Appendix A.



Legend

Long-Term Noise Measurement Location



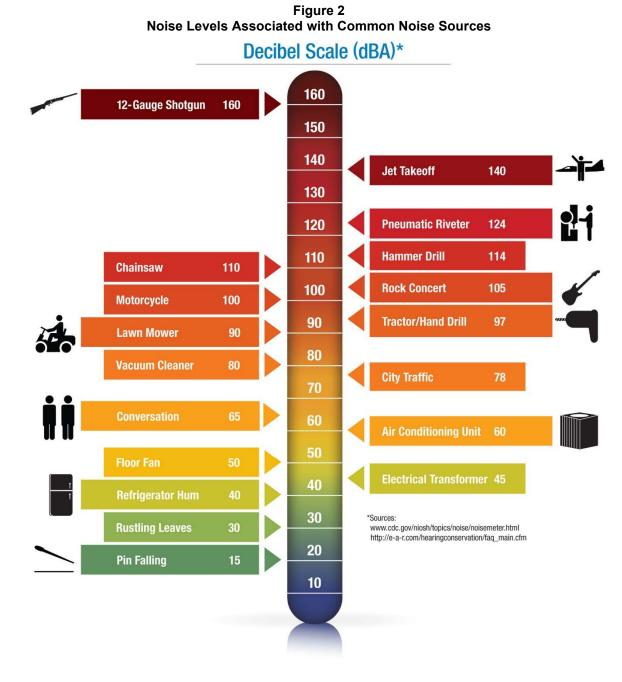
Masroc Farms
Hulling & Shelling Operations
Stanislaus County, California

Site Vicinity & Noise Measurement Locations

Figure 1



Measuring sound directly in terms of pressure would require a very large and awkward range of numbers. To avoid this, the decibel scale was devised. The decibel scale uses the hearing threshold (20 micropascals of pressure) as a point of reference, defined as 0 dB. Other sound pressures are then compared to the reference pressure, and the logarithm is taken to keep the numbers in a practical range. The decibel scale allows a million-fold increase in pressure to be expressed as 120 dB. Noise levels associated with common noise sources are provided in Figure 2.



Environmental Noise Analysis

The perceived loudness of sounds is dependent upon many factors, including sound pressure level and frequency content. However, within the usual range of environmental noise levels, perception of loudness is relatively predictable and can be approximated by filtering the frequency response of a sound level meter by means of the standardized A-weighting network. There is a strong correlation between A-weighted sound levels (expressed as dBA) and community response to noise. For this reason, the A-weighted sound level has become the standard tool of environmental noise assessment. All noise levels reported in this section are in terms of A-weighted levels.

Community noise is commonly described in terms of the ambient noise level, which is defined as the all-encompassing noise level associated with a given noise environment. A common statistical tool to measure the ambient noise level is the average, or equivalent, sound level (Lea), over a given time period (usually one hour). The Leq is the foundation of the composite noise descriptors, day-night average level (Ldn) and the community noise equivalent level (CNEL) and shows very good correlation with community response to noise for the average person. The median noise level descriptor, denoted L<sub>50</sub>, represents the noise level which is exceeded 50% of the hour. In other words, half of the hour ambient conditions are higher than the L<sub>50</sub> and the other half are lower than the L<sub>50</sub>.

## Criteria for Acceptable Noise Exposure

### **Stanislaus County Noise Ordinance**

Section 10.46 of the Stanislaus County Code contains the County's Noise Ordinance. The sections of the County's Noise Ordinance which would be applicable to this evaluation are reproduced below.

#### 10.46.050 **Exterior Noise Level Standards**

- A. It is unlawful for any person at any location within the unincorporated area of the county to create any noise or to allow the creation of any noise which causes the exterior noise level when measured at any property situated in either the incorporated or unincorporated area of the county to exceed the noise level standards as set forth below (in Table 1):
  - 1. Unless otherwise provided herein, the following exterior noise level standards shall apply to all properties within the designated noise zone:

Table 1 **Exterior Noise Level Standards** 

	Daytime	Nighttime			
Designated Noise Zone	(7:00 a.m. to 10:00 p.m.)	(10:00 p.m. to 7:00 a.m.)			
Noise Sensitive	45	45			
Residential	50	45			
Commercial	60	55			
Industrial	75	75			
Source: Stanislaus County Code Section 10.46.050, Table A.					

2. Exterior noise levels shall not exceed the following cumulative duration allowance standards (shown in Table 2):

Table 2
Cumulative Duration Allowance Standards

Cumulative Duration	Allowance Decibels
Equal to or greater than 30 minutes per hour	Table 1 plus 0 dB
Between 15 and 30 minutes per hour	Table 1 plus 5 dB
Between 5 and 15 minutes per hour	Table 1 plus 10 dB
Between 1 and 5 minutes per hour	Table 1 plus 15 dB
Less than 1 minute per hour	Table 1 plus 20 dB
Source: Stanislaus County Code Section 10.46.050, Table B.	

- 3. Pure Tone Noise, Speech and Music. The exterior noise level standards set forth in Table A shall be reduced by five dB(A) for pure tone noises, noises consisting primarily of speech or music, or reoccurring impulsive noise.
- 4. In the event the measured ambient noise level exceeds the applicable noise level standard above, the ambient noise level shall become the applicable exterior noise level standard.

#### B. Noise Zones Defined.

- 1. Noise Sensitive. Any public or private school, hospital, church convalescent home, cemetery, sensitive wildlife habitat, or public library regardless of its location within any land use zoning district.
- 2. Residential. All parcels located within a residential land use zoning district.
- 3. Commercial. All parcels located within a commercial or highway frontage land use zoning district.
- 4. Industrial. All parcels located within an industrial land use zoning district.
- 5. The noise zone definition of any parcel not located within a residential, commercial, highway frontage, or industrial land use zoning district shall be determined by the director of Stanislaus County planning and community development department, or designee, based on the permitted uses of the land use zoning district in which the parcel is located. (Ord. CS 1070 §2, 2010).

This analysis addresses compliance with the County's noise standards shown in Tables 1 and 2.

## Masroc Farms Noise Survey Methodology and Results

To quantify the ambient noise environment at the nearest residence to the south of the Masroc Farms facility, BAC conducted a long-term (72-consecutive hour) noise level measurements at the location identified on Figure 1 from September 3<sup>rd</sup> through 6<sup>th</sup>, 2024. Photographs of the noise level survey location and noise mitigation measures implemented by Masroc Farms are provided in Appendix B-1 and B-2, respectively.

A Larson-Davis Laboratories (LDL) Model 831 precision integrating sound level meter was used to complete the noise level measurements. The meter was calibrated immediately before and after use with an LDL Model CAL200 acoustical calibrator to ensure the accuracy of the measurements. The equipment used meets all pertinent specifications of the American National Standards Institute for Type 1 sound level meters (ANSI S1.4). The detailed results of the ambient noise level survey are contained in Appendix C in tabular format and graphically in Appendix D.

## Analysis of Noise Measurement Results

Inspection of the Appendix D data indicated that the Masroc facility was in continuous operation during the noise survey period. The measured daytime noise levels attributable to the facility were in compliance with the County's 50 dB  $L_{50}$  and 70 dB  $L_{max}$  daytime noise standards at the nearest residences. In addition, the measured maximum noise levels generated by the facility were determined to be in compliance with the County's 65 dB  $L_{max}$  nighttime standard at those residences.

Although the noise survey results indicate that measured median (L50) nighttime noise levels averaged 47 dBA at the noise survey location, which exceeds the 45 dBA L50 noise standard at the nearest residence to the south, it is important to note that those measured levels also included ambient background noise from sources unrelated to Masroc Farms (i.e. distant traffic, wind in trees, insects, etc.). Because the measured sound levels included ambient noise sources unrelated to Masroc Farms operations, and because the measured sound levels were within 2 dBA of the County's nighttime noise standard, this analysis concludes that noise generated by operations at the Masroc Farms facility in isolation, were effectively within compliance with the Stanislaus County daytime and nighttime noise level standards. This analysis also concludes that the noise mitigation measures implemented by Masroc Farms have led to a successful reduction in overall facility sound generation at existing residences in the immediate vicinity.

116

### Conclusions and Recommendations

Based on ambient noise level measurements conducted by BAC, Masroc Farms facility hulling and shelling operations noise exposure is considered to be in compliance with the applicable Stanislaus County Noise Ordinance daytime and nighttime noise level limits at the nearest residential use to the south of the facility. This analysis also concludes that the noise mitigation measures implemented by Masroc Farms in recent years have been successful in steadily reducing the overall sound output of the facility at the existing residences in the vicinity of the facility.

This concludes BAC's September 2024 environmental noise analysis of Masroc Farms facility hulling and shelling operations in Modesto (Stanislaus County), California. Please contact BAC at (530) 537-2328 or paulb@bacnoise.com with any questions regarding this assessment.

## Appendix A Acoustical Terminology

**Acoustics** The science of sound.

Ambient Noise The distinctive acoustical characteristics of a given space consisting of all noise sources

audible at that location. In many cases, the term ambient is used to describe an existing

or pre-project condition such as the setting in an environmental noise study.

**Attenuation** The reduction of an acoustic signal.

**A-Weighting** A frequency-response adjustment of a sound level meter that conditions the output

signal to approximate human response.

Decibel or dB Fundamental unit of sound. A Bell is defined as the logarithm of the ratio of the sound

pressure squared over the reference pressure squared. A Decibel is one-tenth of a

Bell.

CNEL Community Noise Equivalent Level. Defined as the 24-hour average noise level with

noise occurring during evening hours (7 - 10 p.m.) weighted by a factor of three and

nighttime hours weighted by a factor of 10 prior to averaging.

**Frequency** The measure of the rapidity of alterations of a periodic signal, expressed in cycles per

second or hertz.

IIC Impact Insulation Class (IIC): A single-number representation of a floor/ceiling partition's

impact generated noise insulation performance. The field-measured version of this

number is the FIIC.

Ldn Day/Night Average Sound Level. Similar to CNEL but with no evening weighting.

**Leq** Equivalent or energy-averaged sound level.

**L**max The highest root-mean-square (RMS) sound level measured over a given period of time.

**Loudness** A subjective term for the sensation of the magnitude of sound.

**Masking** The amount (or the process) by which the threshold of audibility is for one sound is

raised by the presence of another (masking) sound.

**Noise** Unwanted sound.

**Peak Noise** The level corresponding to the highest (not RMS) sound pressure measured over a

given period of time. This term is often confused with the "Maximum" level, which is the

highest RMS level.

RT<sub>60</sub> The time it takes reverberant sound to decay by 60 dB once the source has been


removed.

STC Sound Transmission Class (STC): A single-number representation of a partition's noise

insulation performance. This number is based on laboratory-measured, 16-band (1/3-octave) transmission loss (TL) data of the subject partition. The field-measured version

of this number is the FSTC.







### Legend

A: LT-1 B: LT-1 Masroc Farms
Hulling & Shelling Operations
Stanislaus County, California

Photographs of Noise Survey Location

Appendix B











### Legend

- A: Almond boxes stacked as noise barrier
- B: Localized rooftop equipment shielding
- C: Almond boxes and suspended flaps as noise barriers
  D: Almond boxes stacked as noise barrier

Masroc Farms **Hulling & Shelling Operations** Stanislaus County, California

Noise Attenuation Photos

Appendix B



# Appendix C-1 Long-Term Ambient Noise Monitoring Results Masroc Farms Huller Operations - Stanislaus County, California Tuesday, September 3, 2024

Hour	Leq	Lmax	L50	L90
12:00 AM				
1:00 AM				
2:00 AM				
3:00 AM				
4:00 AM				
5:00 AM				
6:00 AM				
7:00 AM				
8:00 AM				
9:00 AM				
10:00 AM				
11:00 AM	49	70	48	47
12:00 PM	47	58	46	45
1:00 PM	46	53	46	45
2:00 PM	47	64	46	45
3:00 PM	47	53	47	45
4:00 PM	47	61	46	46
5:00 PM	48	60	47	46
6:00 PM	47	54	47	47
7:00 PM	46	50	46	46
8:00 PM	48	55	48	47
9:00 PM	49	52	49	48
10:00 PM	48	53	48	48
11:00 PM	48	52	48	47

		Statistical Summary					
		Daytime (7 a.m 10 p.m.)			Nighttim	ne (10 p.m.	- 7 a.m.)
		High	High Low Average		High	Low	Average
Leq	(Average)	49	46	47	48	48	48
Lmax	(Maximum)	70	50	57	53	52	52
L50	(Median)	49	46	47	48	48	48
L90	(Background)	48	45	46	48	47	48

Computed DNL, dB	55
% Daytime Energy	58%
% Nighttime Energy	42%



# Appendix C-2 Long-Term Ambient Noise Monitoring Results Masroc Farms Huller Operations - Stanislaus County, California Wednesday, September 4, 2024

Hour	Leq	Lmax	L50	L90
12:00 AM	49	54	49	48
1:00 AM	48	53	48	47
2:00 AM	47	49	47	47
3:00 AM	47	52	47	47
4:00 AM	47	54	47	47
5:00 AM	48	54	48	47
6:00 AM	49	62	49	48
7:00 AM	51	65	50	49
8:00 AM	51	64	49	48
9:00 AM	50	64	49	48
10:00 AM	51	72	48	47
11:00 AM	48	63	48	46
12:00 PM	49	62	46	45
1:00 PM	56	67	54	46
2:00 PM	49	59	46	45
3:00 PM	46	62	45	45
4:00 PM	48	64	46	45
5:00 PM	47	65	46	45
6:00 PM	47	55	47	46
7:00 PM	48	58	47	47
8:00 PM	47	50	47	47
9:00 PM	48	53	47	47
10:00 PM	48	52	48	47
11:00 PM	47	49	47	46

		Statistical Summary					
		Daytime (7 a.m 10 p.m.)			Nighttim	ne (10 p.m.	- 7 a.m.)
		High Low Average		High	Low	Average	
Leq	(Average)	56	46	50	49	47	48
Lmax	(Maximum)	72	50	62	62	49	53
L50	(Median)	54	45	48	49	47	48
L90	(Background)	49	45	46	48	46	47

Computed DNL, dB	55
% Daytime Energy	73%
% Nighttime Energy	27%



# Appendix C-3 Long-Term Ambient Noise Monitoring Results Masroc Farms Huller Operations - Stanislaus County, California Thursday, September 5, 2024

Hour	Leq	Lmax	L50	L90
12:00 AM	47	49	47	46
1:00 AM	48	49	48	47
2:00 AM	48	56	48	47
3:00 AM	47	49	47	47
4:00 AM	47	49	47	47
5:00 AM	47	51	48	47
6:00 AM	48	58	48	48
7:00 AM	50	63	49	49
8:00 AM	52	70	49	48
9:00 AM	51	58	49	48
10:00 AM	50	62	48	47
11:00 AM	50	58	48	47
12:00 PM	49	59	47	46
1:00 PM	49	68	46	45
2:00 PM	48	58	46	45
3:00 PM	49	61	47	45
4:00 PM	47	53	47	46
5:00 PM	48	59	48	46
6:00 PM	48	54	48	47
7:00 PM	48	58	47	47
8:00 PM	47	54	47	47
9:00 PM	47	51	47	47
10:00 PM	47	49	47	47
11:00 PM	48	58	47	47

		Statistical Summary					
		Daytime (7 a.m 10 p.m.)			Nighttim	ne (10 p.m.	- 7 a.m.)
		High Low Average		High	Low	Average	
Leq	(Average)	52	47	49	48	47	48
Lmax	(Maximum)	70	51	59	58	49	52
L50	(Median)	49	46	48	48	47	47
L90	(Background)	49	45	47	48	46	47

Computed DNL, dB	54
% Daytime Energy	70%
% Nighttime Energy	30%



# Appendix C-4 Long-Term Ambient Noise Monitoring Results Masroc Farms Huller Operations - Stanislaus County, California Friday, September 6, 2024

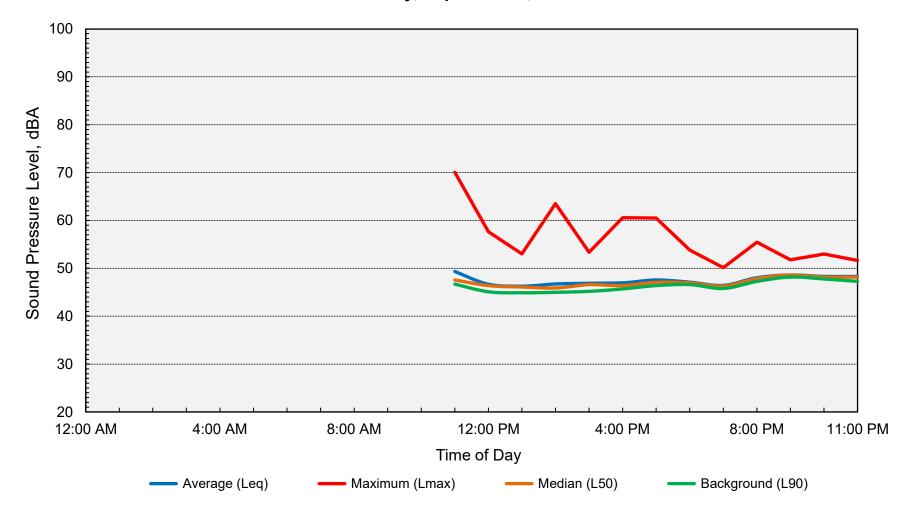
Hour	Leq	Lmax	L50	L90
12:00 AM	48	51	48	47
1:00 AM	48	56	48	47
2:00 AM	45	51	44	43
3:00 AM	43	46	43	43
4:00 AM	43	51	43	43
5:00 AM	47	56	47	46
6:00 AM	50	65	49	47
7:00 AM	50	60	49	49
8:00 AM	49	57	49	48
9:00 AM	51	62	49	48
10:00 AM	48	55	48	47
11:00 AM	47	57	47	46
12:00 PM				
1:00 PM				
2:00 PM				
3:00 PM				
4:00 PM				
5:00 PM				
6:00 PM				
7:00 PM				
8:00 PM				
9:00 PM				
10:00 PM				
11:00 PM				

		Statistical Summary					
		Daytime (7 a.m 10 p.m.)			Nighttime (10 p.m 7 a.m.)		
		High	Low	Average	High	Low	Average
Leq	(Average)	51	47	49	50	43	47
Lmax	(Maximum)	62	55	58	65	46	54
L50	(Median)	49	47	48	49	43	46
L90	(Background)	49	46	47	47	43	45

Computed DNL, dB	54
% Daytime Energy	73%
% Nighttime Energy	27%



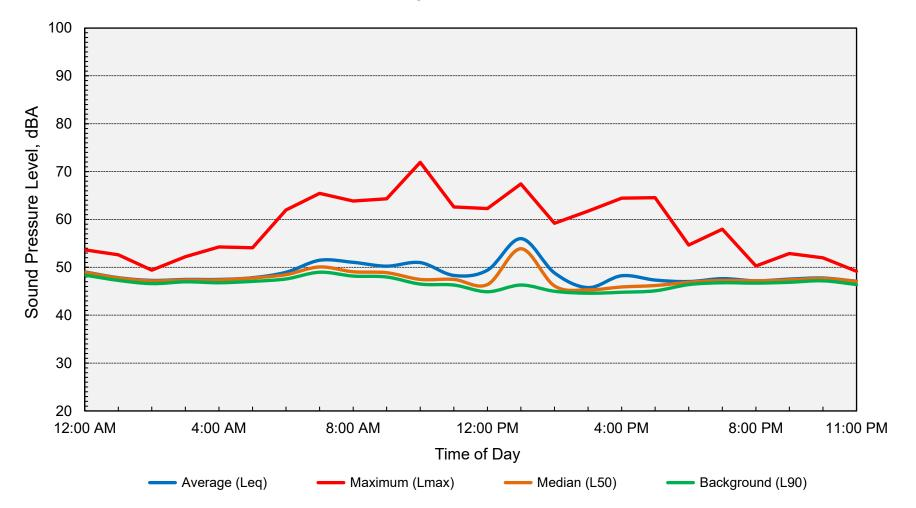
# Appendix D-1 Long-Term Ambient Noise Monitoring Results Masroc Farms Huller Operations - Stanislaus County, California Tuesday, September 3, 2024







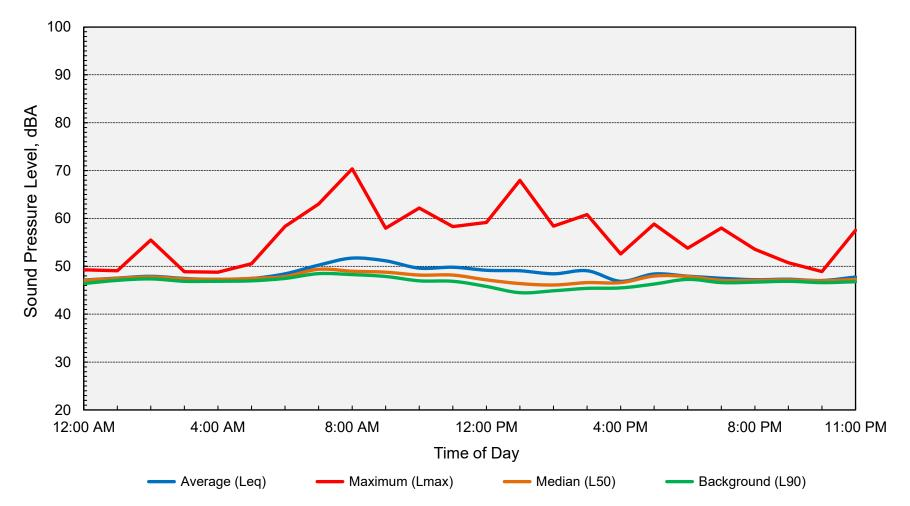
# Appendix D-2 Long-Term Ambient Noise Monitoring Results Masroc Farms Huller Operations - Stanislaus County, California Wednesday, September 4, 2024







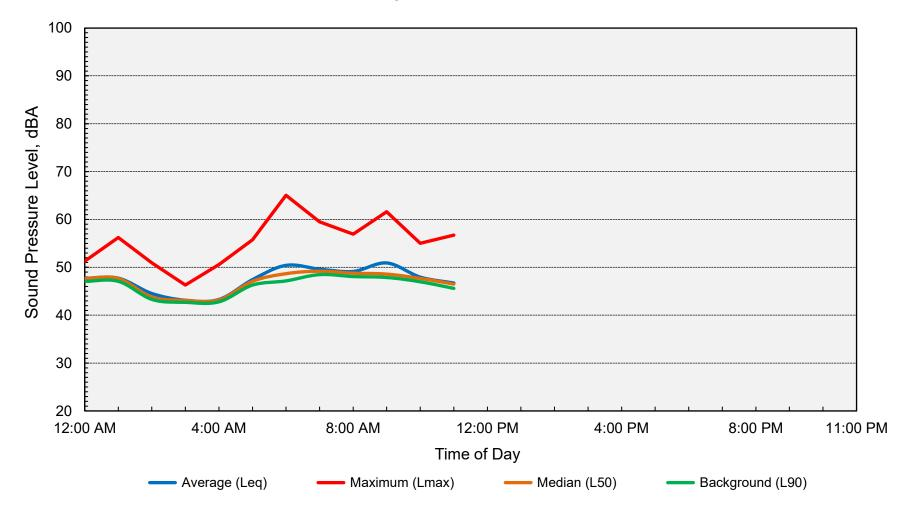
# Appendix D-3 Long-Term Ambient Noise Monitoring Results Masroc Farms Huller Operations - Stanislaus County, California Thursday, September 5, 2024







# Appendix D-4 Long-Term Ambient Noise Monitoring Results Masroc Farms Huller Operations - Stanislaus County, California Friday, September 6, 2024



Computed DNL = 54 dB



August 2, 2021 (Revised June 2022)

To: Massroc Farms Inc

Attn: David Zwald 616 N Hopper Rd Modesto, CA 95357 From: Johnson Johnson and Miller Air Quality

Consulting Services

Richard Miller, Air Quality Specialist rmiller.jjm.environmental@gmail.com kjohnson.jjm.environmental@gmail.com

### **Almond Sheller Project**

Report Date: August 2, 2021 (Revised: June 2022)

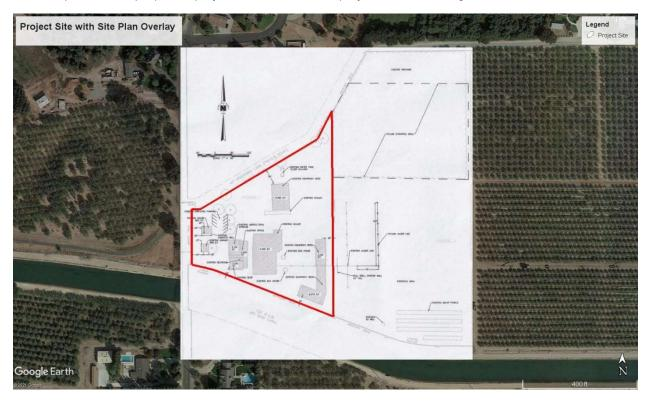
Subject: Health Risk Assessment

This health risk assessment (HRA) evaluates potential health risks associated with the generation of toxic air contaminants (TACs) during operational activities associated with the Almond Sheller Project (project).

#### Project Location and Description

The Almond Sheller Project (project) involves a land use permit for an Almond Shelling facility and related on-site activities at the project site located in Stanislaus County, east of the City of Modesto. The project is located at 616 N Hopper Road near Modesto, CA. Operations of the facility involves the transport of goods and would be considered a trip generator of heavy-duty trucks. In addition, the project involves on-site operational activities that could generate PM<sub>10</sub> (including fugitive dust).

The site plan for the proposed project is overlaid at the project location in Figure 1.



### Figure 1 – Proposed Project Site Plan Overlay

#### Operations-Generated Air Toxics

Operations-related activities would result in intermittent, project-generated emissions of diesel particulate matter (DPM) from the exhaust of off-road, heavy-duty diesel equipment and from the exhaust of heavy-duty diesel-fueled trucks. For operational activity, DPM is the primary air toxic of concern. Particulate exhaust emissions from diesel-fueled engines (i.e., DPM) were identified as TACs by the California Air Resources Board (CARB) in 1998.

In addition, fugitive dust could be generated from the movement and handling of dirt and dirt-covered materials that would occurring during operations of the project. On-site travel of off-road equipment and on-site travel of heavy-duty trucks would also generate dust emissions during project operations. Dust from movement of dirt and handling of equipment would be controlled on-site.

An operational HRA was prepared for the proposed project and is included as Attachment A of this memorandum. To assess the project's total health risk impacts, impacts from operations were considered in this HRA; therefore, the operational HRA is summarized below.

The operational HRA evaluated DPM (represent as exhaust PM<sub>10</sub>) and PM<sub>10</sub> emissions (speciated to include all toxic emissions identified in the SJVAPCD's toxic profile for almond processing dust emissions) generated during operations of the project. The HRA also evaluated the the related health risk impacts for sensitive receptors located within approximately 1,000 feet of the project boundary. A project would result in a significant impact if it would individually expose sensitive receptors to TACs resulting in an increased cancer risk greater than 20 in one million or an increased non-cancer risk of greater than 1.0 on the hazard index. It should be noted that the SJVAPCD's latest threshold of significance for TAC emissions is an increase in cancer risk for the maximally exposed individual of 20 in one million (formerly 10 in one million).

The project site is located within 1,000 feet from existing sensitive receptors that could be exposed to diesel emission exhaust and other TACs during the operational periods of the project. Surrounding property to the north consists of multiple residential properties. Land uses to the west consist of vegetation and agricultural land. Agricultural uses including orchards are located to the east of the site. Property to the south consists of several single-family homes. The project site includes a single-family home that would be considered a sensitive receptor location that could be exposed to elevated levels of TAC emissions from operations of the project. The closest off-site sensitive receptor to the project area is a single-family residence approximately 176 feet to the north. Additional sensitive receptors include a single-family residence approximately 511 feet to the NNW, a single-family residence approximately 362 feet to the SSW, and another residential property 198 feet to the south.

Figure 2 shows the project site with a 1,000-foot buffer.



Figure 2 – Project Site with a 1,000-foot Buffer

The location of the Maximally Exposed Individual (MEI) for almond processing operations is shown in Figure 3. As shown in Figure 3, the MEI for almond processing operations was determined to be an existing single-family residence located within the project site boundaries.

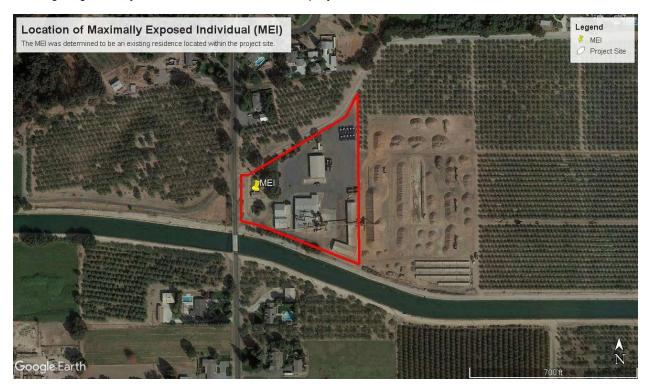


Figure 3 – Location of Maximally Exposed Individual

The offsite MEI was determined to be an existing residence located approximately 200 feet northwest of the project site, at 670 N Hopper Rd (see Figure 4).



Figure 4 – Location of Offsite Maximally Exposed Individual

#### <u>DPM</u>

Studies indicate that diesel particulate matter (DPM) poses the greatest health risk among airborne TACs. The California Air Resources Board (CARB) conducted a 10-year research program that demonstrated that DPM from diesel-fueled engines is a human carcinogen and that chronic (long-term) inhalation exposure to DPM poses a chronic long-term health risk.

For purposes of this study, DPM emissions are represented as exhaust emissions of particulate matter that is 10 micrometers in diameter and smaller (exhaust PM<sub>10</sub>).

#### **Fugitive Dust**

Fugitive dust could be generated from the movement and handling of dirt and dirt-covered materials that would occurring during operations of the project. In addition, on-site travel of off-road equipment and on-site travel of heavy-duty trucks would also generate dust emissions during project operations. During operations, specific dust suppression technics are applied to limit the generation of dust. To control dust, soil stabilizers are used in traveled unpaved areas and dust from hulling/shelling are captured. In addition, the project includes design features that could control exposure and dust from on-site hulling/shelling operations.

For purposes of this study, fugitive dust emissions are represented as fugitive emissions of particulate matter that is 10 micrometers in diameter and smaller (fugitive PM<sub>10</sub>). Emissions associated with fugitive PM<sub>10</sub> were speciated to include all toxic emissions identified in the SJVAPCD's toxic profile for almond

processing dust emissions. The specific profile provided is shown in Table 1 below and was used in this analysis.

Table 1: SJVAPCD-Provided Toxic Profile ID for Almond Processing Dust Emissions

Pollutant Name	Emission Factor	Emission Factor Units
Aluminum	9.58E-02	lb/lb PM10
Ammonia	1.98E-03	lb/lb PM10
Antimony	1.02E-04	lb/lb PM10
Arsenic	5.00E-06	lb/lb PM10
Barium	8.75E-04	lb/lb PM10
Bromine	1.10E-05	lb/lb PM10
Cadmium	3.00E-06	lb/lb PM10
Chromium	1.20E-05	lb/lb PM10
Chromium, hexavalent (& compounds)	6.00E-07	lb/lb PM10
Cobalt	8.00E-06	lb/lb PM10
Copper	1.69E-04	lb/lb PM10
Lead	6.20E-05	lb/lb PM10
Manganese	1.04E-03	lb/lb PM10
Mercury	1.30E-05	lb/lb PM10
Nickel	1.20E-05	lb/lb PM10
Phosphorus	1.57E-03	lb/lb PM10
Selenium	3.00E-06	lb/lb PM10
Silver	3.00E-06	lb/lb PM10
Sulfates	1.01E-02	lb/lb PM10
Vanadium (fume or dust)	4.20E-05	lb/lb PM10
Zinc	1.58E-03	lb/lb PM10

#### **Model Selection and Parameters**

An air dispersion model is a mathematical formulation used to estimate the air quality impacts at specific locations (receptors) surrounding a source of emissions given the rate of emissions and prevailing meteorological conditions. The air dispersion model applied in this assessment was the United States Environmental Protection Agency (EPA) AERMOD (version 19191) air dispersion model. Specifically, the AERMOD model was used to estimate levels of air emissions at sensitive receptor locations from potential sources of project-generated TACs. The use of the AERMOD model provides a refined

methodology for estimating project impacts by utilizing long-term, measured representative meteorological data for the project site and representative terrain.

The modeling analysis also considered the spatial distribution and elevation of each emitting source in relation to the sensitive receptors. Direction-dependent calculations were obtained by identifying the Universal Transverse Mercator (UTM) coordinates for each source location. Terrain elevations were obtained for the project site using the AERMAP model, the AERMOD terrain data pre-processor. Specifically, National Elevation dataset (NED) data for the area were obtained and included in the model runs to account for complex terrain. The air dispersion model assessment used meteorological data from the Modesto 23258 Station, which is located approximately seven miles southwest of the project site. The meteorological data used was preprocessed for use with AERMOD by the SJVAPCD and included data for the years 2013 to 2017; all years were used in the assessment. To evaluate the proposed project's localized impacts at the point of maximum impact, all receptors were placed within the breathing zone at zero meters above ground level.

Figure 5 shows a representation of the modeling parameters, including a 1,000-foot buffer, the project area, modeled roadway segments, modeled on-site sources represented using line-volume sources, and locations of sensitive receptors. It should be noted the area sources shown in Figure 4 and Figure 5 do not depict modeling inputs in the most recent iteration of the modeling completed in June 2022.

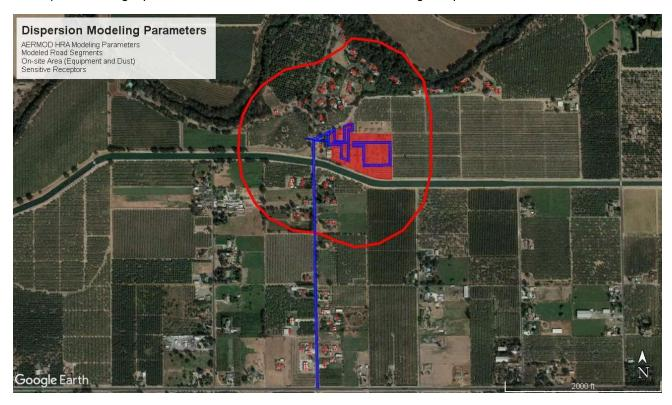


Figure 5 – Dispersion Modeling Parameters



Figure 6 – Dispersion Modeling Parameters (Zoomed In Near the Project Site)

### Air Toxics Generated during Operations

#### **DPM**

The project would primarily generate passenger vehicle trips from visitors traveling to and from the project site; however, the project would also be served with truck deliveries. The main source of DPM from the long-term operations of the proposed project would be from combustion of diesel fuel in diesel-powered engines in on-road delivery trucks and other visiting diesel vehicles. Motor vehicle emissions refer to DPM exhaust emissions from the motor vehicle traffic that would travel to and from the project site, as well as within the project site, each day.

The vehicle fleet mix for trucks would consist of Light-Heavy-Duty truck (LHDT), Medium-Heavy-Duty truck (MHDT), and Heavy-Heavy-Duty truck (HHDT). Emission factors are assigned to the expected vehicle mix as a function of vehicle age, vehicle class, speed, and fuel type. The operational fleet mix used to assess emissions from the proposed project is included in as part of Attachment A.

Each operational emission source to be evaluated requires geometrical and emission release specifications for use in the air dispersion model. The emission source configurations applied in this assessment of operational DPM emissions are shown in Table 2.

**Table 2: Summary of Select Operational Emission Source Configurations** 

Emission Source Type	Relevant Assumptions	
On-site Truck Traffic	<ul> <li>Configuration: line volume sources</li> <li>Release height: 10.2 feet (3.1 meters)</li> <li>Vehicle Speed: 5 mph</li> <li>Vehicle types: <ul> <li>Heavy-heavy-duty trucks (HHDT)</li> <li>Medium-heavy-duty trucks (MHDT)</li> <li>Heavy ag trucks (T7 Ag)</li> </ul> </li> <li>Emission factors: EMFAC2017</li> </ul>	
On-site Truck Idling	<ul> <li>Configuration: line volume source</li> <li>Release height: 10.2 feet (3.1 meters)</li> <li>Vehicle type: Diesel trucks</li> <li>Emission factors: CalEEMod Version 2020.4.0</li> </ul>	
Off-site Traffic	<ul> <li>Configuration: line volume source</li> <li>Eight travel links from the project to outlying areas within 1,000 feet of the project site were identified based and emissions were estimated along each travel link.</li> <li>Vehicle speeds: 25 mph (trucks)</li> <li>Vehicle types:         <ul> <li>Heavy-heavy-duty trucks (HHDT)</li> <li>Medium-heavy-duty trucks (MHDT)</li> <li>Heavy ag trucks (T7 Ag)</li> </ul> </li> <li>Emission factors: EMFAC 2017</li> </ul>	
Facility Operations	activity occurring at different levels in the peak season and offseason  Peak Season: 153 of the year days assumed based on longest period of increased operations (August to January)  Off Season: Remaining days  Facility operations sources in addition to DPM emissions from trucks:  On-site equipment use (including offroad equipment) Almond processing operations (e.g. hulling and shelling	
Source: Attachment	A.	

Operational emissions for the proposed project were assessed assuming the first year of operations would occur in 2021. Emission factors were obtained for the following years: 2021, 2022, 2025, 2030, 2040, and 2050. Exhaust emissions of DPM (as PM<sub>10</sub> exhaust) were estimated using EMFAC2017. Emissions from the use of offroad equipment were estimated using CalEEMod 2020.4.0. The emission factors, AERMOD data, and emission estimation spreadsheets used to estimate motor vehicle DPM emissions during project operations are provided in Attachment A.

#### Cancer Risk

The model was run to obtain annual average concentration in micrograms per cubic meter [µg/m³] at existing off-site sensitive residential receptors within approximately 1,000 feet of the project site. Consistent with SJVAPCD guidance, a health risk computation was performed to determine the risk of

developing an excess cancer risk calculated on a 70-year exposure scenario. The chronic and carcinogenic health risk calculations are based on the standardized equations contained in the U.S. EPA Human Health Evaluation Manual (1991) and the Office of Environmental Health Hazard Assessment (OEHHA) Guidance Manual (2015).1

Based on the OEHHA methodology, the residential inhalation cancer risk from the annual average DPM concentrations are calculated by multiplying the daily inhalation or oral dose, by a cancer potency factor, the age sensitivity factor (ASF), the frequency of time spent at home (for residents only), and the exposure duration divided by averaging time, to yield the excess cancer risk. These factors are discussed in more detail below. Cancer risk must be separately calculated for specified age groups, because of age differences in sensitivity to carcinogens and age differences in intake rates (per kg body weight). Separate risk estimates for these age groups provide a health-protective estimate of cancer risk by accounting for greater susceptibility in early life, including both age-related sensitivity and amount of exposure.

Exposure through inhalation (Dose-air) is a function the breathing rate, the exposure frequency, and the concentration of a substance in the air. For residential exposure, the breathing rates are determined for specific age groups, so Dose-air is calculated for each of these age groups, 3rd trimester, 0<2, 2<9, 2<16, 16<30 and 16-70 years. To estimate cancer risk, the dose was estimated by applying the following formula to each ground-level concentration:

Dose-air =  $(C_{air} * \{BR/BW\} * A * EF * 10^{-6})$ 

Where:

Dose-air dose through inhalation (mg/kg/day)

Cair air concentration (µg/m3) from air dispersion model

{BR/BW} daily breathing rate normalized to body weight (L/kg body weight – day) (361

> L\kg BW-day for 3<sup>rd</sup> Trimester, 1,090 L/kg BW-day for 0<2 years, 631 L/kg BWday for 2<9 years, 572 L/kg BW-day for 2<16 years, 261 L/kg BW-day for

16<30 years, and 233 L/kg BW-day 16<70 years)

Α Inhalation absorption factor (unitless [1])

EF exposure frequency (unitless), days/365 days (0.96 [approximately 350 days

per year])

10-6 conversion factor (micrograms to milligrams, liters to cubic meters)

The breathing rates used in the analysis were based on OEHHA factors. Specifically, rates for the trimester and 0<2 age bins used breathing rates from the 95th percentile. Other age bins used rates from the 80<sup>th</sup> percentile, which are each higher than their respective mean values. The daily breathing rate

Office of Environmental Health Hazard Assessment (OEHHA). 2015. Risk Assessment Guidelines. Website: https://oehha.ca.gov/media/downloads/crnr/2015guidancemanual.pdf.

distributions by age group for residential stochastic analysis from the OEHHA guidance document are provided below (Table 3), while the specific breathing rates used in the analysis are provided in Table 4.

Table 3: Daily Breathing Rate Distributions by Age Group for Residential Stochastic Analysis (L/kg BW-day)

	3 <sup>rd</sup> Trimester	0<2 years	2<9 years	0<16 years	16<30 years	16-70 years		
Mean	225	658	535	452	210	185		
Percentiles	Percentiles							
5%	127	416	328	216	96	86		
10%	142	454	367	259	118	104		
25%	176	525	427	331	161	141		
50%	212	618	504	432	207	181		
75%	260	723	602	545	252	222		
80%	273	758	631	572	261	233		
90%	333	934	732	652	307	262		
95%	361	1090	861	745	335	290		
99%	412	1430	1140	996	432	361		

Source: Office of Environmental Health Hazard Assessment (OEHHA). 2015. Risk Assessment Guidelines. Website: https://oehha.ca.gov/media/downloads/crnr/2015guidancemanual.pdf.

Table 4: Daily Breathing Rate Distributions Used in the Assessment (liters/kg-day)

	3 <sup>rd</sup> Trimester	0<2 years	2-9 years	9-16 years	16-30 years	30-70 years
Daily Beathing Rates	361	1090	631	572	261	233
Source: Appendix A.						

OEHHA developed ASFs to take into account the increased sensitivity to carcinogens during early-in-life exposure. In the absence of chemical-specific data, OEHHA recommends a default ASF of 10 for the third trimester to age 2 years, an ASF of 3 for ages 2 through 15 years to account for potential increased sensitivity to carcinogens during childhood and an ASF of 1 for ages 16 through 70 years.

Fraction of time at home (FAH) during the day is used to adjust exposure duration and cancer risk from a specific facility's emissions, based on the assumption that exposure to the facility's emissions are not occurring away from home. The following FAH values were used in this assessment:

- From the third trimester to age <2 years: 85 percent (the OEHHA-recommended value is 85 percent of time is spent at home;</li>
- From age 2 through <16 years: 72 percent (the OEHHA-recommended value is 72 percent of time is spent at home; and

#### Almond Sheller Project Health Risk Assessment

August 2, 2021 (Revised June 2022)

• From age 16 years and greater: 73 percent (the OEHHA-recommended value is 73 percent of time is spent at home).

To estimate the cancer risk, the dose is multiplied by the cancer potency factor, the ASF, the exposure duration divided by averaging time, and the frequency of time spent at home (for residents only):

Risk<sub>inh-res</sub> = (Dose<sub>air</sub> \* CPH \* ASF \* ED/AT \* FAH)

#### Where:

Risk<sub>inh-res</sub> = residential inhalation cancer risk (potential chances per million)

Dose<sub>air</sub> = daily dose through inhalation (mg/kg-day)

CPF = inhalation cancer potency factor (mg/kg-day<sup>-1</sup>)

ASF = age sensitivity factor for a specified age group (unitless)

ED = exposure duration (in years) for a specified age group

AT = averaging time of lifetime cancer risk (years)

FAH = fraction of time spent at home (unitless)

#### Chronic Non-Cancer Hazard

Non-cancer chronic impacts are calculated by dividing the annual average concentration by the Reference Exposure Level (REL) for that substance. The REL is defined as the concentration at which no adverse non-cancer health effects are anticipated. The following equation was used to determine the non-cancer risk:

Hazard Quotient = Ci/RELi

#### Where:

Ci = Concentration in the air of substance i (annual average concentration in

 $\mu g/m^3$ )

RELi = Chronic noncancer Reference Exposure Level for substance i (μg/m³)

#### **IMPACT ASSESSMENT**

The SJVAPCD considers permitted and non-permitted emission sources separately when making significance determinations related to criteria pollutants. However, the purpose of this HRA is to estimate the adverse health impacts from exposure to TACs generated by operations of the project. Therefore, impacts were assessed together for permitted and un-permitted sources. In addition, the assumptions that were used to estimate the potential risk of harm to public health are based on methods consistent with SJVAPCD guidance and published OEHHA guidance and err on the side of health protection to avoid underestimation of risk.

#### Non-permitted Sources (DPM)

For reasons previously discussed, an analysis of TACs (including DPM) was performed using the EPA-approved AERMOD model. AERMOD version 19191 was used for this analysis. Non-permitted sources analyzed in the HRA include exhaust emissions from heavy-duty and agricultural trucks, exhaust emissions from on-site offroad equipment use, and dust (represented as PM<sub>10</sub>) from travel on unpaved roads and unpaved portions of the project site. The full HRA from unpermitted sources is included as Attachment A of this memorandum.

Results of the health risk analysis from non-permitted operations are summarized in Table 5. The primary source of the emissions responsible for chronic risk are from diesel trucks. As DPM does not have an acute risk factor, non-cancer acute hazards are not shown in Table 5. The complete cumulative HRA prepared for the proposed project, including calculations and AERMOD output data used in the HRA, are included in Attachment A of this memorandum.

Table 5: Summary of the Health Risk Metrics from Non-permitted Operations of the Project (70-year Scenarios)

Exposure Scenario	Maximum Cancer Risk (Risk per Million)	Chronic Non-Cancer Hazard Index	
70-Year Exposure at the On-site MEI <sup>1</sup>	9.86	0.008	
70-Year Exposure at the Offsite MEI <sup>2</sup>	12.12	0.008	

Source: Attachment A.

MEI = Maximally Exposed Individual

#### Notes Related to Assumptions Used in this Assessment

It should be noted that several assumptions were made in this analysis that support the statement that the results from this HRA represent a conservative estimate of health impacts. A notable assumption is listed below.

**Exposure Assumptions.** The estimated risks in this HRA are based primarily on a series of conservative assumptions related to predicted environmental concentrations, exposure, and chemical toxicity. Although

<sup>&</sup>lt;sup>1</sup>The MEI was determined to be an existing residence within the project site.

<sup>&</sup>lt;sup>2</sup> The offsite MEI was determined to be an existing residence located approximately 200 feet northwest of the project site, at 670 N Hopper Rd.

it would be speculative to attempt to quantify the uncertainties associated with the assumptions made in this HRA, the use of conservative assumptions is results in higher estimates of exposure and associated health risks.

#### <u>Permitted Sources (Dust-generating Almond Processing Operations)</u>

In response comments received by the SJVAPCD, an analysis of TACs was performed using the EPA-approved AERMOD model to assess TACs from on-site almond processing activities. This assessment replaced the assessment of dust-generating activities included in earlier iterations of this report. Since the project is expected to process almonds or other nut types (e.g. pre-cleaning, hulling, drying, shelling, etc.), the SJVAPCD recommended that the HRA be revised to include additional toxic emissions associated with almond processing. The SJVAPCD was contacted to determine the toxic emission speciation profile(s) that should be included in the HRA for the project. The specific profile provided is shown in Table 1 and was used in this analysis.

AERMOD version 21112 was used for this analysis. The health risk analysis was conducted in HARP2 and used the input parameters detailed in Appendix B. Results of the health risk analysis from almond processing activities that would be subject permitting (e.g. pre-cleaning, hulling, drying, shelling, etc.) are summarized in Table 6. The complete HRA prepared for the proposed project's activities subject to permitting, including calculations and AERMOD output data used in the HRA, are included in Attachment B of this memorandum.

Table 6: Summary of the Health Risk Metrics from Permitted Almond Processing Operations of the Project (70-year Scenarios)

Exposure Scenario	Maximum Cancer Risk (Risk per Million)	Chronic Non-Cancer Hazard Index	Acute Non-Cancer Hazard Index
70-Year Exposure at the On-site MEI <sup>1</sup>	9.65	0.313	0.940
70-Year Exposure at the Offsite MEI <sup>2</sup>	5.64	0.183	0.414

Source: Attachment A.

MEI = Maximally Exposed Individual

<sup>&</sup>lt;sup>1</sup> The on-site MEI was determined to be an existing residence within the project site.

<sup>&</sup>lt;sup>2</sup> The offsite MEI was determined to be an existing residence located approximately 200 feet northwest of the project site, at 670 N Hopper Rd.

### **Project Impact Summary (All Operational Sources)**

Results of the health risk analysis from project-generated TACs during the operational period have been combined and compared to the applicable thresholds of significance in Table 7 below. Results are shown for the on-site MEI and the off-site MEI.

Table 7: Summary of the Health Risk Impacts from Total Operations of the Project (70-year Scenarios)

Exposure Scenario	Maximum Cancer Risk (Risk per Million)	Chronic Non-Cancer Hazard Index	Acute Non-Cancer Hazard Index				
70-Year Exposure at the On-site MEI <sup>1</sup>							
Health Risks from DPM	9.86	0.008	0.000				
Health Risks from Dust- Generating Almond Processing Operations	9.65	0.313	0.940				
70-Year Exposure from Total Project Operations	19.51	0.321	0.940				
70-Year Exposure at the O	n-site MEI <sup>2</sup>						
Health Risks from DPM	12.12	0.008	0.000				
Health Risks from Dust- Generating Almond Processing Operations	5.64	0.183	0.414				
70-Year Exposure from Total Project Operations	17.76	0.191	0.414				
Highest Health Risk at any	Individual Receptor						
On-site MEI	19.51	0.321	0.940				
Applicable Threshold of Significance	20	1	1				
Threshold Exceeded in Either Scenario?	No	No	No				

Source of Health Risks from Non-Permitted Sources: Table 5 (full analysis in Attachment A). Source of Health Risk from Non-Permitted Sources: Table 6 (full analysis in Attachment B).

MEI = Maximally Exposed Individual

As shown in Table 7, risks associated with the operations of the project would not exceed the cancer risk and non-cancer hazard index significance thresholds. Therefore, operations of the project would not result in a significant impact on nearby sensitive receptors from toxic air contaminants.

<sup>&</sup>lt;sup>1</sup> The on-site MEI was determined to be an existing residence within the project site.

<sup>&</sup>lt;sup>2</sup> The offsite MEI was determined to be an existing residence located approximately 200 feet northwest of the project site, at 670 N Hopper Rd.

Almond Sheller Project Health Risk Assessment August 2, 2021 (Revised June 2022)

### **Attachments:**

Attachment A – Health Risk Assessment (DPM from Operations of the Project)

Attachment B – Health Risk Assessment (Dust-generating Almond Processing Operations)

ATTACHMENT A	
Health Risk Assessment (DPM from Operations of the Proj	ect)

# **Health Risk Assessment**

# Almond Sheller Project Summary of Total Cancer Risk from DPM at the On-site Maximally Exposed Individual (MEI)

#### Almond Sheller Project Total DPM from All Operational Activities

Maximally Exposed Individual (MEI) UTM: 691506.70, 4168892.79

The on-site MEI was determined to be an existing residence within the project site.

			Operations	Operations	Operations	Operations	Operations	Operations
			2021	2022	2025	2030	2040	2050
			Total	Total	Total	Total	Total	Total
			DPM	DPM	DPM	DPM	DPM	DPM
	X	Υ	(ug/m3)	(ug/m3)	(ug/m3)	(ug/m3)	(ug/m3)	(ug/m3)
Peak Season	691506.70	4168892.79	4.0765E-02	3.7906E-02	1.5918E-02	1.5898E-02	1.5906E-02	1.5897E <b>-</b> 02
Off Season	691506.70	4168892.79	4.9715E-03	4.5989E-03	2.5422E-03	2.5388E-03	2.5386E-03	2.5371E-03

#### Almond Sheller Project

#### 70-year Lifetime Cancer Risk—Operations

Maximally Exposed Individua	al (MEI) UTM: 69150	06.70, 4168892.79															
Peak Season Duration		years (percent of the															
	Operations	Operations	Operations	Operations	Operations	Operations	Operations	Operations	Operations	Operations	Operations	Operations	Operations	Operations	Operations	Operations	
	2021	2021	2022	2023	2024	2025	2026	2027	2028	2029	2030	2031-2037	2038	2039	2040-2051	2052-2091	
Age	3rd Trimester	0-<1	0-<1	1-<2	2-<3	3-<4	4-<5	5-<6	6-<7	7-<8	8-<9	9-<16	16-<17	17-<18	18 <del>-&lt;</del> 30	30-<31	
DBR (liters/kg-day)	361	1,090	1,090	1,090	631	631	631	631	631	631	631	572	261	261	261	233	
ASF	10	10	10	10	3	3	3	3	3	3	3	3	1	1	1	1	
TAH	0.85	0.85	0.85	0.85	0.72	0.72	0.72	0.72	0.72	0.72	0.72	0.72	0.73	0.73	0.73	0.73	
Duration (years)	0.25	0.17	0.419178082	0.419178082	0.419178082	0.419178082	0.419178082	0.419178082	0.419178082	0.419178082	0.419178082	2.934246575	0.419178082	0.419178082	5.030136986	16.34794521	
Frequency (days)	350	350	350	350	350	350	350	350	350	350	350	350	350	350	350	350	
Averaging time (days)	25550	25550	25550	25550	25550	25550	25550	25550	25550	25550	25550	25550	25550	25550	25550	25550	
CPF (milligrams/kg-day)	1.1	1.1	1.1	1.1	1.1	1.1	1.1	1.1	1.1	1.1	1.1	1.1	1.1	1.1	1.1	1.1	
Unit Risk Factor (ug/m³)-1	11.56	23.62	58.52	58.52	8.61	8.61	8.61	8.61	8.61	8.61	8.61	54.63	1.20	1.20	14.44	41.90	
Maximum Peak Season C	oncentration (ug/m 2021	13)															
X Y	3rd Trimester	2021	2022	2023	2024	2025	2026	2027	2028	2029	2030	2031-2037	2038	2039	2040-2051	2052-2091	
691506.70 4168892.79	4.0765E-02	4.0765E-02	3.7906E-02	3.0577E-02	2.3247E-02	1.5918E-02	1.5914E-02	1.5910E-02	1.5906E-02	1.5902E-02	1.5898E-02	1.5898E-02	1.5898E-02	1.5898E-02	1.5906E-02	1.5897E-02	
Maximally Exposed Individua Annual Risk (risk/million)-		06.70, 4168892.79															
X Y	3rd Trimester	2021	2022	2023	2024	2025	2026	2027	2028	2029	2030	2031-2037	2038	2039	2040-2051	2052-2091	Total
691506.70 4168892.79	0.4712	0.9628	2.2183	1.7894	0.2001	0.1370	0.1370	0.1370	0.1369	0.1369	0.1369	0.8685	0.0191	0.0191	0.2297	0.6661	8.2661
Off Season Duration	0.580821918	years (percent of the	he year)														
	Operations	Operations	Operations	Operations	Operations	Operations	Operations	Operations	Operations	Operations	Operations	Operations	Operations	Operations	Operations	Operations	
	2021	2021	2022	2023	2024	2025	2026	2027	2028	2029	2030	2031-2037	Operations 2038	2039	2040-2051	2052-2091	
Age	2021 3rd Trimester	2021 0-<1	2022 0-<1	2023 1-<2	2024 2-<3	2025 3-<4	2026 4-<5	2027 5-<6	2028 6-<7	2029 7-<8	2030 8-<9	2031-2037 9-<16	2038 16-<17	2039 17-<18	2040-2051 18-<30	2052-2091 30-<31	
DBR (liters/kg-day)	2021 3rd Trimester 361	2021 0-<1 1,090	2022 0-<1 1,090	2023 1-<2 1,090	2024 2-<3 631	2025 3-<4 631	2026 4-<5 631	<b>2027</b> <b>5-&lt;6</b> 631	2028 6-<7 631	2029 7-<8 631	2030 8-<9 631	2031-2037 9-<16 572	2038 16-<17 261	2039 17-<18 261	2040-2051 18-<30 261	2052-2091 30-<31 233	
DBR (liters/kg-day) ASF	2021 3rd Trimester 361 10	2021 0-<1 1,090 10	2022 0-<1 1,090 10	2023 1-<2 1,090 10	2024 2-<3 631 3	2025 3-<4 631 3	2026 4-<5 631 3	2027 5-<6 631 3	2028 6-<7 631 3	2029 7-<8 631 3	2030 8-<9 631 3	2031-2037 9-<16 572 3	2038 16-<17 261 1	2039 17-<18 261 1	2040-2051 18-<30 261 1	2052-2091 30-<31 233 1	
DBR (liters/kg-day) ASF TAH	2021 3rd Trimester 361 10 0.85	2021 0-<1 1,090 10 0.85	2022 0-<1 1,090 10 0.85	2023 1-<2 1,090 10 0.85	2024 2-<3 631 3 0.72	2025 3-<4 631 3 0.72	2026 4-<5 631 3 0.72	2027 5-<6 631 3 0.72	2028 6-<7 631 3 0.72	2029 7-<8 631 3 0.72	2030 8-<9 631 3 0.72	2031-2037 9-<16 572 3 0.72	2038 16-<17 261 1 0.73	2039 17-<18 261 1 0.73	2040-2051 18-<30 261 1 0.73	2052-2091 30-<31 233 1 0.73	
DBR (liters/kg-day) ASF TAH Duration (years)	2021 3rd Trimester 361 10 0.85 0.25	2021 0-<1 1,090 10 0.85 0.33	2022 0-<1 1,090 10 0.85 0.580821918	2023 1-<2 1,090 10 0.85 0.580821918	2024 2-<3 631 3 0.72 0.580821918	2025 3-4 631 3 0.72 0.580821918	2026 4~5 631 3 0.72 0.580821918	2027 5-<6 631 3 0.72 0.580821918	2028 6-<7 631 3 0.72 0.580821918	2029 7-<8 631 3 0.72 0.580821918	2030 8-<9 631 3 0.72 0.580821918	2031-2037 9-<16 572 3 0.72 4.065753425	2038 16-<17 261 1 0.73 0.580821918	2039 17-<18 261 1 0.73 0.580821918	2040-2051 18-<30 261 1 0.73 6.969863014	2052-2091 30-<31 233 1 0.73 22.65205479	
DBR (liters/kg-day) ASF TAH Duration (years) Frequency (days)	2021 3rd Trimester 361 10 0.85 0.25 350	2021 0-<1 1,090 10 0.85 0.33 350	2022 0-<1 1,090 10 0.85 0.580821918 350	2023 1-<2 1,090 10 0.85 0.580821918 350	2024 2-<3 631 3 0.72 0.580821918 350	2025 3-4 631 3 0.72 0.580821918 350	2026 4-<5 631 3 0.72 0.580821918 350	2027 5-<6 631 3 0.72 0.580821918 350	2028 6-<7 631 3 0.72 0.580821918 350	2029 7-<8 631 3 0.72 0.580821918 350	2030 8-<9 631 3 0.72 0.580821918 350	2031-2037 9-<16 572 3 0.72 4.065753425 350	2038 16-<17 261 1 0.73 0.580821918 350	2039 17-<18 261 1 0.73 0.580821918 350	2040-2051 18-<30 261 1 0.73 6.969863014 350	2052-2091 30-<31 233 1 0.73 22.65205479 350	
DBR (liters/kg-day) ASF TAH Duration (years) Frequency (days) Averaging time (days)	2021 3rd Trimester 361 10 0.85 0.25 350 25550	2021 0-<1 1,090 10 0.85 0.33 350 25550	2022 0-<1 1,090 10 0.85 0.580821918 350 25550	2023 1-<2 1,090 10 0.85 0.580821918 350 25550	2024 2~3 631 3 0.72 0.580821918 350 25550	2025 3-4 631 3 0.72 0.580821918 350 25550	2026 4-<5 631 3 0.72 0.580821918 350 25550	2027 5-6 631 3 0.72 0.580821918 350 25550	2028 6-<7 631 3 0.72 0.580821918 350 25550	2029 7-<8 631 3 0.72 0.580821918 350 25550	2030 8-<9 631 3 0.72 0.580821918 350 25550	2031-2037 9-<16 572 3 0.72 4.065753425 350 25550	2038 16-<17 261 1 0.73 0.580821918 350 25550	2039 17-<18 261 1 0.73 0.580821918 350 25550	2040-2051 18-<30 261 1 0.73 6.969863014 350 25550	2052-2091 30-<31 233 1 0.73 22.65205479 350 25550	
DBR (liters/kg-day) ASF TAH Duration (years) Frequency (days) Averaging time (days) CPF (milligrams/kg-day)	2021 3rd Trimester 361 10 0.85 0.25 350 25550 1.1	2021 0-<1 1,090 10 0.85 0.33 350 25550 1.1	2022 0-<1 1,090 10 0.85 0.580821918 350 25550 1.1	2023 1-<2 1,090 10 0.85 0.580821918 350 25550 1.1	2024 2-<3 631 3 0.72 0.580821918 350 25550 1.1	2025 3-4 631 3 0.72 0.580821918 350 25550 1.1	2026 4-<5 631 3 0.72 0.580821918 350 25550 1.1	2027 5-6 631 3 0.72 0.580821918 350 25550 1.1	2028 6-<7 631 3 0.72 0.580821918 350 25550 1.1	2029 7-<8 631 3 0.72 0.580821918 350 25550 1.1	2030 8-<9 631 3 0.72 0.580821918 350 25550 1.1	2031-2037 9-<16 572 3 0.72 4.065753425 350 25550 1.1	2038 16-<17 261 1 0.73 0.580821918 350 25550 1.1	2039 17-<18 261 1 0.73 0.580821918 350 25550 1.1	2040-2051 18-<30 261 1 0.73 6.969863014 350 25550 1.1	2052-2091 30-<31 233 1 0.73 22.65205479 350 25550 1.1	
DBR (liters/kg-day) ASF TAH Duration (years) Frequency (days) Averaging time (days) CPF (milligrams/kg-day) Unit Risk Factor (ug/m³);	2021 3rd Trimester 361 10 0.85 0.25 350 25550 1.1 11.56	2021 0-<1 1,090 10 0.85 0.33 350 25550 1.1 46.19	2022 0-<1 1,090 10 0.85 0.580821918 350 25550	2023 1-<2 1,090 10 0.85 0.580821918 350 25550	2024 2~3 631 3 0.72 0.580821918 350 25550	2025 3-4 631 3 0.72 0.580821918 350 25550	2026 4-<5 631 3 0.72 0.580821918 350 25550	2027 5-6 631 3 0.72 0.580821918 350 25550	2028 6-<7 631 3 0.72 0.580821918 350 25550	2029 7-<8 631 3 0.72 0.580821918 350 25550	2030 8-<9 631 3 0.72 0.580821918 350 25550	2031-2037 9-<16 572 3 0.72 4.065753425 350 25550	2038 16-<17 261 1 0.73 0.580821918 350 25550	2039 17-<18 261 1 0.73 0.580821918 350 25550	2040-2051 18-<30 261 1 0.73 6.969863014 350 25550	2052-2091 30-<31 233 1 0.73 22.65205479 350 25550	
DBR (liters/kg-day) ASF TAH Duration (years) Frequency (days) Averaging time (days) CPF (milligrams/kg-day) Unit Risk Factor (ug/m³) 11 Maximum Off-Season Cor	2021 3rd Trimester 361 10 0.85 0.25 350 25550 1.1 11.56 ncentration (ug/m3 2021	2021 0-<1 1,090 10 0.85 0.33 350 25550 1.1 46.19	2022 0-<1 1,090 10 0.85 0.580821918 350 25550 1.1 81.09	2023 1-<2 1,090 10 0.85 0.580821918 350 25550 1.1 81.09	2024 2-43 631 3 0.72 0.580821918 350 25550 1.1 11.93	2025 3-4 631 3 0.72 0.580821918 350 25550 1.1 11.93	2026 4-<5 631 3 0.72 0.580821918 350 25550 1.1 11.93	2027 5-46 631 3 0.72 0.580821918 350 25550 1.1 11.93	2028 6-<7 631 3 0.72 0.580821918 350 25550 1.1 11.93	2029 7-8 631 3 0.72 0.580821918 350 25550 1.1 11.93	2030 8-<9 631 3 0.72 0.580821918 350 25550 1.1 11.93	2031-2037 9~16 572 3 0.72 4.065753425 350 25550 1.1 75.69	2038 16-<17 261 1 0.73 0.580821918 350 25550 1.1	2039 17~18 261 1 0.73 0.580821918 350 25550 1.1 1.67	2040-2051 18-<30 261 1 0.73 6.969963014 350 25550 1.1 20.01	2052-2091 30-<31 233 1, 0,73 22,65205479 350 25550 1,1 58.06	
DBR (liters/kg-day) ASF TAH Duration (years) Frequency (days) Averaging time (days) CPF (miligrams/kg-day) Unik Risk Factor (ug/m³)-¹ Maximum Off-Season Con	2021 3rd Trimester 361 10 0.85 0.25 350 25550 1.1 11.56 ncentration (ug/m3 2021 3rd Trimester	2021 0-<1 1,090 10 0.85 0.33 350 25550 1.1 46.19	2022 0-<1 1,090 10 0,85 0.580621918 350 25550 1.1 81.09	2023 12 1,090 10 0.85 0.580621918 350 25550 1.1 81.09	2024 2-3 631 3 0.72 0.580821918 350 25550 1.1 11.93	2025 3-4 631 3 0.72 0.580821918 350 25550 1.1 11.93	2026 4-<5 631 3 0.72 0.580821918 350 25550 1.1 11.93	2027 5-6 631 3 0.72 0.580621918 350 25550 1.1 11.93	2028 6-7 631 3 0.72 0.580821918 350 25550 1.1 11.93	2029 7-8 631 3 0.72 0.580821918 350 25550 1.1 11.93	2030 8-49 631 3 0.72 0.580821918 350 25550 1.1 11.93	2031-2037 9-<16 572 3 0.72 4.065753425 350 25550 1.1 75.69	2038 16-417 261 1 0.73 0.580821918 350 25550 1.1 1.67	2039 17~18 261 1 0.73 0.580821918 350 25550 1.1 1.67	2040-2051 18-<30 261 1 0.73 6.969863014 350 25550 1.1 20.01	2052-2091 30-c31 233 1 0.73 22.65205479 350 25550 1.1 56.06	
DBR (liters/kg-day) ASF TAH Duration (years) Frequency (days) Averaging time (days) CPF (milligrams/kg-day) Unit Risk Factor (ug/m³) 11 Maximum Off-Season Cor	2021 3rd Trimester 361 10 0.85 0.25 350 25550 1.1 11.56 ncentration (ug/m3 2021	2021 0-<1 1,090 10 0.85 0.33 350 25550 1.1 46.19	2022 0-<1 1,090 10 0.85 0.580821918 350 25550 1.1 81.09	2023 1-<2 1,090 10 0.85 0.580821918 350 25550 1.1 81.09	2024 2-43 631 3 0.72 0.580821918 350 25550 1.1 11.93	2025 3-4 631 3 0.72 0.580821918 350 25550 1.1 11.93	2026 4-<5 631 3 0.72 0.580821918 350 25550 1.1 11.93	2027 5-46 631 3 0.72 0.580821918 350 25550 1.1 11.93	2028 6-<7 631 3 0.72 0.580821918 350 25550 1.1 11.93	2029 7-8 631 3 0.72 0.580821918 350 25550 1.1 11.93	2030 8-<9 631 3 0.72 0.580821918 350 25550 1.1 11.93	2031-2037 9~16 572 3 0.72 4.065753425 350 25550 1.1 75.69	2038 16-<17 261 1 0.73 0.580821918 350 25550 1.1	2039 17~18 261 1 0.73 0.580821918 350 25550 1.1 1.67	2040-2051 18-<30 261 1 0.73 6.969963014 350 25550 1.1 20.01	2052-2091 30-<31 233 1, 0,73 22,65205479 350 25550 1,1 58.06	
DBR (liters/kg-day) ASF TAH Duration (years) Frequency (days) Averaging time (days) CPF (miligrams/kg-day) Unik Risk Factor (ug/m³)-¹ Maximum Off-Season Con	2021 3rd Trimester 361 10 0.85 0.25 350 25550 1.1 11.56 necentration (ug/m3 2021 3rd Trimester 4.9715E-03	2021 0-<1 1,090 10 0.85 0.33 350 25550 1.1 46.19	2022 0-<1 1,090 10 0,85 0.580621918 350 25550 1.1 81.09	2023 12 1,090 10 0.85 0.580621918 350 25550 1.1 81.09	2024 2-3 631 3 0.72 0.580821918 350 25550 1.1 11.93	2025 3-4 631 3 0.72 0.580821918 350 25550 1.1 11.93	2026 4-<5 631 3 0.72 0.580821918 350 25550 1.1 11.93	2027 5-6 631 3 0.72 0.580621918 350 25550 1.1 11.93	2028 6-7 631 3 0.72 0.580821918 350 25550 1.1 11.93	2029 7-8 631 3 0.72 0.580821918 350 25550 1.1 11.93	2030 8-49 631 3 0.72 0.580821918 350 25550 1.1 11.93	2031-2037 9-<16 572 3 0.72 4.065753425 350 25550 1.1 75.69	2038 16-417 261 1 0.73 0.580821918 350 25550 1.1 1.67	2039 17~18 261 1 0.73 0.580821918 350 25550 1.1 1.67	2040-2051 18-<30 261 1 0.73 6.969863014 350 25550 1.1 20.01	2052-2091 30-c31 233 1 0.73 22.65205479 350 25550 1.1 56.06	
DBR (liters/kg-day) ASF TAH Duration (years) Frequency (days) Averaging time (days) CPF (milligrams/kg-day) Unit Risk Factor (ug/m³);  Maximum Off-Season Cot X Y 691506.70 4168892.79	2021 3rd Trimester 361 10 0.85 0.25 350 25550 1.1 11.56 ncentration (ug/m3 2021 3rd Trimester 4.9715E-03	2021 0-<1 1,090 10 0.85 0.33 350 25550 1.1 46.19	2022 0-<1 1,090 10 0,85 0.580621918 350 25550 1.1 81.09	2023 12 1,090 10 0.85 0.580621918 350 25550 1.1 81.09	2024 2-3 631 3 0.72 0.580821918 350 25550 1.1 11.93	2025 3-4 631 3 0.72 0.580821918 350 25550 1.1 11.93	2026 4-<5 631 3 0.72 0.580821918 350 25550 1.1 11.93	2027 5-6 631 3 0.72 0.580621918 350 25550 1.1 11.93	2028 6-7 631 3 0.72 0.580821918 350 25550 1.1 11.93	2029 7-8 631 3 0.72 0.580821918 350 25550 1.1 11.93	2030 8-49 631 3 0.72 0.580821918 350 25550 1.1 11.93	2031-2037 9-<16 572 3 0.72 4.065753425 350 25550 1.1 75.69	2038 16-417 261 1 0.73 0.580821918 350 25550 1.1 1.67	2039 17~18 261 1 0.73 0.580821918 350 25550 1.1 1.67	2040-2051 18-<30 261 1 0.73 6.969863014 350 25550 1.1 20.01	2052-2091 30-c31 233 1 0.73 22.65205479 350 25550 1.1 56.06	Total
DBR (liters/kg-day) ASF TAH Duration (years) Frequency (days) Averaging time (days) CPF (miligrams/kg-day) Unik Risk Factor (ug/m³)-¹ Maximum Off-Season Cot X Y 691506.70 4168892.79  Annual Risk (risk/million)-	2021 3rd Trimester 361 10 0.85 0.25 350 25550 1.1 11.56 ncentration (ug/m3 2021 3rd Trimester 4.9715E-03	2021 0-<1 1,090 10 0.85 0.33 350 25550 1.1 46.19	2022 0-<1 1,090 10 0.85 0.5890821918 350 25550 1.1 81.09 2022 4.5989E-03	2023 12 1,090 10 0.85 0.580821918 350 25550 1.1 81.09 2023 3,9133E-03	2024 2-<3 631 3,7 0,58082/1918 350 25550 1.1 11.93 2024 3,2278E-03	2025 3-<4 631 3 0.72 0.580821918 350 25550 1.1 11.93 2025 2.5422E-03	2026 4-<5 631 3 0.72 0.580821918 350 25550 1.1 11.93 2026 2.5415E-03	2027 56 631 3 0.72 0.580821918 350 25550 1.1 11.93 2027 2.5408E-03	2028 6-<7 631 3 0.72 0.580821918 350 25550 1.1 11.93 2028 2.5401E-03	2029 7-<8 631 3 0.72 0.580821918 350 25550 1.1 11.93 2029 2.5395E-03	2030 8-49 631 3 0.77 0.560821918 350 25550 1.1 11.93 2030 2.5388E-03	2031-2037 9-416 572 3 0.72 4.0657/53425 350 25550 1.1 75.69	2038 16-<17 261 1 0.73 0.580821918 350 25550 1.1 1.67 2038 2.5386E-03	2039 17-<18 261 1 0.73 0.560821918 350 25550 1.1 1.67 2039 2.5386E-03	2040-2051 18-<30 261 1 0,73 6,969663014 350 25550 1,1 20.01 2040-2051 2,5386E-03	2052-2091 3031 233 1 0.73 22.65205479 350 25550 1.1 58.06	<b>Total</b> 1.5964
DBR (liters/kg-day) ASF TAH Duration (years) Frequency (days) Averaging time (days) CPF (milligrams/kg-day) Unit Risk Factor (ug/m²) <sup>-1</sup> Maximum Off-Season Coi X Y 691506.70 4168892.79  Annual Risk (risk/million)- X Y	2021 3rd Trimester 381 10 0.85 0.25 350 25550 1.1 11.56 ncentration (ug/m3 2021 3rd Trimester 4.9715E-03 2021 3rd Trimester 0.0575 —Total (Peak Seas	2021 1,090 10 0,85 0,33 350 25550 1,1 46,19 2021 4,9715E-03	2022 0-<1 1,090 10 0,85 0,590821918 350 25550 1,1 81.09 2022 4.5989E-03	2023 12 1,090 10 0,085 0,580821918 350 25550 1,1 81.09 2023 3,9133E-03	2024 23 631 3 0.72 0.580821918 350 25550 1.1 11.93 2024 3.2278E-03	2025 3-44 631 3 3,72 0,580821918 350 25550 1,1 11,93 2025 2,5422E-03	2026 4-45 631 3 3,7 0,50/82/1918 350 25550 1,1 11,93 2026 2,5415E-03	2027 56 631 3 0.72 0.580021918 350 25550 1.1 11.93 2027 2.5408E-03	2028 6-<7 631 3 0.72 0.500821918 350 25550 1.1 11.93 2028 2.5401E-03	2029 7-48 631 3 0.72 0.500921918 350 25550 1.1 11.93 2029 2.5395E-03	2030 8-49 631 3 0.72 0.590821918 350 25550 1.1 11.93 2030 2.5388E-03	2031-2037 9-416 572 3 0.72 4.065753425 350 25550 1.1 75.69 2031-2037 2.5388E-03	2038 16-477 261 1 0.73 0.500821918 350 25550 1.1 1.67 2038 2.5386E-03	2039 17-48 261 1 0,73 0,500821918 350 25550 1.1 1.67 2039 2.5386E-03	2040-2051 1830 261 1 0,73 6,99963014 350 25550 1.1 20.01 2040-2051 2040-2051	2052-2091 30-331 233 1 0.73 22.65205479 350 25550 1.1 58.06	
DBR (liters/kg-day) ASF TAH Duration (years) Frequency (days) Averaging time (days) CPF (milligrams/kg-day) Unit Risk Factor (ug/m²)-¹ Maximum Off-Season Coi X Y 691506.70 4168892.79  Annual Risk (risk/million)- X Y 691506.70 4168892.79	2021 3rd Trimester 361 10 0.85 0.25 380 25550 1.1 11.56 ncentration (ug/m3 2021 3rd Trimester 4.9715E-03 -Off-Season 2021 3rd Trimester 0.0575 -Total (Peak Seas	2021 0~1 1.090 10 0.85 0.33 350 25550 1.1 46.19 2021 4.9715E-03	2022 0-41 1,090 10 0,85 0,580621918 350 25550 1,1 81.09 2022 4.5989E-03	2023 12 1.090 10 0.85 0.580621918 350 25550 1.1 81.09 2023 3.9133E-03	2024 2-<3 631 3 0,72 0.580821918 350 25550 1.1 11.93 2024 3.2276E-03	2025 3-44 631 3 0.72 0.500021918 350 25550 1.1 11.93 2025 2.5422E-03	2026 4-45 631 3 0,72 0,500821918 350 25550 1,1 11,93 2026 2,5415E-03	2027 56 631 3 0,72 0,580821918 350 25550 1.1 11.93 2027 2.5408E-03	2028 6-<7 631 3 0.72 0.580621918 350 25550 1.1 11.93 2028 2.5401E-03	2029 7-48 631 3 0.72 0.590821918 350 25550 1.1 11.93 2029 2.5395E-03	2030 8-<9 631 3 0.72 0.580821918 350 25550 1.1 11.93 2030 2.5388E-03	2031-2037 9-416 572 3 0.72 4.065753425 350 25550 1.1 75.69 2031-2037 2.5388E-03	2038 16-47 261 1 0.73 0.590821918 330 25550 1.1 1.67 2038 2.5386E-03	2039 17-48 261 1 0,73 0,580821918 350 25550 1,1 1,67 2039 2,5386E-03	2040-2051 1830 261 1 0.73 6.96983014 330 25550 1.1 20.01 2040-2051 2.5386E-03	2052-2091 30-331 233 1 1, 73 22.65205479 350 25550 1,1 58.06 2052-2091 2.5371E-03	1.5964
DBR (liters/kg-day) ASF TAH Duration (years) Frequency (days) Averaging time (days) CPF (milligrams/kg-day) Unit Risk Factor (ug/m²)¹ Maximum Off-Season Coi X Y 691506.70 4168892.79  Annual Risk (risk/million)- X Annual Risk (risk/million)- Annual Risk (risk/million)-	2021 3rd Trimester 381 10 0.85 0.25 350 25550 1.1 11.56 ncentration (ug/m3 2021 3rd Trimester 4.9715E-03 2021 3rd Trimester 0.0575 —Total (Peak Seas	2021 1,090 10 0,85 0,33 350 25550 1,1 46,19 2021 4,9715E-03	2022 0-<1 1,090 10 0,85 0,590821918 350 25550 1,1 81.09 2022 4.5989E-03	2023 12 1,090 10 0,085 0,580821918 350 25550 1,1 81.09 2023 3,9133E-03	2024 23 631 3 0.72 0.580821918 350 25550 1.1 11.93 2024 3.2278E-03	2025 3-44 631 3 3,72 0,580821918 350 25550 1,1 11,93 2025 2,5422E-03	2026 4-45 631 3 3,7 0,50/82/1918 350 25550 1,1 11,93 2026 2,5415E-03	2027 56 631 3 0.72 0.580021918 350 25550 1.1 11.93 2027 2.5408E-03	2028 6-<7 631 3 0.72 0.500821918 350 25550 1.1 11.93 2028 2.5401E-03	2029 7-48 631 3 0.72 0.500921918 350 25550 1.1 11.93 2029 2.5395E-03	2030 8-49 631 3 0.72 0.590821918 350 25550 1.1 11.93 2030 2.5388E-03	2031-2037 9-416 572 3 0.72 4.065753425 350 25550 1.1 75.69 2031-2037 2.5388E-03	2038 16-477 261 1 0.73 0.500821918 350 25550 1.1 1.67 2038 2.5386E-03	2039 17-48 261 1 0,73 0,500821918 350 25550 1.1 1.67 2039 2.5386E-03	2040-2051 1830 261 1 0,73 6,99963014 350 25550 1.1 20.01 2040-2051 2040-2051	2052-2091 30-331 233 1 0.73 22.65205479 350 25550 1.1 58.06	

#### **Almond Sheller Project**

#### 70-year Lifetime Cancer Risk—Operations

Maximally Exposed Individual (MEI) UTM: 691506.70, 4168892.79

Cancer Risk at the MEI (On-site Residence)

9.86

Threshold of Significance

20

**Exceeds threshold?** 

No

**Estimates of Chronic Non-Cancer Hazard Index (CNCHI)** 

**Unmitigated** 

**Chronic Non-Cancer Hazard Index at the MEI** 

Maximally Exposed Individual (MEI) UTM: 691506.70, 4168892.79

Reference Exposure Level (REL) for DPM: 5

CNCHI = DPM/REL

**Maximum Annual** 

X Y Average DPM (m) (m) (ug/m3) CNCHI 691506.70 4168892.79 0.04 0.008153

Chronic

**Non-Cancer Hazard** 

Index

0.008153

Threshold of Significance

1

**Exceeds threshold?** 

No

# **Health Risk Assessment**

# Almond Sheller Project Summary of Total Cancer Risk from DPM at the Offsite Maximally Exposed Individual (MEI)

#### Almond Sheller Project Total PM10 from All Operational Activities

Offsite Maximally Exposed Individual (MEI) UTM: 691511.55, 4169004.64

This summary shows the health risks at the offsite MEI. The offsite MEI was determined to be an existing residence located approximately 200 feet northwest of the project site, at 670 N Hopper Rd.

			Operations	Operations	Operations	Operations	Operations	Operations
			2021	2022	2025	2030	2040	2050
			Total	Total	Total	Total	Total	Total
			DPM	DPM	DPM	DPM	DPM	DPM
	X	Υ	(ug/m3)	(ug/m3)	(ug/m3)	(ug/m3)	(ug/m3)	(ug/m3)
Peak Season	691511.55	4169004.64	4.1956E-02	3.9801E-02	2.4005E-02	2.3986E-02	2.3992E-02	2.3980E-02
Off Season	691511.55	4169004.64	5.6070E-03	5.3276E-03	3.8514E-03	3.8483E-03	3.8484E-03	3.8466E-03

#### Almond Sheller Project

#### 70-year Lifetime Cancer Risk—Operations

Offsite Maximally Exposed I	Individual (MEI) UTM	1: 691511.55, 41690	004.64														
Peak Season Duration		years (percent of the															
	Operations	Operations	Operations	Operations	Operations	Operations	Operations	Operations	Operations	Operations	Operations	Operations	Operations	Operations	Operations	Operations	
	2021	2021	2022	2023	2024	2025	2026	2027	2028	2029	2030	2031-2037	2038	2039	2040-2051	2052-2091	
Age	3rd Trimester	0-<1	0-<1	1-<2	2-<3	3-<4	4-<5	5-<6	6-<7	7-<8	8-<9	9-<16	16-<17	17-<18	18 <b>-&lt;</b> 30	30-<31	
DBR (liters/kg-day)	361	1,090	1,090	1,090	631	631	631	631	631	631	631	572	261	261	261	233	
ASF	10	10	10	10	3	3	3	3	3	3	3	3	1	1	1	1	
TAH	0.85	0.85	0.85	0.85	0.72	0.72	0.72	0.72	0.72	0.72	0.72	0.72	0.73	0.73	0.73	0.73	
Duration (years)	0.25	0.17	0.419178082	0.419178082	0.419178082	0.419178082	0.419178082	0.419178082	0.419178082	0.419178082	0.419178082	2.934246575	0.419178082	0.419178082	5.030136986	16.34794521	
Frequency (days)	350	350	350	350	350	350	350	350	350	350	350	350	350	350	350	350	
Averaging time (days)	25550	25550	25550	25550	25550	25550	25550	25550	25550	25550	25550	25550	25550	25550	25550	25550	
CPF (milligrams/kg-day)	1.1	1.1	1.1	1.1	1.1	1.1	1.1	1.1	1.1	1.1	1.1	1.1	1.1	1.1	1.1	1.1	
Unit Risk Factor (ug/m <sup>3</sup> ) <sup>-1</sup>	11.56	23.62	58.52	58.52	8.61	8.61	8.61	8.61	8.61	8.61	8.61	54.63	1.20	1.20	14.44	41.90	
Maximum Peak Season C	Concentration (ug/m 2021	n3)															
X Y	3rd Trimester	2021	2022	2023	2024	2025	2026	2027	2028	2029	2030	2031-2037	2038	2039	2040-2051	2052-2091	
691511.55 4169004.64	4.1956E-02	4.1956E-02	3.9801E-02	3,4536E-02	2.9270E-02	2.4005E-02	2,4001E-02	2,3997E-02	2.3993E-02	2.3990E-02	2.3986E-02	2.3986E-02	2.3986E-02	2.3986E-02	2.3992E-02	2.3980E-02	
Offsite Maximally Exposed I Annual Risk (risk/million)-		1: 691511.55, 41690	004.64														
X Y	3rd Trimester	2021	2022	2023	2024	2025	2026	2027	2028	2029	2030	2031-2037	2038	2039	2040-2051	2052-2091	Total
691511.55 4169004.64	0.4850	0.9910	2.3292	2.0211	0.2520	0.2067	0.2066	0.2066	0.2066	0.2065	0.2065	1.3103	0.0289	0.0289	0.3465	1.0047	10.0369
Off Season Duration	0.580821918	years (percent of the	he year)														
	Operations	Operations	Operations	Operations	Operations	Operations	Operations	Operations	Operations	Operations	Operations	Operations	Operations	Operations	Operations	Operations	
	2021	2021	2022	2023	2024	2025	2026	2027	2028	2029	2030	2031-2037	2038	2039	2040-2051	2052-2091	
Age	3rd Trimester	0-<1	0-<1	1-<2	2-<3	3-<4	4-<5	5-<6	6-<7	7 <b>-&lt;</b> 8	8-<9	9-<16	16-<17	17-<18	18-<30	30-<31	
DBR (liters/kg-day)	361	1,090	1,090	1,090	631	631	631	631	631	631	631	572	261	261	261	233	
ASF	10	10	10	10	3	3	3	3	3	3	3	3	. 1	1	. 1	. 1	
TAH	0.85	0.85	0.85	0.85	0.72	0.72	0.72	0.72	0.72	0.72	0.72	0.72	0.73	0.73	0.73	0.73	
Duration (years)	0.25 350	0.33 350	0.580821918	0.580821918	0.580821918	0.580821918 350	0.580821918	0.580821918	0.580821918	0.580821918	0.580821918	4.065753425	0.580821918	0.580821918	6.969863014	22.65205479	
Frequency (days) Averaging time (days)	25550	25550	350 25550	350 25550	350 25550	25550	350 25550	350 25550	350 25550	350 25550	350 25550	350 25550	350 25550	350 25550	350 25550	350 25550	
CPF (milligrams/kg-day)	1.1	1.1	1.1	1.1	1.1	1.1	1.1	1.1	1.1	1.1	1.1	1.1	1.1	1.1	1.1	1.1	
Unit Risk Factor (ug/m <sup>3</sup> ) <sup>-1</sup>	11.56	46.19	81.09	81.09	11.93	11.93	11.93	11.93	11.93	11.93	11.93	75.69	1.67	1.67	20.01	58.06	
omertion radior (agrir)	11.00	40.10	01.00	01.00	11.00	11.50	11.50	11.00	11.00	11.00	11.00	70.00	1.07	1.07	20.01	00.00	
Maximum Off-Season Co	2021																
X Y	3rd Trimester	2021	2022	2023	2024	2025	2026	2027	2028	2029	2030	2031-2037	2038	2039	2040-2051	2052-2091	
691511.55 4169004.64	5,6070E-03	5.6070E-03	5.3276E-03	4.8355E-03	4.3435E-03	3.8514E-03	3.8508E-03	3.8502E-03	3.8495E-03	3.8489E-03	3.8483E-03	3.8483E-03	3.8484E-03	3.8484E-03	3.8484E-03	3.8466E-03	
Annual Risk (risk/million)-	-Off-Season																
,	2021																
X Y	3rd Trimester	2021	2022	2023	2024	2025	2026	2027	2028	2029	2030	2031-2037	2038	2039	2040-2051	2052-2091	Total
					0.0518	0.0459	0.0459	0.0459	0.0459	0.0459	0.0459	0.2913	0.0064	0.0064	0.0770	0.2233	2.0797
691511.55 4169004.64	0.0648	0.2590	0.4320	0.3921	0.0516	0.0433	0.0433	0.0400	0.0100	0.0100	0.0100	0.2010	0.000	0.0001	0.0770	0.2200	2.0151
691511.55 4169004.64  Annual Risk (risk/million)-	—Total (Peak Seas			0.3921	0.0516	0.0409	0.0439	0.0403	010.100	010 100	3.0.100	5,2515	0.000	3,000	0.0770	0.2200	2.0101
Annual Risk (risk/million)-	—Total (Peak Seas 2021	on and Off-Seaso	n)														
	—Total (Peak Seas			2023 2.4132	2024 0.3038	2025 0.2526	2026 0.2526	<b>2027</b> 0.2525	2028 0.2525	<b>2029</b> 0.2524	2030 0.2524	2031-2037 1.6016	2038 0.0353	2039 0.0353	2040-2051 0.4235	2052-2091 1.2281	Total 12.1166

#### **Almond Sheller Project**

#### 70-year Lifetime Cancer Risk—Operations

Offsite Maximally Exposed Individual (MEI) UTM: 691511.55, 4169004.64

Cancer Risk at the Offsite MEI

12.12

Threshold of Significance

20

**Exceeds threshold?** 

No

Estimates of Chronic Non-Cancer Hazard Index (CNCHI)

**Unmitigated** 

**Chronic Non-Cancer Hazard Index at the Offsite MEI** 

Offsite Maximally Exposed Individual (MEI) UTM: 691511.55, 4169004.64

Reference Exposure Level (REL) for DPM: 5

CNCHI = DPM/REL

Maximum Annual
X Y Average DPM

(m) (m) (ug/m3) CNCHI 691511.55 4169004.64 0.04 0.008391

Chronic

**Non-Cancer Hazard** 

Index

0.008391

Threshold of Significance

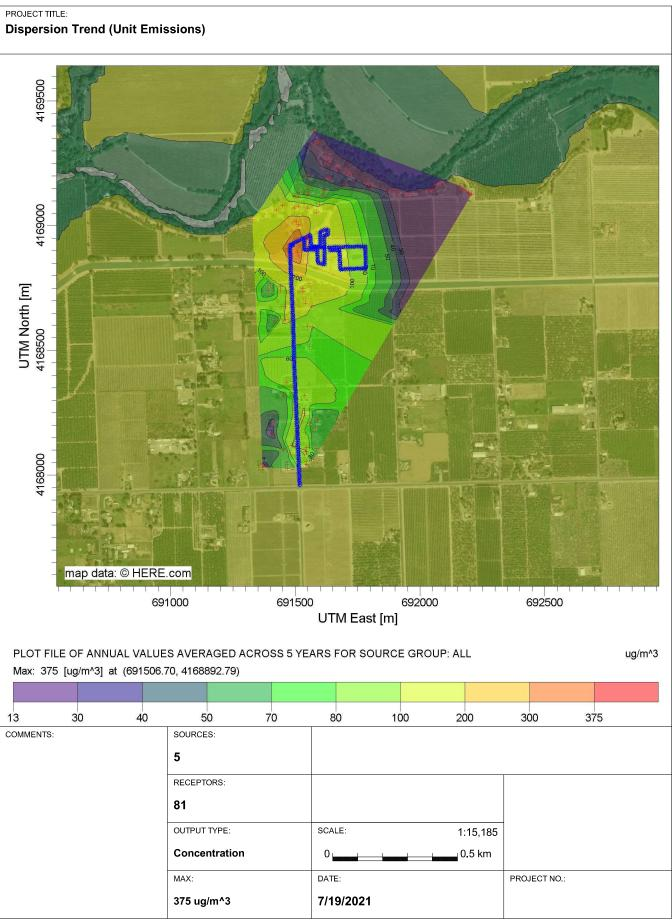
1

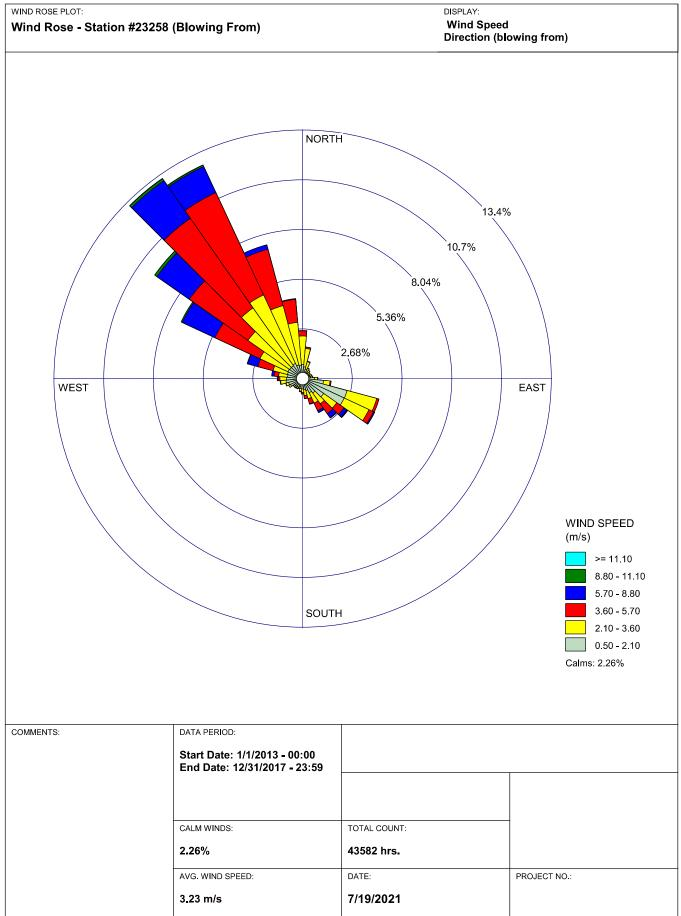
**Exceeds threshold?** 

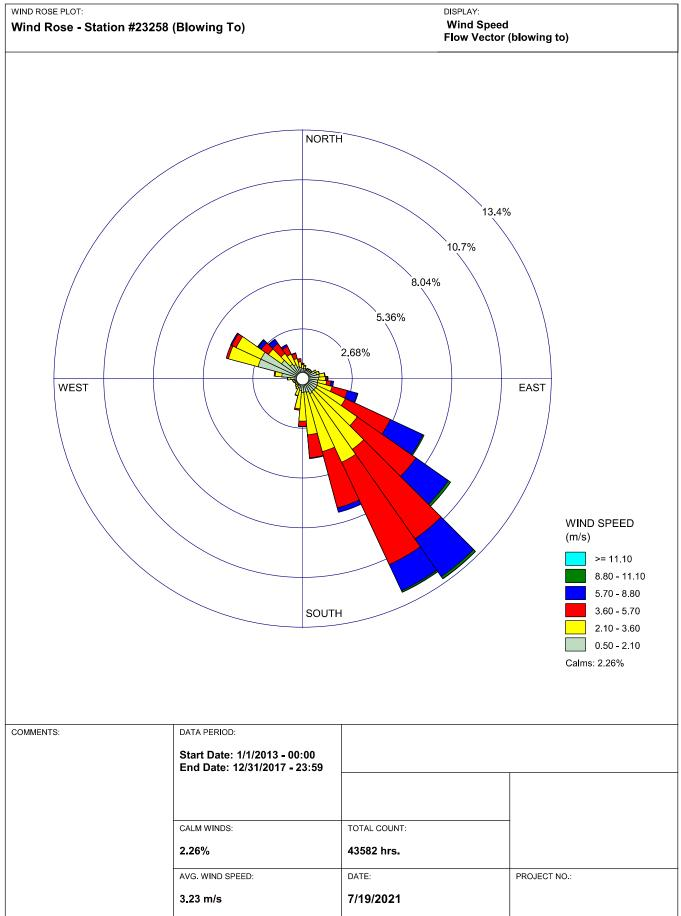
No

## **Health Risk Assessment**

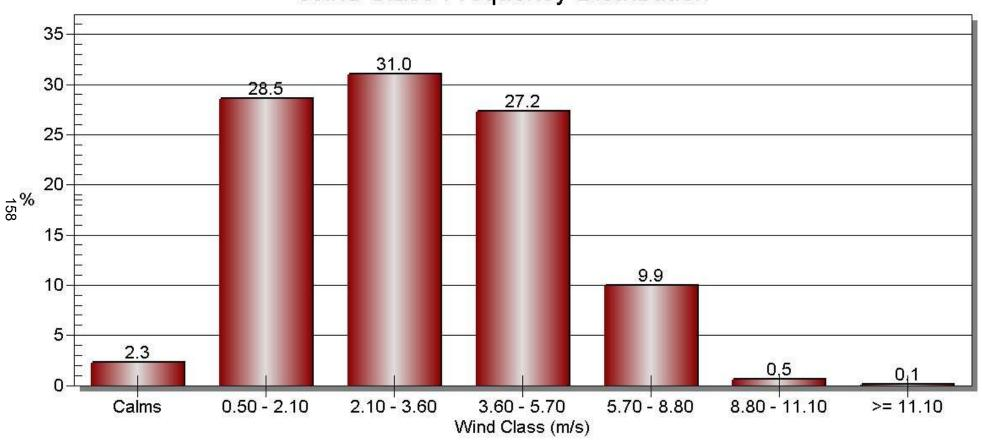
# Almond Sheller Project Parameters and Supporting Information







## Wind Class Frequency Distribution







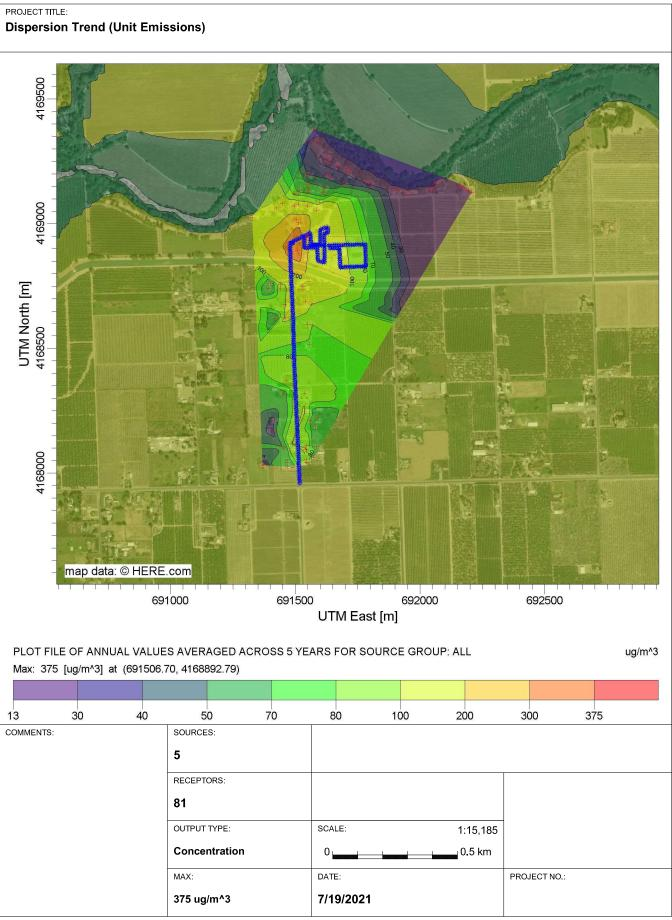
#### **Daily Truck Trip Estimates (Peak Season)**

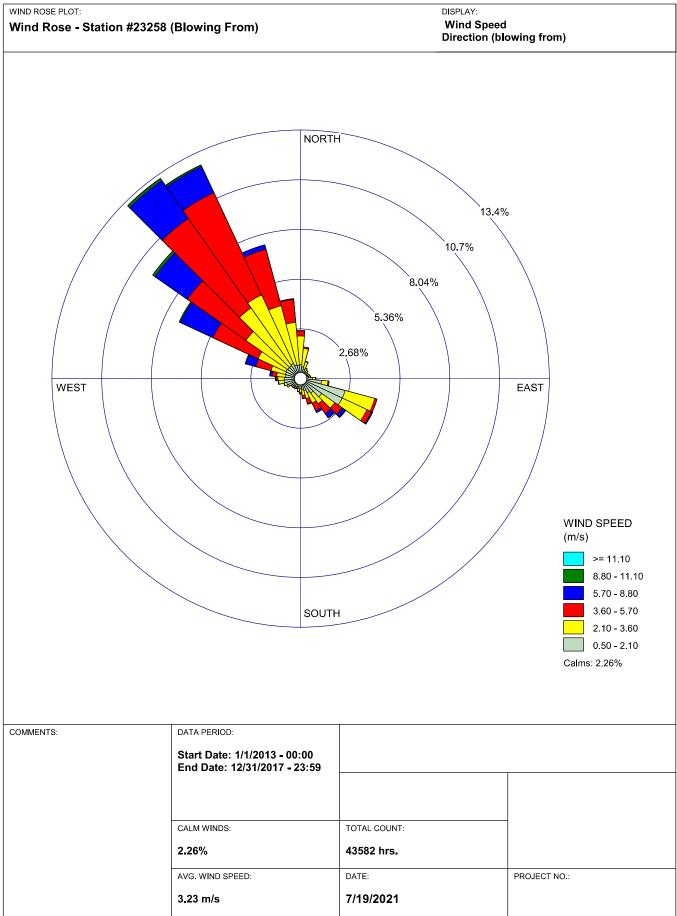
Time Period to Estimate Daily Trips

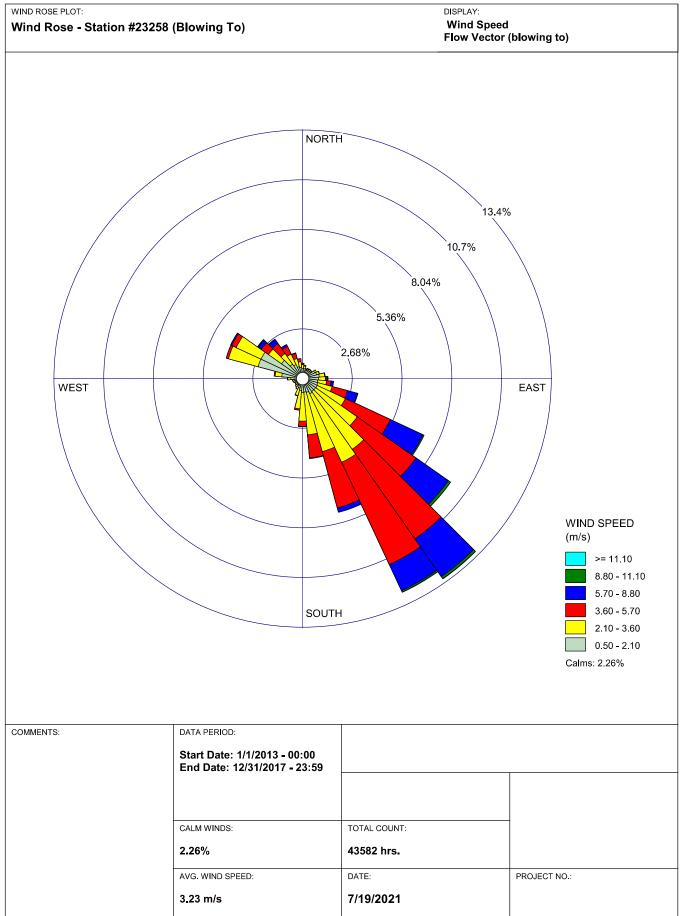
Start End Aug Jan

5 months 153 days

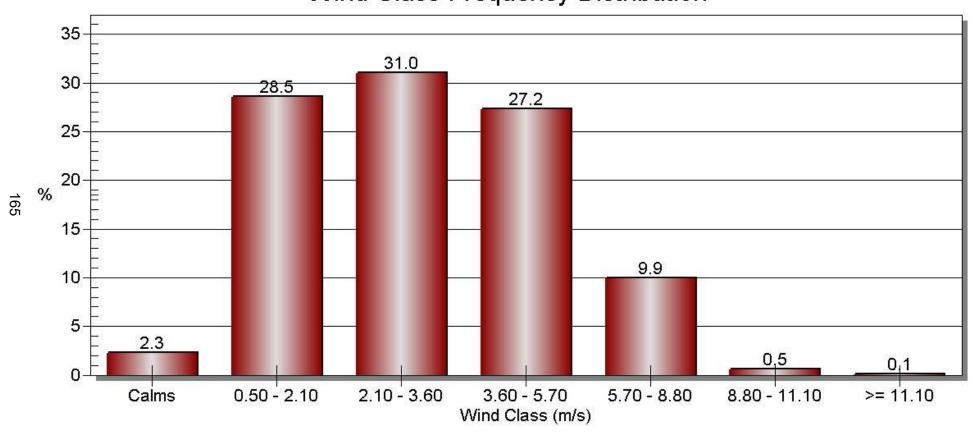
	field run nuts. Mid-August – Mid October. et of doubles (Hoppers)	Inbound Trips 471	Outbound Trips 471	Total Trips 942	Days 62	Trips/Day 15.1935	After Rounding (Trips/Day) 15
2. 170 - outboun *2 axle truck with f *3 axle truck with s		170	170	340	62	5.48387	6
	f outbound shell. Mid Aug-Mid Nov. drive semi-trailers.	135	135	270	94	2.87234	3
	f hull outbound sept-jun 1st. t drive semi-trailers.	200	200	400	105	3.80952	4
5. 85 – Loads of *3 axle super dum	trash. Nov – Jan (1-2 day). p trucks	85	85	170	62	2.74194	3
		MUDT (3	ovlo truck us			/y ag truck)	22 3
		וטחווו (3	axle truck us	•		axle truck)	3 6
					(52.151 1	Total	31

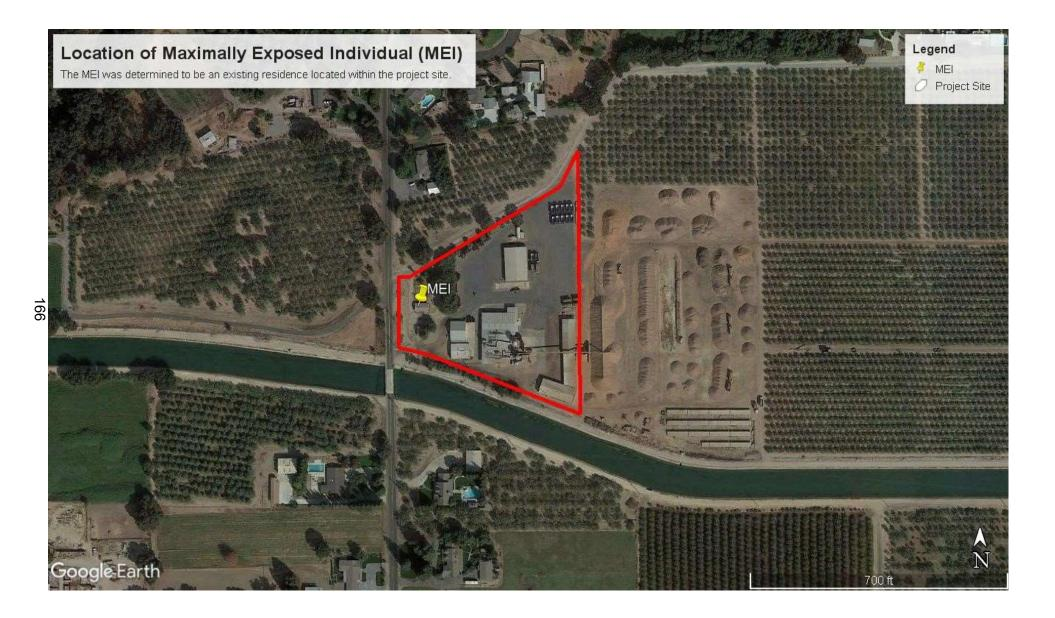






### Wind Class Frequency Distribution





#### **Daily Truck Trip Estimates (Peak Season)**

Time Period to Estimate Daily Trips

Start End Aug Jan

5 months 153 days

370 - inbound field run nuts. Mid-August – Mid October.  *2-axle truck pull set of doubles (Hoppers)	Inbound Trips 471	Outbound Trips 471	Total Trips 942	Days 62	Trips/Day 15.1935	After Rounding (Trips/Day) 15
<ul> <li>2. 170 - outbound meats. Mid Aug- Mid Oct.</li> <li>*2 axle truck with flat double trailers.</li> <li>*3 axle truck with semi-trailers.</li> </ul>	170	170	340	62	5.48387	6
<ul><li>3. 135 - Loads of outbound shell. Mid Aug-Mid Nov.</li><li>*3 axle truck – belt drive semi-trailers.</li></ul>	135	135	270	94	2.87234	3
<ul><li>4. 200 - Loads of hull outbound sept-jun 1st.</li><li>*3 axle truck – belt drive semi-trailers.</li></ul>	200	200	400	105	3.80952	4
<ul><li>5. 85 – Loads of trash. Nov – Jan (1-2 day).</li><li>*3 axle super dump trucks</li></ul>	85	85	170 T7	62 7 Ag (heav	2.74194 vy ag truck)	3 22
	MHDT (3	axle truck us			sh pickups) axle truck) Total	3 6 <b>31</b>

# **Health Risk Assessment**

# Almond Sheller Project DPM from Off-road Equipment Use

Almond Sheller Project - On-site Equipment and On-site Dust Emissions - Stanislaus County, Annual

#### EMFAC Off-Model Adjustment Factors for Gasoline Light Duty Vehicle to Account for the SAFE Vehicle Rule Not Applied

# Almond Sheller Project - On-site Equipment and On-site Dust Emissions Stanislaus County, Annual

#### 1.0 Project Characteristics

#### 1.1 Land Usage

Urbanization

Land Uses	Size	Metric	Lot Acreage	Floor Surface Area	Population
User Defined Industrial	1,00	User Defined Unit	4.00	0.00	0

Precipitation Freq (Days)

46

#### 1.2 Other Project Characteristics

Rural

	Or burnzution	rtarar	Willia Opeca (III/o)		r recipitation ried (Baye)	
_	Climate Zone	3			Operational Year	2021
70	Utility Company	Pacific Gas and Electric Comp	pany			
	CO2 Intensity (lb/MWhr)	203.98	CH4 Intensity (lb/MWhr)	0.033	N2O Intensity (lb/MWhr)	.004

2.2

#### 1.3 User Entered Comments & Non-Default Data

Project Characteristics - Almond Sheller Project - On-site Equipment + On-site Dust Emission Estimates

Wind Speed (m/s)

Land Use - 4-acre project site

Construction Phase - Operational estimates only (zeroed out construction parameters - the project does not involve construction)

Off-road Equipment - Zeroed out construction equipment

Off-road Equipment - On-site equipment

Off-road Equipment - On-site equipment

Trips and VMT - On-site operational equipment represented in the construction phase to account for fugitive dust-no construction is proposed as part of the project Daily on-site trips during the peak season for dust estimates

31 daily truck trips

On-site travel

On-road Fugitive Dust - 10% of on-site travel paths paved (project-specific information)

Construction Off-road Equipment Mitigation - Dust control measures applied

#### Almond Sheller Project - On-site Equipment and On-site Dust Emissions - Stanislaus County, Annual

#### EMFAC Off-Model Adjustment Factors for Gasoline Light Duty Vehicle to Account for the SAFE Vehicle Rule Not Applied

Table Name	Column Name	Default Value	New Value
tblConstructionPhase	NumDays	8.00	154.00
tblConstructionPhase	NumDays	8.00	211.00
tblConstructionPhase	NumDaysWeek	5.00	7.00
tblLandUse	LotAcreage	0.00	4.00
tblOffRoadEquipment	HorsePower	203.00	179.00
tblOffRoadEquipment	HorsePower	203.00	179.00
tblOffRoadEquipment	OffRoadEquipmentUnitAmount	0.00	2.00
tblOffRoadEquipment	OffRoadEquipmentUnitAmount	0.00	2.00
tblOffRoadEquipment	OffRoadEquipmentUnitAmount	0.00	1.00
tblOffRoadEquipment	OffRoadEquipmentUnitAmount	0.00	1.00
tblOffRoadEquipment	PhaseName		On-site Equipment (Peak Season)
tblOffRoadEquipment	PhaseName		On-site Equipment (Peak Season)
tblOffRoadEquipment	PhaseName		On-site Equipment (Off Season)
tblOffRoadEquipment	PhaseName		On-site Equipment (Off Season)
tblOnRoadDust	HaulingPercentPave	100.00	10.00
tblOnRoadDust	HaulingPercentPave	100.00	10.00
tblOnRoadDust	MeanVehicleSpeed	40.00	15.00
tblOnRoadDust	MeanVehicleSpeed	40.00	15.00
tblProjectCharacteristics	UrbanizationLevel	Urban	Rural
tblTripsAndVMT	HaulingTripLength	20.00	0.33
tblTripsAndVMT	HaulingTripLength	20.00	0.33
tblTripsAndVMT	HaulingTripNumber	0.00	31.00
tblTripsAndVMT	HaulingTripNumber	0.00	4.00
tblTripsAndVMT	WorkerTripNumber	8.00	0.00
tblTripsAndVMT	WorkerTripNumber	8.00	0.00

Almond Sheller Project - On-site Equipment and On-site Dust Emissions - Stanislaus County, Annual

#### EMFAC Off-Model Adjustment Factors for Gasoline Light Duty Vehicle to Account for the SAFE Vehicle Rule Not Applied

#### 2.0 Emissions Summary

#### 2.1 Overall Construction

#### **Unmitigated Construction**

	ROG	NOx	CO	SO2	Fugitive PM10	Exhaust PM10	PM10 Total	Fugitive PM2.5	Exhaust PM2.5	PM2.5 Total	Bio- CO2	NBio- CO2	Total CO2	CH4	N2O	CO2e
Year					tons	s/yr							МТ	/yr		
2021	0.0376	0.3863	0.2509	5.7000e-004	3.6000e-003	0.0188	0.0224	3.6000e-004	0.0173	0.0177	0.0000	50.4421	50.4421	0.0163	1.0000e-005	
2022	0.0449	0.4431	0.3393	8.0000e-004	4.9000e-004	0.0213	0.0218	5.0000e-005	0.0196	0.0196	0.0000	69.8552	69.8552	0.0226	0.0000	70.4203
Maximum	0.0449	0.4431	0.3393	8.0000e-004	3.6000e-003	0.0213	0.0224	3.6000e-004	0.0196	0.0196	0.0000	69.8552	69.8552	0.0226	1.0000e-005	70.4203

#### **Mitigated Construction**

	ROG	NOx	CO	SO2	Fugitive PM10	Exhaust PM10	PM10 Total	Fugitive PM2.5	Exhaust PM2.5	PM2.5 Total	Bio- CO2	NBio- CO2	Total CO2	CH4	N2O	CO2e
Year					tons	s/yr							MT	/yr		
2021	0.0376	0.3863	0.2509	5.7000e-004	3.6000e-003	0.0188	0.0224	3.6000e-004	0.0173	0.0177	0.0000	50.4421	50.4421	0.0163	1.0000e-005	50.8522
2022	0.0449	0.4431	0.3393	8.0000e-004	4.9000e-004	0.0213	0.0218	5.0000e-005	0.0196	0.0196	0.0000	69.8551	69.8551	0.0226	0.0000	70.4202
Maximum	0.0449	0.4431	0.3393	8.0000e-004	3.6000e-003	0.0213	0.0224	3.6000e-004	0.0196	0.0196	0.0000	69.8551	69.8551	0.0226	1.0000e-005	70.4202

	ROG	NOx	со	SO2	Fugitive PM10	Exhaust PM10	PM10 Total	Fugitive PM2.5	Exhaust PM2.5	PM2.5 Total	Bio- CO2	NBio-CO2	Total CO2	CH4	N20	CO2e
Percent Reduction	0.00	0.00	0.00	0.00	0.00	0.00	0.00	0.00	0.00	0.00	0.00	0.00	0.00	0.00	0.00	0.00

#### Almond Sheller Project - On-site Equipment and On-site Dust Emissions - Stanislaus County, Annual

#### EMFAC Off-Model Adjustment Factors for Gasoline Light Duty Vehicle to Account for the SAFE Vehicle Rule Not Applied

Quarter	Start Date	End Date	Maximum Unmitigated ROG + NOX (tons/quarter)	Maximum Mitigated ROG + NOX (tons/quarter)
1	8-2-2021	11-1-2021	0.2548	0.2548
2	11-2-2021	2-1-2022	0.2195	0.2195
3	2-2-2022	5-1-2022	0.1463	0.1463
4	5-2-2022	8-1-2022	0.1513	0.1513
5	8-2-2022	9-30-2022	0.0987	0.0987
		Highest	0.2548	0.2548

#### 3.0 Construction Detail

#### **Construction Phase**

	Phase Number	Phase Name	Phase Type	Start Date	End Date	Num Days Week	Num Days	Phase Description
۷.	1	On-site Equipment (Peak Season)	Grading	8/1/2021	1/1/2022	7	154	
73	2	On-site Equipment (Off Season)	Grading	1/2/2022	10/24/2022	5	211	

Acres of Grading (Site Preparation Phase): 0

Acres of Grading (Grading Phase): 0

Acres of Paving: 0

Residential Indoor: 0; Residential Outdoor: 0; Non-Residential Indoor: 0; Non-Residential Outdoor: 0; Striped Parking Area: 0 (Architectural Coating -

#### OffRoad Equipment

Phase Name	Offroad Equipment Type	Amount	Usage Hours	Horse Power	Load Factor
On-site Equipment (Peak Season)	Forklifts	2	7.00	89	0.20
On-site Equipment (Peak Season)	Rubber Tired Loaders	1	7.00	179	0.36
On-site Equipment (Off Season)	Forklifts	2	7.00	89	0.20
On-site Equipment (Off Season)	Rubber Tired Loaders	1	7.00	179	0.36

#### **Trips and VMT**

Phase Name	Offroad Equipment Count	Worker Trip Number	Vendor Trip Number	Hauling Trip Number	Worker Trip Length	Vendor Trip Length	Hauling Trip Length	Worker Vehicle Class	Vendor Vehicle Class	Hauling Vehicle Class
On-site Equipment (Peak Season)	3	0.00	0.00	31.00	16 <b>.</b> 80	6.60	0.33	LD_Mix	HDT_Mix	HHDT
On-site Equipment (Off Season)	3	0.00	0.00	4.00	16.80	6.60	0 <b>.</b> 33	LD_Mix	HDT_Mix	HHDT

1/3

CalEEMod Version: CalEEMod.2020.4.0

Date: 7/27/2021 9:26 PM

Almond Sheller Project - On-site Equipment and On-site Dust Emissions - Stanislaus County, Annual

#### EMFAC Off-Model Adjustment Factors for Gasoline Light Duty Vehicle to Account for the SAFE Vehicle Rule Not Applied

#### **3.1 Mitigation Measures Construction**

Water Exposed Area

Water Unpaved Roads

Reduce Vehicle Speed on Unpaved Roads

#### 3.2 On-site Equipment (Peak Season) - 2021

#### **Unmitigated Construction On-Site**

	ROG	NOx	СО	SO2	Fugitive PM10	Exhaust PM10	PM10 Total	Fugitive PM2.5	Exhaust PM2.5	PM2.5 Total	Bio- CO2	NBio- CO2	Total CO2	CH4	N2O	CO2e
Category					ton	s/yr							МТ	/yr		
Fugitive Dust					0.0000	0.0000	0.0000	0.0000	0.0000	0.0000	0.0000	0.0000	0.0000	0.0000	0.0000	0.0000
Off-Road	0.0376	0.3859	0.2507	5.7000e-004		0.0188	0.0188		0.0173	0.0173	0.0000	50.3853	50.3853	0.0163	0.0000	50.7927
Total	0.0376	0.3859	0.2507	5.7000e-004	0.0000	0.0188	0.0188	0.0000	0.0173	0.0173	0.0000	50.3853	50.3853	0.0163	0.0000	50.7927

#### **Unmitigated Construction Off-Site**

	ROG	NOx	CO	SO2	Fugitive PM10	Exhaust PM10	PM10 Total	Fugitive PM2.5	Exhaust PM2.5	PM2.5 Total	Bio- CO2	NBio- CO2	Total CO2	CH4	N2O	CO2e
Category					tons	s/yr							MT	/yr		
Hauling	2.0000e- 005	3.4000e-004	2.3000e-004	0.0000	3.6000e-003	0.0000	3.6000e-003	3.6000e-004	0.0000	3.6000e-004	0.0000	0.0568	0.0568	0.0000	1.0000e-005	0.0595
Vendor	0.0000	0.0000	0.0000	0.0000	0.0000	0.0000	0.0000	0.0000	0.0000	0.0000	0.0000	0.0000	0.0000	0.0000	0.0000	0.0000
Worker	0.0000	0.0000	0.0000	0.0000	0.0000	0.0000	0.0000	0.0000	0.0000	0.0000	0.0000	0.0000	0.0000	0.0000	0.0000	0.0000
Total	2.0000e- 005	3.4000e-004	2.3000e-004	0.0000	3.6000e-003	0.0000	3.6000e-003	3.6000e-004	0.0000	3.6000e-004	0.0000	0.0568	0.0568	0.0000	1.0000e-005	0.0595

#### Almond Sheller Project - On-site Equipment and On-site Dust Emissions - Stanislaus County, Annual

#### EMFAC Off-Model Adjustment Factors for Gasoline Light Duty Vehicle to Account for the SAFE Vehicle Rule Not Applied

#### **Mitigated Construction On-Site**

	ROG	NOx	CO	SO2	Fugitive PM10	Exhaust PM10	PM10 Total	Fugitive PM2.5	Exhaust PM2.5	PM2.5 Total	Bio- CO2	NBio- CO2	Total CO2	CH4	N2O	CO2e
Category					ton	s/yr							МТ	/yr		
Fugitive Dust					0.0000	0.0000	0.0000	0.0000	0.0000	0.0000	0.0000	0.0000	0.0000	0.0000	0.0000	0.0000
Off-Road	0.0376	0.3859	0.2507	5.7000e-004		0.0188	0.0188		0.0173	0.0173	0.0000	50,3853	50.3853	0.0163	0.0000	50.7927
Total	0.0376	0.3859	0.2507	5.7000e-004	0.0000	0.0188	0.0188	0.0000	0.0173	0.0173	0.0000	50.3853	50.3853	0.0163	0.0000	50.7927

#### **Mitigated Construction Off-Site**

		ROG	NOx	СО	SO2	Fugitive PM10	Exhaust PM10	PM10 Total	Fugitive PM2.5	Exhaust PM2.5	PM2.5 Total	Bio- CO2	NBio- CO2	Total CO2	CH4	N2O	CO2e
175	Category					ton	s/yr							MT	/yr		
I	Hauling	2.0000e- 005	3.4000e-004	2.3000e-004	0.0000	3.6000e-003	0.0000	3.6000e-003	3.6000e-004	0.0000	3.6000e-004	0.0000	0.0568	0.0568	0.0000	1.0000e-005	0.0595
	Vendor	0.0000	0.0000	0.0000	0.0000	0.0000	0.0000	0.0000	0.0000	0.0000	0.0000	0.0000	0.0000	0.0000	0.0000	0.0000	0.0000
	Worker	0.0000	0.0000	0.0000	0.0000	0.0000	0.0000	0.0000	0.0000	0.0000	0.0000	0.0000	0.0000	0.0000	0.0000	0.0000	0.0000
	Total	2.0000e- 005	3.4000e-004	2.3000e-004	0.0000	3.6000e-003	0.0000	3.6000e-003	3.6000e-004	0.0000	3.6000e-004	0.0000	0.0568	0.0568	0.0000	1.0000e-005	0.0595

#### 3.2 On-site Equipment (Peak Season) - 2022

#### **Unmitigated Construction On-Site**

	ROG	NOx	СО	SO2	Fugitive PM10	Exhaust PM10	PM10 Total	Fugitive PM2.5	Exhaust PM2.5	PM2.5 Total	Bio- CO2	NBio- CO2	Total CO2	CH4	N2O	CO2e
Category					ton	s/yr							MT	/yr		
Fugitive Dust					0.0000	0.0000	0.0000	0.0000	0.0000	0.0000	0.0000	0.0000	0.0000	0.0000	0.0000	0.0000
Off-Road	2.1000e- 004	2.0900e-003	1.6000e-003	0.0000		1.0000e-004	1.0000e-004		9.0000e-005	9.0000e-005	0.0000	0.3295	0.3295	1.1000e-004		0.3321
Total	2.1000e- 004	2.0900e-003	1.6000e-003	0.0000	0.0000	1.0000e-004	1.0000e-004	0.0000	9.0000e-005	9.0000e-005	0.0000	0.3295	0.3295	1.1000e-004	0.0000	0.3321

#### Almond Sheller Project - On-site Equipment and On-site Dust Emissions - Stanislaus County, Annual

#### EMFAC Off-Model Adjustment Factors for Gasoline Light Duty Vehicle to Account for the SAFE Vehicle Rule Not Applied

#### **Unmitigated Construction Off-Site**

	ROG	NOx	CO	SO2	Fugitive PM10	Exhaust PM10	PM10 Total	Fugitive PM2.5	Exhaust PM2.5	PM2.5 Total	Bio- CO2	NBio- CO2	Total CO2	CH4	N2O	CO2e
Category					tons	s/yr							МТ	/yr		
Hauling	0.0000	0.0000	0.0000	0.0000	2.0000e-005	0.0000	2.0000e-005	0.0000	0.0000	0.0000	0.0000	3.7000e-004	3.7000e- 004	0.0000	0.0000	3.9000e- 004
Vendor	0.0000	0.0000	0.0000	0.0000	0.0000	0.0000	0.0000	0.0000	0.0000	0.0000	0.0000	0.0000	0.0000	0.0000	0.0000	0.0000
Worker	0.0000	0.0000	0.0000	0.0000	0.0000	0.0000	0.0000	0.0000	0.0000	0.0000	0.0000	0.0000	0.0000	0.0000	0.0000	0.0000
Total	0.0000	0.0000	0.0000	0.0000	2.0000e-005	0.0000	2.0000e-005	0.0000	0.0000	0.0000	0.0000	3.7000e-004	3.7000e- 004	0.0000	0.0000	3.9000e- 004

#### **Mitigated Construction On-Site**

	ROG	NOx	CO	SO2	Fugitive PM10	Exhaust PM10	PM10 Total	Fugitive PM2.5	Exhaust PM2.5	PM2.5 Total	Bio- CO2	NBio- CO2	Total CO2	CH4	N2O	CO2e
Category					ton	s/yr							МТ	√yr		
Fugitive Dust					0.0000	0.0000	0.0000	0.0000	0.0000	0.0000	0.0000	0.0000	0.0000	0.0000	0.0000	0.0000
Off-Road	2.1000e- 004	2.0900e-003	1.6000e-003	0.0000		1.0000e-004	1.0000e-004		9.0000e-005	9.0000e-005	0.0000	0.3295	0.3295	1.1000e-004	0.0000	0.3321
Total	2.1000e- 004	2.0900e-003	1.6000e-003	0.0000	0.0000	1.0000e-004	1.0000e-004	0.0000	9.0000e-005	9.0000e-005	0.0000	0.3295	0.3295	1.1000e-004	0.0000	0.3321

#### **Mitigated Construction Off-Site**

	ROG	NOx	CO	SO2	Fugitive PM10	Exhaust PM10	PM10 Total	Fugitive PM2.5	Exhaust PM2.5	PM2.5 Total	Bio- CO2	NBio- CO2	Total CO2	CH4	N2O	CO2e
Category tons/yr MT/yr										/yr						
Hauling	0.0000	0.0000	0.0000	0.0000	2.0000e-005	0.0000	2.0000e-005	0.0000	0.0000	0.0000	0.0000	3.7000e-004	3.7000e- 004	0.0000	0.0000	3.9000e- 004
Vendor	0.0000	0.0000	0.0000	0.0000	0.0000	0.0000	0.0000	0.0000	0.0000	0.0000	0.0000	0.0000	0.0000	0.0000	0.0000	0.0000
Worker	0.0000	0.0000	0.0000	0.0000	0.0000	0.0000	0.0000	0.0000	0.0000	0.0000	0.0000	0.0000	0.0000	0.0000	0.0000	0.0000
Total	0.0000	0.0000	0.0000	0.0000	2.0000e-005	0.0000	2.0000e-005	0.0000	0.0000	0.0000	0.0000	3.7000e-004	3.7000e- 004	0.0000	0.0000	3.9000e- 004

#### Almond Sheller Project - On-site Equipment and On-site Dust Emissions - Stanislaus County, Annual

#### EMFAC Off-Model Adjustment Factors for Gasoline Light Duty Vehicle to Account for the SAFE Vehicle Rule Not Applied

#### 3.3 On-site Equipment (Off Season) - 2022

#### **Unmitigated Construction On-Site**

	ROG	NOx	CO	SO2	Fugitive PM10	Exhaust PM10	PM10 Total	Fugitive PM2.5	Exhaust PM2.5	PM2.5 Total	Bio- CO2	NBio- CO2	Total CO2	CH4	N2O	CO2e
Category					ton	s/yr							МТ	/yr		
Fugitive Dust					0.0000	0.0000	0.0000	0.0000	0.0000	0.0000	0.0000	0.0000	0.0000	0.0000	0.0000	0.0000
Off-Road	0.0447	0.4410	0.3377	7.9000e-004		0.0212	0.0212		0.0195	0.0195	0.0000	69.5180	69.5180	0.0225	0.0000	70.0801
Total	0.0447	0.4410	0.3377	7.9000e-004	0.0000	0.0212	0.0212	0.0000	0.0195	0.0195	0.0000	69.5180	69.5180	0.0225	0.0000	70.0801

#### **Unmitigated Construction Off-Site**

	ROG	NOx	СО	SO2	Fugitive PM10	Exhaust PM10	PM10 Total	Fugitive PM2.5	Exhaust PM2.5	PM2.5 Total	Bio- CO2	NBio- CO2	Total CO2	CH4	N2O	CO2e	
Category	tons/yr										MT/yr						
Hauling	0.0000	4.0000e-005	3.0000e-005	0.0000	4.7000e-004	0.0000	4.7000e-004	5.0000e-005	0.0000	5.0000e-005	0.0000	7.3600e-003	7.3600e- 003	0.0000	0.0000	7.7000e- 003	
Vendor	0.0000	0.0000	0.0000	0.0000	0.0000	0.0000	0.0000	0.0000	0.0000	0.0000	0.0000	0.0000	0.0000	0.0000	0.0000	0.0000	
Worker	0.0000	0.0000	0.0000	0.0000	0.0000	0.0000	0.0000	0.0000	0.0000	0.0000	0.0000	0.0000	0.0000	0.0000	0.0000	0.0000	
Total	0.0000	4.0000e-005	3.0000e-005	0.0000	4.7000e-004	0.0000	4.7000e-004	5.0000e-005	0.0000	5.0000e-005	0.0000	7.3600e-003	7.3600e- 003	0.0000	0.0000	7.7000e- 003	

#### **Mitigated Construction On-Site**

	ROG	NOx	CO	SO2	Fugitive PM10	Exhaust PM10	PM10 Total	Fugitive PM2.5	Exhaust PM2.5	PM2.5 Total	Bio- CO2	NBio- CO2	Total CO2	CH4	N2O	CO2e
Category	Category tons/yr									MT/yr						
Fugitive Dust					0.0000	0.0000	0.0000	0.0000	0.0000	0.0000	0.0000	0.0000	0.0000	0.0000	0.0000	0.0000
Off-Road	0.0447	0.4410	0.3377	7.9000e-004		0.0212	0.0212		0.0195	0.0195	0.0000	69.5179	69.5179	0.0225	0.0000	70.0800
Total	0.0447	0.4410	0.3377	7.9000e-004	0.0000	0.0212	0.0212	0.0000	0.0195	0.0195	0.0000	69.5179	69.5179	0.0225	0.0000	70.0800

CalEEMod Version: CalEEMod.2020.4.0

Date: 7/27/2021 9:26 PM

#### Almond Sheller Project - On-site Equipment and On-site Dust Emissions - Stanislaus County, Annual

#### EMFAC Off-Model Adjustment Factors for Gasoline Light Duty Vehicle to Account for the SAFE Vehicle Rule Not Applied

#### **Mitigated Construction Off-Site**

_		ROG	NOx	CO	SO2	Fugitive PM10	Exhaust PM10	PM10 Total	Fugitive PM2.5	Exhaust PM2.5	PM2.5 Total	Bio- CO2	NBio- CO2	Total CO2	CH4	N2O	CO2e
78	Category					tons	s/yr							MT	/yr		
ľ	Hauling	0.0000	4.0000e-005	3.0000e-005	0.0000	4.7000e-004	0.0000	4.7000e-004	5.0000e-005	0.0000	5.0000e-005	0.0000	7.3600e-003	7.3600e- 003	0.0000	0.0000	7.7000e- 003
	Vendor	0.0000	0.0000	0.0000	0.0000	0.0000	0.0000	0.0000	0.0000	0.0000	0.0000	0.0000	0.0000	0.0000	0.0000	0.0000	0.0000
	Worker	0.0000	0.0000	0.0000	0.0000	0.0000	0.0000	0.0000	0.0000	0.0000	0.0000	0.0000	0.0000	0.0000	0.0000	0.0000	0.0000
	Total	0.0000	4.0000e-005	3.0000e-005	0.0000	4.7000e-004	0.0000	4.7000e-004	5.0000e-005	0.0000	5.0000e-005	0.0000	7.3600e-003	7.3600e- 003	0.0000	0.0000	7.7000e- 003

Almond Sheller Project - On-site Equipment and On-site Dust Emissions - Stanislaus County, Annual

#### EMFAC Off-Model Adjustment Factors for Gasoline Light Duty Vehicle to Account for the SAFE Vehicle Rule Not Applied

# Almond Sheller Project - On-site Equipment and On-site Dust Emissions Stanislaus County, Annual

#### 1.0 Project Characteristics

#### 1.1 Land Usage

Land Uses	Size	Metric	Lot Acreage	Floor Surface Area	Population
User Defined Industrial	1.00	User Defined Unit	4.00	0.00	0

#### 1.2 Other Project Characteristics

	Urbanization	Rural	Wind Speed (m/s)	2.2	Precipitation Freq (Days)	46
_	Climate Zone	3			Operational Year	2021
7	Utility Company	Pacific Gas and Electric Comp	pany			
	CO2 Intensity (lb/MWhr)	203.98	CH4 Intensity (lb/MWhr)	0.033	N2O Intensity (lb/MWhr)	0.004

#### 1.3 User Entered Comments & Non-Default Data

Project Characteristics - Almond Sheller Project - On-site Equipment + On-site Dust Emission Estimates

Land Use - 4-acre project site

Construction Phase - Operational estimates only (zeroed out construction parameters - the project does not involve construction)

Off-road Equipment - Zeroed out construction equipment

Off-road Equipment - On-site equipment

Off-road Equipment - On-site equipment

Trips and VMT - On-site operational equipment represented in the construction phase to account for fugitive dust-no construction is proposed as part of the project Daily on-site trips during the peak season for dust estimates

31 daily truck trips

On-site travel

On-road Fugitive Dust - 10% of on-site travel paths paved (project-specific information)

Construction Off-road Equipment Mitigation - Dust control measures applied

Almond Sheller Project - On-site Equipment and On-site Dust Emissions - Stanislaus County, Annual

#### EMFAC Off-Model Adjustment Factors for Gasoline Light Duty Vehicle to Account for the SAFE Vehicle Rule Not Applied

Table Name	Column Name	Default Value	New Value
tblConstructionPhase	NumDays	8.00	154.00
tblConstructionPhase	NumDays	8.00	211.00
tblConstructionPhase	NumDaysWeek	5.00	7.00
tblLandUse	LotAcreage	0.00	4.00
tblOffRoadEquipment	HorsePower	203.00	179.00
tblOffRoadEquipment	HorsePower	203.00	179.00
tblOffRoadEquipment	OffRoadEquipmentUnitAmount	0.00	2.00
tblOffRoadEquipment	OffRoadEquipmentUnitAmount	0.00	2.00
tblOffRoadEquipment	OffRoadEquipmentUnitAmount	0.00	1.00
tblOffRoadEquipment	OffRoadEquipmentUnitAmount	0.00	1.00
tblOffRoadEquipment	PhaseName		On-site Equipment (Peak Season)
tblOffRoadEquipment	PhaseName		On-site Equipment (Peak Season)
tblOffRoadEquipment	PhaseName		On-site Equipment (Off Season)
tblOffRoadEquipment	PhaseName		On-site Equipment (Off Season)
tblOnRoadDust	HaulingPercentPave	100.00	10.00
tblOnRoadDust	HaulingPercentPave	100.00	10.00
tblOnRoadDust	MeanVehicleSpeed	40.00	15.00
tblOnRoadDust	MeanVehicleSpeed	40.00	15.00
tblProjectCharacteristics	UrbanizationLevel	Urban	Rural
tblTripsAndVMT	HaulingTripLength	20.00	0.33
tblTripsAndVMT	HaulingTripLength	20.00	0.33
tblTripsAndVMT	HaulingTripNumber	0.00	31.00
tblTripsAndVMT	HaulingTripNumber	0.00	4.00
tblTripsAndVMT	WorkerTripNumber	8.00	0.00
tblTripsAndVMT	WorkerTripNumber	8.00	0.00

Almond Sheller Project - On-site Equipment and On-site Dust Emissions - Stanislaus County, Annual

#### EMFAC Off-Model Adjustment Factors for Gasoline Light Duty Vehicle to Account for the SAFE Vehicle Rule Not Applied

#### **2.0 Emissions Summary**

#### 2.1 Overall Construction

#### **Unmitigated Construction**

	ROG	NOx	CO	SO2	Fugitive PM10	Exhaust PM10	PM10 Total	Fugitive PM2.5	Exhaust PM2.5	PM2.5 Total	Bio- CO2	NBio- CO2	Total CO2	CH4	N2O	CO2e
Year					tons	s/yr							МТ	/yr		
2021	0.0376	0.3863	0.2509	5.7000e-004	3.6000e-003	0.0188	0.0224	3.6000e-004	0.0173	0.0177	0.0000	50.4421	50.4421	0.0163	1.0000e-005	50.8522
2022	0.0449	0.4431	0.3393	8.0000e-004	4.9000e-004	0.0213	0.0218	5.0000e-005	0.0196	0.0196	0.0000	69.8552	69.8552	0.0226	0.0000	70.4203
Maximum	0.0449	0.4431	0.3393	8.0000e-004	3.6000e-003	0.0213	0.0224	3.6000e-004	0.0196	0.0196	0.0000	69.8552	69.8552	0.0226	1.0000e-005	70.4203

#### **Mitigated Construction**

	ROG	NOx	СО	SO2	Fugitive PM10	Exhaust PM10	PM10 Total	Fugitive PM2.5	Exhaust PM2.5	PM2.5 Total	Bio- CO2	NBio- CO2	Total CO2	CH4	N2O	CO2e
Year					tons	s/yr							MT	/yr		
2021	0.0376	0.3863	0.2509	5.7000e-004	3.6000e-003	0.0188	0.0224	3.6000e-004	0.0173	0.0177	0.0000	50.4421	50.4421	0.0163	1.0000e-005	
2022	0.0449	0.4431	0.3393	8.0000e-004	4.9000e-004	0.0213	0.0218	5.0000e-005	0.0196	0.0196	0.0000	69.8551	69.8551	0.0226	0.0000	70.4202
Maximum	0.0449	0.4431	0.3393	8.0000e-004	3.6000e-003	0.0213	0.0224	3.6000e-004	0.0196	0.0196	0.0000	69.8551	69.8551	0.0226	1.0000e-005	70.4202

	ROG	NOx	со	SO2	Fugitive PM10	Exhaust PM10	PM10 Total	Fugitive PM2.5	Exhaust PM2.5	PM2.5 Total	Bio- CO2	NBio-CO2	Total CO2	CH4	N20	CO2e
Percent Reduction	0.00	0.00	0.00	0.00	0.00	0.00	0.00	0.00	0.00	0.00	0.00	0.00	0.00	0.00	0.00	0.00

#### Almond Sheller Project - On-site Equipment and On-site Dust Emissions - Stanislaus County, Annual

#### EMFAC Off-Model Adjustment Factors for Gasoline Light Duty Vehicle to Account for the SAFE Vehicle Rule Not Applied

Quarter	Start Date	End Date	Maximum Unmitigated ROG + NOX (tons/quarter)	Maximum Mitigated ROG + NOX (tons/quarter)
1	8-2-2021	11-1-2021	0.2548	0.2548
2	11-2-2021	2-1-2022	0.2195	0.2195
3	2-2-2022	5-1-2022	0.1463	0.1463
4	5-2-2022	8-1-2022	0.1513	0.1513
5	8-2-2022	9-30-2022	0.0987	0.0987
		Highest	0.2548	0.2548

#### 3.0 Construction Detail

#### **Construction Phase**

	Phase Number	Phase Name	Phase Type	Start Date	End Date	Num Days Week	Num Days	Phase Description
_		On-site Equipment (Peak Season)	Grading	8/1/2021	1/1/2022	7	154	
ၓ	2	On-site Equipment (Off Season)	Grading	1/2/2022	10/24/2022	5	211	

Acres of Grading (Site Preparation Phase): 0

Acres of Grading (Grading Phase): 0

Acres of Paving: 0

Residential Indoor: 0; Residential Outdoor: 0; Non-Residential Indoor: 0; Non-Residential Outdoor: 0; Striped Parking Area: 0 (Architectural Coating -

#### OffRoad Equipment

Phase Name	Offroad Equipment Type	Amount	Usage Hours	Horse Power	Load Factor
On-site Equipment (Peak Season)	Forklifts	2	7.00	89	0.20
On-site Equipment (Peak Season)	Rubber Tired Loaders	1	7.00	179	0.36
On-site Equipment (Off Season)	Forklifts	2	7.00	89	0.20
On-site Equipment (Off Season)	Rubber Tired Loaders	1	7.00	179	0.36

#### **Trips and VMT**

Phase Name	Offroad Equipment Count	Worker Trip Number	Vendor Trip Number	Hauling Trip Number	Worker Trip Length	Vendor Trip Length	Hauling Trip Length	Worker Vehicle Class	Vendor Vehicle Class	Hauling Vehicle Class
On-site Equipment	3	0.00	0.00	31.00	16.80	6.60	0.33	LD_Mix	HDT_Mix	HHDT
(Peak Season)										
On-site Equipment (Off	3	0.00	0.00	4.00	16.80	6.60	0.33	LD_Mix	HDT_Mix	HHDT
Season)										

102

CalEEMod Version: CalEEMod.2020.4.0

Date: 7/27/2021 9:26 PM

Almond Sheller Project - On-site Equipment and On-site Dust Emissions - Stanislaus County, Annual

#### EMFAC Off-Model Adjustment Factors for Gasoline Light Duty Vehicle to Account for the SAFE Vehicle Rule Not Applied

#### **3.1 Mitigation Measures Construction**

Water Exposed Area

Water Unpaved Roads

Reduce Vehicle Speed on Unpaved Roads

#### 3.2 On-site Equipment (Peak Season) - 2021

#### **Unmitigated Construction On-Site**

		ROG	NOx	CO	SO2	Fugitive PM10	Exhaust PM10	PM10 Total	Fugitive PM2.5	Exhaust PM2.5	PM2.5 Total	Bio- CO2	NBio- CO2	Total CO2	CH4	N2O	CO2e
_	Category					ton	s/yr							MT	/yr		
83	Fugitive Dust					0.0000	0.0000	0.0000	0.0000	0.0000	0.0000	0.0000	0.0000	0.0000	0.0000	0.0000	0.0000
	Off-Road	0.0376	0.3859	0.2507	5.7000e-004		0.0188	0.0188		0.0173	0.0173	0.0000	50.3853	50.3853	0.0163	0.0000	50.7927
	Total	0.0376	0.3859	0.2507	5.7000e-004	0.0000	0.0188	0.0188	0.0000	0.0173	0.0173	0.0000	50.3853	50.3853	0.0163	0.0000	50.7927

#### **Unmitigated Construction Off-Site**

	ROG	NOx	CO	SO2	Fugitive PM10	Exhaust PM10	PM10 Total	Fugitive PM2.5	Exhaust PM2.5	PM2.5 Total	Bio- CO2	NBio- CO2	Total CO2	CH4	N2O	CO2e
Category					tons	s/yr							MT	/yr		
Hauling	2.0000e- 005	3.4000e-004	2.3000e-004	0.0000	3.6000e-003	0.0000	3.6000e-003	3.6000e-004	0.0000	3.6000e-004	0.0000	0.0568	0.0568	0.0000	1.0000e-005	0.0595
Vendor	0.0000	0.0000	0.0000	0.0000	0.0000	0.0000	0.0000	0.0000	0.0000	0.0000	0.0000	0.0000	0.0000	0.0000	0.0000	0.0000
Worker	0.0000	0.0000	0.0000	0.0000	0.0000	0.0000	0.0000	0.0000	0.0000	0.0000	0.0000	0.0000	0.0000	0.0000	0.0000	0.0000
Total	2.0000e- 005	3.4000e-004	2.3000e-004	0.0000	3.6000e-003	0.0000	3.6000e-003	3.6000e-004	0.0000	3.6000e-004	0.0000	0.0568	0.0568	0.0000	1.0000e-005	0.0595

#### Almond Sheller Project - On-site Equipment and On-site Dust Emissions - Stanislaus County, Annual

#### EMFAC Off-Model Adjustment Factors for Gasoline Light Duty Vehicle to Account for the SAFE Vehicle Rule Not Applied

#### **Mitigated Construction On-Site**

	ROG	NOx	CO	SO2	Fugitive PM10	Exhaust PM10	PM10 Total	Fugitive PM2.5	Exhaust PM2.5	PM2.5 Total	Bio- CO2	NBio- CO2	Total CO2	CH4	N2O	CO2e
Category					ton	s/yr							МТ	/yr		
Fugitive Dust					0.0000	0.0000	0.0000	0.0000	0.0000	0.0000	0.0000	0.0000	0.0000	0.0000	0.0000	0.0000
Off-Road	0.0376	0.3859	0.2507	5.7000e-004		0.0188	0.0188		0.0173	0.0173	0.0000	50,3853	50.3853	0.0163	0.0000	50.7927
Total	0.0376	0.3859	0.2507	5.7000e-004	0.0000	0.0188	0.0188	0.0000	0.0173	0.0173	0.0000	50.3853	50.3853	0.0163	0.0000	50.7927

#### **Mitigated Construction Off-Site**

		ROG	NOx	CO	SO2	Fugitive PM10	Exhaust PM10	PM10 Total	Fugitive PM2.5	Exhaust PM2.5	PM2.5 Total	Bio- CO2	NBio- CO2	Total CO2	CH4	N2O	CO2e
10/	Category					tons	s/yr							МТ	/yr		
	Hauling	2.0000e- 005	3.4000e-004	2.3000e-004	0.0000	3.6000e-003	0.0000	3.6000e-003	3.6000e-004	0.0000	3.6000e-004	0.0000	0.0568	0.0568	0.0000	1.0000e-005	0.0595
	Vendor	0.0000	0.0000	0.0000	0.0000	0.0000	0.0000	0.0000	0.0000	0.0000	0.0000	0.0000	0.0000	0.0000	0.0000	0.0000	0.0000
	Worker	0.0000	0.0000	0.0000	0.0000	0.0000	0.0000	0.0000	0.0000	0.0000	0.0000	0.0000	0.0000	0.0000	0.0000	0.0000	0.0000
	Total	2.0000e- 005	3.4000e-004	2.3000e-004	0.0000	3.6000e-003	0.0000	3.6000e-003	3.6000e-004	0.0000	3.6000e-004	0.0000	0.0568	0.0568	0.0000	1.0000e-005	0.0595

#### 3.2 On-site Equipment (Peak Season) - 2022

#### **Unmitigated Construction On-Site**

	ROG	NOx	CO	SO2	Fugitive PM10	Exhaust PM10	PM10 Total	Fugitive PM2.5	Exhaust PM2.5	PM2.5 Total	Bio- CO2	NBio- CO2	Total CO2	CH4	N2O	CO2e
Category					ton	s/yr							MT	-/yr		
Fugitive Dust					0.0000	0.0000	0.0000	0.0000	0.0000	0.0000	0.0000	0.0000	0.0000	0.0000	0.0000	0.0000
Off-Road	2.1000e- 004	2.0900e-003	1.6000e-003	0.0000		1.0000e-004	1.0000e-004		9.0000e-005	9.0000e-005	0.0000	0.3295	0.3295	1.1000e-004	0.0000	0.3321
Total	2.1000e- 004	2.0900e-003	1.6000e-003	0.0000	0.0000	1.0000e-004	1.0000e-004	0.0000	9.0000e-005	9.0000e-005	0.0000	0.3295	0.3295	1.1000e-004	0.0000	0.3321

#### Almond Sheller Project - On-site Equipment and On-site Dust Emissions - Stanislaus County, Annual

#### EMFAC Off-Model Adjustment Factors for Gasoline Light Duty Vehicle to Account for the SAFE Vehicle Rule Not Applied

#### **Unmitigated Construction Off-Site**

	ROG	NOx	CO	SO2	Fugitive PM10	Exhaust PM10	PM10 Total	Fugitive PM2.5	Exhaust PM2.5	PM2.5 Total	Bio- CO2	NBio- CO2	Total CO2	CH4	N2O	CO2e
Category					tons	s/yr							МТ	7/yr		
Hauling	0.0000	0.0000	0.0000	0.0000	2.0000e-005	0.0000	2.0000e-005	0.0000	0.0000	0.0000	0.0000	3.7000e-004	3.7000e- 004	0.0000	0.0000	3.9000e- 004
Vendor	0.0000	0.0000	0.0000	0.0000	0.0000	0.0000	0.0000	0.0000	0.0000	0.0000	0.0000	0.0000	0.0000	0.0000	0.0000	0.0000
Worker	0.0000	0.0000	0.0000	0.0000	0.0000	0.0000	0.0000	0.0000	0.0000	0.0000	0.0000	0.0000	0.0000	0.0000	0.0000	0.0000
Total	0.0000	0.0000	0.0000	0.0000	2.0000e-005	0.0000	2.0000e-005	0.0000	0.0000	0.0000	0.0000	3.7000e-004	3.7000e- 004	0.0000	0.0000	3.9000e- 004

#### **Mitigated Construction On-Site**

185		ROG	NOx	CO	SO2	Fugitive PM10	Exhaust PM10	PM10 Total	Fugitive PM2.5	Exhaust PM2.5	PM2.5 Total	Bio- CO2	NBio- CO2	Total CO2	CH4	N2O	CO2e
	Category					ton	s/yr							MT	/yr		
ľ	Fugitive Dust					0.0000	0.0000	0.0000	0.0000	0.0000	0.0000	0.0000	0.0000	0.0000	0.0000	0.0000	0.0000
	Off-Road	2.1000e- 004	2.0900e-003	1.6000e-003	0.0000		1.0000e-004	1.0000e-004		9.0000e-005	9.0000e-005	0.0000	0.3295	0.3295	1.1000e-004	0.0000	0.3321
ľ	Total	2.1000e- 004	2.0900e-003	1.6000e-003	0.0000	0.0000	1.0000e-004	1.0000e-004	0.0000	9.0000e-005	9.0000e-005	0.0000	0.3295	0.3295	1.1000e-004	0.0000	0.3321

#### **Mitigated Construction Off-Site**

	ROG	NOx	СО	SO2	Fugitive PM10	Exhaust PM10	PM10 Total	Fugitive PM2.5	Exhaust PM2.5	PM2.5 Total	Bio- CO2	NBio- CO2	Total CO2	CH4	N2O	CO2e
Category					tons	:/yr							МТ	/yr		
Hauling	0.0000	0.0000	0.0000	0.0000	2.0000e-005	0.0000	2.0000e-005	0.0000	0.0000	0.0000	0.0000	3.7000e-004	3.7000e- 004	0.0000	0.0000	3.9000e- 004
Vendor	0.0000	0.0000	0.0000	0.0000	0.0000	0.0000	0.0000	0.0000	0.0000	0.0000	0.0000	0.0000	0.0000	0.0000	0.0000	0.0000
Worker	0.0000	0.0000	0.0000	0.0000	0.0000	0.0000	0.0000	0.0000	0.0000	0.0000	0.0000	0.0000	0.0000	0.0000	0.0000	0.0000
Total	0.0000	0.0000	0.0000	0.0000	2.0000e-005	0.0000	2.0000e-005	0.0000	0.0000	0.0000	0.0000	3.7000e-004	3.7000e- 004	0.0000	0.0000	3.9000e- 004

#### Almond Sheller Project - On-site Equipment and On-site Dust Emissions - Stanislaus County, Annual

#### EMFAC Off-Model Adjustment Factors for Gasoline Light Duty Vehicle to Account for the SAFE Vehicle Rule Not Applied

#### 3.3 On-site Equipment (Off Season) - 2022

#### **Unmitigated Construction On-Site**

	ROG	NOx	CO	SO2	Fugitive PM10	Exhaust PM10	PM10 Total	Fugitive PM2.5	Exhaust PM2.5	PM2.5 Total	Bio- CO2	NBio- CO2	Total CO2	CH4	N2O	CO2e
Category					ton	s/yr							MT	/yr		
Fugitive Dust					0.0000	0.0000	0.0000	0.0000	0.0000	0.0000	0.0000	0.0000	0.0000	0.0000	0.0000	0.0000
Off-Road	0.0447	0.4410	0.3377	7.9000e-004		0.0212	0.0212		0.0195	0.0195	0.0000	69.5180	69.5180	0.0225	0.0000	70.0801
Total	0.0447	0.4410	0.3377	7.9000e-004	0.0000	0.0212	0.0212	0.0000	0.0195	0.0195	0.0000	69.5180	69.5180	0.0225	0.0000	70.0801

#### **Unmitigated Construction Off-Site**

186		ROG	NOx	CO	SO2	Fugitive PM10	Exhaust PM10	PM10 Total	Fugitive PM2.5	Exhaust PM2.5	PM2.5 Total	Bio- CO2	NBio- CO2	Total CO2	CH4	N2O	CO2e
	Category					tons	s/yr							MT	/yr		
ſ	Hauling	0.0000	4.0000e-005	3.0000e-005	0.0000	4.7000e-004	0.0000	4.7000e-004	5.0000e-005	0.0000	5.0000e-005	0.0000	7.3600e-003	7.3600e- 003	0.0000	0.0000	7.7000e- 003
ľ	Vendor	0.0000	0.0000	0.0000	0.0000	0.0000	0.0000	0.0000	0.0000	0.0000	0.0000	0.0000	0.0000	0.0000	0.0000	0.0000	0.0000
Ĺ	Worker	0.0000	0.0000	0.0000	0.0000	0.0000	0.0000	0.0000	0.0000	0.0000	0.0000	0.0000	0.0000	0.0000	0.0000	0.0000	0.0000
	Total	0.0000	4.0000e-005	3.0000e-005	0.0000	4.7000e-004	0.0000	4.7000e-004	5.0000e-005	0.0000	5.0000e-005	0.0000	7.3600e-003	7.3600e- 003	0.0000	0.0000	7.7000e- 003

#### **Mitigated Construction On-Site**

	ROG	NOx	CO	SO2	Fugitive PM10	Exhaust PM10	PM10 Total	Fugitive PM2.5	Exhaust PM2.5	PM2.5 Total	Bio- CO2	NBio- CO2	Total CO2	CH4	N2O	CO2e
Category					ton	s/yr							МТ	/yr		
Fugitive Dust					0.0000	0.0000	0.0000	0.0000	0.0000	0.0000	0.0000	0.0000	0.0000	0.0000	0.0000	0.0000
Off-Road	0.0447	0.4410	0.3377	7.9000e-004		0.0212	0.0212		0.0195	0.0195	0.0000	69.5179	69.5179	0.0225	0.0000	70.0800
Total	0.0447	0.4410	0.3377	7.9000e-004	0.0000	0.0212	0.0212	0.0000	0.0195	0.0195	0.0000	69.5179	69.5179	0.0225	0.0000	70.0800

CalEEMod Version: CalEEMod.2020.4.0

Date: 7/27/2021 9:26 PM

#### Almond Sheller Project - On-site Equipment and On-site Dust Emissions - Stanislaus County, Annual

#### EMFAC Off-Model Adjustment Factors for Gasoline Light Duty Vehicle to Account for the SAFE Vehicle Rule Not Applied

#### **Mitigated Construction Off-Site**

_		ROG	NOx	CO	SO2	Fugitive PM10	Exhaust PM10	PM10 Total	Fugitive PM2.5	Exhaust PM2.5	PM2.5 Total	Bio- CO2	NBio- CO2	Total CO2	CH4	N2O	CO2e
87	Category					tons	s/yr							MT	/yr		
ľ	Hauling	0.0000	4.0000e-005	3.0000e-005	0.0000	4.7000e-004	0.0000	4.7000e-004	5.0000e-005	0.0000	5.0000e-005	0.0000	7.3600e-003	7.3600e- 003	0.0000	0.0000	7.7000e- 003
	Vendor	0.0000	0.0000	0.0000	0.0000	0.0000	0.0000	0.0000	0.0000	0.0000	0.0000	0.0000	0.0000	0.0000	0.0000	0.0000	0.0000
	Worker	0.0000	0.0000	0.0000	0.0000	0.0000	0.0000	0.0000	0.0000	0.0000	0.0000	0.0000	0.0000	0.0000	0.0000	0.0000	0.0000
	Total	0.0000	4.0000e-005	3.0000e-005	0.0000	4.7000e-004	0.0000	4.7000e-004	5.0000e-005	0.0000	5.0000e-005	0.0000	7.3600e-003	7.3600e- 003	0.0000	0.0000	7.7000e- 003

# **Health Risk Assessment**

# **2021 Emission Estimates**

# **Health Risk Assessment**

# **Peak Season 2021 Emissions**

#### **Estimation of On-site Area Emissions During the Peak Season**

Size of area source (accounted for in AERMOD): 37,474.9 sq-meters

<b>Season</b> Peak Season	On-site Activity On-site Equipment	On-site DPM (tons) 0.01880	tons/year
Total Peak Seaso	on (On-site Equipment)	1.880E-02	tons/year
Average Emissior			grams grams/sec grams/m2-sec

Emission Assumptions For Vehicle Exhaust/DPM

**Emission Factors** 

Truck and Exhaust Emissions

EMFAC2017 for running emissions Calculations for Stanislaus County

#### **Traffic Allocation**

- 1) Traffic distribution based on site layout identified in the site plan
- 2) Project-specific trip generation based on information provided by the project applicant
- 3) Onsite travel emissions generated from diesel trucks
- 4) Onsite idling emissions generated by trucks

#### **Emission Source Configuration**

- 1) Project onsite truck traffic represented by two line volume sources
- 2) Project onsite truck idling represented as a line volume source
- 3) Offsite vehicles represented by a line source for travel within approximately 1,000 feet of the project site

#### **Onsite Vehicle Travel Segments**

Segment	Source ID	Segment Travel Distance (m)
On-site Truck Travel - Segment 1	SLINE2	603.9
On-site Truck Travel - Segment 2	SLINE3	461.0
Onsite Truck Idling		
On-site Truck Idling - Location 1	SLINE4	60.0
Offsite Vehicle Travel Segments		
Segment		Segment Travel Distance (m)
Road Segment 1 – Offsite Truck Travel	SLINE1	981.3

#### **Other Input Parameters**

Facility Operations (hr/day):

Vehicle Fleet Mix

Total Daily Truck Trips (Peak Season)Trucks(trips/day)Daily Trips31892Fleet Mix100.0%

#### **Vehicle Fleet**

	% Diesel Assumed	Total Number of Daily Trips	Number of Daily Diesel Trips
T7 Ag (heavy ag truck)	100.0%	11	11
MHDT (3 axle truck used to represent trash pickups)	100.0%	3	3
HHDT (other 4+ axle truck)	100.0%	17	17
Total		31	31

**Diesel Vehicle Emissions (Peak Season)** 

**Facility Operations** 

24 hrs/day, 153 days/year (seasonal)

#### **Roadway Links Modeled**

Link	Truck Type	Average Speed (mph)	Emission Factor (g/mi)	Trips per Daily (in and out)	Link Length (m)	Link Length (mi)	Ave Emissions Over Link (g/day)	Ave Emissions (lbs/day)	Average Emissions (g/sec)	Emissions for all Vehicles (g/sec)
SLINE2	LHDT1	5 mph	0.098	0.0	603.9	0.38	0.000E+00	0.00E+00	0.000E+00	-
	LHDT2	5 mph	0.078	0.0	603.9	0.38	0.000E+00	0.00E+00	0.000E+00	
	MHDT	5 mph	0.194	3.0	603.9	0.38	2.182E-01	4.81E-04	2.526E-06	
	HHDT	5 mph	0.115	17.0	603.9	0.38	7.364E-01	1.62E-03	8.523E-06	
	T7 Ag	5 mph	2.276	11.0	603.9	0.38	9.391E+00	2.07E-02	1.087E-04	1.20E-04
SLINE3	LHDT1	5 mph	0.098	0.0	461	0.29	0.00E+00	0.00E+00	0.00E+00	
	LHDT2	5 mph	0.078	0.0	461	0.29	0.00E+00	0.00E+00	0.00E+00	
	MHDT	5 mph	0.194	3.0	461	0.29	1.67E-01	3.67E-04	1.93E-06	
	HHDT	5 mph	0.115	17.0	461	0.29	5.62E-01	1.24E-03	6.51E-06	
	T7 Ag	5 mph	2.276	11.0	461	0.29	7.17E+00	1.58E-02	8.30E-05	9.14E-05

#### **Diesel Vehicle Emissions (Peak Season)**

#### **Diesel truck Idling Emissions**

Onsite Vehicle Travel Segments	Truck Type	DPM Emission Factor (grams/trip)	Number Idling Vehicle Trips/day	Emissions (g/day)	Emissions (lb/day)	Average Emissions (g/sec)	Total Emissions for all Vehicles (g/sec)
SLINE4	LHDT1	0.0011	0.0	0.00E+00	0.00E+00	0.00E+00	
	LHDT2	0.0015	0.0	0.00E+00	0.00E+00	0.00E+00	
	MHDT	0.0025	3.0	7.64E-03	1.68E-05	8.84E-08	
	HHDT	0.0102	17.0	1.74E-01	3.83E-04	2.01E-06	
	T7 Ag	0.0102	11.0	1.12E-01	2.48E-04	1.30E-06	3.40E-06

Project Operations

24 hours/day

Off-site DSL Truck Roadway Emissions (Peak Season)

Segment ID	Description		% total Trips
SLINE1	Road Segment 1 – Offsite Truck Travel		100.0%
		Total	100.0%

Segment ID: SLINE1

Travel Distance: 981.3 meters
Operations 24 hours/day

	Daily Trips	<b>Emission Factor</b>	<b>Travel Distance</b>	<b>Emissions</b>	<b>Emissions</b>
Vehicle Class	(trips/day)	(g/mi)	(mi)	(g/day)	(g/sec)
LHDT1-DSL	0	0.034	0.61	0.00	0.00E+00
LHDT2-DSL	0	0.029	0.61	0.00	0.00E+00
MHDT-DSL	3	0.070	0.61	0.13	1.47E-06
HHDT-DSL	17	0.036	0.61	0.37	4.33E-06
T7 Ag	11	0.756	0.61	5.07	5.87E-05
Total	31	<del>_</del>	_	_	6.45E-05

EMFAC2017 Running Diesel Exhaust Emissions in units of grams/mile

2021

DPM

	_		Emission Factor (g/mi)					
		5 mph	10 mph	25 mph	35 mph			
LHDT1	DSL	0.10	0.07	0.03	0.03			
LHDT2	DSL	0.08	0.06	0.03	0.02			
MHDT	DSL	0.19	0.16	0.07	0.06			
HHDT	DSL	0.12	0.08	0.04	0.04			
T7 Ag	DSL	2.28	1.91	0.76	0.59			

Idling Emissions for Trucks (Emission Factors from CalEEMod\*) in units of grams/trip

	Vehicle	
Vehicle	Speed	DPM
Class	(mph)	(grams/trip)
LHDT1	Idle	0.001136
LHDT2	Idle	0.001477
MHDT	ldle	0.002547
HHDT	ldle	0.010216
T7 Ag	ldle	0.010216

<sup>\*</sup>CalEEMod Version 2020.4.0

Maximum DPM UTM (ug/m3) 4.19561E-02 691511.55 4169004.64 691506.70 4168892.79

4.0765E-02

Annual Average Total DPM Emission Rate - Off-site Road Segment (grams/sec):
Annual Average Total DPM Emission Rate - On-site-Road Segment 1 (grams/sec):
Annual Average Total DPM Emission Rate - On-site-Road Segment 2 (grams/sec):
Annual Average Total DPM Emission Rate - On-site Truck Idle (grams/sec):

Unit Unit Unit Unit Unit

6.45E-05 1.20E-04 6.33E-04 3.40E-06

Annual Avera	age Total DPM	Emission Rate	e - On-site Tru	ck idle (grams/	sec):		3.40E-06					
		Unit	Unit	Unit	Unit	Unit			Onsite-Road	Onsite-Road	On-site Truck	
		Emissions	Emissions	Emissions	Emissions	Emissions	Area	Offsite	Segment 1	Segment 2	Idle	
		VALUES AVERAGED	VALUES AVERAGED	VALUES AVERAGED	VALUES AVERAGED	VALUES AVERAGED	Annual DPM	Annual DPM	Annual DPM	Annual DPM Exhaust	Annual DPM	T-4-1
		AVERAGED	AVERAGED		On-site Truck	AVERAGED	Exhaust w/Actual	Exhaust w/Actua <b>l</b>	Exhaust w/Actua <b>l</b>	w/Actual	Exhaust w/Actua <b>l</b>	Total
			Offsite Truck	Travel -	Travel -	On-site Truck	Emissions	Emissions	Emissions	Emissions	Emissions	DPM
X	Υ	On-site Area	Travel	Segment 1	Segment 2	Idle	(ug/m3)	(ug/m3)	(ug/m3)	(ug/m3)	(ug/m3)	(ug/m3)
691440.11	4168757.21	5.99593	53.66444	12.48249	6.74768	12.05051	0.00E+00	3.46E-03	1.49E-03	4.27E-03	4.10E-05	9.2641E-03
691441.12	4168740.17	5.55138	54.32980	11.52916	6.40725	11.18675	0.00E+00	3.50E-03	1.38E-03	4.05E-03	3.80E-05	8.9745E-03
691393.51	4168741.18	4.36404	28.25195	8.51691	5.16869	8.43857	0.00E+00	1.82E-03	1.02E-03	3.27E-03	2.87E-05	6.1398E-03
691554.37	4168769.24	18.56590	38.34351	39.26007	14.58564	39.53836	0.00E+00	2.47E-03	4.70E-03	9.23E-03	1.34E-04	1.6535E-02
691400.53 691530.82	4168760.72 4168750.20	4.94007 12.05369	30.34146 60.31925	9.64259 26.11319	5.64489 11.12960	9.47646 25.88586	0.00E+00 0.00E+00	1.96E-03 3.89E-03	1.15E-03 3.13E-03	3.57E-03 7.04E-03	3.22E-05 8.80E-05	6.7141E-03 1.4145E-02
691530.31	4168737.17	11.12209	62.29774	23.42469	10.44974	23.50427	0.00E+00	4.02E-03	2.80E-03	6.61E-03	7.99E-05	1.3512E-02
691538.83	4168689.06	9.47976	56.44274	17.98067	8.97340	18.55927	0.00E+00	3.64E-03	2.15E-03	5.68E-03	6.31E-05	1.1532E-02
691565.89	4168677.03	11.37818	37.76047	19.89184	10.12985	20.48255	0.00E+00	2.43E-03	2.38E-03	6.41E-03	6.96E-05	1.1295E-02
691454.65	4168675.53	4.71346	69.89826	9.29499	5.57452	9.16801	0.00E+00	4.51E-03	1.11E-03	3.53E-03	3.12E-05	9.1768E-03
691461.06	4168623.27	4.21721	78.28591	7.79324	4.91443	7.88763	0.00E+00	5.05E-03	9.33E-04	3.11E-03	2.68E-05	9.1156E-03
691421.97 691549.25	4168620.26 4168596.21	3.38519 6.98627	38.24784 52.11165	6.22942 11.40742	4.19457 6.74849	6.27747 11.82001	0.00E+00 0.00E+00	2.47E-03 3.36E-03	7.46E-04 1.37E-03	2.65E-03 4.27E-03	2.13E-05 4.02E-05	5.8866E-03 9.0350E-03
691568.30	4168594.21	7.87557	39.80211	12.20102	7.43694	12.63628	0.00E+00	2.57E-03	1.46E-03	4.71E-03	4.30E-05	8.7749E-03
691556.77	4168514.03	5.51398	48.86024	8.09761	5.42105	8.40612	0.00E+00	3.15E-03	9.70E-04	3.43E-03	2.86E-05	7.5776E-03
691511.55	4169004.64	53.52958	7.30561	113.31047	43.69931	79.18092	0.00E+00	4.71E-04	1.36E-02	2.76E-02	2.69E-04	4.1956E-02
691503.45	4169016.57	47.38851	6.72656	91.34407	39.01053	64.39784	0.00E+00	4.34E-04	1.09E-02	2.47E-02	2.19E-04	3.6272E-02
691425.07	4169063.43	28.18000	5.32936	42.58665	23.82643	34.91513	0.00E+00	3.44E-04	5.10E-03	1.51E-02	1.19E-04	2.0636E-02
691327.52	4169024.66	22.92516	8.31911 4.58193	39.21223	17.94872	36.73941	0.00E+00	5.36E-04	4.70E-03	1.14E-02	1.25E-04	1.6712E-02
691447.65 691495.78	4169079.61 4169070.67	25.62439 28.12958	4.36193	35.69975 38.63453	21.95628 24.37207	28.70481 29.97609	0.00E+00 0.00E+00	2.95E-04 2.89E-04	4.27E-03 4.63E-03	1.39E-02 1.54E-02	9.76E-05 1.02E-04	1.8559E-02 2.0437E-02
691510.69	4169078.34	25.83290	4.15852	33.80486	22.81231	26.55134	0.00E+00	2.68E-04	4.05E-03	1.44E-02	9.03E-05	1.8839E-02
691548.18	4169071.09	26.52546	3.93337	34.78006	24.13675	26.48793	0.00E+00	2.54E-04	4.16E-03	1.53E-02	9.00E-05	1.9779E-02
691583.54	4169054.48	29.76225	3.94720	40.33890	27.92704	29.08731	0.00E+00	2.54E-04	4.83E-03	1.77E-02	9.89E-05	2.2853E-02
691596.74	4169086.86	20.15892	3.24662	23.90460	19.60491	19.59709	0.00E+00	2.09E-04	2.86E-03	1.24E-02	6.66E-05	1.5542E-02
691498.39	4169122.01	17.51637	3.34401	20.51570	15.80307	17.43456	0.00E+00	2.16E-04	2.46E-03	1.00E-02	5.93E-05	1.2730E-02
691511.79 691612.82	4169116.58 4169124.18	18.07290 13.86139	3.37367 2.67806	21.28115 15.29487	16.40199 13.89908	17.91762 13.50602	0.00E+00 0.00E+00	2.17E-04 1.73E-04	2.55E-03 1.83E-03	1.04E-02 8.79E-03	6.09E-05 4.59E-05	1.3204E-02 1.0844E-02
691615.71	4169140.84	12.10003	2.49671	13.12795	12.18443	11.83291	0.00E+00	1.61E-04	1.57E-03	7.71E-03	4.02E-05	9.4822E-03
691639.97	4169187.55	8.38806	2.04573	8.79023	8.59724	8.23173	0.00E+00	1.32E-04	1.05E-03	5.44E-03	2.80E-05	6.6519E-03
691626.94	4169196.60	8.16863	2.02327	8.56921	8.28247	8.06318	0.00E+00	1.30E-04	1.03E-03	5.24E-03	2.74E-05	6.4242E-03
691546.55	4169198.77	9.34277	2.28734	9.93512	8.93617	9.19543	0.00E+00	1.47E-04	1.19E-03	5.65E-03	3.13E-05	7.0222E-03
691517.95	4169134.68	15.38653	3.06841	17.52382	14.15630	15.13886	0.00E+00	1.98E-04	2.10E-03	8.96E-03	5.15E-05	1.1304E-02
691549.81 691552.35	4169125.63 4169135.05	15.72607 14.49456	3.01125 2.87906	17.91534 16.27397	14.76188 13.68256	15.49869 14.28030	0.00E+00 0.00E+00	1.94E-04 1.86E-04	2.15E-03 1.95E-03	9.34E-03 8.66E-03	5.27E-05 4.85E-05	1.1732E-02 1.0840E-02
691550.17	4169157.13	12.30109	2.64775	13.47446	11.67370	12.11002	0.00E+00	1.71E-04	1.61E-03	7.39E-03	4.12E-05	9.2112E-03
691628.49	4169277.05	5.38353	1.61237	5.53016	5.43623	5.35595	0.00E+00	1.04E-04	6.62E-04	3.44E-03	1.82E-05	4.2238E-03
691631.99	4169255.00	5.93403	1.69794	6.11975	6.01252	5.89338	0.00E+00	1.09E-04	7.33E-04	3.80E-03	2.00E-05	4.6664E-03
691668.08	4169234.45	6.15062	1.71465	6.27554	6.40238	6.02558	0.00E+00	1.11E-04	7.51E-04	4.05E-03	2.05E-05	4.9332E-03
691704.66	4169220.42	6.13972	1.70944	6.14438	6.55964	5.91268	0.00E+00	1.10E-04	7.36E-04	4.15E-03	2.01E-05	5.0163E-03
691719.20 691698.15	4169208.89 4169165.29	6.31353	1.72890 2.01542	6.27410 8.48203	6.80981 9.05131	6.04702	0.00E+00	1.11E-04	7.51E-04 1.02E-03	4.31E-03 5.73E-03	2.06E-05	5.1918E-03
691800.39	4169153.29	8.40609 6.79708	1.75960	6.57053	7.57478	7.98573 6.34934	0.00E+00 0.00E+00	1.30E-04 1.13E-04	7.87E-04	4.79E-03	2.71E-05 2.16E-05	6.8995E-03 5.7143E-03
691785.85	4169172.81	6.54563	1.72957	6.40584	7.24684	6.17694	0.00E+00	1.11E-04	7.67E-04	4.59E-03	2.10E-05	5.4846E-03
691882.58	4169138.73	6.16951	1.65165	5.75672	6.83671	5.61602	0.00E+00	1.06E-04	6.89E-04	4.33E-03	1.91E-05	5.1404E-03
691909.14	4169134.22	5.92199	1.60880	5.45218	6.53183	5.35131	0.00E+00	1.04E-04	6.53E-04	4.13E-03	1.82E-05	4.9074E-03
691588.80	4169332.77	4.44220	1.47725	4.53174	4.39708	4.41980	0.00E+00	9.52E-05	5.43E-04	2.78E-03	1.50E-05	3.4349E-03
691574.65 691940.90	4169379.94 4169126.13	3.72893 5.64989	1.33541 1.56673	3.77853 5.12800	3.67583 6.21758	3.70257 5.06517	0.00E+00 0.00E+00	8.61E-05 1.01E-04	4.52E-04 6.14E-04	2.33E-03 3.93E-03	1.26E-05 1.72E-05	2.8768E-03 4.6661E-03
691964.45	4169125.61	5.36418	1.51864	4.80643	5.87325	4.78129	0.00E+00	9.79E-05	5.76E-04	3.72E-03	1.63E-05	4.4057E-03
692035.62	4169140.52	4.34938	1.34388	3.81236	4.66917	3.85196	0.00E+00	8.66E-05	4.56E-04	2.95E-03	1.31E-05	3.5104E-03
692048.97	4169140.26	4.23203	1.32272	3.69172	4.53246	3.73621	0.00E+00	8.53E-05	4.42E-04	2.87E-03	1.27E-05	3.4077E-03
692062.83	4169163.29	3.77406	1.24495	3.35835	4.02174	3.38886	0.00E+00	8.02E-05	4.02E-04	2.54E-03	1.15E-05	3.0385E-03
692075.66	4169171.40	3.59831	1.20938	3.19944	3.81969	3.23608	0.00E+00	7.80E-05	3.83E-04	2.42E-03	1.10E-05	2.8888E-03
692162.26 692164.36	4169160.15 4169145.49	3.18144 3.29963	1.11964 1.14464	2.72873 2.80934	3.33563 3.46427	2.78254 2.85397	0.00E+00 0.00E+00	7.22E-05 7.38E-05	3.27E-04 3.36E-04	2.11E-03 2.19E-03	9.46E-06 9.70E-06	2.5188E-03 2.6117E-03
692179.53	4169145.49	3.20591	1.12543	2.72376	3.35811	2.76553	0.00E+00	7.25E-05	3.26E-04	2.12E-03	9.40E-06	2.5328E-03
692194.88	4169132.19	3.22329	1.13072	2.71740	3.37364	2.74761	0.00E+00	7.29E-05	3.25E-04	2.13E-03	9.34E-06	2.5421E-03
692206.67	4169126.40	3.19567	1.12604	2.68375	3.34060	2.70893	0.00E+00	7.26E-05	3.21E-04	2.11E-03	9.21E-06	2.5167E-03
691466.77	4168373.67	2.54350	75.22017	3.91858	2.75120	4.02156	0.00E+00	4.85E-03	4.69E-04	1.74E-03	1.37E-05	7.0723E-03
691453.41 691537.75	4168320.26 4168319.55	2.19632 3.06304	53.81275 79.34369	3.32358 4.07603	2.39339 3.15303	3.40879 4.21981	0.00E+00 0.00E+00	3.47E-03 5.11E-03	3.98E-04 4.88E-04	1.51E-03 1.99E-03	1.16E-05 1.43E-05	5.3926E-03 7.6118E-03
691409.97	4168212.93	1,60088	28.44112	2.38316	1.79069	2.44041	0.00E+00	1.83E-03	2.85E-04	1.13E-03	8.30E-06	3.2599E-03
691405.40	4168168.24	1.49056	26.19041	2.18353	1.66362	2.23566	0.00E+00	1.69E-03	2.61E-04	1.05E-03	7.60E-06	3.0099E-03
691535.39	4168247.96	2.62604	91.37749	3.38169	2.72719	3.49838	0.00E+00	5.89E-03	4.05E-04	1.73E-03	1.19E-05	8.0325E-03
691558.74	4168206.32	2.60205	57.61665	3.16697	2.69792	3.28249	0.00E+00	3.71E-03	3.79E-04	1.71E-03	1.12E-05	5.8113E-03
691586.67	4168224.10	2.92295	38.80591	3.41357	3.00836	3.55343	0.00E+00	2.50E-03	4.09E-04	1.90E-03	1.21E-05	4.8256E-03
691580.58	4168186.01	2.65229	42.39272	3.09569	2.74364	3.21795	0.00E+00 0.00E+00	2.73E-03	3.71E-04	1.74E-03	1.09E-05	4.8501E-03
691545.54 691540.46	4168110.86 4168095.63	2.10090 2.02024	81.21065 94.61411	2.53073 2.43982	2.20194 2.12187	2.61662 2.52121	0.00E+00 0.00E+00	5.23E-03 6.10E-03	3.03E-04 2.92E-04	1.39E-03 1.34E-03	8.89E-06 8.57E-06	6.9399E-03 7.7420E-03
691486.13	4168117.46	1.80200	91.99664	2.35489	1.91936	2.42804	0.00E+00	5.93E-03	2.82E-04	1.21E-03	8.25E-06	7.4347E-03
691586.16	4168105.78	2.29296	40.51888	2.60610	2.38542	2.70932	0.00E+00	2.61E-03	3.12E-04	1.51E-03	9.21E-06	4.4424E-03
691480.55	4168089.54	1.70201	74.28650	2.21439	1.81829	2.28283	0.00E+00	4.79E-03	2.65E-04	1.15E-03	7.76E-06	6.2119E-03
691368.84	4168031.65	1.14379	12.43239	1.63276	1.29091	1.66944	0.00E+00	8.01E-04	1.96E-04	8.17E-04	5.67E-06	1.8193E-03
691468.87	4168043.84	1.54580	51.56518	2.00317	1.66034	2.06463	0.00E+00 0.00E+00	3.32E-03	2.40E-04	1.05E-03	7.02E-06 6.82E-06	4.6213E-03
691469.88 691543.51	4168026.06 4168055.52	1.51346 1.90259	49.92308 89.99579	1.94646 2.26439	1.62571 2.00192	2.00631 2.33927	0.00E+00 0.00E+00	3.22E-03 5.80E-03	2.33E-04 2.71E-04	1.03E-03 1.27E-03	6.82E-06 7.95E-06	4.4865E-03 7.3468E-03
691543.00	4168041.30	1.85639	92.37702	2.20323	1.95508	2.27560	0.00E+00	5.95E-03	2.64E-04	1.24E-03	7.74E-06	7.4632E-03
691571.44	4168062.62	2.05075	50.01927	2.35825	2.14542	2.44390	0.00E+00	3.22E-03	2.82E-04	1.36E-03	8.31E-06	4.8723E-03
691452.62	4168100.71	1.59163	42.76824	2.15020	1.71950	2.21380	0.00E+00	2.76E-03	2.57E-04	1.09E-03	7.53E-06	4.1098E-03
691506.70	4168892.79	50.10144	80.21075	144.69616	28.49268	71.06640	0.00E+00	5.17E-03	1.73E-02	1.80E-02	2.42E-04	4.0765E-02
CONCUNIT up DEPUNIT g/m												
DEL CHILL B/III												

# **Health Risk Assessment**

# **Off Season 2021 Emissions**

#### **Estimation of On-site Area Emissions During the Off Season**

Size of area source (accounted for in AERMOD): 37,474.9 sq-meters

<b>Season</b> Off-Season	On-site Activity On-site Equipment	On-site DPM (tons) 0.0030286	tons/year
Total Off-Season (Or	-site Equipment)	3.029E-03	tons/year
Average Emission			3 grams 5 grams/sec 9 grams/m2-sec

<sup>\*</sup> Multiplied CalEEMod output by 1/7 to account for reduced use during off season (1 day a month to 1 day a week).

#### 200

#### **Almond Sheller Project**

Emission Assumptions For Vehicle Exhaust

**Emission Factors** 

Truck and Exhaust Emissions

EMFAC2017 for running emissions Calculations for Stanislaus County

**Traffic Allocation** 

- 1) Traffic distribution based on site layout identified in the site plan
- 2) Project-specific trip generation based on information provided by the project applicant
- 3) Onsite travel emissions generated from diesel trucks
- 4) Onsite idling emissions generated by trucks

#### **Emission Source Configuration**

- 1) Project onsite truck traffic represented by two line volume sources
- 2) Project onsite truck idling represented as a line volume source
- 3) Offsite vehicles represented by a line source for travel within approximately 1,000 feet of the project site

#### **Onsite Vehicle Travel Segments**

Segment On-site Truck Travel - Segment 1 On-site Truck Travel - Segment 2	Source ID SLINE2 SLINE3	Segment Travel Distance (m) 603.9 461.0
Onsite Truck Idling On-site Truck Idling - Location 1	SLINE4	60.0
Offsite Vehicle Travel Segments		
Segment Road Segment 1 – Offsite Truck Travel	SLINE1	Segment Travel Distance (m) 981.3
Other Input Parameters		
Facility Operations (hr/day):	24	

Vehicle Fleet Mix

Total Daily Truck Trips (Off Season) (trips/day)

#### Vehicle Fleet

% Diesel Assumed	Total Number of Average Daily Trips	Number of Daily Diesel Trips
100.0%	1	1
100.0%	1	1
100.0%	2	2
_	4	4
	<b>Assumed</b> 100.0%	Assumed Daily Trips 100.0% 1 100.0% 1 100.0% 2

Diesel Vehicle Emissions (Off Season)

#### **Roadway Links Modeled**

Link	Truck Type	Average Speed (mph)	Emission Factor (g/mi)	Trips per Daily (in and out)	Link Length (m)	Link Length (mi)	Ave Emissions Over Link (g/day)	Ave Emissions (lbs/day)	Average Emissions (g/sec)	Emissions for all Vehicles (g/sec)
SLINE2	LHDT1	5 mph	0.098	0.0	603.9	0.38	0.000E+00	0.00E+00	0.000E+00	
	LHDT2	5 mph	0.078	0.0	603.9	0.38	0.000E+00	0.00E+00	0.000E+00	
	MHDT	5 mph	0.194	1.0	603.9	0.38	7.274E-02	1.60E-04	8.419E-07	
	HHDT	5 mph	0.115	2.0	603.9	0.38	8.663E-02	1.91E-04	1.003E-06	
	T7 Ag	5 mph	2.276	1.0	603.9	0.38	8.537E-01	1.88E-03	9.881E-06	1.17E-05
SLINE3	LHDT1	5 mph	0.098	0.0	461	0.29	0.00E+00	0.00E+00	0.00E+00	
	LHDT2	5 mph	0.078	0.0	461	0.29	0.00E+00	0.00E+00	0.00E+00	
	MHDT	5 mph	0.194	1.0	461	0.29	5.55E-02	1.22E-04	6.43E-07	
	HHDT	5 mph	0.115	2.0	461	0.29	6.61E-02	1.46E-04	7.65E-07	
	T7 Ag	5 mph	2.276	1.0	461	0.29	6.52E-01	1.44E-03	7.54E-06	8.95E-06

#### **Diesel Vehicle Emissions (Off Season)**

#### Diesel truck Idling Emissions

Onsite Vehicle Travel Segments	Truck Type	DPM Emission Factor (grams/trip)	Number Idling Vehicle Trips/day	Emissions (g/day)	Emissions (lb/day)	Average Emissions (g/sec)	Total Emissions for all Vehicles (g/sec)
SLINE4	LHDT1	0.0011	0.0	0.00E+00	0.00E+00	0.00E+00	
	LHDT2	0.0015	0.0	0.00E+00	0.00E+00	0.00E+00	
	MHDT	0.0025	1.0	2.55E-03	5.61E-06	2.95E-08	
	HHDT	0.0102	2.0	2.04E-02	4.50E-05	2.36E-07	
	T7 Ag	0.0102	1.0	1.02E-02	2.25E-05	1.18E-07	3.84E-07

#### Off-site DSL Truck Roadway Emissions (Off Season)

Segment ID	Description	% total Trips
SLINE1	Road Segment 1 – Offsite Truck Travel	100.0%
	Total	100.0%

Segment ID: SLINE1

Travel Distance: 981.3 meters
Operations 24 hours/day

	Daily Trips	<b>Emission Factor</b>	Travel Distance	<b>Emissions</b>	<b>Emissions</b>
Vehicle Class	(trips/day)	(g/mi)	(mi)	(g/day)	(g/sec)
LHDT1-DSL	0	0.034	0.61	0.00	0.00E+00
LHDT2-DSL	0	0.029	0.61	0.00	0.00E+00
MHDT-DSL	1	0.070	0.61	0.04	4.91E <b>-</b> 07
HHDT-DSL	2	0.036	0.61	0.04	5.10E-07
T7 Ag	1	0.756	0.61	0.46	5.33E-06
Total	4	_	_	_	6.33E-06

DPM 2021

# **EMFAC2017** Running Diesel Exhaust Emissions in units of grams/mile

			Emission Factor (g/mi)							
		5 mph	10 mph	25 mph	35 mph					
LHDT1	DSL	0.0984	0.0715	0.0340	0.0253					
LHDT2	DSL	0.0785	0.0586	0.0290	0.0219					
MHDT	DSL	0.1939	0.1610	0.0696	0.0603					
HHDT	DSL	0.1155	0.0783	0.0361	0.0376					
T7 Ag	DSL	2.2756	1.9138	0.7557	0.5863					

# Idling Emissions for Trucks (Emission Factors from CalEEMod\*) in units of grams/trip

	Vehicle	
Vehicle	Speed	DPM
Class	(mph)	(grams/trip)
LHDT1	Idle	0.001136
LHDT2	ldle	0.001477
MHDT	ldle	0.002547
HHDT	ldle	0.010216
T7 Ag	Idle	0.010216

<sup>\*</sup>CalEEMod Version 2020.4.0

Maximum
DPM
(ug/m3) X
4.9715E-03 69150

5.6070E-03

**UTM**X
Y
691506.70 4168892.79
691511.55 4169004.64

Annual Average Total DPM Emission Rate - Off-site Road Segment (grams/sec):
Annual Average Total DPM Emission Rate - On-site-Road Segment 1 (grams/sec):
Annual Average Total DPM Emission Rate - On-site-Road Segment 2 (grams/sec):
Annual Average Total DPM Emission Rate - On-site Truck Idle (grams/sec):

6.33E-06 1.17E-05 9.62E-05 3.84E-07

Annual Avera	ge I otal DPM Emis	sion Rate - On-site Truc	·-	-		3.84E-07				
		Unit Emissions	Unit Emissions	Unit Emissions	Unit Emissions	Offsite	Onsite-Road Segment 1	Onsite-Road Segment 2	On-site Truck Idle	
		VALUES	VALUES	VALUES	VALUES	Annual D		Annual DPM	Annual DPM	
		AVERAGED	AVERAGED	AVERAGED	AVERAGED	Exhau		Exhaust	Exhaust	Total
				On-site Truck		w/Actu		w/Actual	w/Actual	
v	V	Offsite Truck	Travel -	Travel -	On-site Truck	Emissio		Emissions	Emissions	DPM
X 691440.11	Y 4168757,21	Travel 53.66444	Segment 1 12,48249	Segment 2 6.74768	Idle 12.05051	(ug/m3 3.40E-l		(ug/m3) 6.49E-04	(ug/m3) 4.63E-06	(ug/m3) 1.1397E-03
691441.12	4168740.17	54.32980	11.52916	6.40725	11.18675	3.44E-		6.16E-04	4.30E-06	1.0996E-03
691393.51	4168741.18	28.25195	8.51691	5.16869	8.43857	1.79E-		4.97E-04	3.24E-06	7.7900E-04
691554.37	4168769.24	38.34351	39.26007	14.58564	39.53836	2.43E-		1.40E-03	1.52E-05	2.1208E-03
691400.53	4168760.72 4168750.20	30.34146 60.31925	9.64259 26.11319	5.64489 11.12960	9.47646 25.88586	1.92E-		5.43E-04 1.07E-03	3.64E-06 9.95E-06	8.5162E-04 1.7683E-03
691530.82 691530.31	4168737.17	62.29774	23.42469	10.44974	23.50427	3.82E= 3.95E=		1.00E-03	9.03E-06	1.6830E-03
691538.83	4168689.06	56.44274	17.98067	8.97340	18.55927	3.57E-		8.63E-04	7.13E-06	1.4382E-03
691565.89	4168677.03	37.76047	19.89184	10.12985	20.48255	2.39E-	04 2.33E-04	9.74E-04	7.87E-06	1.4542E-03
691454.65	4168675.53	69.89826	9.29499	5.57452	9.16801	4.43E-		5.36E-04	3.52E-06	1.0912E-03
691461.06 691421.97	4168623.27 4168620.26	78.28591 38.24784	7.79324 6.22942	4.91443 4.19457	7.88763 6.27747	4.96E- 2.42E-		4.73E-04 4.03E-04	3.03E-06 2.41E-06	1.0627E-03 7.2100E-04
691549.25	4168596.21	52.11165	11.40742	6.74849	11.82001	3.30E-		6.49E-04	4.54E-06	1.1172E-03
691568.30	4168594.21	39.80211	12.20102	7.43694	12.63628	2.52E-		7.15E-04	4.85E-06	1.1151E-03
691556.77	4168514.03	48.86024	8.09761	5.42105	8.40612	3.09E-		5.21E-04	3.23E-06	9.2886E-04
691511.55 691503.45	4169004.64 4169016.57	7.30561 6.72656	113.31047 91.34407	43.69931 39.01053	79.18092 64.39784	4.63E-4 4.26E-1		4.20E-03 3.75E-03	3.04E-05 2.47E-05	5.6070E-03 4.8893E-03
691425.07	4169063.43	5.32936	42.58665	23.82643	34.91513	3.38E-		2.29E-03	1.34E-05	2.8374E-03
691327.52	4169024.66	8.31911	39.21223	17.94872	36.73941	5.27E-		1.73E-03	1.41E-05	2.2524E-03
691447.65	4169079.61	4.58193	35.69975	21.95628	28.70481	2.90E-		2.11E-03	1.10E-05	2.5698E-03
691495.78 691510.69	4169070.67	4.48762 4.15852	38.63453 33.80486	24.37207	29.97609 26.55134	2.84E-		2.34E-03 2.19E-03	1.15E-05 1.02E-05	2.8363E-03
691510.69 691548.18	4169078.34 4169071.09	4.15852 3.93337	33.80486 34.78006	22.81231 24.13675	26.55134 26.48793	2.63E- 2.49E-		2.19E-03 2.32E-03	1.02E-05 1.02E-05	2.6263E-03 2.7637E-03
691583.54	4169054.48	3.94720	40.33890	27.92704	29.08731	2.50E-		2.69E-03	1.12E-05	3.1944E-03
691596.74	4169086.86	3.24662	23.90460	19.60491	19.59709	2.06E-		1.89E-03	7.53E-06	2.1934E-03
691498.39	4169122.01	3.34401	20.51570	15.80307	17.43456	2.12E-		1.52E-03	6.70E-06	1.7879E-03
691511.79 691612.82	4169116.58 4169124.18	3.37367 2.67806	21.28115 15.29487	16.40199 13.89908	17.91762 13.50602	2.14E-0 1.70E-0		1.58E-03 1.34E-03	6.88E-06 5.19E-06	1.8548E-03 1.5379E-03
691615.71	4169140.84	2.49671	13.12795	12.18443	11.83291	1.58E-		1.17E-03	4.55E-06	1.3458E-03
691639.97	4169187.55	2.04573	8.79023	8.59724	8.23173	1.30E-	05 1.03E-04	8.27E-04	3.16E-06	9.4582E-04
691626.94	4169196.60	2.02327	8.56921	8.28247	8.06318	1.28E-		7.96E-04	3.10E-06	9.1276E-04
691546.55 691517.95	4169198.77 4169134.68	2.28734 3.06841	9.93512 17.52382	8.93617 14.15630	9.19543 15.13886	1.45E-1 1.94E-1		8.59E-04 1.36E-03	3.53E-06 5.82E-06	9.9373E-04 1.5919E-03
691549.81	4169125.63	3.01125	17.91534	14.76188	15.49869	1.91E-		1.42E-03	5.95E-06	1.6545E-03
691552.35	4169135.05	2,87906	16,27397	13.68256	14.28030	1.82E-		1.32E-03	5.49E-06	1.5301E-03
691550.17	4169157.13	2.64775	13.47446	11.67370	12.11002	1.68E-0		1.12E-03	4.65E-06	1.3019E-03
691628.49 691631.99	4169277.05 4169255.00	1.61237 1.69794	5.53016 6.11975	5.43623 6.01252	5.35595 5.89338	1.02E= 1.08E=		5.23E-04 5.78E-04	2.06E-06 2.26E-06	5.9981E-04 6.6288E-04
691668.08	4169234.45	1.71465	6.27554	6.40238	6.02558	1.09E-		6.16E-04	2.32E-06	7.0235E-04
691704.66	4169220.42	1.70944	6.14438	6.55964	5.91268	1.08E-		6.31E-04	2.27E-06	7.1586E-04
691719.20	4169208.89	1.72890	6.27410	6.80981	6.04702	1.09E-		6.55E-04	2.32E-06	7.4161E-04
691698.15	4169165.29	2.01542	8.48203	9.05131	7.98573	1.28E-		8.70E-04	3.07E-06	9.8558E-04 8.1895E-04
691800.39 691785.85	4169158.77 4169172.81	1.75960 1.72957	6.57053 6.40584	7.57478 7.24684	6.34934 6.17694	1.11E- 1.10E-		7.28E-04 6.97E-04	2.44E-06 2.37E-06	7.8523E-04
691882.58	4169138.73	1.65165	5.75672	6.83671	5.61602	1.05E-		6.57E-04	2.16E-06	7.3747E-04
691909.14	4169134.22	1.60880	5.45218	6.53183	5.35131	1.02E-		6.28E-04	2.06E-06	7.0421E-04
691588.80	4169332.77	1.47725	4.53174	4.39708	4.41980	9.36E-		4.23E-04	1.70E-06	4.8697E-04
691574.65 691940.90	4169379.94 4169126.13	1.33541 1.56673	3.77853 5.12800	3.67583 6.21758	3.70257 5.06517	8.46E- 9.92E-		3.53E-04 5.98E-04	1.42E-06 1.95E-06	4.0762E-04 6.6982E-04
691964.45	4169125.61	1.51864	4.80643	5.87325	4.78129	9.62E-		5.65E-04	1.84E-06	6.3253E-04
692035.62	4169140.52	1.34388	3.81236	4.66917	3.85196	8.51E-	06 4.47E-05	4.49E-04	1.48E-06	5.0364E-04
692048.97	4169140.26	1.32272	3.69172	4.53246	3.73621	8.38E-		4.36E-04	1.44E-06	4.8890E-04
692062.83 692075.66	4169163.29 4169171.40	1.24495 1.20938	3.35835 3.19944	4.02174 3.81969	3.38886 3.23608	7.88E= 7.66E=		3.87E-04 3.67E-04	1.30E-06 1.24E-06	4.3526E-04 4.1368E-04
692162.26	4169160.15	1.11964	2.72873	3.33563	2.78254	7.09E-		3.21E-04	1.07E-06	3.6088E-04
692164.36	4169145.49	1.14464	2.80934	3.46427	2.85397	7.25E-	06 3.29E-05	3.33E-04	1.10E-06	3.7438E-04
692179.53	4169145.49	1.12543	2.72376	3.35811	2.76553	7.13E-		3.23E-04	1.06E-06	3.6301E-04
692194.88 692206.67	4169132.19 4169126.40	1.13072 1.12604	2.71740 2.68375	3.37364 3.34060	2.74761 2.70893	7.16E- 7.13E-		3.24E-04 3.21E-04	1.06E-06 1.04E-06	3.6446E-04 3.6084E-04
691466.77	4168373.67	75.22017	3.91858	2.75120	4.02156	4.76E-		2.65E-04	1.55E-06	7.8840E-04
691453.41	4168320.26	53.81275	3.32358	2.39339	3.40879	3.41E-	04 3.90E-05	2.30E-04	1.31E-06	6.1121E-04
691537.75	4168319.55	79.34369	4.07603	3.15303	4.21981	5.02E-4		3.03E-04	1.62E-06	8.5508E-04
691409.97 691405.40	4168212.93 4168168.24	28.44112 26.19041	2.38316 2.18353	1.79069 1.66362	2.44041 2.23566	1.80E- 1.66E-		1.72E-04 1.60E-04	9.38E-07 8.59E-07	3.8118E-04 3.5229E-04
691535.39	4168247.96	91.37749	3.38169	2.72719	3.49838	5.79E-		2.62E-04	1.34E-06	8.8193E-04
691558.74	4168206.32	57.61665	3.16697	2.69792	3.28249	3.65E-	04 3.71E <del>-</del> 05	2.59E-04	1.26E-06	6.6270E-04
691586.67	4168224.10	38.80591	3.41357	3.00836	3.55343	2.46E-		2.89E-04	1.37E-06	5.7641E-04
691580.58	4168186.01	42.39272	3.09569	2.74364 2.20194	3.21795	2.68E-		2.64E-04 2.12E-04	1.24E-06	5.6982E-04
691545.54 691540.46	4168110.86 4168095.63	81.21065 94.61411	2.53073 2.43982	2.12187	2.61662 2.52121	5.14E-4 5.99E-1		2.12E-04 2.04E-04	1.01E-06 9.69E-07	7.5672E-04 8.3280E-04
691486.13	4168117.46	91.99664	2.35489	1.91936	2.42804	5.83E-	04 2.76E-05	1.85E-04	9.33E-07	7.9572E-04
691586.16	4168105.78	40.51888	2.60610	2.38542	2.70932	2.57E-		2.29E-04	1.04E-06	5.1757E-04
691480.55	4168089.54	74.28650	2.21439 1.63276	1.81829	2.28283	4.70E-		1.75E-04 1.24E-04	8.77E-07 6.41E-07	6.7214E-04 2.2264E-04
691368.84 691468.87	4168031.65 4168043.84	12.43239 51.56518	2.00317	1.29091 1.66034	1.66944 2.06463	7.87E- 3.27E-		1.24E-04 1.60E-04	6.41E-07 7.93E-07	5.1050E-04
691469.88	4168026.06	49.92308	1.94646	1.62571	2.00631	3.16E-		1.56E-04	7.71E-07	4.9608E-04
691543.51	4168055.52	89.99579	2.26439	2.00192	2.33927	5.70E-	04 2.66E-05	1.92E-04	8.99E-07	7.8989E-04
691543.00	4168041.30	92.37702	2.20323	1.95508	2.27560	5.85E-		1.88E-04	8.74E-07	7.9973E-04
691571.44 691452.62	4168062.62 4168100.71	50.01927 42.76824	2.35825 2.15020	2.14542 1.71950	2.44390 2.21380	3.17E-0 2.71E-0		2.06E-04 1.65E-04	9.39E-07 8.51E-07	5.5165E-04 4.6225E-04
691506.70	4168892.79	80.21075	144.69616	28.49268	71.06640	5.08E-		2.74E-03	2.73E-05	4.9715E-03
CONCUNIT ug	g/m^3									
DEPUNIT g/m	1^2									
DEPUNIT g/m										

# **Health Risk Assessment**

# **2022 Emission Estimates**

# **Health Risk Assessment**

**Peak Season 2022 Emissions** 

#### **Estimation of On-site Area Emissions During the Peak Season**

Size of area source (accounted for in AERMOD): 37,474.9 sq-meters

	On-site	On-site DPM			
Season	Activity	(tons)			
Peak Season	On-site Equipment	0.01880	tons/year		
Total Peak Seasor	n (On-site Equipment)	1.880E-02	tons/year		
Average Emission		1.707E+04 grams			
			l grams/sec		
		1.444E-08	3 grams/m2-sec		

**Diesel Vehicle Emissions (Peak Season)** 

**Facility Operations** 

24 hrs/day, 153 days/year (seasonal)

#### **Roadway Links Modeled**

	Truck	Average Speed	Emission Factor	Trips per Daily (in	Link Length	Link Length	Ave Emissions Over Link	Ave Emissions	Average Emissions	Emissions for all Vehicles
Link	Type	(mph)	(g/mi)	and out)	(m)	(mi)	(g/day)	(lbs/day)	(g/sec)	(g/sec)
SLINE2	LHDT1	5 mph	0.094	0.0	603.9	0.38	0.000E+00	0.00E+00	0.000E+00	
	LHDT2	5 mph	0.076	0.0	603.9	0.38	0.000E+00	0.00E+00	0.000E+00	
	MHDT	5 mph	0.065	3.0	603.9	0.38	7.361E-02	1.62E-04	8.520E-07	
	HHDT	5 mph	0.055	17.0	603.9	0.38	3.519E-01	7.75E-04	4.073E-06	
	T7 Ag	5 mph	2.132	11.0	603.9	0.38	8.798E+00	1.94E-02	1.018E-04	1.07E-04
SLINE3	LHDT1	5 mph	0.094	0.0	461	0.29	0.00E+00	0.00E+00	0.00E+00	
	LHDT2	5 mph	0.076	0.0	461	0.29	0.00E+00	0.00E+00	0.00E+00	
	MHDT	5 mph	0.065	3.0	461	0.29	5.62E-02	1.24E-04	6.50E-07	
	HHDT	5 mph	0.055	17.0	461	0.29	2.69E-01	5.92E-04	3.11E-06	
	T7 Ag	5 mph	2.132	11.0	461	0.29	6.72E+00	1.48E-02	7.77E-05	8.15E-05

#### **Diesel Vehicle Emissions (Peak Season)**

#### **Diesel truck Idling Emissions**

Onsite Vehicle Travel Segments	Truck Type	DPM Emission Factor (grams/trip)	Number Idling Vehicle Trips/day	Emissions (g/day)	Emissions (lb/day)	Average Emissions (g/sec)	Total Emissions for all Vehicles (g/sec)
SLINE4	LHDT1	0.0011	0.0	0.00E+00	0.00E+00	0.00E+00	
	LHDT2	0.0015	0.0	0.00E+00	0.00E+00	0.00E+00	
	MHDT	0.0005	3.0	1.37E-03	3.01E-06	1.58E-08	
	HHDT	0.0025	17.0	4.27E-02	9.40E-05	4.94E-07	
	T7 Ag	0.0025	11.0	2.76E-02	6.08E-05	3.20E-07	8.29E-07

Project Operations

24 hours/day

Off-site DSL Truck Roadway Emissions (Peak Season)

Segment ID	Description		% total Trips
SLINE1	Road Segment 1 – Offsite Truck Travel		100.0%
		Total	100.0%

Segment ID: SLINE1

Travel Distance: 981.3 meters
Operations 24 hours/day

	Daily Trips	<b>Emission Factor</b>	Travel Distance	<b>Emissions</b>	<b>Emissions</b>
Vehicle Class	(trips/day)	(g/mi)	(mi)	(g/day)	(g/sec)
LHDT1-DSL	0	0.033	0.61	0.00	0.00E+00
LHDT2-DSL	0	0.029	0.61	0.00	0.00E+00
MHDT-DSL	3	0.030	0.61	0.06	6.37E-07
HHDT-DSL	17	0.017	0.61	0.18	2.03E-06
T7 Ag	11	0.714	0.61	4.78	5.54E <b>-</b> 05
Total	31	_	_	_	5.80E <b>-</b> 05

EMEAC2017 Running Discal Exhaust Emissic

2022

DPM

# **EMFAC2017** Running Diesel Exhaust Emissions in units of grams/mile

			Emission Factor (g/mi)							
		5 mph	10 mph	25 mph	35 mph					
LHDT1	DSL	0.09	0.07	0.03	0.02					
LHDT2	DSL	0.08	0.06	0.03	0.02					
MHDT	DSL	0.07	0.06	0.03	0.03					
HHDT	DSL	0.06	0.04	0.02	0.02					
T7 Ag	DSL	2.13	1.79	0.71	0.56					

# Idling Emissions for Trucks (Emission Factors from CalEEMod\*) in units of grams/trip

	Vehicle	
Vehicle	Speed	DPM
Class	(mph)	(grams/trip)
LHDT1	Idle	0.001134
LHDT2	Idle	0.001491
MHDT	ldle	0.000456
HHDT	ldle	0.002510
T7 Ag	ldle	0.002510

<sup>\*</sup>CalEEMod Version 2020.4.0

Maximum DPM UTM (ug/m3) 3.98012E-02 691511.55 4169004.64 691506.70 4168892.79

3.7906E-02

Annual Average Total DPM Emission Rate - Off-site Road Segment (grams/sec):
Annual Average Total DPM Emission Rate - On-site-Road Segment 1 (grams/sec):
Annual Average Total DPM Emission Rate - On-site-Road Segment 2 (grams/sec):
Annual Average Total DPM Emission Rate - On-site Truck Idle (grams/sec):

5.80E-05 1.07E-04 6.23E-04 8.29E-07

Annual Avera	ige Total DPM Emissi	on Rate - On-site True	ck Idle (grams/	sec):		8.29E-07				
		Unit	Unit	Unit	Unit		Onsite-Road	Onsite-Road	On-site Truck	
		Emissions VALUES	Emissions VALUES	Emissions VALUES	Emissions VALUES	Offsi Annual		Segment 2 Annual DPM	Idle Annual DPM	
		AVERAGED	AVERAGED	AVERAGED	AVERAGED	Exhai		Exhaust	Exhaust	Total
		,,,,,,,,,,,,,,,,,,,,,,,,,,,,,,,,,,,,,,,		On-site Truck	,,,_,,,,	w/Act		w/Actual	w/Actual	· otal
		Offsite Truck	Travel -	Travel -	On-site Truck	Emissi		Emissions	Emissions	DPM
X	Υ	Travel	Segment 1	Segment 2	ldle	(ug/n		(ug/m3)	(ug/m3)	(ug/m3)
691440.11	4168757.21	53.66444	12.48249	6.74768	12.05051	3.11E		4.20E-03	9.99E-06	8.6596E-03
691441.12	4168740.17	54.32980	11.52916	6.40725	11.18675	3.15E		3.99E-03	9.28E-06	8.3838E-03
691393.51 691554.37	4168741.18 4168769.24	28.25195 38.34351	8.51691 39.26007	5.16869 14.58564	8.43857 39.53836	1.64E 2.23E		3.22E-03 9.08E-03	7.00E-06 3.28E-05	5.7750E-03 1.5533E-02
691400.53	4168760.72	30.34146	9.64259	5.64489	9.47646	1.76E		3.52E-03	7.86E-06	6.3138E-03
691530.82	4168750.20	60.31925	26.11319	11.12960	25.88586	3.50E		6.93E-03	2.15E-05	1.3241E-02
691530.31	4168737.17	62.29774	23.42469	10.44974	23.50427	3.62E		6.51E-03	1.95E-05	1.2644E-02
691538.83	4168689.06	56.44274	17.98067	8.97340	18.55927	3.28E		5.59E-03	1.54E-05	1.0799E-02
691565.89 691454.65	4168677.03 4168675.53	37.76047 69.89826	19.89184 9.29499	10.12985 5.57452	20.48255 9.16801	2.19E 4.06E		6.31E-03 3.47E-03	1.70E-05 7.60E-06	1.0641E-02 8.5286E-03
691461.06	4168623.27	78.28591	7.79324	4.91443	7.88763	4.54E		3.47E-03 3.06E-03	6.54E-06	8.4429E-03
691421.97	4168620.26	38.24784	6.22942	4.19457	6.27747	2.22E		2.61E-03	5.21E-06	5.5025E-03
691549.25	4168596.21	52.11165	11.40742	6.74849	11.82001	3.02E		4.20E-03	9.80E-06	8.4551E-03
691568.30	4168594.21	39.80211	12.20102	7.43694	12.63628	2.31E		4.63E-03	1.05E-05	8.2548E-03
691556.77 691511.55	4168514.03 4169004.64	48.86024 7.30561	8.09761 113.31047	5.42105 43.69931	8.40612 79.18092	2.84E		3.38E-03 2.72E-02	6.97E-06 6.57E-05	7.0835E-03 3.9801E-02
691503.45	4169004.64	6.72656	91.34407	39.01053	64.39784	4.24E 3.90E		2.72E-02 2.43E-02	5.34E-05	3.4490E-02
691425.07	4169063.43	5.32936	42.58665	23.82643	34.91513	3.09E		1.48E-02	2.90E-05	1.9723E-02
691327.52	4169024.66	8.31911	39.21223	17.94872	36.73941	4.83E		1.12E-02	3.05E-05	1.5878E-02
691447.65	4169079.61	4.58193	35.69975	21.95628	28.70481	2.66E		1.37E-02	2.38E-05	1.7775E-02
691495.78	4169070.67	4.48762	38.63453	24.37207	29.97609	2.60E		1.52E-02	2.49E-05	1.9588E-02
691510.69 691548.18	4169078.34 4169071.09	4.15852 3.93337	33.80486 34.78006	22.81231 24.13675	26.55134 26.48793	2.41E 2.28E		1.42E-02 1.50E-02	2.20E-05 2.20E-05	1.8079E-02 1.8995E-02
691583.54	4169071.09	3.94720	40.33890	27.92704	29.08731	2.28E 2.29E		1.50E-02 1.74E-02	2.20E-05 2.41E-05	2.1952E-02
691596.74	4169086.86	3.24662	23.90460	19.60491	19.59709	1.88E		1.22E-02	1.63E-05	1.4966E-02
691498.39	4169122.01	3.34401	20.51570	15.80307	17.43456	1.94E		9.84E-03	1.45E-05	1.2241E-02
691511.79	4169116.58	3.37367	21.28115	16.40199	17.91762	1.96E		1.02E-02	1.49E-05	1.2697E-02
691612.82	4169124.18	2.67806	15.29487	13.89908 12.18443	13.50602	1.55E		8.66E-03 7.59E-03	1.12E-05	1.0456E-02
691615.71 691639.97	4169140.84 4169187.55	2.49671 2.04573	13.12795 8.79023	8.59724	11.83291 8.23173	1.45E 1.19E		5.35E-03	9.81E-06 6.83E-06	9.1445E-03 6.4182E-03
691626.94	4169196.60	2.02327	8.56921	8.28247	8.06318	1.17E		5.16E-03	6.69E-06	6.1971E-03
691546.55	4169198.77	2.28734	9.93512	8.93617	9.19543	1.33E		5.57E-03	7.63E-06	6.7663E-03
691517.95	4169134.68	3.06841	17.52382	14.15630	15.13886	1.78E		8.82E-03	1.26E-05	1.0878E-02
691549.81	4169125.63	3.01125	17.91534	14.76188	15.49869	1.75E		9.19E-03	1.29E-05	1.1294E-02
691552.35 691550.17	4169135.05 4169157.13	2.87906 2.64775	16.27397 13.47446	13.68256 11.67370	14.28030 12.11002	1.67E 1.54E		8.52E-03 7.27E-03	1.18E-05 1.00E-05	1.0438E-02 8.8724E-03
691628.49	4169277.05	1.61237	5.53016	5.43623	5.35595	9.36E		3.39E-03	4.44E-06	4.0740E-03
691631.99	4169255.00	1.69794	6.11975	6.01252	5.89338	9.86E		3.74E-03	4.89E-06	4.5013E-03
691668.08	4169234.45	1.71465	6.27554	6.40238	6.02558	9.95E		3.99E-03	5.00E-06	4.7618E-03
691704.66	4169220.42	1.70944	6.14438	6.55964	5.91268	9.92E		4.09E-03	4.90E-06	4.8453E-03
691719.20 691698.15	4169208.89 4169165.29	1.72890 2.01542	6.27410 8.48203	6.80981 9.05131	6.04702 7.98573	1.00E 1.17E		4.24E-03 5.64E-03	5.01E-06 6.62E-06	5.0162E-03 6.6661E-03
691800.39	4169158.77	1.75960	6.57053	7.57478	6.34934	1.02E		4.72E-03	5.27E-06	5.5263E-03
691785.85	4169172.81	1.72957	6.40584	7.24684	6.17694	1.00E		4.51E-03	5.12E-06	5.3026E-03
691882.58	4169138.73	1.65165	5.75672	6.83671	5.61602	9.59E	-05 6.15E-04	4.26E-03	4.66E-06	4.9729E-03
691909.14	4169134.22	1.60880	5.45218	6.53183	5.35131	9.34E		4.07E-03	4.44E-06	4.7478E-03
691588.80	4169332.77	1.47725	4.53174	4.39708	4.41980	8.57E		2.74E-03	3.67E-06	3.3116E-03
691574.65 691940.90	4169379.94 4169126.13	1.33541 1.56673	3.77853 5.12800	3.67583 6.21758	3.70257 5.06517	7.75E 9.09E		2.29E-03 3.87E-03	3.07E-06 4.20E-06	2.7732E-03 4.5148E-03
691964.45	4169125.61	1.51864	4.80643	5.87325	4.78129	8.81E		3.66E-03	3.96E-06	4.2630E-03
692035.62	4169140.52	1.34388	3.81236	4.66917	3.85196	7.80E	-05 4.07E-04	2.91E-03	3.19E-06	3.3961E-03
692048.97	4169140.26	1.32272	3.69172	4.53246	3.73621	7.68E		2.82E-03	3.10E-06	3.2967E-03
692062.83	4169163.29	1.24495	3.35835	4.02174	3.38886	7.23E		2.50E-03	2.81E-06	2.9383E-03
692075.66 692162.26	4169171.40 4169160.15	1.20938 1.11964	3.19944 2.72873	3.81969 3.33563	3.23608 2.78254	7.02E 6.50E		2.38E-03 2.08E-03	2.68E-06 2.31E-06	2.7933E-03 2.4360E-03
692164.36	4169145.49	1.14464	2.80934	3.46427	2.85397	6.64E		2.16E-03	2.37E-06	2.5262E-03
692179.53	4169145.49	1.12543	2.72376	3.35811	2.76553	6.53E		2.09E-03	2.29E-06	2.4498E-03
692194.88	4169132.19	1.13072	2.71740	3.37364	2.74761	6.56E		2.10E-03	2.28E-06	2.4591E-03
692206.67	4169126.40	1.12604	2.68375	3.34060	2.70893	6.54E		2.08E-03	2.25E-06	2.4346E-03
691466.77 691453.41	4168373.67 4168320.26	75.22017 53.81275	3.91858 3.32358	2.75120 2.39339	4.02156 3.40879	4.37E 3.12E		1.71E-03 1.49E-03	3.33E-06 2.83E-06	6.5009E-03 4.9715E-03
691537.75	4168319.55	79.34369	4.07603	3.15303	4.21981	4.61E		1.96E-03	3.50E-06	7.0075E-03
691409.97	4168212.93	28.44112	2.38316	1.79069	2.44041	1.65E		1.12E-03	2.02E-06	3.0224E-03
691405.40	4168168.24	26.19041	2.18353	1.66362	2.23566	1.52E	-03 2.33E-04	1.04E-03	1.85E-06	2.7912E-03
691535.39	4168247.96	91.37749	3.38169	2.72719	3.49838	5.30E		1.70E-03	2.90E-06	7.3660E-03
691558.74	4168206.32	57.61665	3.16697	2.69792	3.28249	3.34E		1.68E-03	2.72E-06	5.3652E-03
691586.67 691580.58	4168224.10 4168186.01	38.80591 42.39272	3.41357 3.09569	3.00836 2.74364	3.55343 3.21795	2.25E 2.46E		1.87E-03 1.71E-03	2.95E-06 2.67E-06	4.4933E-03 4.5024E-03
691545.54	4168110.86	81.21065	2.53073	2.20194	2.61662	4.71E		1.37E-03	2.17E-06	6.3572E-03
691540.46	4168095.63	94.61411	2.43982	2.12187	2.52121	5.49E		1.32E-03	2.09E-06	7.0755E-03
691486.13	4168117.46	91.99664	2.35489	1.91936	2.42804	5.34E	-03 2.51E-04	1.20E-03	2.01E-06	6.7883E-03
691586.16	4168105.78	40.51888	2.60610	2.38542	2.70932	2.35E		1.49E-03	2.25E-06	4.1178E-03
691480.55	4168089.54	74.28650	2.21439 1.63276	1.81829	2.28283	4.31E		1.13E-03 8.04E-04	1.89E-06	5.6824E-03
691368.84 691468.87	4168031.65 4168043.84	12.43239 51.56518	2.00317	1.29091 1.66034	1.66944 2.06463	7.22E 2.99E		1.03E-03	1.38E-06 1.71E-06	1.7012E-03 4.2425E-03
691469.88	4168026.06	49.92308	1.94646	1.62571	2.00403	2.99E		1.03E-03 1.01E-03	1.66E-06	4.2425E-03 4.1195E-03
691543.51	4168055.52	89.99579	2.26439	2.00192	2.33927	5.22E		1.25E-03	1.94E-06	6.7139E-03
691543.00	4168041.30	92.37702	2.20323	1.95508	2.27560	5.36E	-03 2.35E-04	1.22E-03	1.89E-06	6.8163E-03
691571.44	4168062.62	50.01927	2.35825	2.14542	2.44390	2.90E		1.34E-03	2.03E-06	4.4931E-03
691452.62	4168100.71	42.76824	2.15020	1.71950	2.21380	2.48E		1.07E-03	1.84E-06	3.7846E-03
691506.70 CONCUNIT u	4168892.79 g/m^3	80.21075	144.69616	28.49268	71.06640	4.66E	-03 1.54E-02	1.77E-02	5.89E-05	3.7906E-02
DEPUNIT g/m										
3,										

# **Health Risk Assessment**

# **Off Season 2022 Emissions**

#### **Estimation of On-site Area Emissions During the Off Season**

Size of area source (accounted for in AERMOD): 37,474.9 sq-meters

	On-site	On-site DPM			
Season	Activity	(tons)			
Off-Season	On-site Equipment*	0.0030286	tons/year		
Total Off-Season (Or	n-site Equipment)	3.029E-03	tons/year		
Average Emission		2.750E+03 grams			
, werageea.a		8.720E-05 grams/sec			
		2.327E-09	grams/m2-sec		

<sup>\*</sup> Multiplied CalEEMod output by 1/7 to account for reduced use during off season (1 day a month to 1 day a week).

Diesel Vehicle Emissions (Off Season)

#### **Roadway Links Modeled**

Link	Truck Type	Average Speed (mph)	Emission Factor (g/mi)	Trips per Daily (in and out)	Link Length (m)	Link Length (mi)	Ave Emissions Over Link (g/day)	Ave Emissions (lbs/day)	Average Emissions (g/sec)	Emissions for all Vehicles (g/sec)
SLINE2	LHDT1	5 mph	0.094	0.0	603.9	0.38	0.000E+00	0.00E+00	0.000E+00	
	LHDT2	5 mph	0.076	0.0	603.9	0.38	0.000E+00	0.00E+00	0.000E+00	
	MHDT	5 mph	0.065	1.0	603.9	0.38	2.454E-02	5.40E-05	2.840E-07	
	HHDT	5 mph	0.055	2.0	603.9	0.38	4.140E-02	9.12E-05	4.791E-07	
	T7 Ag	5 mph	2.132	1.0	603.9	0.38	7.998E-01	1.76E-03	9.257E-06	1.00E-05
SLINE3	LHDT1	5 mph	0.094	0.0	461	0.29	0.00E+00	0.00E+00	0.00E+00	
	LHDT2	5 mph	0.076	0.0	461	0.29	0.00E+00	0.00E+00	0.00E+00	
	MHDT	5 mph	0.065	1.0	461	0.29	1.87E-02	4.13E-05	2.17E-07	
	HHDT	5 mph	0.055	2.0	461	0.29	3.16E-02	6.96E-05	3.66E-07	
	T7 Ag	5 mph	2.132	1.0	461	0.29	6.11E-01	1.34E-03	7.07E-06	7.65E-06

### **Diesel Vehicle Emissions (Off Season)**

### **Diesel truck Idling Emissions**

Onsite Vehicle Travel Segments	Truck Type	DPM Emission Factor (grams/trip)	Number Idling Vehicle Trips/day	Emissions (g/day)	Emissions (lb/day)	Average Emissions (g/sec)	Total Emissions for all Vehicles (g/sec)
SLINE4	LHDT1	0.0011	0.0	0.00E+00	0.00E+00	0.00E+00	
	LHDT2	0.0015	0.0	0.00E+00	0.00E+00	0.00E+00	
	MHDT	0.0005	1.0	4.56E-04	1.00E-06	5.28E-09	
	HHDT	0.0025	2.0	5.02E-03	1.11E-05	5.81E-08	
	T7 Ag	0.0025	1.0	2.51E-03	5.53E-06	2.91E-08	9.24E-08

#### Off-site DSL Truck Roadway Emissions (Off Season)

Segment ID	Description	% total Trips
SLINE1	Road Segment 1 – Offsite Truck Travel	100.0%
	Total	100.0%

Segment ID: SLINE1

Travel Distance: 981.3 meters
Operations 24 hours/day

	Daily Trips	<b>Emission Factor</b>	Travel Distance	<b>Emissions</b>	<b>Emissions</b>
Vehicle Class	(trips/day)	(g/mi)	(mi)	(g/day)	(g/sec)
LHDT1-DSL	0	0.033	0.61	0.00	0.00E+00
LHDT2-DSL	0	0.029	0.61	0.00	0.00E+00
MHDT-DSL	1	0.030	0.61	0.02	2.12E-07
HHDT-DSL	2	0.017	0.61	0.02	2.39E-07
T7 Ag	1	0.714	0.61	0.43	5.03E-06
Total	4	_	_	_	5.49E-06

DPM 2022

# **EMFAC2017** Running Diesel Exhaust Emissions in units of grams/mile

			Emission Factor (g/mi)					
		5 mph	10 mph	25 mph	35 mph			
LHDT1	DSL	0.0943	0.0690	0.0330	0.0246			
LHDT2	DSL	0.0758	0.0571	0.0285	0.0216			
MHDT	DSL	0.0654	0.0584	0.0301	0.0284			
HHDT	DSL	0.0552	0.0390	0.0169	0.0186			
T7 Ag	DSL	2.1320	1.7945	0.7135	0.5552			

# Idling Emissions for Trucks (Emission Factors from CalEEMod\*) in units of grams/trip

	Vehicle	
Vehicle	Speed	DPM
Class	(mph)	(grams/trip)
LHDT1	Idle	0.001134
LHDT2	ldle	0.001491
MHDT	ldle	0.000456
HHDT	ldle	0.002510
T7 Ag	ldle	0.002510

<sup>\*</sup>CalEEMod Version 2020.4.0

5.3276E-03

**UTM**X
Y
691506.70 4168892.79
691511.55 4169004.64

Annual Average Total DPM Emission Rate - Off-site Road Segment (grams/sec):
Annual Average Total DPM Emission Rate - On-site-Road Segment 1 (grams/sec):
Annual Average Total DPM Emission Rate - On-site-Road Segment 2 (grams/sec):
Annual Average Total DPM Emission Rate - On-site Truck Idle (grams/sec):

5.49E-06 1.00E-05 9.48E-05 9.24E-08

Annual Avera	ige Total DPM Emission Ra	te - On-site Tru	ck Idle (grams/	sec):		9.24E-08					
		Unit	Unit	Unit	Unit			Onsite-Road	Onsite-Road	On-site Truck	
		Emissions	Emissions	Emissions	Emissions		Offsite	Segment 1	Segment 2	Idle	
		VALUES	VALUES	VALUES	VALUES	F	Annual DPM	Annual DPM	Annual DPM	Annual DPM	
		AVERAGED	AVERAGED	AVERAGED	AVERAGED		Exhaust w/Actual	Exhaust w/Actual	Exhaust w/Actual	Exhaust w/Actual	Total
		Offsite Truck	On-site Truck Travel -	On-site Truck Travel -	On-site Truck		Emissions	Emissions	Emissions	Emissions	DPM
X	Υ	Travel	Segment 1	Segment 2	Idle		(ug/m3)	(ug/m3)	(ug/m3)	(ug/m3)	(ug/m3)
691440.11	4168757.21	53.66444	12.48249	6.74768	12.05051		2.94E-04	1.25E-04	6.40E-04	1.11E-06	1.0606E-03
691441.12	4168740.17	54.32980	11.52916	6.40725	11.18675		2.98E-04	1.16E-04	6.08E-04	1.03E-06	1.0223E-03
691393.51	4168741.18	28.25195	8.51691	5.16869	8.43857		1.55E-04	8.53E-05	4.90E-04	7.80E-07	7.3133E-04
691554.37	4168769.24	38.34351	39.26007	14.58564	39.53836		2.10E-04	3.93E-04	1.38E-03	3.65E-06	1.9908E-03
691400.53 691530.82	4168760.72 4168750.20	30.34146 60.31925	9.64259 26.11319	5.64489 11.12960	9.47646 25.88586		1.66E-04 3.31E-04	9.66E-05 2.62E-04	5.35E-04 1.06E-03	8.76E-07 2.39E-06	7.9933E-04 1.6505E-03
691530.31	4168737.17	62.29774	23.42469	10.44974	23.50427		3.42E-04	2.82E-04 2.35E-04	9.91E-04	2.17E-06	1.5697E-03
691538.83	4168689.06	56.44274	17.98067	8.97340	18.55927		3.10E-04	1.80E-04	8.51E-04	1.72E-06	1.3426E-03
691565.89	4168677.03	37.76047	19.89184	10.12985	20.48255		2.07E-04	1.99E-04	9.61E-04	1.89E-06	1.3691E-03
691454.65	4168675.53	69.89826	9.29499	5.57452	9.16801		3.83E-04	9.31E-05	5.29E-04	8.47E-07	1.0061E-03
691461.06	4168623.27	78.28591	7.79324	4.91443	7.88763		4.29E-04	7.81E-05	4.66E-04	7.29E-07	9.7435E-04
691421.97 691549.25	4168620.26	38.24784	6.22942	4.19457 6.74849	6.27747		2.10E-04	6.24E-05	3.98E-04	5.80E-07	6.7064E-04
691568.30	4168596.21 4168594.21	52.11165 39.80211	11.40742 12.20102	7.43694	11.82001 12.63628		2.86E-04 2.18E-04	1.14E-04 1.22E-04	6.40E-04 7.05E-04	1.09E-06 1.17E-06	1.0413E-03 1.0471E-03
691556.77	4168514.03	48.86024	8.09761	5.42105	8.40612		2.68E-04	8.11E-05	5.14E-04	7.77E-07	8.6410E-04
691511.55	4169004.64	7.30561	113.31047	43.69931	79.18092		4.01E-05	1.14E-03	4.14E-03	7.32E-06	5.3276E-03
691503.45	4169016.57	6.72656	91.34407	39.01053	64.39784		3.69E-05	9.15E-04	3.70E-03	5.95E-06	4.6582E-03
691425.07	4169063.43	5.32936	42.58665	23.82643	34.91513		2.92E-05	4.27E-04	2.26E-03	3.23E-06	2.7191E-03
691327.52	4169024.66	8.31911	39.21223	17.94872	36.73941		4.56E-05	3.93E-04	1.70E-03	3.40E-06	2.1444E-03
691447.65 691495.78	4169079.61 4169070.67	4.58193 4.48762	35.69975 38.63453	21.95628 24.37207	28.70481 29.97609		2.51E-05 2.46E-05	3.58E-04 3.87E-04	2.08E-03 2.31E-03	2.65E-06 2.77E-06	2.4680E-03 2.7262E-03
691510.69	4169078.34	4.15852	33.80486	22.81231	26.55134		2.28E-05	3.39E-04	2.16E-03	2.45E-06	2.5277E-03
691548.18	4169071.09	3.93337	34.78006	24.13675	26.48793		2.16E-05	3.49E-04	2.29E-03	2.45E-06	2.6619E-03
691583.54	4169054.48	3.94720	40.33890	27.92704	29.08731		2.17E-05	4.04E-04	2.65E-03	2.69E-06	3.0774E-03
691596.74	4169086.86	3.24662	23.90460	19.60491	19.59709		1.78E-05	2.40E-04	1.86E-03	1.81E-06	2.1187E-03
691498.39	4169122.01	3.34401	20.51570	15.80307	17.43456		1.83E-05	2.06E-04	1.50E-03	1.61E-06	1.7244E-03
691511.79 691612.82	4169116.58 4169124.18	3.37367 2.67806	21.28115 15.29487	16.40199 13.89908	17.91762 13.50602		1.85E-05 1.47E-05	2.13E-04 1.53E-04	1.56E-03 1.32E-03	1.66E-06 1.25E-06	1.7891E-03 1.4875E-03
691615.71	4169140.84	2.49671	13.12795	12.18443	11.83291		1.37E-05	1.32E-04	1.16E-03	1.09E-06	1.3020E-03
691639.97	4169187.55	2.04573	8.79023	8.59724	8.23173		1.12E-05	8.81E-05	8.15E-04	7.61E-07	9.1550E-04
691626.94	4169196.60	2.02327	8.56921	8.28247	8.06318		1.11E-05	8.59E-05	7.86E-04	7.45E-07	8.8329E-04
691546.55	4169198.77	2.28734	9.93512	8.93617	9.19543		1.25E-05	9.96E-05	8.48E-04	8.50E-07	9.6054E-04
691517.95	4169134.68	3.06841	17.52382	14.15630	15.13886		1.68E-05	1.76E-04	1.34E-03	1.40E-06	1.5365E-03
691549.81 691552.35	4169125.63 4169135.05	3.01125 2.87906	17.91534 16.27397	14.76188 13.68256	15.49869 14.28030		1.65E-05 1.58E-05	1.80E-04 1.63E-04	1.40E-03 1.30E-03	1.43E-06 1.32E-06	1.5976E-03 1.4780E-03
691550.17	4169157.13	2.64775	13.47446	11.67370	12.11002		1.45E-05	1.35E-04	1.11E-03	1.12E-06	1.2579E-03
691628.49	4169277.05	1.61237	5.53016	5.43623	5.35595		8.84E-06	5.54E-05	5.16E-04	4.95E-07	5.8037E-04
691631.99	4169255.00	1.69794	6.11975	6.01252	5.89338		9.31E-06	6.13E-05	5.70E-04	5.45E-07	6.4146E-04
691668.08	4169234.45	1.71465	6.27554	6.40238	6.02558		9.40E-06	6.29E-05	6.07E-04	5.57E-07	6.8010E-04
691704.66	4169220.42	1.70944	6.14438	6.55964	5.91268		9.38E-06	6.16E-05	6.22E-04	5.47E-07	6.9367E-04
691719.20 691698.15	4169208.89 4169165.29	1.72890 2.01542	6.27410 8.48203	6.80981 9.05131	6.04702 7.98573		9.48E-06 1.11E-05	6.29E-05 8.50E-05	6.46E-04 8.59E-04	5.59E-07 7.38E-07	7.1881E-04 9.5529E-04
691800.39	4169158.77	1.75960	6.57053	7.57478	6.34934		9.65E-06	6.58E-05	7.18E-04	5.87E-07	7.9454E-04
691785.85	4169172.81	1.72957	6.40584	7.24684	6.17694		9.49E-06	6.42E-05	6.87E-04	5.71E-07	7.6160E-04
691882.58	4169138.73	1.65165	5.75672	6.83671	5.61602		9.06E-06	5.77E-05	6.48E-04	5.19E-07	7.1572E-04
691909.14	4169134.22	1.60880	5.45218	6.53183	5.35131		8.82E-06	5.46E-05	6.20E-04	4.95E-07	6.8349E-04
691588.80 691574.65	4169332.77 4169379.94	1.47725 1.33541	4.53174 3.77853	4.39708 3.67583	4.41980 3.70257		8.10E-06 7.32E-06	4.54E-05 3.79E-05	4.17E-04 3.49E-04	4.09E-07 3.42E-07	4.7098E-04 3.9418E-04
691940.90	4169126.13	1.56673	5.12800	6.21758	5.06517		8.59E-06	5.14E-05	5.90E-04	4.68E-07	6.5018E-04
691964.45	4169125.61	1.51864	4.80643	5.87325	4.78129		8.33E-06	4.82E-05	5.57E-04	4.42E-07	6.1401E-04
692035.62	4169140.52	1.34388	3.81236	4.66917	3.85196		7.37E-06	3.82E-05	4.43E-04	3.56E-07	4.8879E-04
692048.97	4169140.26	1.32272	3.69172	4.53246	3.73621		7.26E-06	3.70E-05	4.30E-04	3.45E-07	4.7449E-04
692062.83	4169163.29	1.24495	3.35835	4.02174	3.38886		6.83E-06	3.37E-05	3.81E-04	3.13E-07	4.2225E-04
692075.66 692162.26	4169171.40 4169160.15	1.20938 1.11964	3.19944 2.72873	3.81969 3.33563	3.23608 2.78254		6.63E-06 6.14E-06	3.21E-05 2.73E-05	3.62E-04 3.16E-04	2.99E-07 2.57E-07	4.0129E-04 3.5012E-04
692164.36	4169145.49	1.14464	2.80934	3.46427	2.85397		6.28E-06	2.81E-05	3.29E-04	2.64E-07	3.6328E-04
692179.53	4169145.49	1.12543	2.72376	3.35811	2.76553		6.17E-06	2.73E-05	3.19E-04	2.56E-07	3.5224E-04
692194.88	4169132.19	1.13072	2.71740	3.37364	2.74761		6.20E-06	2.72E-05	3.20E-04	2.54E-07	3.5367E-04
692206.67	4169126.40	1.12604	2.68375	3.34060	2.70893		6.18E-06	2.69E-05	3.17E-04	2.50E-07	3.5017E-04
691466.77 691453.41	4168373.67 4168320.26	75.22017 53.81275	3.91858 3.32358	2.75120 2.39339	4.02156 3.40879		4.13E-04 2.95E-04	3.93E-05 3.33E-05	2.61E-04 2.27E-04	3.72E-07 3.15E-07	7.1317E-04 5.5579E-04
691453.41	4168320.26	79.34369	3.32358 4.07603	3.15303	3.40879 4.21981		4.35E-04	3.33E-05 4.08E-05	2.27E-04 2.99E-04	3.15E-07 3.90E-07	7.7550E-04
691409.97	4168212.93	28.44112	2.38316	1.79069	2.44041		1.56E-04	2.39E-05	1.70E-04	2.26E-07	3.4995E-04
691405.40	4168168.24	26.19041	2.18353	1.66362	2.23566		1.44E-04	2.19E-05	1.58E-04	2.07E-07	3.2353E-04
691535.39	4168247.96	91.37749	3.38169	2.72719	3.49838		5.01E-04	3.39E-05	2.59E-04	3.23E-07	7.9409E-04
691558.74	4168206.32	57.61665	3.16697	2.69792	3.28249		3.16E-04	3.17E-05	2.56E-04	3.03E-07	6.0396E-04
691586.67 691580.58	4168224.10 4168186.01	38.80591 42.39272	3.41357 3.09569	3.00836 2.74364	3.55343 3.21795		2.13E-04 2.33E-04	3.42E-05 3.10E-05	2.85E-04 2.60E-04	3.28E-07 2.97E-07	5.3273E-04 5.2407E-04
691545.54	4168110.86	81.21065	2.53073	2.20194	2.61662		4.45E-04	2.54E-05	2.09E-04	2.42E-07	6.7990E-04
691540.46	4168095.63	94.61411	2.43982	2.12187	2.52121		5.19E-04	2.44E-05	2.01E-04	2.33E-07	7.4490E-04
691486.13	4168117.46	91.99664	2.35489	1.91936	2.42804		5.05E-04	2.36E-05	1.82E-04	2.24E-07	7.1048E-04
691586.16	4168105.78	40.51888	2.60610	2.38542	2.70932		2.22E-04	2.61E-05	2.26E-04	2.50E-07	4.7487E-04
691480.55	4168089.54	74.28650	2.21439	1.81829	2.28283		4.07E-04	2.22E-05	1.72E-04	2.11E-07	6.0233E-04
691368.84 691468.87	4168031.65 4168043.84	12.43239 51.56518	1.63276 2.00317	1.29091 1.66034	1.66944 2.06463		6.82E-05 2.83E-04	1.64E-05 2.01E-05	1.22E-04 1.57E-04	1.54E-07 1.91E-07	2.0715E-04 4.6058E-04
691469.88	4168026.06	49.92308	1.94646	1.62571	2.00403		2.74E-04	1.95E-05	1.54E-04	1.85E-07	4.4772E-04
691543.51	4168055.52	89.99579	2.26439	2.00192	2.33927		4.94E-04	2.27E-05	1.90E-04	2.16E-07	7.0642E-04
691543.00	4168041.30	92.37702	2.20323	1.95508	2.27560		5.07E-04	2.21E-05	1.85E-04	2.10E-07	7.1442E-04
691571.44	4168062.62	50.01927	2.35825	2.14542	2.44390		2.74E-04	2.36E-05	2.03E-04	2.26E-07	5.0170E-04
691452.62 691506.70	4168100.71 4168892.79	42.76824	2.15020	1.71950	2.21380		2.35E-04	2.15E-05	1.63E-04	2.05E-07 6.57E-06	4.1943E-04 4.5989E-03
CONCUNIT ug		80.21075	144.69616	28.49268	71.06640		4.40E-04	1.45E-03	2.70E-03	6.57E-06	4.5303⊑-03
DEPUNIT g/m											
_											

## **Health Risk Assessment**

## **2025 Emission Estimates**

# **Health Risk Assessment**

**Peak Season 2025 Emissions** 

### **Estimation of On-site Area Emissions During the Peak Season**

Size of area source (accounted for in AERMOD): 37,474.9 sq-meters

<b>Season</b> Peak Season	On-site Activity On-site Equipment	On-site DPM (tons) 0.01880	tons/year
Total Peak Season	(On-site Equipment)	1.880E-02	tons/year
Average Emission			grams grams/sec grams/m2-sec

**Diesel Vehicle Emissions (Peak Season)** 

**Facility Operations** 

24 hrs/day, 153 days/year (seasonal)

#### **Roadway Links Modeled**

	Truck	Average Speed	Emission Factor	Trips per Daily (in	Link Length	Link Length	Ave Emissions Over Link	Ave Emissions	Average Emissions	Emissions for all Vehicles
Link	Туре	(mph)	(g/mi)	and out)	(m)	(mi)	(g/day)	(lbs/day)	(g/sec)	(g/sec)
SLINE2	LHDT1	5 mph	0.081	0.0	603.9	0.38	0.000E+00	0.00E+00	0.000E+00	
	LHDT2	5 mph	0.068	0.0	603.9	0.38	0.000E+00	0.00E+00	0.000E+00	
	MHDT	5 mph	0.007	3.0	603.9	0.38	7.783E-03	1.71E-05	9.008E-08	
	HHDT	5 mph	0.015	17.0	603.9	0.38	9.474E-02	2.09E-04	1.097E-06	
	T7 Ag	5 mph	0.015	11.0	603.9	0.38	6.246E-02	1.38E-04	7.230E-07	1.91E-06
SLINE3	LHDT1	5 mph	0.081	0.0	461	0.29	0.00E+00	0.00E+00	0.00E+00	
	LHDT2	5 mph	0.068	0.0	461	0.29	0.00E+00	0.00E+00	0.00E+00	
	MHDT	5 mph	0.007	3.0	461	0.29	5.94E-03	1.31E-05	6.88E-08	
	HHDT	5 mph	0.015	17.0	461	0.29	7.23E-02	1.59E-04	8.37E-07	
	T7 Ag	5 mph	0.015	11.0	461	0.29	4.77E-02	1.05E-04	5.52E-07	1.46E-06

### **Diesel Vehicle Emissions (Peak Season)**

#### **Diesel truck Idling Emissions**

Onsite Vehicle Travel Segments	Truck Type	DPM Emission Factor (grams/trip)	Number Idling Vehicle Trips/day	Emissions (g/day)	Emissions (lb/day)	Average Emissions (g/sec)	Total Emissions for all Vehicles (g/sec)
SLINE4	LHDT1	0.0011	0.0	0.00E+00	0.00E+00	0.00E+00	
	LHDT2	0.0014	0.0	0.00E+00	0.00E+00	0.00E+00	
	MHDT	0.0003	3.0	9.96E-04	2.19E-06	1.15E-08	
	HHDT	0.0023	17.0	3.84E-02	8.46E-05	4.44E-07	
	T7 Ag	0.0023	11.0	2.48E-02	5.47E-05	2.88E-07	7.44E-07

**Project Operations** 

24 hours/day

Off-site DSL Truck Roadway Emissions (Peak Season)

Segment ID	Description		% total Trips
SLINE1	Road Segment 1 – Offsite Truck Travel		100.0%
		Total	100.0%

Segment ID: SLINE1

Travel Distance: 981.3 meters
Operations 24 hours/day

	Daily Trips	<b>Emission Factor</b>	<b>Travel Distance</b>	<b>Emissions</b>	<b>Emissions</b>
Vehicle Class	(trips/day)	(g/mi)	(mi)	(g/day)	(g/sec)
LHDT1-DSL	0	0.029	0.61	0.00	0.00E+00
LHDT2-DSL	0	0.027	0.61	0.00	0.00E+00
MHDT-DSL	3	0.003	0.61	0.01	6.73E-08
HHDT-DSL	17	0.007	0.61	0.07	8.17E-07
T7 Ag	11	0.009	0.61	0.06	6.64E <b>-</b> 07
Total	31	_	_	_	1.55E-06

DPM 2025

# **EMFAC2017** Running Diesel Exhaust Emissions in units of grams/mile

			Emission Factor (g/mi)							
		5 mph	10 mph	25 mph	35 mph					
LHDT1	DSL	0.0810	0.0601	0.0295	0.0222					
LHDT2	DSL	0.0677	0.0522	0.0270	0.0206					
MHDT	DSL	0.0069	0.0061	0.0032	0.0041					
HHDT	DSL	0.0149	0.0124	0.0068	0.0090					
T7 Ag	DSL	0.0151	0.0133	0.0086	0.0113					

# Idling Emissions for Trucks (Emission Factors from CalEEMod\*) in units of grams/trip

	Vehicle	
Vehicle	Speed	DPM
Class	(mph)	(grams/trip)
LHDT1	Idle	0.001082
LHDT2	Idle	0.001440
MHDT	ldle	0.000332
HHDT	ldle	0.002259
T7 Ag	ldle	0.002259

<sup>\*</sup>CalEEMod Version 2020.4.0

Maximum DPM UTM (ug/m3) 2.4005E-02 691511.55 4169004.64 691506.70 4168892.79

1.5918E-02

Annual Average Total DPM Emission Rate - Off-site Road Segment (grams/sec):
Annual Average Total DPM Emission Rate - On-site-Road Segment 1 (grams/sec):
Annual Average Total DPM Emission Rate - On-site-Road Segment 2 (grams/sec):
Annual Average Total DPM Emission Rate - On-site Truck Idle (grams/sec):

1.55E-06 1.91E-06 5.43E-04 7.44E-07

691441.12 4 691393.51 4 691594.37 4 691400.53 4 691530.32 4 691530.31 4 691538.83 4 691565.89 4 691421.97 4 691421.97 4 691591.55 4 691590.345 4 691590.345 4 691590.345 4 691590.345 4 691591.78 4 691590.345 4 6915	Y 1168757.21 1168740.17 1168741.18 1168769.24 1168769.20 1168737.17 1168689.06 1168677.03 1168675.53 1168652.27 1168620.26 1168594.21 1168594.21 1168594.21 1168904.64 1169070.67 1169078.34 1169070.67 1169078.34 1169074.48	Unit Emissions VALUES AVERAGED  Offsite Truck Travel 53.66444 54.32980 28.25195 38.34351 30.34146 60.31925 62.29774 56.44274 37.76047 69.89826 78.28591 38.24784 52.11165 39.80211 48.86024 7.30561 6.72656 5.32936 8.31911 4.58193 4.48762 4.15852 3.93337 3.94720 3.24662 3.34401	Unit Emissions VALUES AVERAGED On-site Truck Travel - Segment 1 12.48249 11.52916 8.51691 39.26007 9.64259 26.11319 23.42469 17.98067 19.89184 6.22942 11.40742 12.20102 8.09761 113.31047 91.34407 42.58665 39.21223 35.69975 38.63453 33.80486	Travel - Segment 2 Segment	Unit Emissions VALUES AVERAGED  On-site Truck Idle 12.05051 11.18675 8.43857 39.53836 9.47646 25.88586 23.50427 18.55927 20.48255 9.168801 7.88763 6.27747 11.82001 12.63628 8.40612 79.18092 64.39784 34.91513 36.73941	Offsite Annual DPM Exhaust W/Actual Emissions (ug/m3) 8.31E-05 8.41E-05 4.37E-05 4.70E-05 9.48E-05 9.65E-05 8.74E-05 1.08E-04 1.21E-04 5.92E-05 6.16E-05 7.57E-05 1.13E-05 1.04E-05	Onsite-Road Segment 1 Annual DPM Exhaust W/Actual Emissions (ug/m3) 2.38E-05 2.20E-05 1.63E-05 4.97E-05 3.80E-05 1.77E-05 1.49E-05 1.19E-05 2.33E-05 2.33E-05 1.55E-05 2.16E-04 1.74E-04 1.74E-04	Onsite-Road Segment 2 Annual DPM Exhaust w/Actual Emissions (ug/m3) 3.66E-03 3.48E-03 2.81E-03 5.50E-03 4.87E-03 2.28E-03 3.06E-03 4.87E-03 2.28E-03 2.28E-0	On-site Truck Idle Annual DPM Exhaust W/Actual Emissions (ug/m3) 8.96E-06 8.32E-06 6.28E-06 7.05E-06 1.92E-05 1.75E-05 1.38E-05 6.82E-06 8.79E-06 8.79E-06 9.40E-06 9.40E-06 9.40E-06 9.40E-06 9.40E-06 9.40E-06	Total  DPM (ug/m3) 3.7782E-03 3.5920E-03 2.8716E-03 8.0802E-03 5.0362E-03 5.0305E-03 5.0059E-03 3.1584E-03 2.8093E-03 3.7740E-03 4.1308E-03 3.0397E-03 2.4005E-02
691440.11 4 691441.12 4 691593.51 4 691593.51 4 691590.32 4 691530.31 4 691530.31 4 691536.89 4 691454.65 4 691461.06 4 691421.97 4 691596.77 4 691596.77 4 691596.77 4 691596.78 4 691596.71 4 691596.74 4 691596.74 4 691596.74 4 691596.74 4 691596.74 4 691596.74 4 691596.74 4 691596.74 4 691596.74 4 691596.74 4 691596.74 4 691596.74 4 691596.74 4 691596.74 4 691596.74 4 691596.74 4	1168757.21 1168740.17 1168740.17 1168740.18 1168769.24 1168760.72 1168750.20 1168737.17 1168689.06 1168675.33 1168675.53 1168620.26 1168596.21 1168596.21 1168594.21 1168594.21 1168594.21 1169079.61 1169079.61 1169079.61 1169079.61 1169079.61 1169079.61 1169079.61 1169079.61	AVERAGED  Offsite Truck Travel 53.66444 54.32980 28.25195 38.34351 30.34146 60.31925 62.29774 56.44274 37.76047 69.89826 78.28591 38.24784 52.11165 39.80211 48.86024 7.30561 6.72656 5.32936 8.31911 4.58193 4.48762 4.15852 3.93337 3.94720 3.24662	AVERAGED On-site Truck Travel - Segment 1 12.48249 11.52916 8.51691 39.26007 9.64259 26.11319 23.42469 17.98067 19.89184 9.2949 7.79324 6.22942 11.40742 12.20102 8.09761 113.31047 91.34407 42.58665 39.21223 35.69975 38.63453 33.80486	AVERAGED On-site Truck Travel - Segment 2 6,74768 6,40725 5,16869 14,58564 11,12960 10,44974 8,97340 10,12985 5,57452 4,91443 4,19457 6,74849 7,43694 5,42105 43,69931 39,01053 23,82643 17,94872 21,95628	AVERAGED  On-site Truck Idle 12,05061 11,18675 8,43857 39,53836 9,47646 25,88586 23,50427 18,55927 20,48255 9,16801 7,88763 6,27747 11,82001 12,63628 8,40612 79,18092 64,39784 34,91513	Exhaust w/Actual Emissions (ug/m3) 8.31E-05 8.41E-05 4.37E-05 5.94E-05 9.65E-05 8.74E-05 5.85E-05 1.08E-04 1.21E-04 5.92E-05 6.16E-05 7.57E-05 1.13E-05	Exhaust w/Actual Emissions (ug/m3) 2.38E-05 2.20E-05 1.63E-05 7.50E-05 4.99E-05 4.47E-05 3.80E-05 1.19E-05 2.18E-05 2.18E-05 2.18E-05 2.16E-04 1.74E-04	Exhaust w/Actual Emissions (ug/m3) 3.66E-03 3.48E-03 2.81E-03 7.92E-03 6.04E-03 5.67E-03 4.87E-03 2.28E-03 3.66E-03 4.04E-03 2.29E-03 2.94E-03 2.37E-02 2.94E-03 2.37E-02	Exhaust w/Actual Emissions (ug/m3) 8.96E-06 8.32E-06 6.28E-05 7.05E-06 1.92E-05 1.75E-05 6.82E-06 6.87E-06 8.79E-06 9.40E-06 6.25E-06	DPM (ug/m3) 3.7782E-03 3.5920E-03 2.8716E-03 8.0802E-03 3.1362E-03 5.0059E-03 5.0059E-03 3.1584E-03 2.8093E-03 2.3524E-03 4.1308E-03 3.0397E-03 2.4005E-02
691440.11 4 691441.12 4 691593.51 4 691593.51 4 691590.32 4 691530.31 4 691530.31 4 691536.89 4 691454.65 4 691461.06 4 691421.97 4 691596.77 4 691596.77 4 691596.77 4 691596.78 4 691596.71 4 691596.74 4 691596.74 4 691596.74 4 691596.74 4 691596.74 4 691596.74 4 691596.74 4 691596.74 4 691596.74 4 691596.74 4 691596.74 4 691596.74 4 691596.74 4 691596.74 4 691596.74 4 691596.74 4	1168757.21 1168740.17 1168740.17 1168740.18 1168769.24 1168760.72 1168750.20 1168737.17 1168689.06 1168675.33 1168675.53 1168620.26 1168596.21 1168596.21 1168594.21 1168594.21 1168594.21 1169079.61 1169079.61 1169079.61 1169079.61 1169079.61 1169079.61 1169079.61 1169079.61	Offsite Truck Travel 53.66444 54.32980 28.25195 38.34351 30.34146 60.31925 62.29774 56.44274 37.76047 68.99826 78.28591 38.24784 52.11165 39.80211 48.86024 7.30561 6.72656 5.32936 8.31911 4.58193 4.48762 4.15852 3.93337 3.94720 3.24662	On-site Truck Travel - Segment 1 12.48249 11.52916 8.51691 39.26007 9.64259 26.11319 23.42469 17.98067 19.89184 9.29499 7.79324 6.22942 11.40742 12.20102 8.09761 113.31047 91.34407 42.58665 39.21223 35.69975 38.63453 33.80486	On-site Truck Travel - Segment 2 6.74768 6.40725 5.168869 14.58564 5.64489 11.12960 10.44974 8.97340 10.12985 5.57452 4.91443 4.19457 6.74849 7.43694 5.42105 43.69931 39.01053 23.82643 17.94872 21.95628	On-site Truck Idle 12.05051 11.18675 8.43887 39.53836 9.47646 25.88586 23.50427 18.55927 20.48255 9.16801 7.88763 6.27747 11.82001 12.63628 8.40612 79.18092 64.39784 34.91513	w/Actual Emissions (ug/m3) 8.31E-05 8.41E-05 4.37E-05 5.94E-05 9.34E-05 9.35E-05 5.85E-05 1.08E-04 1.21E-04 5.92E-05 6.16E-05 7.57E-05 1.13E-05	w/Actual Emissions (ug/m3) 2.38E-05 2.20E-05 1.63E-05 7.50E-05 1.84E-05 4.99E-05 3.43E-05 3.43E-05 1.49E-05 1.19E-05 2.18E-05 2.33E-05 1.55E-05 2.16E-04 1.74E-04	w/Actual Emissions (ug/m3) 3.66E-03 3.48E-03 7.92E-03 3.06E-03 6.04E-03 5.67E-03 4.87E-03 2.67E-03 2.67E-03 4.04E-03 2.68E-03 4.04E-03 2.28E-03 2.28E-03 2.28E-03 2.28E-03 2.28E-03 2.28E-03	w/Actual Emissions (ug/m3) 8.96E-06 8.32E-06 6.29E-05 7.05E-06 1.92E-05 1.75E-05 1.32E-05 6.82E-06 6.87E-06 9.40E-06 9.40E-06 6.25E-06 6.25E-06	DPM (ug/m3) 3.7782E-03 3.5920E-03 2.8716E-03 8.0802E-03 3.1362E-03 5.803E-03 5.0059E-03 3.1584E-03 2.8093E-03 3.1524E-03 4.1308E-03 3.0397E-03 2.4005E-02
691440.11 4 691441.12 4 691593.51 4 691593.51 4 691590.32 4 691530.31 4 691530.31 4 691536.89 4 691454.65 4 691461.06 4 691421.97 4 691596.77 4 691596.77 4 691596.77 4 691596.78 4 691596.71 4 691596.74 4 691596.74 4 691596.74 4 691596.74 4 691596.74 4 691596.74 4 691596.74 4 691596.74 4 691596.74 4 691596.74 4 691596.74 4 691596.74 4 691596.74 4 691596.74 4 691596.74 4 691596.74 4	1168757.21 1168740.17 1168740.17 1168740.18 1168769.24 1168760.72 1168750.20 1168737.17 1168689.06 1168675.33 1168675.53 1168620.26 1168596.21 1168596.21 1168594.21 1168594.21 1168594.21 1169079.61 1169079.61 1169079.61 1169079.61 1169079.61 1169079.61 1169079.61 1169079.61	Travel 53.66444 54.32980 28.25195 38.34351 30.34146 60.31925 62.29774 55.44274 37.76047 69.89826 78.28591 38.24784 52.11165 39.80211 48.86024 7.30561 6.72656 5.32936 8.31911 4.58193 4.48762 4.15852 3.93337 3.94720 3.24662	Travel - Segment 1 Segment 1 1.52916 8.51691 39.26007 9.64259 26.11319 23.42469 17.98067 19.89184 9.29499 7.79324 6.22942 11.40742 12.20102 8.09761 113.31047 91.34407 42.58665 39.21223 35.69975 38.63453 33.80486	Travel - Segment 2 Segment	Idle 12.05051 11.18675 8.43857 39.53836 9.47646 25.88586 23.50427 18.55927 20.48255 9.16801 7.88763 6.27747 11.82001 12.63628 8.40612 79.18092 64.39784 34.91513	Emissions (ug/m3) 8.31E-05 8.41E-05 4.37E-05 5.94E-05 9.36E-05 9.65E-05 1.08E-04 1.21E-04 5.92E-05 6.16E-05 7.57E-05 1.13E-05	Emissions (ug/m3) 2.38E-05 2.20E-05 1.63E-05 7.50E-05 1.84E-05 4.47E-05 3.43E-05 1.77E-05 1.49E-05 1.19E-05 2.18E-05 2.33E-05 1.55E-05 1.15E-04 1.74E-04	Emissions (ug/m3) 3.66E-03 3.48E-03 2.81E-03 3.06E-03 4.87E-03 5.50E-03 2.87E-03 2.48F-03 2.4	Emissions (ug/m3) 8.96E-06 8.32E-06 6.28E-06 1.92E-05 1.75E-05 1.38E-05 6.82E-06 6.87E-06 6.58TE-06 6.5E-06	(ug/m3) 3.7782E-03 3.5920E-03 2.8716E-03 8.0802E-03 3.1362E-03 5.8303E-03 5.6097E-03 3.1584E-03 2.8093E-03 3.7740E-03 4.1308E-03 3.0397E-03 2.4005E-02
691440.11 4 691441.12 4 691593.51 4 691593.51 4 691590.32 4 691530.31 4 691530.31 4 691536.89 4 691454.65 4 691461.06 4 691421.97 4 691596.77 4 691596.77 4 691596.77 4 691596.78 4 691596.71 4 691596.74 4 691596.74 4 691596.74 4 691596.74 4 691596.74 4 691596.74 4 691596.74 4 691596.74 4 691596.74 4 691596.74 4 691596.74 4 691596.74 4 691596.74 4 691596.74 4 691596.74 4 691596.74 4	1168757.21 1168740.17 1168740.17 1168740.18 1168769.24 1168760.72 1168750.20 1168737.17 1168689.06 1168675.33 1168675.53 1168620.26 1168596.21 1168596.21 1168594.21 1168594.21 1168594.21 1169079.61 1169079.61 1169079.61 1169079.61 1169079.61 1169079.61 1169079.61 1169079.61	Travel 53.66444 54.32980 28.25195 38.34351 30.34146 60.31925 62.29774 55.44274 37.76047 69.89826 78.28591 38.24784 52.11165 39.80211 48.86024 7.30561 6.72656 5.32936 8.31911 4.58193 4.48762 4.15852 3.93337 3.94720 3.24662	12.48249 11.52916 8.51691 39.26007 9.64259 26.11319 23.42469 17.98067 19.89184 9.29499 7.79324 6.22942 11.40742 12.20102 8.09761 113.31047 91.34407 42.58665 39.21223 35.69975 38.63453 33.80486	6,74768 6,40725 5,16869 14,58564 5,64489 11,12960 10,44974 8,97340 10,12985 5,57452 4,91443 4,19457 6,74849 7,43694 5,42105 43,69931 39,01053 23,82643 17,94872 21,95628	12.05051 11.18675 8.43887 39.53836 9.47646 25.88586 23.50427 18.55927 20.48255 9.16801 7.88763 6.27747 11.82001 12.63628 8.40612 79.18092 64.39784 34.91513	8.31E-05 8.41E-05 4.37E-05 5.94E-05 4.70E-05 9.34E-05 9.65E-05 8.74E-05 5.85E-05 1.08E-04 1.21E-04 5.92E-05 6.16E-05 7.57E-05 1.13E-06	2.38E-05 2.20E-05 1.63E-05 7.50E-05 1.84E-05 4.99E-05 4.47E-05 3.43E-05 3.80E-05 1.77E-05 1.49E-05 2.18E-05 2.33E-05 1.55E-05 2.16E-04	3.66E-03 3.48E-03 7.92E-03 3.06E-03 6.04E-03 5.67E-03 4.87E-03 3.03E-03 2.67E-03 3.06E-03 4.04E-03 4.04E-03 2.94E-03 2.37E-02	8.96E-06 8.32E-06 6.28E-06 2.94E-05 7.05E-06 1.92E-05 1.75E-05 1.38E-05 6.82E-06 6.87E-06 8.79E-06 9.40E-06 6.25E-06 6.25E-06	3.7782E03 3.5920E03 2.8716E03 8.0802E03 3.1382E03 5.035E03 5.0059E03 3.1584E03 2.8093E03 3.7740E03 4.1308E03 3.0397E03 2.4005E02
691441.12 4 691393.51 4 691400.53 4 691503.02 4 691530.31 4 691530.31 4 691536.89 4 691565.89 4 691421.07 4 69154.07 4 691556.77 4 691557.7 4 69159.345 4 69159.347 4 69159.349 4 69159.34	116874.18 116874.18 1168769.24 1168769.24 1168760.72 1168750.20 1168737.17 1168689.06 1168677.03 1168620.26 1168620.26 1168650.26 1168650.21 1168594.21 1168594.21 1169014.64 1169014.65 1169079.61 1169079.61 1169079.61 1169078.34 1169071.09	54.32980 28.25195 38.34351 30.34146 60.31925 62.29774 56.44274 37.76047 68.89826 78.28591 38.24784 52.11165 39.80211 48.86024 7.30561 6.72656 5.32936 8.31911 4.58193 4.48762 4.15852 3.93337 3.94720 3.24662	11,52916 8.51691 39,26007 9.64259 26,11319 23,42469 17,98067 19,89184 9,29499 7,79324 6,22942 11,40742 12,20102 8,09761 113,31047 91,34407 42,58665 39,21223 35,69975 38,63453 33,80486	6.40725 5.16869 14.58864 5.64489 11.12960 10.44974 8.97340 10.12985 5.577452 4.91443 4.19457 6.74849 7.43694 5.42105 43.69931 39.01053 23.82643 17.94872 21.95628	11,18675 8.43857 39,53836 9.47646 25,88586 23,50427 18,55927 20,48255 9,16801 7.88763 6.27747 11,82001 12,63628 8.40612 79,18092 64,39784 34,91513	8.41E-05 4.37E-05 5.94E-05 9.34E-05 9.65E-05 8.74E-05 5.85E-05 1.08E-04 1.21E-04 5.92E-05 6.16E-05 7.57E-05 1.13E-05	2.20E-05 1.63E-05 1.84E-05 4.99E-05 4.47E-05 3.43E-05 3.80E-05 1.77E-05 1.49E-05 1.19E-05 2.18E-05 2.33E-05 1.55E-05 1.16E-04	3.48E-03 2.81E-03 7.92E-03 3.06E-03 6.04E-03 5.67E-03 4.87E-03 3.03E-03 2.67E-03 2.67E-03 4.04E-03 2.94E-03 2.94E-03	8.32E-06 6.28E-06 2.94E-05 7.05E-06 1.92E-05 1.75E-05 1.38E-05 6.82E-06 6.87E-06 4.67E-06 9.40E-06 6.25E-06 6.58E-06	3.5920E-03 2.8716E-03 3.1362E-03 6.2032E-03 5.8030E-03 5.6097E-03 3.1584E-03 2.8093E-03 3.7740E-03 4.1308E-03 2.4005E-02
69193.51   4   691554.37   4   691530.82   4   691530.81   4   691530.83   4   691565.89   4   691461.66   4   691421.97   4   691549.25   4   691556.77   4   69156.77   4   69157.82   4   69157.83   4   69158.75   4   69159.76   4   69159.76   4   69159.77   4   69159.77   4   69159.78   4   69159.79   4   69159.79   4   69159.79   4   69159.79   4   69159.79   4   69159.79   4   69159.79   4   69159.79   4   69159.79   4   69159.79   4   69159.79   4   69159.79   5   69159.79   6   691615.71   4   691639.77   4	116874.1.18 1168769.24 1168769.24 1168750.20 1168737.17 1168689.06 1168677.03 1168675.53 1168623.27 1168620.26 1168594.21 1168594.21 1168594.21 1168904.64 1169016.57 1169003.43 1169079.61 1169079.61 1169070.67 1169074.86	28.25195 38.34351 30.34146 60.31925 62.29774 55.44274 37.76047 69.89826 78.28591 38.24784 52.11165 39.80211 48.86024 7.30561 6.72656 5.32936 8.31911 4.58193 4.48762 4.15852 3.93337 3.94720 3.24662	8.51691 39.26007 9.64259 26.11319 23.42469 17.98067 19.89184 9.29499 7.79324 6.22942 11.40742 12.20102 8.09761 113.31047 91.34407 42.58665 39.21223 35.69975 38.63453 33.80486	5.18869 14.58564 5.64489 11.12960 10.44974 8.97340 10.12985 5.57452 4.91443 4.19457 6.74849 7.43694 5.42105 43.69931 39.01053 23.82643 17.94872 21.95628	8.43857 39.53836 9.47646 25.88586 23.50427 18.55927 20.48255 9.16801 7.88763 6.27747 11.82001 12.63628 8.40612 79.18092 64.39784 34.91513	4.37E-05 5.94E-05 4.70E-05 9.34E-05 9.65E-05 8.74E-05 5.85E-05 1.08E-04 1.21E-04 5.92E-05 6.16E-05 7.57E-05 1.13E-05	1.63E-05 7.50E-05 1.84E-05 4.99E-05 4.47E-05 3.43E-05 3.80E-05 1.77E-05 1.19E-05 2.18E-05 2.33E-05 1.55E-05 2.16E-04	2.81E-03 7.92E-03 3.06E-03 6.04E-03 5.67E-03 4.87E-03 3.03E-03 2.67E-03 3.66E-03 4.04E-03 4.94E-03 2.94E-03	6.28E-06 2.94E-05 7.05E-06 1.92E-05 1.75E-05 1.8E-05 1.82E-05 6.82E-06 5.87E-06 8.79E-06 9.40E-06 6.25E-06 5.89E-05	2.8716E-03 8.0802E-03 3.1362E-03 6.2032E-03 5.8035E-03 5.6097E-03 3.1584E-03 2.8093E-03 3.7740E-03 4.1308E-03 3.0397E-03 2.4005E-02
691554.37	1168769.24 1168760.72 1168750.20 1168737.17 1168689.06 1168677.03 1168675.53 1168623.27 1168620.26 1168596.21 1168594.21 1168594.21 1168594.21 1168594.23 1169004.64 1169016.57 1169079.61 1169079.61 1169079.61 1169079.84 1169070.05 1169070.05 1169070.05 1169070.05 1169086.86 1169120.01	38.34351 30.34146 60.31925 62.29774 56.44274 56.44274 69.89826 78.28591 38.24784 52.11165 39.80211 48.86024 7.30561 6.72656 5.32936 8.31911 4.58193 4.48762 4.15852 3.93337 3.94720 3.24662	39.26007 9.64259 26.11319 23.42469 17.98067 19.89184 9.29499 7.79324 11.40742 12.20102 8.09761 113.31047 91.34407 42.58665 39.21223 35.69975 38.63453 33.80486	14.58564 11.12960 10.44974 8.97340 10.12985 5.57452 4.91443 4.19457 6.74849 5.42105 43.69931 39.01053 23.82643 17.94872 21.95628	39.53836 9.47646 25.88586 23.50427 20.48255 9.16801 7.88763 6.27747 11.82001 12.63628 8.40612 79.18092 64.39784 34.91513	5.94E-05 4.70E-05 9.34E-05 9.65E-05 8.74E-05 5.85E-05 1.08E-04 1.21E-04 5.92E-05 8.07E-05 6.16E-05 7.57E-05 1.13E-05	7.50E-05 1.84E-05 4.99E-05 4.47E-05 3.43E-05 3.80E-05 1.77E-05 1.49E-05 2.18E-05 2.33E-05 1.55E-05 2.16E-04 1.74E-04	7.92E-03 3.06E-03 6.04E-03 5.67E-03 4.87E-03 5.50E-03 2.67E-03 2.28E-03 3.66E-03 4.04E-03 2.94E-03 2.37E-02	2.94E-05 7.05E-06 1.92E-05 1.75E-05 1.38E-05 1.52E-05 6.82E-06 5.87E-06 4.67E-06 8.79E-06 9.40E-06 6.25E-06 5.89E-05	8.0802E-03 3.1362E-03 6.2032E-03 5.8303E-03 5.0059E-03 5.6097E-03 3.1584E-03 2.8093E-03 2.3524E-03 3.7740E-03 4.1308E-03 2.4005E-02
691400.53	1168760.72 1168750.20 1168737.17 1168689.06 1168677.03 1168675.53 1168620.26 1168620.26 1168594.21 1168594.21 1168594.21 1168594.21 1169078.33 1169079.61 1169079.61 1169078.34 1169078.34 1169078.34 1169078.34 1169078.34 1169078.34 1169078.34 1169078.34 1169078.34	30.34146 60.31925 62.29774 56.44274 37.76047 69.99626 78.28591 38.24784 52.11165 39.80211 48.86024 7.30561 6.72656 5.32936 8.31911 4.58193 4.48762 4.15852 3.93337 3.94720 3.24662	9.64259 26.11319 23.42469 17.98067 19.89184 9.29499 7.79324 6.22942 11.40742 12.20102 8.09761 113.31047 91.34407 42.58665 39.21223 35.69975 38.63453 33.80486	5.64489 11.12960 10.44974 8.97340 10.12985 5.577452 4.91443 4.19457 6.74849 7.43694 5.42105 43.69931 39.01053 23.82643 17.94872 21.95628	9.47646 25.88586 23.50427 18.55927 20.48255 9.16801 7.88763 6.27747 11.82001 12.63628 8.40612 79.18092 64.39784 34.91513	4.70E-05 9.34E-05 9.65E-05 8.74E-05 5.85E-05 1.08E-04 1.21E-04 5.92E-05 8.07E-05 6.16E-05 7.57E-05 1.13E-05	1.84E-05 4.99E-05 4.47E-05 3.43E-05 3.80E-05 1.77E-05 1.49E-05 2.18E-05 2.33E-05 1.55E-05 2.16E-04 1.74E-04	3.06E-03 6.04E-03 5.67E-03 4.87E-03 5.50E-03 3.03E-03 2.67E-03 2.28E-03 3.66E-03 4.04E-03 2.94E-03 2.37E-02	7.05E-06 1.92E-05 1.75E-05 1.38E-05 1.52E-05 6.82E-06 5.87E-06 8.79E-06 9.40E-06 6.25E-06 5.89E-05	3.1362E-03 6.2032E-03 5.803E-03 5.0059E-03 5.6097E-03 3.1584E-03 2.8093E-03 2.3524E-03 3.7740E-03 4.1308E-03 3.0397E-03 2.4005E-02
691530.31   4   691536.39   4   691454.65   9   691454.97   4   691542.97   4   691542.97   4   691542.77   4   691556.77   4   691596.77   4   691327.52   4   691425.07   4   691596.78   4   691596.78   4   691596.74   4   691596.74   4   691596.74   4   691596.74   4   691596.74   4   691596.74   4   691596.77   4   691612.62   4   691615.71   9   691612.62   4   691615.71   9	116877.17 1168689.06 1168677.03 1168675.53 1168620.26 1168596.21 1168596.21 1168594.21 1168594.21 1168594.23 116904.64 116904.64 1169079.61 1169079.61 1169079.34 1169070.34 1169071.09 1169078.34 1169078.34 1169078.34 1169078.34 1169078.34 1169078.34 1169078.34	62.29774 56.44274 57.76047 69.89826 78.28591 38.24784 52.11165 39.80211 48.86024 7.30561 6.72656 5.32936 8.31911 4.58193 4.48762 4.15852 3.93337 3.94720 3.24662	23.42469 17.98067 19.89184 9.29499 7.79324 6.22942 11.40742 12.20102 80761 113.31047 91.34407 42.58665 39.21223 35.69975 38.63453 33.80486	10.44974 8.97340 10.12985 5.57452 4.91443 4.19457 6.74849 7.43694 5.42105 43.69931 39.01053 23.82643 21.94872 21.95628	23.50427 18.55927 20.48255 9.16801 7.88763 6.27747 11.82001 12.63628 8.40612 79.18092 64.39784 34.91513	9.65E-05 8.74E-05 5.85E-05 1.08E-04 1.21E-04 5.92E-05 8.07E-05 6.16E-05 7.57E-05 1.13E-05 1.04E-05	4.47E-05 3.43E-05 3.80E-05 1.77E-05 1.49E-05 1.19E-05 2.33E-05 2.33E-05 2.16E-04 1.74E-04	5.67E-03 4.87E-03 5.50E-03 3.03E-03 2.67E-03 2.28E-03 3.66E-03 4.04E-03 2.94E-03 2.37E-02	1.75E-05 1.38E-05 1.52E-05 6.82E-06 5.87E-06 4.67E-06 8.79E-06 9.40E-06 6.25E-06 5.89E-05	5.8303E-03 5.0059E-03 5.6097E-03 3.1584E-03 2.8093E-03 3.7740E-03 4.1308E-03 3.0397E-03 2.4005E-02
691538.83	1168689.06 1168677.03 1168675.53 1168620.26 1168620.26 1168650.21 1168594.21 1168594.21 1168594.21 1169064.64 1169076.33 1169079.61 1169070.67 1169077.09 1169078.34 1169078.34 1169078.38	56.44274 37.76047 69.89826 78.28591 38.24784 52.11165 39.80211 48.86024 7.30561 6.72656 5.32936 8.31911 4.58193 4.48762 4.15852 3.93337 3.94720 3.24662	17,98067 19,89184 9,29499 7,79324 6,22942 11,40742 12,20102 8,09761 113,31047 91,34407 42,58665 39,21223 35,69975 38,63453 33,80486	8.97340 10.12985 5.57452 4.91443 4.19457 6.74849 7.43694 5.42105 43.69931 39.01053 23.82643 17.94872 21.95628	18.55927 20.48255 9.16801 7.88763 6.27747 11.82001 12.63628 8.40612 79.18092 64.39784 34.91513	8.74E-05 5.85E-05 1.08E-04 1.21E-04 5.92E-05 8.07E-05 6.16E-05 7.57E-05 1.13E-05 1.04E-05	3.43E-05 3.80E-05 1.77E-05 1.49E-05 1.19E-05 2.18E-05 2.33E-05 1.55E-05 2.16E-04 1.74E-04	4.87E-03 5.50E-03 3.03E-03 2.67E-03 2.28E-03 3.66E-03 4.04E-03 2.94E-03 2.37E-02	1.38E-05 1.52E-05 6.82E-06 5.87E-06 4.67E-06 8.79E-06 9.40E-06 6.25E-06 5.89E-05	5.0059E-03 5.6097E-03 3.1584E-03 2.8093E-03 3.7740E-03 4.1308E-03 3.0397E-03 2.4005E-02
691565.89	1188677.03 1188673.27 1188623.27 1188620.26 1188594.21 1188594.21 1188594.21 1189004.64 1189016.57 1189003.43 1189079.61 1189079.61 1189079.61 1189079.64 1189079.64 1189079.64 1189079.64 1189079.64 1189079.64	37.76047 69.89826 78.28591 38.24784 52.11165 39.80211 48.86024 7.30561 6.72656 5.32936 8.31911 4.58193 4.48762 4.15852 3.93337 3.94720 3.24662	19.89184 9.29499 7.79324 6.22942 11.40742 12.20102 8.09761 113.31047 91.34407 42.58665 39.21223 35.69975 38.63453 33.80486	10.12985 5.57452 4.91443 4.19457 6.74849 7.43694 5.42105 43.69931 39.01053 23.82643 17.94872 21.95628	20.48255 9.16801 7.88763 6.27747 11.82001 12.63628 8.40612 79.18092 64.39784 34.91513	5.85E-05 1.08E-04 1.21E-04 5.92E-05 8.07E-05 6.16E-05 7.57E-05 1.13E-05 1.04E-05	3.80E-05 1.77E-05 1.49E-05 1.19E-05 2.18E-05 2.33E-05 1.55E-05 2.16E-04 1.74E-04	5.50E-03 3.03E-03 2.67E-03 2.28E-03 3.66E-03 4.04E-03 2.94E-03 2.37E-02	1.52E-05 6.82E-06 5.87E-06 4.67E-06 8.79E-06 9.40E-06 6.25E-06 5.89E-05	5.6097E-03 3.1584E-03 2.8093E-03 2.3524E-03 3.7740E-03 4.1308E-03 3.0397E-03 2.4005E-02
691454.65	1168675.53 1168620.26 1168620.26 1168596.21 1168594.21 1168514.03 1169004.64 1169016.57 1169063.43 1169024.66 1169079.61 1169079.61 1169070.34 1169071.09 1169054.48 1169086.86 1169112.01	69.89626 78.28591 38.24784 52.11165 39.80211 48.86024 7.30561 6.72656 5.32936 8.31911 4.58193 4.48762 4.15852 3.93337 3.94720 3.24662	9.29499 7.79324 6.22942 11.40742 12.20102 8.09761 113.31047 91.34407 42.58665 39.21223 35.69975 38.63453 33.80486	5.57452 4.91443 4.19457 6.74849 7.43694 5.42105 43.69931 39.01053 23.82643 17.94872 21.95628	9.16801 7.88763 6.27747 11.82001 12.63628 8.40612 79.18092 64.39784 34.91513	1.08E-04 1.21E-04 5.92E-05 8.07E-05 6.16E-05 7.57E-05 1.13E-05 1.04E-05	1.77E-05 1.49E-05 1.19E-05 2.18E-05 2.33E-05 1.55E-05 2.16E-04 1.74E-04	3.03E-03 2.67E-03 2.28E-03 3.66E-03 4.04E-03 2.94E-03 2.37E-02	6.82E-06 5.87E-06 4.67E-06 8.79E-06 9.40E-06 6.25E-06 5.89E-05	3.1584E-03 2.8093E-03 2.3524E-03 3.7740E-03 4.1308E-03 3.0397E-03 2.4005E-02
691461.06	1168620.26 1168620.26 11686596.21 1168594.21 1168514.03 1169004.64 1169016.57 1169063.43 1169070.67 1169070.67 1169070.67 1169071.09 1169054.48 1169054.48 1169086.86 1169116.58	78.28591 38.24784 52.11165 39.80211 48.86024 7.30561 6.72656 5.32936 8.31911 4.58193 4.48762 4.15852 3.93337 3.94720 3.24662	7.79324 6.22942 11.40742 12.20102 8.09761 113.31047 91.34407 42.58665 39.21223 35.69975 38.63453 33.80486	4.91443 4.19457 6.74849 7.43694 5.42105 43.69931 39.01053 23.82643 17.94872 21.95628	7.88763 6.27747 11.82001 12.63628 8.40612 79.18092 64.39784 34.91513	1.21E-04 5.92E-05 8.07E-05 6.16E-05 7.57E-05 1.13E-05 1.04E-05	1.49E-05 1.19E-05 2.18E-05 2.33E-05 1.55E-05 2.16E-04 1.74E-04	2.67E-03 2.28E-03 3.66E-03 4.04E-03 2.94E-03 2.37E-02	5.87E-06 4.67E-06 8.79E-06 9.40E-06 6.25E-06 5.89E-05	2.8093E-03 2.3524E-03 3.7740E-03 4.1308E-03 3.0397E-03 2.4005E-02
691549.25	1168596.21 1168594.21 1168514.03 1169004.64 1169016.57 1169063.43 1169024.66 1169079.61 1169070.67 1169070.34 1169071.09 1169054.48 1169086.86 1169122.01	52,11165 39.80211 48.86024 7.30561 6.72656 5.32936 8.31911 4.58193 4.48762 4.15852 3.93337 3.94720 3.24662	11.40742 12.20102 8.09761 113.31047 91.34407 42.58665 39.21223 35.69975 38.63453 33.80486	6.74849 7.43694 5.42105 43.69931 39.01053 23.82643 17.94872 21.95628	11.82001 12.63628 8.40612 79.18092 64.39784 34.91513	8.07E-05 6.16E-05 7.57E-05 1.13E-05 1.04E-05	2.18E-05 2.33E-05 1.55E-05 2.16E-04 1.74E-04	3.66E-03 4.04E-03 2.94E-03 2.37E-02	8.79E-06 9.40E-06 6.25E-06 5.89E-05	3.7740E-03 4.1308E-03 3.0397E-03 2.4005E-02
\$91568.30 4 \$91556.77 4 \$91503.45 4 \$9193.75 4 \$91327.52 4 \$91425.07 4 \$91327.52 4 \$9147.65 4 \$91596.78 4 \$91596.78 4 \$91596.74 4 \$91596.74 4 \$91596.74 4 \$91596.74 4 \$91612.82 4 \$91615.71 9 \$91632.97 4	1168594,21 1168514,03 1169004,64 1169016,57 1169063,43 1169079,61 1169070,67 1169070,67 1169071,09 1169054,48 1169048,86 116912,01 1169116,58	39.80211 48.86024 7.30561 6.72656 5.32936 8.31911 4.58193 4.48762 4.15852 3.93337 3.94720 3.24662	12.20102 8.09761 113.31047 91.34407 42.58665 39.21223 35.69975 38.63453 33.80486	7.43694 5.42105 43.69931 39.01053 23.82643 17.94872 21.95628	12.63628 8.40612 79.18092 64.39784 34.91513	6.16E-05 7.57E-05 1.13E-05 1.04E-05	2.33E-05 1.55E-05 2.16E-04 1.74E-04	4.04E-03 2.94E-03 2.37E-02	9.40E-06 6.25E-06 5.89E-05	4.1308E-03 3.0397E-03 2.4005E-02
691556.77 4 691511.55 4 691503.45 4 691425.07 4 691427.65 4 691495.78 4 691510.69 4 691583.54 4 691598.74 4 691511.79 4 691612.82 4 691639.97 4	1168514.03 1169004.64 1169016.57 1169063.43 1169024.66 1169070.67 1169078.34 1169071.09 1169054.48 1169086.86 1169122.01	48.86024 7.30561 6.72656 5.32936 8.31911 4.58193 4.48762 4.15852 3.93337 3.94720 3.24662	8.09761 113.31047 91.34407 42.58665 39.21223 35.69975 38.63453 33.80486	5.42105 43.69931 39.01053 23.82643 17.94872 21.95628	8.40612 79.18092 64.39784 34.91513	7.57E-05 1.13E-05 1.04E-05	1.55E-05 2.16E-04 1.74E-04	2.94E-03 2.37E-02	6.25E-06 5.89E-05	3.0397E-03 2.4005E-02
691511.55	1169004.64 1169016.57 1169063.43 1169024.66 1169079.61 1169070.67 1169078.34 1169071.09 1169054.48 1169086.86 1169112.01	7.30561 6.72656 5.32936 8.31911 4.58193 4.48762 4.15852 3.93337 3.94720 3.24662	113.31047 91.34407 42.58665 39.21223 35.69975 38.63453 33.80486	43.69931 39.01053 23.82643 17.94872 21.95628	79.18092 64.39784 34.91513	1.13E-05 1.04E-05	2.16E-04 1.74E-04	2.37E-02	5.89E-05	2.4005E-02
691425.07 4 691327.52 4 691447.65 4 691495.78 4 691510.69 4 691583.54 4 691596.74 4 691498.39 4 691511.79 4 691612.82 4 691615.71 4 691639.97 4	1169063.43 1169024.66 1169079.61 1169070.67 1169078.34 1169071.09 1169054.48 1169086.86 1169116.58	5.32936 8.31911 4.58193 4.48762 4.15852 3.93337 3.94720 3.24662	42.58665 39.21223 35.69975 38.63453 33.80486	23.82643 17.94872 21.95628	34.91513			2 12F-02	4 705 05	
691327.52 4 691447.65 4 691495.78 4 691510.69 4 691548.18 4 691583.54 4 691596.74 4 691498.39 4 691511.79 4 691612.82 4 691615.71 4 691639.97 4	1169024.66 1169079.61 1169070.67 1169078.34 1169071.09 1169054.48 1169086.86 11691122.01 1169116.58	8.31911 4.58193 4.48762 4.15852 3.93337 3.94720 3.24662	39.21223 35.69975 38.63453 33.80486	17.94872 21.95628		8.25E-06			4.79E-05	2.1406E-02
691447.65 4 691495.78 4 691510.69 4 691548.18 4 691596.74 4 691498.39 4 691511.79 4 691612.82 4 691615.71 4 691639.97 4	1169079.61 1169070.67 1169078.34 1169078.34 1169074.48 1169086.86 1169122.01 1169112.01	4.58193 4.48762 4.15852 3.93337 3.94720 3.24662	35.69975 38.63453 33.80486	21.95628	36./3941	4.005.05	8.13E-05	1.29E-02	2.60E-05	1.3047E-02
691495.78 4 691510.69 4 691548.18 4 691583.54 4 691596.74 4 691498.39 4 691511.79 4 691612.82 4 691615.71 4 691639.97 4	1169070.67 1169078.34 1169071.09 11690554.48 1169086.86 1169122.01 1169116.58 1169124.18	4.48762 4.15852 3.93337 3.94720 3.24662	38.63453 33.80486		28.70481	1.29E-05 7.09E-06	7.49E-05 6.82E-05	9.74E-03 1.19E-02	2.73E-05 2.13E-05	9.8569E-03 1.2014E-02
691510.69 4 691548.18 4 691583.54 4 691596.74 4 691498.39 4 691511.79 4 691612.82 4 691615.71 4 691639.97 4	1169078.34 1169071.09 1169054.48 1169086.86 1169122.01 1169116.58 1169124.18	4.15852 3.93337 3.94720 3.24662	33.80486	24.37207	29.97609	6.95E-06	7.38E-05	1.32E-02	2.23E-05	1.3331E-02
691583.54 4 691596.74 4 691498.39 4 691511.79 4 691612.82 4 691615.71 4 691639.97 4	1169054.48 1169086.86 1169122.01 1169116.58 1169124.18	3.94720 3.24662		22.81231	26.55134	6.44E-06	6.46E-05	1.24E-02	1.97E-05	1.2472E-02
691596.74 4 691498.39 4 691511.79 4 691612.82 4 691615.71 4 691639.97 4	1169086.86 1169122.01 1169116.58 1169124.18	3.24662	34.78006	24.13675	26.48793	6.09E-06	6.64E-05	1.31E-02	1.97E-05	1.3193E-02
691498.39 4 691511.79 4 691612.82 4 691615.71 4 691639.97 4	1169122.01 1169116.58 1169124.18		40.33890 23.90460	27.92704 19.60491	29.08731 19.59709	6.11E-06 5.03E-06	7.70E-05 4.56E-05	1.52E-02 1.06E-02	2.16E-05 1.46E-05	1.5262E-02 1.0706E-02
691511.79 4 691612.82 4 691615.71 4 691639.97 4	169116.58 169124.18	3.34401	20.51570	15.80307	17.43456	5.18E-06	3.92E-05	8.58E-03	1.30E-05	8.6345E-03
691615.71 4 691639.97 4		3.37367	21.28115	16.40199	17.91762	5.22E-06	4.06E-05	8.90E-03	1.33E-05	8.9615E-03
691639.97 4	169140 84	2.67806	15.29487	13.89908	13.50602	4.15E-06	2.92E-05	7.54E-03	1.00E-05	7.5872E-03
	169187.55	2.49671 2.04573	13.12795 8.79023	12.18443 8.59724	11.83291 8.23173	3.87E-06	2.51E-05 1.68E-05	6.61E-03 4.67E-03	8.80E-06 6.12E-06	6.6509E-03 4.6923E-03
	169196.60	2.02327	8.56921	8.28247	8.06318	3.17E-06 3.13E-06	1.64E-05	4.50E-03	6.00E-06	4.5209E-03
	169198.77	2.28734	9.93512	8.93617	9.19543	3.54E-06	1.90E-05	4.85E-03	6.84E-06	4.8795E-03
	169134.68	3.06841	17.52382	14.15630	15.13886	4.75E-06	3.35E-05	7.68E-03	1.13E-05	7.7329E-03
	169125.63	3.01125	17.91534	14.76188	15.49869	4.66E-06	3.42E-05	8.01E-03	1.15E-05	8.0625E-03
	1169135.05 1169157.13	2.87906 2.64775	16.27397 13.47446	13.68256 11.67370	14.28030 12.11002	4.46E-06 4.10E-06	3.11E-05 2.57E-05	7.43E-03 6.34E-03	1.06E-05 9.01E-06	7.4725E-03 6.3748E-03
	169277.05	1.61237	5.53016	5.43623	5.35595	2.50E-06	1.06E-05	2.95E-03	3.98E-06	2.9676E-03
691631.99 4	169255.00	1.69794	6.11975	6.01252	5.89338	2.63E-06	1.17E-05	3.26E-03	4.38E-06	3.2820E-03
	169234.45	1.71465	6.27554	6.40238	6.02558	2.65E-06	1.20E-05	3.47E-03	4.48E-06	3.4941E-03
	1169220.42 1169208.89	1.70944 1.72890	6.14438 6.27410	6.55964 6.80981	5.91268 6.04702	2.65E-06 2.68E-06	1.17E-05 1.20E-05	3.56E-03 3.70E-03	4.40E-06 4.50E-06	3.5791E-03 3.7152E-03
	169165.29	2.01542	8.48203	9.05131	7.98573	3.12E-06	1.62E-05	4.91E-03	5.94E-06	4.9379E-03
	169158.77	1.75960	6.57053	7.57478	6.34934	2.72E-06	1.25E-05	4.11E-03	4.72E-06	4.1313E-03
	169172.81	1.72957	6.40584	7.24684	6.17694	2.68E-06	1.22E-05	3.93E-03	4.59E-06	3.9528E-03
	1169138.73 1169134.22	1.65165 1.60880	5.75672 5.45218	6.83671 6.53183	5.61602 5.35131	2.56E-06 2.49E-06	1.10E-05 1.04E-05	3.71E-03 3.55E-03	4.18E-06 3.98E-06	3.7284E-03 3.5621E-03
	169332.77	1.47725	4.53174	4.39708	4.41980	2.49E-06 2.29E-06	8.65E-06	2.39E-03	3.29E-06	2.4008E-03
	169379.94	1.33541	3.77853	3.67583	3.70257	2.07E-06	7.22E-06	2.00E-03	2.75E-06	2.0071E-03
	169126.13	1.56673	5.12800	6.21758	5.06517	2.43E-06	9.79E-06	3.37E-03	3.77E-06	3.3906E-03
	1169125.61 1169140.52	1.51864 1.34388	4.80643 3.81236	5.87325 4.66917	4.78129 3.85196	2.35E-06 2.08E-06	9.18E-06 7.28E-06	3.19E-03 2.53E-03	3.56E-06 2.86E-06	3.2028E-03 2.5464E-03
	169140.26	1.32272	3.69172	4.53246	3.73621	2.05E-06	7.05E-06	2.46E-03	2.78E-06	2.4719E-03
	169163.29	1.24495	3.35835	4.02174	3.38886	1.93E-06	6.41E-06	2.18E-03	2.52E-06	2.1937E-03
	169171.40	1.20938	3.19944	3.81969	3.23608	1.87E-06	6.11E-06	2.07E-03	2.41E-06	2.0836E-03
	169160.15	1.11964	2.72873	3.33563	2.78254	1.73E-06	5.21E-06	1.81E-03	2.07E-06	1.8194E-03
	1169145.49 1169145.49	1.14464 1.12543	2.80934 2.72376	3.46427 3.35811	2.85397 2.76553	1.77E-06 1.74E-06	5.36E-06 5.20E-06	1.88E-03 1.82E-03	2.12E-06 2.06E-06	1.8895E-03 1.8316E-03
	169132.19	1.13072	2.71740	3.37364	2.74761	1.75E-06	5.19E-06	1.83E-03	2.04E-06	1.8400E-03
692206.67 4	169126.40	1.12604	2.68375	3.34060	2.70893	1.74E-06	5.12E-06	1.81E-03	2.01E-06	1.8220E-03
	1168373.67 1168320.26	75.22017 53.81275	3.91858 3.32358	2.75120 2.39339	4.02156 3.40879	1.16E-04 8.33E-05	7.48E-06 6.35E-06	1.49E-03 1.30E-03	2.99E-06 2.53E-06	1.6202E-03 1.3912E-03
	168319.55	79.34369	4.07603	3.15303	4.21981	1.23E-04	7.78E-06	1.71E-03	3.14E-06	1.8451E-03
	168212.93	28.44112	2.38316	1.79069	2.44041	4.40E-05	4.55E-06	9.72E-04	1.81E-06	1.0223E-03
	168168.24	26.19041	2.18353	1.66362	2.23566	4.06E-05	4.17E-06	9.03E-04	1.66E-06	9.4932E-04
	168247.96	91.37749	3.38169	2.72719	3.49838	1.41E-04	6.46E-06	1.48E-03	2.60E-06	1.6307E-03
	1168206.32 1168224.10	57.61665 38.80591	3.16697 3.41357	2.69792 3.00836	3.28249 3.55343	8.92E-05 6.01E-05	6.05E-06 6.52E-06	1.46E-03 1.63E-03	2.44E-06 2.64E-06	1.5620E-03 1.7021E-03
	168186.01	42.39272	3.09569	2.74364	3.21795	6.56E-05	5.91E-06	1.49E-03	2.39E-06	1.5631E-03
691545.54 4	168110.86	81.21065	2.53073	2.20194	2.61662	1.26E-04	4.83E-06	1.20E-03	1.95E-06	1.3276E-03
	168095.63	94.61411	2.43982	2.12187	2.52121	1.46E-04	4.66E-06	1.15E-03	1.87E-06	1.3047E-03
	1168117.46	91.99664	2.35489	1.91936	2.42804	1.42E-04	4.50E-06	1.04E-03	1.81E-06	1.1905E-03
	1168105.78 1168089.54	40.51888 74.28650	2.60610 2.21439	2.38542 1.81829	2.70932 2.28283	6.27E-05 1.15E-04	4.98E-06 4.23E-06	1.29E-03 9.87E-04	2.01E-06 1.70E-06	1.3644E-03 1.1078E-03
	168031.65	12.43239	1.63276	1.29091	1.66944	1.92E-05	3.12E-06	7.01E-04	1.24E-06	7.2426E-04
691468.87 4	168043.84	51.56518	2.00317	1.66034	2.06463	7.98E-05	3.83E-06	9.01E-04	1.54E-06	9.8636E-04
	168026.06	49.92308	1.94646	1.62571	2.00631	7.73E-05	3.72E-06	8.82E-04	1.49E-06	9.6487E-04
	1168055.52 1168041.30	89.99579 92.37702	2.26439 2.20323	2.00192 1.95508	2.33927 2.27560	1.39E-04 1.43E-04	4.32E-06 4.21E-06	1.09E-03 1.06E-03	1.74E-06 1.69E-06	1.2320E-03 1.2101E-03
	168062.62	50.01927	2.35825	2.14542	2.44390	7.74E-05	4.50E-06	1.16E-03	1.82E-06	1.2482E-03
691452.62 4	168100.71	42.76824	2.15020	1.71950	2.21380	6.62E <b>-</b> 05	4.11E-06	9.33E-04	1.65E-06	1.0052E-03
	168892.79	80.21075	144.69616	28.49268	71.06640	1.24E-04	2.76E-04	1.55E-02	5.28E-05	1.5918E-02
CONCUNIT ug/m DEPUNIT g/m^2										

## **Health Risk Assessment**

## **Off Season 2025 Emissions**

### **Estimation of On-site Area Emissions During the Off Season**

Size of area source (accounted for in AERMOD): 37,474.9 sq-meters

	On-site	On-site DPM	
Season	Activity	(tons)	
Off-Season	On-site Equipment*	0.0030286	tons/year
Total Off-Season (O	n-site Equipment)	3.029E-03	tons/year
Average Emission		2.750E+03	grams
		8.720E-05	grams/sec
		2.327E-09	grams/m2-sec

<sup>\*</sup> Multiplied CalEEMod output by 1/7 to account for reduced use during off season (1 day a month to 1 day a week).

**Diesel Vehicle Emissions (Off Season)** 

### **Roadway Links Modeled**

Link	Truck Type	Average Speed (mph)	Emission Factor (g/mi)	Trips per Daily (in and out)	Link Length (m)	Link Length (mi)	Ave Emissions Over Link (g/day)	Ave Emissions (lbs/day)	Average Emissions (g/sec)	Emissions for all Vehicles (g/sec)
SLINE2	LHDT1	5 mph	0.081	0.0	603.9	0.38	0.000E+00	0.00E+00	0.000E+00	
	LHDT2	5 mph	0.068	0.0	603.9	0.38	0.000E+00	0.00E+00	0.000E+00	
	MHDT	5 mph	0.007	1.0	603.9	0.38	2.594E-03	5.71E-06	3.003E-08	
	HHDT	5 mph	0.015	2.0	603.9	0.38	1.115E-02	2.46E-05	1.290E-07	
	T7 Ag	5 mph	0.015	1.0	603.9	0.38	5.679E-03	1.25E-05	6.572E-08	2.25E-07
SLINE3	LHDT1	5 mph	0.081	0.0	461	0.29	0.00E+00	0.00E+00	0.00E+00	
	LHDT2	5 mph	0.068	0.0	461	0.29	0.00E+00	0.00E+00	0.00E+00	
	MHDT	5 mph	0.007	1.0	461	0.29	1.98E-03	4.36E-06	2.29E-08	
	HHDT	5 mph	0.015	2.0	461	0.29	8.51E-03	1.87E-05	9.85E-08	
	T7 Ag	5 mph	0.015	1.0	461	0.29	4.33E-03	9.55E-06	5.02E-08	1.72E-07

### **Diesel Vehicle Emissions (Off Season)**

### Diesel truck Idling Emissions

Onsite Vehicle Travel Segments	Truck Type	DPM Emission Factor (grams/trip)	Number Idling Vehicle Trips/day	Emissions (g/day)	Emissions (lb/day)	Average Emissions (g/sec)	Total Emissions for all Vehicles (g/sec)
SLINE4	LHDT1	0.0011	0.0	0.00E+00	0.00E+00	0.00E+00	
	LHDT2	0.0014	0.0	0.00E+00	0.00E+00	0.00E+00	
	MHDT	0.0003	1.0	3.32E-04	7.31E-07	3.84E-09	
	HHDT	0.0023	2.0	4.52E-03	9.95E-06	5.23E-08	
	T7 Ag	0.0023	1.0	2.26E-03	4.98E-06	2.61E-08	8.23E-08

#### Off-site DSL Truck Roadway Emissions (Off Season)

Segment ID	Description		% total Trips
SLINE1	Road Segment 1 – Offsite Truck Travel		100.0%
		Total	100.0%

Segment ID: SLINE1

Travel Distance: 981.3 meters
Operations 24 hours/day

	Daily Trips	<b>Emission Factor</b>	Travel Distance	<b>Emissions</b>	<b>Emissions</b>
Vehicle Class	(trips/day)	(g/mi)	(mi)	(g/day)	(g/sec)
LHDT1-DSL	0	0.029	0.61	0.00	0.00E+00
LHDT2-DSL	0	0.027	0.61	0.00	0.00E+00
MHDT-DSL	1	0.003	0.61	0.00	2.24E-08
HHDT-DSL	2	0.007	0.61	0.01	9.61E-08
T7 Ag	1	0.009	0.61	0.01	6.04E-08
Total	4	_	_	_	1.79E-07

DPM 2025

# **EMFAC2017** Running Diesel Exhaust Emissions in units of grams/mile

			Emission Factor (g/mi)						
		5 mph	10 mph	25 mph	35 mph				
LHDT1	DSL	0.0810	0.0601	0.0295	0.0222				
LHDT2	DSL	0.0677	0.0522	0.0270	0.0206				
MHDT	DSL	0.0069	0.0061	0.0032	0.0041				
HHDT	DSL	0.0149	0.0124	0.0068	0.0090				
T7 Ag	DSL	0.0151	0.0133	0.0086	0.0113				

# Idling Emissions for Trucks (Emission Factors from CalEEMod\*) in units of grams/trip

	Vehicle	
Vehicle	Speed	DPM
Class	(mph)	(grams/trip)
LHDT1	Idle	0.001082
LHDT2	ldle	0.001440
MHDT	ldle	0.000332
HHDT	ldle	0.002259
T7 Ag	ldle	0.002259

<sup>\*</sup>CalEEMod Version 2020.4.0

Annual Average Total DPM Emission Rate - Off-site Road Segment (grams/sec):
Annual Average Total DPM Emission Rate - On-site-Road Segment 1 (grams/sec):
Annual Average Total DPM Emission Rate - On-site-Road Segment 2 (grams/sec):
Annual Average Total DPM Emission Rate - On-site Truck Idle (grams/sec):

1.79E-07 2.25E-07 8.74E-05 8.23E-08

		Unit Emissions	Unit Emissions	Unit Emissions	Unit Emissions	Offsite	Onsite-Road Segment 1	Onsite-Road Segment 2	On-site Truck Idle	
		VALUES	VALUES	VALUES	VALUES	Annual DPM		Annual DPM	Annual DPM	
		AVERAGED	AVERAGED	AVERAGED	AVERAGED	Exhaust	Exhaust	Exhaust	Exhaust	Total
			On-site Truck			w/Actual	w/Actual	w/Actual	w/Actual	
X	Υ	Offsite Truck Travel	Travel - Segment 1	Travel - Segment 2	On-site Truck Idle	Emissions (ug/m3)	Emissions (ug/m3)	Emissions (ug/m3)	Emissions (ug/m3)	DPM (ug/m3)
	4168757.21	53.66444	12.48249	6.74768	12.05051	9.60E-06	2.81E-06	5.90E-04	9.92E-07	6.0296E-0
	4168740.17	54.32980	11.52916	6.40725	11.18675	9.72E-06	2.59E-06	5.60E-04	9.20E-07	5.7304E-0
	4168741.18	28.25195	8.51691	5.16869	8.43857	5.05E-06	1.91E-06	4.52E-04	6.94E-07	4.5926E-0
	4168769.24	38.34351	39.26007	14.58564	39.53836	6.86E-06	8.82E-06	1.27E-03	3.25E-06	1.2933E-0
	4168760.72	30.34146	9.64259	5.64489	9.47646	5.43E-06	2.17E-06	4.93E-04	7.80E-07	5.0158E-0
	4168750.20 4168737.17	60.31925 62.29774	26.11319 23.42469	11.12960 10.44974	25.88586 23.50427	1.08E-05 1.11E-05	5.87E-06 5.26E-06	9.72E-04 9.13E-04	2.13E-06 1.93E-06	9.9120E-0 9.3136E-0
	4168689.06	56.44274	17.98067	8.97340	18.55927	1.01E-05	4.04E-06	7.84E-04	1.53E-06	7.9969E-0
	4168677.03	37.76047	19.89184	10.12985	20.48255	6.76E-06	4.47E-06	8.85E-04	1.69E-06	8.9797E-0
	4168675.53	69.89826	9.29499	5.57452	9.16801	1.25E-05	2.09E-06	4.87E-04	7.54E-07	5.0241E-0
	4168623.27	78.28591	7.79324	4.91443	7.88763	1.40E-05	1.75E-06	4.29E-04	6.49E-07	4.4579E-0
	4168620.26 4168596.21	38.24784 52.11165	6.22942 11.40742	4.19457 6.74849	6.27747 11.82001	6.84E-06 9.32E-06	1.40E-06 2.56E-06	3.66E-04 5.90E-04	5.17E-07 9.73E-07	3.7525E-0 6.0249E-0
	4168594.21	39.80211	12.20102	7.43694	12.63628	7.12E-06	2.74E-06	6.50E-04	1.04E-06	6.6068E-0
	4168514.03	48.86024	8.09761	5.42105	8.40612	8.74E-06	1.82E-06	4.74E-04	6.92E-07	4.8490E-0
	4169004.64	7.30561	113.31047	43.69931	79.18092	1.31E-06	2.55E-05	3.82E-03	6.52E-06	3.8514E-0
	4169016.57	6.72656	91.34407	39.01053	64.39784	1.20E-06	2.05E-05	3.41E-03	5.30E-06	3.4354E-0
	4169063.43	5.32936	42.58665	23.82643	34.91513	9.54E-07	9.57E-06	2.08E-03	2.87E-06	2.0952E-0
	4169024.66	8.31911 4.58193	39.21223 35.69975	17.94872 21.95628	36.73941 28.70481	1.49E-06	8.81E-06 8.02E-06	1.57E-03 1.92E-03	3.02E-06	1.5815E-0 1.9296E-0
	4169079.61 4169070.67	4.48762	38.63453	24.37207	29.97609	8.20E-07 8.03E-07	8.68E-06	2.13E-03	2.36E-06 2.47E-06	2.1414E-
	4169078.34	4.15852	33.80486	22.81231	26.55134	7.44E-07	7.60E-06	1.99E-03	2.18E-06	2.0037E-0
	4169071.09	3.93337	34.78006	24.13675	26.48793	7.04E-07	7.82E-06	2.11E-03	2.18E-06	2.1196E-0
1583.54	4169054.48	3.94720	40.33890	27.92704	29.08731	7.06E-07	9.07E-06	2.44E-03	2.39E-06	2.4522E-0
	4169086.86	3.24662	23.90460	19.60491	19.59709	5.81E-07	5.37E-06	1.71E-03	1.61E-06	1.7205E-0
	4169122.01	3.34401	20.51570	15.80307	17.43456	5.98E-07	4.61E-06	1.38E-03	1.43E-06	1.3874E-0
	4169116.58 4169124.18	3.37367 2.67806	21.28115 15.29487	16.40199 13.89908	17.91762 13.50602	6.04E-07 4.79E-07	4.78E-06 3.44E-06	1.43E-03 1.21E-03	1.47E-06 1.11E-06	1.4399E-0
	4169140.84	2.49671	13.12795	12.18443	11.83291	4.47E-07	2.95E-06	1.06E-03	9.74E-07	1.0689E-0
	4169187.55	2.04573	8.79023	8.59724	8.23173	3.66E-07	1.98E-06	7.51E-04	6.77E-07	7.5417E-0
	4169196.60	2.02327	8.56921	8.28247	8.06318	3.62E-07	1.93E-06	7.24E-04	6.63E-07	7.2660E-
	4169198.77	2.28734	9.93512	8.93617	9.19543	4.09E-07	2.23E-06	7.81E-04	7.57E-07	7.8417E-
	4169134.68	3.06841	17.52382	14.15630	15.13886	5.49E-07	3.94E-06	1.24E-03	1.25E-06	1.2426E-0
	4169125.63	3.01125	17.91534	14.76188	15.49869	5.39E-07	4.03E-06	1.29E-03	1.28E-06	1.2956E-0
	4169135.05 4169157.13	2.87906 2.64775	16.27397 13.47446	13.68256 11.67370	14.28030 12.11002	5.15E-07 4.74E-07	3.66E-06 3.03E-06	1.20E-03 1.02E-03	1.17E-06 9.96E-07	1.2008E-0
	4169277.05	1.61237	5.53016	5.43623	5.35595	2.88E-07	1.24E-06	4.75E-04	4.41E-07	4.7694E-0
	4169255.00	1.69794	6.11975	6.01252	5.89338	3.04E-07	1.38E-06	5.25E-04	4.85E-07	5.2749E-0
1668.08	4169234.45	1.71465	6.27554	6.40238	6.02558	3.07E-07	1.41E-06	5.59E-04	4.96E-07	5.6160E-0
	4169220.42	1.70944	6.14438	6.55964	5.91268	3.06E-07	1.38E-06	5.73E-04	4.86E-07	5.7530E-
	4169208.89	1.72890	6.27410	6.80981	6.04702	3.09E-07	1.41E-06	5.95E-04	4.98E-07	5.9720E-0
	4169165.29 4169158.77	2.01542 1.75960	8.48203 6.57053	9.05131 7.57478	7.98573 6.34934	3.61E-07 3.15E-07	1.91E-06 1.48E-06	7.91E-04 6.62E-04	6.57E-07 5.22E-07	7.9375E- 6.6414E-
	4169172.81	1.72957	6.40584	7.24684	6.17694	3.09E-07	1.44E-06	6.33E-04	5.08E-07	6.3543E-
	4169138.73	1.65165	5.75672	6.83671	5.61602	2.96E-07	1.29E-06	5.97E-04	4.62E-07	5.9939E-
	4169134.22	1.60880	5.45218	6.53183	5.35131	2.88E-07	1.23E-06	5.71E-04	4.40E-07	5.7265E-
	4169332.77	1.47725	4.53174	4.39708	4.41980	2.64E-07	1.02E-06	3.84E-04	3.64E-07	3.8583E-0
	4169379.94	1.33541	3.77853	3.67583	3.70257	2.39E-07	8.49E-07	3.21E-04	3.05E-07	3.2256E-0
	4169126.13 4169125.61	1.56673 1.51864	5.12800 4.80643	6.21758 5.87325	5.06517 4.78129	2.80E-07 2.72E-07	1.15E-06 1.08E-06	5.43E-04 5.13E-04	4.17E-07 3.93E-07	5.4509E-0
	4169140.52	1.34388	3.81236	4.66917	3.85196	2.40E-07	8.57E-07	4.08E-04	3.17E-07	4.0937E-0
	4169140.26	1.32272	3.69172	4.53246	3.73621	2.37E-07	8.30E-07	3.96E-04	3.07E-07	3.9738E-
2062.83	4169163.29	1.24495	3.35835	4.02174	3.38886	2.23E-07	7.55E-07	3.51E-04	2.79E-07	3.5264E-
	4169171.40	1.20938	3.19944	3.81969	3.23608	2.16E-07	7.19E-07	3.34E-04	2.66E-07	3.3493E-
	4169160.15	1.11964	2.72873	3.33563	2.78254	2.00E-07	6.13E-07	2.91E-04	2.29E-07	2.9248E-
	4169145.49 4169145.49	1.14464 1.12543	2.80934 2.72376	3.46427 3.35811	2.85397 2.76553	2.05E-07 2.01E-07	6.31E-07 6.12E-07	3.03E-04 2.93E-04	2.35E-07 2.28E-07	3.0375E- 2.9444E-
	4169132.19	1.13072	2.71740	3.37364	2.74761	2.02E-07	6.11E-07	2.95E-04	2.26E-07	2.9580E-
2206.67	4169126.40	1.12604	2.68375	3.34060	2.70893	2.01E-07	6.03E-07	2.92E-04	2.23E-07	2.9290E-
1466.77	4168373.67	75.22017	3.91858	2.75120	4.02156	1.35E-05	8.81E-07	2.40E-04	3.31E-07	2.5505E-
	4168320.26	53.81275	3.32358	2.39339	3.40879	9.63E-06	7.47E-07	2.09E-04	2.80E-07	2.1977E-
	4168319.55	79.34369	4.07603	3.15303	4.21981	1.42E-05	9.16E-07	2.75E-04	3.47E-07	2.9095E-
	4168212.93	28.44112	2.38316	1.79069	2.44041 2.23566	5.09E-06	5.36E-07	1.56E-04	2.01E-07	1.6228E-
	4168168.24 4168247.96	26.19041 91.37749	2.18353 3.38169	1.66362 2.72719	3.49838	4.69E-06 1.63E-05	4.91E-07 7.60E-07	1.45E-04 2.38E-04	1.84E-07 2.88E-07	1.5071E- 2.5568E-
	4168206.32	57.61665	3.16697	2.69792	3.28249	1.03E-05	7.12E-07	2.36E-04	2.70E-07	2.4701E-
	4168224.10	38.80591	3.41357	3.00836	3.55343	6.94E-06	7.67E-07	2.63E-04	2.92E-07	2.7085E-
	4168186.01	42.39272	3.09569	2.74364	3.21795	7.59E <b>-</b> 06	6.96E-07	2.40E-04	2.65E-07	2.4826E-
	4168110.86	81.21065	2.53073	2.20194	2.61662	1.45E-05	5.69E-07	1.92E-04	2.15E-07	2.0770E-
	4168095.63	94.61411	2.43982	2.12187	2.52121	1.69E-05	5.48E-07	1.85E-04	2.07E-07	2.0308E-
	4168117.46 4168105.78	91.99664 40.51888	2.35489 2.60610	1.91936 2.38542	2.42804 2.70932	1.65E-05 7.25E-06	5.29E-07 5.86E-07	1.68E-04 2.08E-04	2.00E-07 2.23E-07	1.8489E- 2.1648E-
	4168089.54	74.28650	2.21439	1.81829	2.70932	7.25E-06 1.33E-05	4.98E-07	2.08E-04 1.59E-04	2.23E-07 1.88E-07	1.7284E
	4168031.65	12.43239	1.63276	1.29091	1.66944	2.22E-06	3.67E-07	1.13E-04	1.37E-07	1.1552E
1468.87	4168043.84	51.56518	2.00317	1.66034	2.06463	9.23E-06	4.50E-07	1.45E-04	1.70E-07	1.5491E
1469.88	4168026.06	49.92308	1.94646	1.62571	2.00631	8.93E-06	4.37E-07	1.42E-04	1.65E-07	1.5158E
1543.51	4168055.52	89.99579	2.26439	2.00192	2.33927	1.61E-05	5.09E-07	1.75E-04	1.92E-07	1.9171E
	4168041.30	92.37702	2.20323	1.95508	2.27560	1.65E-05	4.95E-07	1.71E-04	1.87E-07	1.8803E-
1543.00		50.01927	2.35825	2.14542	2.44390	8.95E-06	5.30E-07	1.87E-04	2.01E-07	1.9713E-
91543.00 91571.44	4168062.62						4 82E 07	1 50= 04		1 E9EEF
91543.00 91571.44 91452.62	4168062.62 4168100.71 4168892.79	42.76824 80.21075	2.15020 144.69616	1.71950 28.49268	2.21380 71.06640	7.65E-06 1.44E-05	4.83E-07 3.25E-05	1.50E-04 2.49E-03	1.82E-07 5.85E-06	1.5855E-0 2.5422E-0

## **Health Risk Assessment**

## **2030 Emission Estimates**

# **Health Risk Assessment**

**Peak Season 2030 Emissions** 

### **Estimation of On-site Area Emissions During the Peak Season**

Size of area source (accounted for in AERMOD): 37,474.9 sq-meters

<b>Season</b> Peak Season	On-site Activity On-site Equipment	<b>On-site DPM</b> ( <b>tons)</b> 0.01880	tons/year
Total Peak Seasor	n (On-site Equipment)	1.880E-02	tons/year
Average Emission			grams grams/sec grams/m2-sec

**Diesel Vehicle Emissions (Peak Season)** 

**Facility Operations** 

24 hrs/day, 153 days/year (seasonal)

### **Roadway Links Modeled**

	Truck	Average Speed	Emission Factor	Trips per Daily (in	Link Length	Link Length	Ave Emissions Over Link	Ave Emissions	Average Emissions	Emissions for all Vehicles
Link	Туре	(mph)	(g/mi)	and out)	(m)	(mi)	(g/day)	(lbs/day)	(g/sec)	(g/sec)
SLINE2	LHDT1	5 mph	0.057	0.0	603.9	0.38	0.000E+00	0.00E+00	0.000E+00	
	LHDT2	5 mph	0.055	0.0	603.9	0.38	0.000E+00	0.00E+00	0.000E+00	
	MHDT	5 mph	0.006	3.0	603.9	0.38	6.722E-03	1.48E-05	7.780E-08	
	HHDT	5 mph	0.012	17.0	603.9	0.38	7.915E-02	1.74E-04	9.161E-07	
	T7 Ag	5 mph	0.017	11.0	603.9	0.38	7.035E-02	1.55E-04	8.143E-07	1.81E-06
SLINE3	LHDT1	5 mph	0.057	0.0	461	0.29	0.00E+00	0.00E+00	0.00E+00	
	LHDT2	5 mph	0.055	0.0	461	0.29	0.00E+00	0.00E+00	0.00E+00	
	MHDT	5 mph	0.006	3.0	461	0.29	5.13E-03	1.13E-05	5.94E-08	
	HHDT	5 mph	0.012	17.0	461	0.29	6.04E-02	1.33E-04	6.99E-07	
	T7 Ag	5 mph	0.017	11.0	461	0.29	5.37E-02	1.18E-04	6.22E-07	1.38E-06

### **Diesel Vehicle Emissions (Peak Season)**

#### **Diesel truck Idling Emissions**

Onsite Vehicle Travel Segments	Truck Type	DPM Emission Factor (grams/trip)	Number Idling Vehicle Trips/day	Emissions (g/day)	Emissions (lb/day)	Average Emissions (g/sec)	Total Emissions for all Vehicles (g/sec)
SLINE4	LHDT1	0.0011	0.0	0.00E+00	0.00E+00	0.00E+00	
	LHDT2	0.0015	0.0	0.00E+00	0.00E+00	0.00E+00	
	MHDT	0.0002	3.0	5.43E-04	1.20E-06	6.28E-09	
	HHDT	0.0021	17.0	3.60E-02	7.92E-05	4.16E-07	
	T7 Ag	0.0021	11.0	2.33E-02	5.12E-05	2.69E-07	6.92E-07

Project Operations

24 hours/day

Off-site DSL Truck Roadway Emissions (Peak Season)

Segment ID	Description		% total Trips
SLINE1	Road Segment 1 – Offsite Truck Travel		100.0%
		Total	100.0%

Segment ID: SLINE1

Travel Distance: 981.3 meters
Operations 24 hours/day

	Daily Trips	<b>Emission Factor</b>	Travel Distance	<b>Emissions</b>	<b>Emissions</b>
Vehicle Class	(trips/day)	(g/mi)	(mi)	(g/day)	(g/sec)
LHDT1-DSL	0	0.023	0.61	0.00	0.00E+00
LHDT2-DSL	0	0.024	0.61	0.00	0.00E+00
MHDT-DSL	3	0.003	0.61	0.01	6.65E-08
HHDT-DSL	17	0.006	0.61	0.06	7.45E-07
T7 Ag	11	0.010	0.61	0.06	7.48E-07
Total	31	_	_	_	1.56E-06

DPM 2030

# **EMFAC2017** Running Diesel Exhaust Emissions in units of grams/mile

			Emission Factor (g/mi)				
		5 mph	10 mph	25 mph	35 mph		
LHDT1	DSL	0.06	0.04	0.02	0.02		
LHDT2	DSL	0.05	0.04	0.02	0.02		
MHDT	DSL	0.01	0.01	0.00	0.00		
HHDT	DSL	0.01	0.01	0.01	0.01		
T7 Ag	DSL	0.02	0.01	0.01	0.01		

# Idling Emissions for Trucks (Emission Factors from CalEEMod\*) in units of grams/trip

	Vehicle	
Vehicle	Speed	DPM
Class	(mph)	(grams/trip)
LHDT1	Idle	0.001095
LHDT2	ldle	0.001531
MHDT	ldle	0.000181
HHDT	ldle	0.002115
T7 Ag	Idle	0.002115

<sup>\*</sup>CalEEMod Version 2020.4.0

 
 Maximum DPM (ug/m3)
 UTM

 X
 Y

 2.3986E-02
 691511.55
 4169004.64

 1.5898E-02
 691506.70
 4168892.79

Annual Average Total DPM Emission Rate - Off-site Road Segment (grams/sec):
Annual Average Total DPM Emission Rate - On-site-Road Segment 1 (grams/sec):
Annual Average Total DPM Emission Rate - On-site-Road Segment 2 (grams/sec):
Annual Average Total DPM Emission Rate - On-site Truck Idle (grams/sec):

1.56E-06 1.81E-06 5.43E-04 6.92E-07

	90		(5	,-		***					
		Unit	Unit	Unit	Unit			Onsite-Road	Onsite-Road	On-site Truck	
		Emissions	Emissions	Emissions	Emissions		Offsite	Segment 1	Segment 2	Idle	
		VALUES	VALUES	VALUES	VALUES		Annual DPM	Annual DPM	Annual DPM	Annual DPM	
		AVERAGED	AVERAGED	AVERAGED	AVERAGED		Exhaust	Exhaust	Exhaust	Exhaust	Total
		AVEIVAGED			AVEIVAGED						lotai
			On-site Truck	On-site Truck			w/Actual	w/Actual	w/Actual	w/Actual	
		Offsite Truck	Travel -	Travel -	On-site Truck		Emissions	Emissions	Emissions	Emissions	DPM
X	Υ	Travel	Segment 1	Segment 2	ldle		(ug/m3)	(ug/m3)	(ug/m3)	(ug/m3)	(ug/m3)
691440.11	4168757.21	53.66444	12.48249	6.74768	12.05051		8.37E-05	2.26E-05	3.66E-03	8.34E-06	3.7764E-03
691441.12	4168740.17	54.32980	11.52916	6.40725	11.18675		8.47E-05	2.08E-05	3.48E-03	7.74E-06	3.5904E-03
691393.51	4168741.18	28.25195	8.51691	5.16869	8.43857		4.41E-05	1.54E-05	2.80E-03	5.84E-06	2.8702E-03
691554.37	4168769.24	38.34351	39.26007	14.58564	39.53836		5.98E-05	7.10E-05	7.92E-03	2.73E-05	8.0735E-03
691400.53	4168760.72	30.34146	9.64259	5.64489	9.47646		4.73E-05	1.74E-05	3.06E-03	6.55E-06	3.1347E-03
691530.82	4168750.20	60.31925	26.11319	11.12960	25.88586		9.41E-05	4.72E-05	6.04E-03	1.79E-05	6.1990E-03
691530.31	4168737.17	62.29774	23.42469	10.44974	23.50427		9.72E-05	4.24E-05	5.67E-03	1.63E-05	5.8266E-03
691538.83	4168689.06	56.44274	17.98067	8.97340	18.55927		8.80E-05	3.25E-05	4.87E-03	1.28E-05	5.0031E-03
691565.89	4168677.03	37.76047	19.89184	10.12985	20.48255		5.89E-05	3.60E-05	5.50E-03	1.42E-05	5.6063E-03
691454.65	4168675.53	69.89826	9.29499	5.57452	9.16801		1.09E-04	1.68E-05	3.03E-03	6.34E-06	3.1573E-03
691461.06	4168623.27	78.28591	7.79324	4.91443	7.88763		1.22E-04	1.41E-05	2.67E-03	5.46E-06	2.8086E-03
691421.97	4168620.26	38.24784	6.22942	4.19457	6.27747		5.97E-05	1.13E-05	2.28E-03	4.34E-06	2.3516E-03
691549.25	4168596.21	52.11165	11.40742	6.74849	11.82001		8.13E-05	2.06E-05	3.66E-03	8.18E-06	3.7723E-03
691568.30	4168594.21	39.80211	12.20102	7.43694	12.63628		6.21E-05	2.21E-05	4.04E-03	8.74E-06	4.1288E-03
691556.77	4168514.03	48.86024	8.09761	5.42105	8.40612		7.62E-05	1.46E-05	2.94E-03	5.81E-06	3.0386E-03
691511.55	4169004.64	7.30561	113.31047	43.69931	79.18092		1.14E-05	2.05E-04	2.37E-02	5.48E-05	2.3986E-02
691503.45	4169016.57	6.72656	91.34407	39.01053	64.39784		1.05E-05	1.65E-04	2.12E-02	4.45E-05	2.1390E-02
691425.07	4169063.43	5.32936	42.58665	23.82643	34.91513		8.31E-06	7.70E-05	1.29E-02	2.42E-05	1.3040E-02
691327.52	4169024.66	8.31911	39.21223	17.94872	36.73941		1.30E-05	7.09E-05	9.74E-03	2.54E-05	9.8497E-03
691447.65	4169079.61	4.58193	35.69975	21.95628	28.70481		7.15E-06	6.46E-05	1.19E-02	1.99E-05	1.2007E-02
691495.78	4169070.67	4.48762	38.63453	24.37207	29.97609		7.00E-06	6.99E-05	1.32E-02	2.07E-05	1.3324E-02
691510.69	4169078.34	4.15852	33.80486	22.81231	26.55134		6.49E-06	6.11E-05	1.24E-02	1.84E-05	1.2466E-02
691548.18	4169071.09	3.93337	34.78006	24.13675	26.48793		6.13E-06	6.29E-05	1.31E-02	1.83E-05	1.3186E-02
691583.54	4169054.48	3.94720	40.33890	27.92704	29.08731		6.16E-06	7.29E-05	1.52E-02	2.01E-05	1.5255E-02
691596.74	4169086.86	3.24662	23.90460	19.60491	19.59709		5.06E-06	4.32E-05	1.06E-02	1.36E-05	1.0701E-02
691498.39	4169122.01	3.34401	20.51570	15.80307	17.43456		5.22E-06	3.71E-05	8.58E-03	1.21E-05	8.6304E-03
691511.79	4169116.58	3.37367	21.28115	16.40199	17.91762		5.26E-06	3.85E-05	8.90E-03	1.24E-05	8.9572E-03
691612.82	4169124.18	2.67806	15.29487	13.89908	13.50602		4.18E-06	2.77E-05	7.54E-03	9.34E-06	7.5839E-03
691615.71	4169140.84	2.49671	13.12795	12.18443	11.83291		3.89E-06	2.37E-05	6.61E-03	8.18E-06	6.6481E-03
691639.97	4169187.55	2.04573	8.79023	8.59724	8.23173		3.19E-06	1.59E-05	4.67E-03	5.69E-06	4.6903E-03
691626.94	4169196.60	2.02327	8.56921	8.28247	8.06318		3.16E-06	1.55E-05	4.49E-03	5.58E-06	4.5190E-03
691546.55	4169198.77	2.28734	9.93512	8.93617	9.19543		3.57E-06	1.80E-05	4.85E-03	6.36E-06	4.8774E-03
691517.95	4169134.68	3.06841	17.52382	14.15630	15.13886		4.79E-06	3.17E-05	7.68E-03	1.05E-05	7.7293E-03
691549.81	4169125.63	3.01125	17.91534	14.76188	15.49869		4.70E-06	3.24E-05	8.01E-03	1.07E-05	8.0588E-03
691552.35	4169135.05	2.87906	16.27397	13.68256	14.28030		4.49E-06	2.94E-05	7.43E-03	9.88E-06	7.4690E-03
691550.17	4169157.13	2.64775	13.47446	11.67370	12.11002		4.13E-06	2.44E-05	6.34E-03	8.38E-06	6.3719E-03
691628.49	4169277.05	1.61237	5.53016	5.43623	5.35595		2.51E-06	1.00E-05	2.95E-03	3.70E-06	2.9663E-03
691631.99	4169255.00	1.69794	6.11975	6.01252	5.89338		2.65E-06	1.11E-05	3.26E-03	4.08E-06	3.2807E-03
691668.08	4169234.45	1.71465	6.27554	6.40238	6.02558		2.67E-06	1.13E-05	3.47E-03	4.17E-06	3.4926E-03
691704.66	4169220.42	1.70944	6.14438	6.55964	5.91268		2.67E-06	1.11E-05	3.56E-03	4.09E-06	3.5776E-03
691719.20	4169208.89	1.72890	6.27410	6.80981	6.04702		2.70E-06	1.13E-05	3.70E-03	4.18E-06	3.7138E-03
691698.15	4169165.29	2.01542	8.48203	9.05131	7.98573		3.14E-06	1.53E-05	4.91E-03	5.52E-06	4.9360E-03
691800.39	4169158.77	1.75960	6.57053	7.57478	6.34934		2.74E-06	1.19E-05	4.11E-03	4.39E-06	4.1297E-03
691785.85	4169172.81	1.72957	6.40584	7.24684	6.17694		2.70E-06	1.16E-05	3.93E-03	4.27E-06	3.9513E-03
691882.58	4169138.73	1.65165	5.75672	6.83671	5.61602		2.58E-06	1.04E-05	3.71E-03	3.88E-06	3.7270E-03
691909.14	4169134.22	1.60880	5.45218	6.53183	5.35131		2.51E-06	9.86E-06	3.54E-03	3.70E-06	3.5608E-03
691588.80	4169332.77	1.47725	4.53174	4.39708	4.41980		2.30E-06	8.19E-06	2.39E-03	3.06E-06	2.3998E-03
691574.65	4169379.94	1.33541	3.77853	3.67583	3.70257		2.08E-06	6.83E-06	1.99E-03	2.56E-06	2.0063E-03
691940.90	4169126.13	1.56673	5.12800	6.21758	5.06517		2.44E-06	9.27E-06	3.37E-03	3.50E-06	3.3894E-03
691964.45	4169125.61	1.51864	4.80643	5.87325	4.78129		2.37E-06	8.69E-06	3.19E-03	3.31E-06	3.2017E-03
692035.62	4169140.52	1.34388	3.81236	4.66917	3.85196		2.10E-06	6.89E-06	2.53E-03	2.66E-06	2.5455E-03
692048.97	4169140.26	1.32272	3.69172	4.53246	3.73621		2.06E-06	6.68E-06	2.46E-03	2.58E-06	2.4710E-03
692062.83	4169163.29	1.24495	3.35835	4.02174	3.38886		1.94E-06	6.07E-06	2.18E-03	2.34E-06	2.1929E-03
692075.66	4169171.40	1.20938	3.19944	3.81969	3.23608		1.89E-06	5.79E-06	2.07E-03	2.24E-06	2.0828E-03
692162.26	4169160.15	1.11964	2.72873	3.33563	2.78254		1.75E-06	4.93E-06	1.81E-03	1.92E-06	1.8188E-03
692164.36	4169145.49	1.14464	2.80934	3.46427	2.85397		1.79E-06	5.08E-06	1.88E-03	1.97E-06	1.8888E-03
692179.53	4169145.49	1.12543	2.72376	3.35811	2.76553		1.76E-06	4.93E-06	1.82E-03	1.91E-06	1.8310E-03
692194.88	4169132.19	1.13072	2.71740	3.37364	2.74761		1.76E-06	4.91E-06	1.83E-03	1.90E-06	1.8394E-03
692206.67	4169126.40	1.12604	2.68375	3.34060	2.70893		1.76E-06	4.85E-06	1.81E-03	1.87E-06	1.8214E-03
	4168373.67										
691466.77		75.22017	3.91858	2.75120	4.02156		1.17E-04	7.09E-06	1.49E-03	2.78E-06	1.6202E-03
691453.41	4168320.26	53.81275	3.32358	2.39339	3.40879		8.39E-05	6.01E-06	1.30E-03	2.36E-06	1.3911E-03
691537.75	4168319.55	79.34369	4.07603	3.15303	4.21981		1.24E-04	7.37E-06	1.71E-03	2.92E-06	1.8451E-03
691409.97	4168212.93	28.44112	2.38316	1.79069	2.44041		4.44E-05	4.31E-06	9.72E-04	1.69E-06	1.0221E-03
691405.40	4168168.24	26.19041	2.18353	1.66362	2.23566		4.08E-05	3.95E-06	9.03E-04	1.55E-06	9.4915E-04
691535.39	4168247.96	91.37749	3.38169	2.72719	3.49838		1.43E-04	6.11E-06	1.48E-03	2.42E-06	1.6310E-03
691558.74	4168206.32	57.61665	3.16697	2.69792	3.28249		8.99E-05	5.73E-06	1.46E-03	2.27E-06	1.5620E-03
691586.67	4168224.10	38.80591	3.41357	3.00836	3.55343		6.05E-05	6.17E-06	1.63E-03	2.46E-06	1.7017E-03
691580.58	4168186.01	42.39272	3.09569	2.74364	3.21795		6.61E-05	5.60E-06	1.49E-03	2.23E-06	1.5629E-03
691545.54	4168110.86	81.21065	2.53073	2.20194	2.61662		1.27E-04	4.58E-06	1.19E-03	1.81E-06	1.3280E-03
											1.3052E-03
691540.46	4168095.63	94.61411	2.43982	2.12187	2.52121		1.48E-04	4.41E-06	1.15E-03	1.74E-06	
691486.13	4168117.46	91.99664	2.35489	1.91936	2.42804		1.43E-04	4.26E-06	1.04E-03	1.68E-06	1.1910E-03
691586.16	4168105.78	40.51888	2.60610	2.38542	2.70932		6.32E-05	4.71E-06	1.29E-03	1.87E-06	1.3643E-03
691480.55	4168089.54	74.28650	2.21439	1.81829	2.28283		1.16E-04	4.00E-06	9.87E-04	1.58E-06	1.1082E-03
691368.84	4168031.65	12.43239	1.63276	1.29091	1.66944		1.94E-05	2.95E-06	7.01E-04	1.15E-06	7.2405E-04
691468.87	4168043.84	51.56518	2.00317	1.66034	2.06463		8.04E-05	3.62E-06	9.01E-04	1.43E-06	9.8650E-04
691469.88	4168026.06	49.92308	1.94646	1.62571	2.00631		7.79E-05	3.52E-06	8.82E-04	1.39E-06	9.6501E-04
691543.51	4168055.52	89.99579	2.26439	2.00192	2.33927		1.40E-04	4.09E-06	1.09E-03	1.62E-06	1.2325E-03
691543.00	4168041.30	92.37702	2.20323	1.95508	2.27560		1.44E-04	3.98E-06	1.06E-03	1.57E-06	1.2106E-03
691571.44	4168062.62	50.01927	2.35825	2.14542	2.44390		7.80E-05	4.26E-06	1.16E-03	1.69E-06	1.2482E-03
691452.62	4168100.71	42.76824	2.15020	1.71950	2.21380		6.67E-05	3.89E-06	9.33E-04	1.53E-06	1.0053E-03
691506.70	4168892.79	80.21075	144.69616	28.49268	71.06640		1.25E-04	2.62E-04	1.55E-02	4.92E-05	1.5898E-02
CONCUNIT ug	/m^3										
DEPUNIT g/m/											

## **Health Risk Assessment**

## **Off Season 2030 Emissions**

### **Estimation of On-site Area Emissions During the Off Season**

Size of area source (accounted for in AERMOD): 37,474.9 sq-meters

Season	On-site Activity	On-site DPM (tons)			
Off-Season	On-site Equipment*	0.0030286	tons/year		
Total Off-Season (On  Average Emission	-site Equipment)	3.029E-03 tons/year 2.750E+03 grams			
Average Emission		8.720E-05	grams/sec grams/m2-sec		

<sup>\*</sup> Multiplied CalEEMod output by 1/7 to account for reduced use during off season (1 day a month to 1 day a week).

**Diesel Vehicle Emissions (Off Season)** 

### **Roadway Links Modeled**

Link	Truck Type	Average Speed (mph)	Emission Factor (g/mi)	Trips per Daily (in and out)	Link Length (m)	Link Length (mi)	Ave Emissions Over Link (g/day)	Ave Emissions (lbs/day)	Average Emissions (g/sec)	Emissions for all Vehicles (g/sec)
SLINE2	LHDT1	5 mph	0.057	0.0	603.9	0.38	0.000E+00	0.00E+00	0.000E+00	(0)
	LHDT2	5 mph	0.055	0.0	603.9	0.38	0.000E+00	0.00E+00	0.000E+00	
	MHDT	5 mph	0.006	1.0	603.9	0.38	2.241E-03	4.94E-06	2.593E-08	
	HHDT	5 mph	0.012	2.0	603.9	0.38	9.312E-03	2.05E-05	1.078E-07	
	T7 Ag	5 mph	0.017	1.0	603.9	0.38	6.396E-03	1.41E-05	7.403E-08	2.08E-07
SLINE3	LHDT1	5 mph	0.057	0.0	461	0.29	0.00E+00	0.00E+00	0.00E+00	
	LHDT2	5 mph	0.055	0.0	461	0.29	0.00E+00	0.00E+00	0.00E+00	
	MHDT	5 mph	0.006	1.0	461	0.29	1.71E-03	3.77E-06	1.98E-08	
	HHDT	5 mph	0.012	2.0	461	0.29	7.11E-03	1.57E-05	8.23E-08	
	T7 Ag	5 mph	0.017	1.0	461	0.29	4.88E-03	1.08E-05	5.65E-08	1.59E-07

### **Diesel Vehicle Emissions (Off Season)**

#### **Diesel truck Idling Emissions**

Onsite Vehicle Travel Segments	Truck Type	DPM Emission Factor (grams/trip)	Number Idling Vehicle Trips/day	Emissions (g/day)	Emissions (lb/day)	Average Emissions (g/sec)	Total Emissions for all Vehicles (g/sec)
SLINE4	LHDT1	0.0011	0.0	0.00E+00	0.00E+00	0.00E+00	
	LHDT2	0.0015	0.0	0.00E+00	0.00E+00	0.00E+00	
	MHDT	0.0002	1.0	1.81E-04	3.99E-07	2.09E-09	
	HHDT	0.0021	2.0	4.23E-03	9.32E-06	4.90E-08	
	T7 Ag	0.0021	1.0	2.12E-03	4.66E-06	2.45E-08	7.55E-08

#### Off-site DSL Truck Roadway Emissions (Off Season)

Segment ID	Description		% total Trips
SLINE1	Road Segment 1 – Offsite Truck Travel		100.0%
		Total	100.0%

Segment ID: SLINE1

Travel Distance: 981.3 meters
Operations 24 hours/day

	Daily Trips	<b>Emission Factor</b>	Travel Distance	<b>Emissions</b>	<b>Emissions</b>
Vehicle Class	(trips/day)	(g/mi)	(mi)	(g/day)	(g/sec)
LHDT1-DSL	0	0.023	0.61	0.00	0.00E+00
LHDT2-DSL	0	0.024	0.61	0.00	0.00E+00
MHDT-DSL	1	0.003	0.61	0.00	2.22E-08
HHDT-DSL	2	0.006	0.61	0.01	8.77E-08
T7 Ag	1	0.010	0.61	0.01	6.80E-08
Total	4	_	_	_	1.78E-07

DPM 2030

# **EMFAC2017** Running Diesel Exhaust Emissions in units of grams/mile

			Emission Factor (g/mi)						
		5 mph	10 mph	25 mph	35 mph				
LHDT1	DSL	0.0570	0.0438	0.0225	0.0171				
LHDT2	DSL	0.0548	0.0442	0.0241	0.0187				
MHDT	DSL	0.0060	0.0053	0.0031	0.0041				
HHDT	DSL	0.0124	0.0107	0.0062	0.0083				
T7 Ag	DSL	0.0170	0.0150	0.0096	0.0127				

# Idling Emissions for Trucks (Emission Factors from CalEEMod\*) in units of grams/trip

	Vehicle	
Vehicle	Speed	DPM
Class	(mph)	(grams/trip)
LHDT1	Idle	0.001095
LHDT2	ldle	0.001531
MHDT	ldle	0.000181
HHDT	ldle	0.002115
T7 Ag	ldle	0.002115

<sup>\*</sup>CalEEMod Version 2020.4.0

Maximum
DPM
(ug/m3)
3.8483E-03 69
2.5388E-03 69

X Y 691511.55 4169004.64 691506.70 4168892.79

Annual Average Total DPM Emission Rate - Off-site Road Segment (grams/sec):
Annual Average Total DPM Emission Rate - On-site-Road Segment 1 (grams/sec):
Annual Average Total DPM Emission Rate - On-site-Road Segment 2 (grams/sec):
Annual Average Total DPM Emission Rate - On-site Truck Idle (grams/sec):

1.78E-07 2.08E-07 8.74E-05 7.55E-08

		Unit Emissions	Unit Emissions	Unit Emissions	Unit Emissions	0	ffsite	Onsite-Road Segment 1	Onsite-Road Segment 2	On-site Truck Idle	
		VALUES	VALUES	VALUES	VALUES	Annı	ıal DPM	Annual DPM	Annual DPM	Annual DPM	
		AVERAGED	AVERAGED	AVERAGED	AVERAGED		haust	Exhaust	Exhaust	Exhaust	Total
		Offoito Truck	On-site Truck Travel -	On-site Truck	On site Truck		Actual issions	w/Actual Emissions	w/Actual Emissions	w/Actua <b>l</b> Emissions	DPM
X	Υ	Offsite Truck Travel	Segment 1	Travel - Segment 2	On-site Truck Idle		g/m3)	(ug/m3)	(ug/m3)	(ug/m3)	(ug/m3)
91440.11	4168757.21	53.66444	12.48249	6.74768	12.05051		4E-06	2.59E-06	5.89E-04	9.10E-07	6.0251E-0
91441.12	4168740.17	54.32980	11.52916	6.40725	11.18675		6E-06	2.40E-06	5.60E-04	8.45E-07	5.7263E-
91393.51	4168741.18	28.25195	8.51691	5.16869	8.43857		2E-06	1.77E-06	4.52E-04	6.37E-07	4.5896E-
91554.37 91400.53	4168769.24 4168760.72	38.34351 30.34146	39.26007 9.64259	14.58564 5.64489	39.53836 9.47646		2E-06 0E-06	8.16E-06 2.00E-06	1.27E-03 4.93E-04	2.99E-06 7.16E-07	1.2921E- 5.0124E-
91530.82	4168750.20	60.31925	26.11319	11.12960	25.88586		7E-05	5.42E-06	9.72E-04	1.96E-06	9.9037E-
91530.31	4168737.17	62.29774	23.42469	10.44974	23.50427		1E-05	4.87E-06	9.13E-04	1.78E-06	9.3059E-
91538.83	4168689.06	56.44274	17.98067	8.97340	18.55927		0E-05	3.74E-06	7.84E-04	1.40E-06	7.9908E-
91565.89	4168677.03	37.76047	19.89184	10.12985	20.48255		1E-06	4.13E-06	8.85E-04	1.55E-06	8.9732E-
91454.65 91461.06	4168675.53 4168623.27	69.89826 78.28591	9.29499 7.79324	5.57452 4.91443	9.16801 7.88763		4E-05 9E-05	1.93E-06 1.62E-06	4.87E-04 4.29E-04	6.92E-07 5.96E-07	5.0204E- 4.4545E-
91421.97	4168620.26	38.24784	6.22942	4.19457	6.27747		0E-06	1.29E-06	3.66E-04	4.74E-07	3.7500E-
91549.25	4168596.21	52.11165	11.40742	6.74849	11.82001		7E-06	2.37E-06	5.90E-04	8.93E-07	6.0207E-
91568.30	4168594.21	39.80211	12.20102	7.43694	12.63628		8E-06	2.53E-06	6.50E-04	9.54E-07	6.6025E-
91556.77	4168514.03	48.86024	8.09761	5.42105	8.40612		9E-06	1.68E-06	4.74E-04	6.35E-07	4.8458E-
91511.55 91503.45	4169004.64 4169016.57	7.30561 6.72656	113.31047 91.34407	43.69931 39.01053	79.18092 64.39784		0E-06 0E-06	2.35E-05 1.90E-05	3.82E-03 3.41E-03	5.98E-06 4.86E-06	3.8483E- 3.4329E-
91425.07	4169063.43	5.32936	42.58665	23.82643	34.91513		8E-07	8.85E-06	2.08E-03	2.64E-06	2.0939E-
91327.52	4169024.66	8.31911	39.21223	17.94872	36.73941		8E-06	8.15E-06	1.57E-03	2.78E-06	1.5804E-
91447.65	4169079.61	4.58193	35.69975	21.95628	28.70481	8.1	5E-07	7.42E-06	1.92E-03	2.17E-06	1.9285E-
91495.78	4169070.67	4.48762	38.63453	24.37207	29.97609		8E-07	8.03E-06	2.13E-03	2.26E-06	2.1402E-
91510.69	4169078.34	4.15852	33.80486	22.81231	26.55134		9E-07	7.02E-06	1.99E-03	2.01E-06	2.0026E-
91548.18 91583.54	4169071.09 4169054.48	3.93337 3.94720	34.78006 40.33890	24.13675 27.92704	26.48793 29.08731		9E-07 2E-07	7.23E-06 8.38E-06	2.11E-03 2.44E-03	2.00E-06 2.20E-06	2.1185E- 2.4509E-
91596.74	4169086.86	3.24662	23.90460	19.60491	19.59709		7E-07	4.97E-06	1.71E-03	1.48E-06	1.7197E-
91498.39	4169122.01	3.34401	20.51570	15.80307	17.43456		5E-07	4.26E-06	1.38E-03	1.32E-06	1.3867E-
91511.79	4169116.58	3.37367	21.28115	16.40199	17.91762		0E-07	4.42E-06	1.43E-03	1.35E-06	1.4392E-
91612.82	4169124.18	2.67806	15.29487	13.89908	13.50602		6E-07	3.18E-06	1.21E-03	1.02E-06	1.2189E-
91615.71 91639.97	4169140.84 4169187.55	2.49671 2.04573	13.12795 8.79023	12.18443 8.59724	11.83291 8.23173		4E-07 4E-07	2.73E-06 1.83E-06	1.06E-03 7.51E-04	8.94E-07 6.22E-07	1.0685E- 7.5386E-
91626.94	4169196.60	2.02327	8.56921	8.28247	8.06318		0E-07	1.78E-06	7.31E-04 7.24E-04	6.09E-07	7.2629E-
91546.55	4169198.77	2.28734	9.93512	8.93617	9.19543		7E-07	2.06E-06	7.81E-04	6.95E-07	7.8382E
91517.95	4169134.68	3.06841	17.52382	14.15630	15.13886		6E-07	3.64E-06	1.24E-03	1.14E-06	1.2420E-
91549.81	4169125.63	3.01125	17.91534	14.76188	15.49869		5E-07	3.72E-06	1.29E-03	1.17E-06	1.2950E-
91552.35	4169135.05	2.87906	16.27397	13.68256	14.28030		2E-07	3.38E-06	1.20E-03	1.08E-06	1.2003E-
91550.17 91628.49	4169157.13 4169277.05	2.64775 1.61237	13.47446 5.53016	11.67370 5.43623	12.11002 5.35595		1E-07 7E-07	2.80E-06 1.15E-06	1.02E-03 4.75E-04	9.15E-07 4.05E-07	1.0240E- 4.7674E-
91631.99	4169255.00	1.69794	6.11975	6.01252	5.89338		2E-07	1.27E-06	5.25E-04	4.45E-07	5.2726E-
91668.08	4169234.45	1.71465	6.27554	6.40238	6.02558		5E-07	1.30E-06	5.59E-04	4.55E-07	5.6137E-
91704.66	4169220.42	1.70944	6.14438	6.55964	5.91268		4E-07	1.28E-06	5.73E-04	4.47E-07	5.7507E-
91719.20	4169208.89	1.72890	6.27410	6.80981	6.04702		7E-07	1.30E-06	5.95E-04	4.57E-07	5.9696E-
91698.15	4169165.29	2.01542	8.48203	9.05131	7.98573		8E-07	1.76E-06	7.91E-04	6.03E-07	7.9343E-
91800.39 91785.85	4169158.77 4169172.81	1.75960 1.72957	6.57053 6.40584	7.57478 7.24684	6.34934 6.17694		3E-07 8E-07	1.36E-06 1.33E-06	6.62E-04 6.33E-04	4.80E-07 4.67E-07	6.6388E- 6.3518E-
91882.58	4169138.73	1.65165	5.75672	6.83671	5.61602		4E-07	1.20E-06	5.97E-04	4.24E-07	5.9916E-
91909.14	4169134.22	1.60880	5.45218	6.53183	5.35131		6E-07	1.13E-06	5.71E-04	4.04E-07	5.7244E-
91588.80	4169332.77	1.47725	4.53174	4.39708	4.41980		3E-07	9.41E-07	3.84E-04	3.34E-07	3.8566E-
91574.65	4169379.94	1.33541	3.77853	3.67583	3.70257		7E-07	7.85E-07	3.21E-04	2.80E-07	3.2242E-
91940.90 91964.45	4169126.13 4169125.61	1.56673 1.51864	5.12800 4.80643	6.21758 5.87325	5.06517 4.78129		9E-07 0E-07	1.07E-06 9.98E-07	5.43E-04 5.13E-04	3.83E-07 3.61E-07	5.4489E- 5.1471E-
92035.62	4169140.52	1.34388	3.81236	4.66917	3.85196		9E-07	7.92E-07	4.08E-04	2.91E-07	4.0921E-
92048.97	4169140.26	1.32272	3.69172	4.53246	3.73621		5E-07	7.67E-07	3.96E-04	2.82E-07	3.9723E-
92062.83	4169163.29	1.24495	3.35835	4.02174	3.38886	2.2	1E-07	6.98E-07	3.51E-04	2.56E-07	3.5251E-
92075.66	4169171.40	1.20938	3.19944	3.81969	3.23608		5E-07	6.65E-07	3.34E-04	2.44E-07	3.3481E-
92162.26	4169160.15	1.11964	2.72873	3.33563	2.78254		9E-07	5.67E-07	2.91E-04	2.10E-07	2.9237E-
92164.36 92179.53	4169145.49 4169145.49	1.14464 1.12543	2.80934 2.72376	3.46427 3.35811	2.85397 2.76553		4E-07 0E-07	5.84E-07 5.66E-07	3.03E-04 2.93E-04	2.16E-07 2.09E-07	3.0364E- 2.9433E-
92194.88	4169132.19	1.13072	2.71740	3.37364	2.74761		1E-07	5.65E-07	2.95E-04	2.08E-07	2.9569E
92206.67	4169126.40	1.12604	2.68375	3.34060	2.70893		0E-07	5.58E-07	2.92E-04	2.05E-07	2.9279E
91466.77	4168373.67	75.22017	3.91858	2.75120	4.02156		4E-05	8.14E-07	2.40E-04	3.04E-07	2.5483E
91453.41	4168320.26	53.81275	3.32358	2.39339	3.40879		7E-06	6.90E-07	2.09E-04	2.57E-07	2.1960E
91537.75	4168319.55	79.34369 28.44112	4.07603	3.15303	4.21981		1E-05	8.47E-07	2.75E-04	3.19E-07	2.9072E 1.6217E
91409.97 91405.40	4168212.93 4168168.24	26.19041	2.38316 2.18353	1.79069 1.66362	2.44041 2.23566		6E-06 6E-06	4.95E-07 4.54E-07	1.56E-04 1.45E-04	1.84E-07 1.69E-07	1.5061E
91535.39	4168247.96	91.37749	3.38169	2.72719	3.49838		2E-05	7.03E-07	2.38E-04	2.64E-07	2.5546E
91558.74	4168206.32	57.61665	3.16697	2.69792	3.28249		2E-05	6.58E-07	2.36E-04	2.48E-07	2.4684E
91586.67	4168224.10	38.80591	3.41357	3.00836	3.55343		0E-06	7.09E-07	2.63E-04	2.68E-07	2.7068E
91580.58	4168186.01	42.39272	3.09569	2.74364	3.21795		4E-06	6.43E-07	2.40E-04	2.43E-07	2.4811E
91545.54 91540.46	4168110.86 4168095.63	81.21065 94.61411	2.53073 2.43982	2.20194 2.12187	2.61662 2.52121		4E-05 8E-05	5.26E-07 5.07E-07	1.92E-04 1.85E-04	1.98E-07 1.90E-07	2.0752E- 2.0289E-
91486.13	4168117.46	91.99664	2.45962	1.91936	2.42804		4E-05	4.89E-07	1.68E-04	1.83E-07	1.8470E
91586.16	4168105.78	40.51888	2.60610	2.38542	2.70932		1E-06	5.41E-07	2.08E-04	2.05E-07	2.1634E
91480.55	4168089.54	74.28650	2.21439	1.81829	2.28283	1.3	2E-05	4.60E-07	1.59E-04	1.72E-07	1.7269E
91368.84	4168031.65	12.43239	1.63276	1.29091	1.66944		1E-06	3.39E-07	1.13E-04	1.26E-07	1.1545E
91468.87	4168043.84	51.56518	2.00317	1.66034	2.06463		7E-06	4.16E-07	1.45E-04	1.56E-07	1.5479E
91469.88	4168026.06	49.92308	1.94646	1.62571	2.00631		8E-06	4.04E-07	1.42E-04	1.52E-07	1.5145E
91543.51 91543.00	4168055.52 4168041.30	89.99579 92.37702	2.26439 2.20323	2.00192 1.95508	2.33927 2.27560		0E-05 4E-05	4.70E-07 4.58E-07	1.75E-04 1.71E-04	1.77E-07 1.72E-07	1.9154E 1.8785E
91571.44	4168062.62	50.01927	2.35825	2.14542	2.44390		9E-06	4.90E-07	1.71E-04 1.87E-04	1.72E-07 1.85E-07	1.0705E
91452.62	4168100.71	42.76824	2.15020	1.71950	2.21380		1E-06	4.47E-07	1.50E-04	1.67E-07	1.5843E
91506.70	4168892.79	80.21075	144.69616	28.49268	71.06640		3E-05	3.01E-05	2.49E-03	5.37E-06	2.5388E
NCUNIT ug											

## **Health Risk Assessment**

## **2040 Emission Estimates**

# **Health Risk Assessment**

**Peak Season 2040 Emissions** 

#### **Estimation of On-site Area Emissions During the Peak Season**

Size of area source (accounted for in AERMOD): 37,474.9 sq-meters

<b>Season</b> Peak Season	On-site Activity On-site Equipment	On-site DPM (tons) 0.01880	tons/year
Total Peak Seasor	(On-site Equipment + Dust)	1.880E-02	tons/year
Average Emission			grams grams/sec grams/m2-sec

**Diesel Vehicle Emissions (Peak Season)** 

**Facility Operations** 

24 hrs/day, 153 days/year (seasonal)

#### **Roadway Links Modeled**

	Truck	Average Speed	Emission Factor	Trips per Daily (in	Link Length	Link Length	Ave Emissions Over Link	Ave Emissions	Average Emissions	Emissions for all Vehicles
Link	Type	(mph)	(g/mi)	and out)	(m)	(mi)	(g/day)	(lbs/day)	(g/sec)	(g/sec)
SLINE2	LHDT1	5 mph	0.024	0.0	603.9	0.38	0.000E+00	0.00E+00	0.000E+00	
	LHDT2	5 mph	0.038	0.0	603.9	0.38	0.000E+00	0.00E+00	0.000E+00	
	MHDT	5 mph	0.005	3.0	603.9	0.38	5.765E-03	1.27E-05	6.672E-08	
	HHDT	5 mph	0.011	17.0	603.9	0.38	6.882E-02	1.52E-04	7.965E-07	
	T7 Ag	5 mph	0.019	11.0	603.9	0.38	7.875E-02	1.73E-04	9.115E-07	1.77E-06
SLINE3	LHDT1	5 mph	0.024	0.0	461	0.29	0.00E+00	0.00E+00	0.00E+00	
	LHDT2	5 mph	0.038	0.0	461	0.29	0.00E+00	0.00E+00	0.00E+00	
	MHDT	5 mph	0.005	3.0	461	0.29	4.40E-03	9.69E-06	5.09E-08	
	HHDT	5 mph	0.011	17.0	461	0.29	5.25E-02	1.16E-04	6.08E-07	
	T7 Ag	5 mph	0.019	11.0	461	0.29	6.01E-02	1.32E-04	6.96E-07	1.35E-06

#### **Diesel Vehicle Emissions (Peak Season)**

#### **Diesel truck Idling Emissions**

Onsite Vehicle Travel Segments	Truck Type	DPM Emission Factor (grams/trip)	Number Idling Vehicle Trips/day	Emissions (g/day)	Emissions (lb/day)	Average Emissions (g/sec)	Total Emissions for all Vehicles (g/sec)
SLINE4	LHDT1	0.0011	0.0	0.00E+00	0.00E+00	0.00E+00	
	LHDT2	0.0015	0.0	0.00E+00	0.00E+00	0.00E+00	
	MHDT	0.0005	3.0	1.37E-03	3.01E-06	1.58E-08	
	HHDT	0.0025	17.0	4.27E-02	9.40E-05	4.94E-07	
	T7 Ag	0.0025	11.0	2.76E-02	6.08E-05	3.20E-07	8.29E-07

Project Operations

24 hours/day

Off-site DSL Truck Roadway Emissions (Peak Season)

Segment ID	Description		% total Trips
SLINE1	Road Segment 1 – Offsite Truck Travel		100.0%
		Total	100.0%

Segment ID: SLINE1

Travel Distance: 981.3 meters
Operations 24 hours/day

	Daily Trips	<b>Emission Factor</b>	<b>Travel Distance</b>	<b>Emissions</b>	<b>Emissions</b>
Vehicle Class	(trips/day)	(g/mi)	(mi)	(g/day)	(g/sec)
LHDT1-DSL	0	0.012	0.61	0.00	0.00E+00
LHDT2-DSL	0	0.020	0.61	0.00	0.00E+00
MHDT-DSL	3	0.003	0.61	0.01	6.20E-08
HHDT-DSL	17	0.006	0.61	0.06	6.99E-07
T7 Ag	11	0.011	0.61	0.07	8.37E <b>-</b> 07
Total	31	_	_	_	1.60E-06

DPM 2040

# **EMFAC2017** Running Diesel Exhaust Emissions in units of grams/mile

			Emission F	actor (g/mi)	
		5 mph	10 mph	25 mph	35 mph
LHDT1	DSL	0.0240	0.0202	0.0116	0.0091
LHDT2	DSL	0.0380	0.0331	0.0197	0.0156
MHDT	DSL	0.0051	0.0045	0.0029	0.0038
HHDT	DSL	0.0108	0.0095	0.0058	0.0078
T7 Ag	DSL	0.0191	0.0168	0.0108	0.0142

# Idling Emissions for Trucks (Emission Factors from CalEEMod\*) in units of grams/trip

	Vehicle	
Vehicle	Speed	DPM
Class	(mph)	(grams/trip)
LHDT1	Idle	0.001134
LHDT2	ldle	0.001491
MHDT	ldle	0.000456
HHDT	ldle	0.002510
T7 Ag	ldle	0.002510

<sup>\*</sup>CalEEMod Version 2020.4.0

Maximum DPM UTM (ug/m3) 2.3992E-02 X Y 691511.55 4169004.64 691506.70 4168892.79

1.5906E-02

1.60E-06 1.77E-06 5.43E-04

8.29E-07

Annual Average Total DPM Emission Rate - Off-site Road Segment (grams/sec):
Annual Average Total DPM Emission Rate - On-site-Road Segment 1 (grams/sec):
Annual Average Total DPM Emission Rate - On-site-Road Segment 2 (grams/sec):
Annual Average Total DPM Emission Rate - On-site Truck Idle (grams/sec):

\$91441.12 416. \$91554.37 416. \$91554.37 416. \$91554.37 416. \$91554.37 416. \$91550.31 416. \$91550.31 416. \$91550.31 416. \$91556.89 416. \$91451.97 416. \$91568.30 416. \$91568.30 416. \$91568.30 416. \$91568.30 416. \$91568.30 416. \$91568.30 416. \$91568.30 416. \$91568.30 416. \$91568.30 416. \$91568.30 416. \$91556.77 416. \$91591.55 416. \$91591.55 416. \$91591.50 416. \$91591.74 416. \$91591.50 416. \$91591.74 416. \$91591.74 416. \$91591.74 416. \$91591.74 416. \$91591.74 416. \$91591.74 416. \$91591.74 416. \$91591.74 416. \$91591.74 416. \$91591.74 416. \$91591.74 416. \$91591.75 416. \$91688.80 416. \$91591.75 416. \$91591	Y 88757.21 88740.17 88741.18 88740.17 88741.18 88769.24 88760.72 88750.20 88737.17 88689.06 88677.03 886677.03 886675.53 886620.26 88596.21 88594.21 88594.21 88594.21 88594.21 88904.64 89016.57 89079.61 89079.61 89079.61 89079.67 89078.34 89071.09 89074.66 89122.01 89116.58 89124.18 89125.01	AVERAGED  Offsite Truck Travel 53.66444 54.32980 28.25195 38.34351 30.34146 60.31925 62.29774 37.76047 69.89826 78.28591 38.24784 52.11165 39.80211 48.86024 7.30561 6.72656 5.32936 8.31911 4.58193 4.48762 4.15852 3.93337 3.94720 3.24662 3.34401	AVERAGED On-site Truck Travel - Segment 1 12.48249 11.52916 8.51691 39.26007 99.42459 26.11319 23.42469 17.98067 19.89184 9.29499 7.79324 6.22942 11.40742 12.20102 8.09761 113.31047 91.34407 42.58665 39.21223 33.69975 38.63453 33.80486 34.78006	AVERAGED On-site Truck Travel - Segment 2 6.74768 6.40725 5.18869 14.58564 5.64489 11.12960 10.44974 8.97340 10.12985 5.57452 4.91443 4.19457 6.74849 7.43694 5.42105 43.69931 39.01053 23.82643 17.94872 21.95628	AVERAGED  On-site Truck dile 12.05051 11.18675 8.43857 39.53836 9.47646 25.88586 23.50427 18.55927 20.48255 9.16801 7.88763 6.27747 11.82001 12.63628 8.40612 79.18092 64.39784 34.91513 36.73941	W. Enr (t 8.1 4.1 6. 4.1 9.1 9.1 6.1 1.1 6. 8.1 7.7 1.1	xhaust //Actual missions yg/m3) 58E-05 69E-05 13E-05 85E-05 64E-05 02E-05 04E-05 12E-04 11E-05 33E-05 86E-05	Exhaust w/Actual Emissions (ug/m3) 2.22E-05 2.05E-05 1.51E-05 6.97E-05 4.63E-05 4.16E-05 3.53E-05 1.38E-05 1.11E-05 2.02E-05 2.17E-05 1.44E-05	Exhaust w/Actual Emissions (ug/m3) 3.66E-03 3.48E-03 2.80E-03 6.04E-03 5.67E-03 3.03E-03 2.28E-03 3.66E-03 4.04E-03 2.24E-03 2.24E-03 2.94E-03 2.94E-03	Exhaust w/Actual Emissions (ug/m3) 9.99E-06 9.28E-06 7.00E-06 3.28E-05 1.95E-05 1.54E-05 1.70E-05 7.60E-06 6.54E-06 9.80E-06 1.05E-05 6.97E-06 6.97E-06	Total  DPM (ug/m3) 3.7996E-0: 3.8935E-0: 2.8721E-0: 8.0787E-0: 5.8312E-0: 5.8097E-0: 3.1609E-0: 2.8124E-0: 2.8124E-0: 2.3536E-0: 3.7754E-0: 4.1314E-0: 3.0402E-0: 3.0402E-0: 3.0402E-0: 3.0402E-0: 3.0402E-0: 3.0402E-0:
\$91440.11 416. \$911393.51 416. \$911393.51 416. \$911554.37 416. \$911554.37 416. \$911550.32 416. \$911530.31 416. \$911530.31 416. \$911530.31 416. \$911530.31 416. \$911530.31 416. \$911530.31 416. \$911530.31 416. \$911530.31 416. \$911540.52 416. \$91141.97 416. \$91141.97 416. \$911556.77 416. \$911556.77 416. \$911556.77 416. \$911556.77 416. \$911457.65 416. \$911457.65 416. \$91151.79 416. \$91151.79 416. \$91151.79 416. \$91151.79 416. \$91151.79 416. \$91152.35 416. \$911550.74 416. \$911550.74 416. \$911550.74 416. \$911550.74 416. \$911550.74 416. \$911550.74 416. \$911550.74 416. \$911550.75 416. \$911550.75 416. \$911550.76 416. \$911550.76 416. \$911550.77 416. \$911550.77 416. \$911550.74 416. \$911550.75 416. \$911550.75 416. \$911550.75 416. \$911550.75 416. \$911550.75 416. \$911550.75 416. \$911570.66 416. \$91170.66 416. \$91170.66 416. \$91170.90 416. \$91170.90 416. \$911580.58 416. \$91190.91 416. \$91190.91 416. \$91190.91 416. \$91190.90 416.	68757.21  68740.17  68740.17  68740.17  68740.18  68769.24  688750.20  68737.17  68689.06  68689.06  68689.06  68689.21  68623.27  68623.27  68620.26  68594.21  68594.21  68594.21  68594.21  68594.33  69004.64  69070.67  69070.67  69073.34  69077.09  69078.34  69071.09  69078.34  69071.09  6908.86  69122.01  69114.58  69124.18	Travel 53.66444 54.32980 28.25195 38.34351 30.34146 60.31925 62.29774 56.44274 37.76047 69.89826 78.28591 38.24784 52.11165 39.80211 48.86024 7.30561 6.72656 5.32936 8.31911 4.58193 4.48762 4.15852 3.93337 3.94720 3.24662	Travel - Segment - 12.48249   11.52916   8.51691   39.26007   9.64259   26.11319   23.42469   17.98067   19.89184   9.29449   17.79324   6.22942   11.40742   12.20102   8.09761   113.31047   91.34407   42.58665   39.21223   35.69975   38.63453   33.80486	Travel - Segment 2 Segment 2 Segment 2 6,74768 6.40725 5.16869 14.58864 5.64489 11.12960 10.44974 8.97340 10.12985 5.57452 4.91443 4.19457 6,74849 7.43694 5.42105 43.69931 39.01053 23.82643 17.94872 21.95628	Idle 12,05051 11,18675 8.43857 39,53836 9.47646 25.88586 23,50427 18,55927 20,48255 9.16801 7.88763 6,27747 11,82001 12,63628 8,40612 79,18092 64,39784 34,91513	Em (u 8.8 4.4 6.4 9.9 9.9 6.1 1. 6.8 8.7 7.1	nissions 19/13/13/13/13/13/13/13/13/13/13/13/13/13/	Emissions (ug/m3) 2.22E-05 2.05E-05 1.51E-05 6.97E-05 1.71E-05 4.63E-05 3.19E-05 3.53E-05 1.65E-05 1.11E-05 2.02E-05 2.17E-05 1.44E-05	Emissions (ug/m3) 3.66E-03 3.48E-03 2.80E-03 7.91E-03 3.06E-03 5.50E-03 3.03E-03 2.87E-03 2.28E-03 3.66E-03 4.04E-03 2.94E-03 2.94E-03	Emissions (ug/m3) 9.99E-06 9.28E-06 7.00E-06 3.28E-05 7.86E-06 2.15E-05 1.95E-05 7.60E-06 6.54E-06 5.21E-06 9.80E-06 1.05E-05 6.97E-06 6.97E-06	(ug/m3) 3.7796E-0: 3.5935E-0: 2.8721E-0: 8.0787E-0: 3.1367E-0: 6.2038E-0: 5.8312E-0: 5.0070E-0: 5.6097E-0: 3.1609E-0: 2.3536E-0: 3.7754E-0: 4.1314E-0: 3.0412E-0:
\$91440.11 416. \$911393.51 416. \$911393.51 416. \$911554.37 416. \$911554.37 416. \$911550.32 416. \$911530.31 416. \$911530.31 416. \$911530.31 416. \$911530.31 416. \$911530.31 416. \$911530.31 416. \$911530.31 416. \$911530.31 416. \$911540.52 416. \$91141.97 416. \$91141.97 416. \$911556.77 416. \$911556.77 416. \$911556.77 416. \$911556.77 416. \$911457.65 416. \$911457.65 416. \$91151.79 416. \$91151.79 416. \$91151.79 416. \$91151.79 416. \$91151.79 416. \$91152.35 416. \$911550.74 416. \$911550.74 416. \$911550.74 416. \$911550.74 416. \$911550.74 416. \$911550.74 416. \$911550.74 416. \$911550.75 416. \$911550.75 416. \$911550.76 416. \$911550.76 416. \$911550.77 416. \$911550.77 416. \$911550.74 416. \$911550.75 416. \$911550.75 416. \$911550.75 416. \$911550.75 416. \$911550.75 416. \$911550.75 416. \$911570.66 416. \$91170.66 416. \$91170.66 416. \$91170.90 416. \$91170.90 416. \$911580.58 416. \$91190.91 416. \$91190.91 416. \$91190.91 416. \$91190.90 416.	68757.21  68740.17  68740.17  68740.17  68740.18  68769.24  688750.20  68737.17  68689.06  68689.06  68689.06  68689.21  68623.27  68623.27  68620.26  68594.21  68594.21  68594.21  68594.21  68594.33  69004.64  69070.67  69070.67  69073.34  69077.09  69078.34  69071.09  69078.34  69071.09  6908.86  69122.01  69114.58  69124.18	53.66444 54.32980 28.25195 38.34351 30.34146 60.31925 62.29774 56.44274 37.76047 69.89826 78.28591 38.24784 52.11165 39.80211 48.86024 7.30561 6.72656 5.32936 8.31911 4.58193 4.48762 4.15852 3.93337 3.94720 3.24662	12.48249 11.52916 8.51691 39.26007 9.64259 26.11319 23.42469 17.98067 19.89184 9.29499 7.79324 21.20102 8.09761 113.31047 91.34407 42.58665 39.21223 35.69975 38.63453 33.80486	6.74768 6.40725 5.16869 14.58564 5.64489 11.12960 10.44974 8.97340 10.12985 5.57452 4.91443 4.19457 6.74849 7.43694 5.42105 43.69931 39.01053 23.82643 17.94872 21.95628	12.05051 11.18675 8.43887 39.53836 9.47646 25.88586 23.50427 10.55927 20.48255 9.16801 7.88763 6.27747 11.82001 12.63628 8.40612 79.18092 64.39784 34.91513	8. 8.1 4.4 9.1 9.1 1. 6. 8. 6. 7.1	58E-05 69E-05 52E-05 13E-05 85E-05 64E-05 96E-05 02E-05 04E-05 12E-04 11E-05 36E-05 81E-05	2.22E-05 2.05E-05 1.51E-05 6.97E-05 1.71E-05 4.63E-05 3.19E-05 3.53E-05 1.65E-05 1.38E-05 1.11E-05 2.02E-05 2.17E-05	3.66E-03 2.80E-03 7.91E-03 3.06E-03 6.04E-03 5.67E-03 4.87E-03 3.03E-03 2.67E-03 2.28E-03 3.66E-03 4.04E-03 2.94E-03	9.98E-06 9.28E-06 7.00E-06 3.28E-05 7.86E-06 2.15E-05 1.95E-05 1.70E-05 7.60E-06 6.54E-06 9.80E-06 1.05E-05 6.97E-06	3.7796E-0. 3.5935E-0. 2.8721E-0. 8.0787E-0. 3.1367E-0. 6.2038E-0. 5.0070E-0. 5.6097E-0. 3.1609E-0. 2.8124E-0. 2.3536E-0. 3.7754E-0. 3.0412E-0.
\$91441.12 416. \$91554.37 416. \$91554.37 416. \$91554.37 416. \$91554.37 416. \$91550.31 416. \$91550.31 416. \$91550.31 416. \$91556.89 416. \$91451.97 416. \$91568.30 416. \$91568.30 416. \$91568.30 416. \$91568.30 416. \$91568.30 416. \$91568.30 416. \$91568.30 416. \$91568.30 416. \$91568.30 416. \$91568.30 416. \$91556.77 416. \$91591.55 416. \$91591.55 416. \$91591.50 416. \$91591.74 416. \$91591.50 416. \$91591.74 416. \$91591.74 416. \$91591.74 416. \$91591.74 416. \$91591.74 416. \$91591.74 416. \$91591.74 416. \$91591.74 416. \$91591.74 416. \$91591.74 416. \$91591.74 416. \$91591.75 416. \$91688.80 416. \$91591.75 416. \$91591	88740,17 88740,17 88740,17 88769,24 88760,72 88750,20 88737,17 88689,06 88677,03 886675,53 88623,27 88620,26 88596,21 88594,21 88594,21 88594,21 88594,64 89016,57 89063,43 89074,64 89071,09 89074,48 89071,09 89078,34	54.32980 28.25195 38.34351 30.34146 60.31925 62.29774 56.44274 37.76047 69.89826 78.28591 38.24784 52.11165 39.80211 48.86024 7.30561 6.72656 5.32936 8.31911 4.58193 4.48762 4.15852 3.93337 3.94720 3.24662	11.52916 39.26007 9.64259 26.11319 23.42469 17.98067 19.89184 9.29449 17.79324 6.22942 11.40742 12.20102 8.09761 113.31047 91.34407 42.58665 39.21223 35.69975 38.63453 33.80486	6.40725 5.16869 14.58864 5.64489 11.12960 10.44974 8.97340 10.12985 5.57452 4.91443 4.19457 6.74849 7.43694 5.42105 43.69931 39.01053 23.82643 17.94872 21.95628	11,18675 8.43857 39.53836 9.47646 25.88586 23.50427 18.55927 20.48255 9.16801 7.88763 6.27747 11.82001 12.63628 8.40612 79.18092 64.39784 34.91513	8. 4. 6. 4. 9. 9. 6. 1. 1. 6. 8. 7. 1.	69E-05 52E-05 13E-05 85E-05 64E-05 96E-05 02E-05 04E-05 12E-04 25E-04 11E-05 33E-05 86E-05 81E-05	2.05E-05 1.51E-05 1.97E-05 1.71E-05 4.63E-05 4.16E-05 3.19E-05 3.53E-05 1.65E-05 1.38E-05 1.11E-05 2.02E-05 2.17E-05	3.48E-03 2.80E-03 7.91E-03 3.06E-03 6.04E-03 5.67E-03 4.87E-03 5.50E-03 3.03E-03 2.67E-03 2.28E-03 4.04E-03 2.94E-03	9.28E-06 7.00E-06 7.00E-06 7.86E-05 7.86E-06 2.15E-05 1.95E-05 1.70E-05 7.60E-06 6.54E-06 9.80E-06 1.05E-05 6.97E-06	3.5935E-0 2.8721E-0 8.0787E-0 6.2038E-0 5.8312E-0 5.6097E-0 3.1609E-0 2.8124E-0 2.3536E-0 3.7754E-0 4.1314E-0 3.0412E-0
\$91393.5.1 416. \$91400.53 416. \$91450.82 416. \$91530.82 416. \$91530.83 416. \$91530.83 416. \$91530.83 416. \$91538.83 416. \$91451.06 416. \$91421.97 416. \$91421.97 416. \$91421.97 416. \$91568.30 416. \$91568.30 416. \$91568.30 416. \$91568.30 416. \$91568.30 416. \$91568.30 416. \$91568.30 416. \$91568.30 416. \$91568.30 416. \$91591.50 416. \$919151.50 416. \$919151.50 416. \$919151.79 416. \$919151.79 416. \$919152.35 416. \$919162.84 416. \$9152.35 416. \$9152.35 416. \$9152.35 416. \$91568.80 416. \$91704.66 416.	88741.18 88769.24 888769.24 888769.72 888750.20 888737.17 888889.06 88677.03 886875.53 88623.27 88620.26 68596.21 88594.21 88594.21 88594.03 889004.64 99016.57 99063.43 899079.61 89079.61 89079.61 89079.61 89079.61 89079.61 89079.61	28.25195 38.34351 30.34146 60.31925 62.29774 56.44274 37.76047 69.89826 78.28591 38.24784 52.11165 39.80211 48.86024 7.30561 6.72656 5.32936 8.31911 4.58193 4.48762 4.15852 3.93337 3.94720 3.24662	8.51691 39.26007 9.64259 26.11319 23.42469 17.98067 19.89184 9.2949 7.79324 6.22942 11.40742 12.20102 8.09761 113.31047 91.34407 42.58665 39.21223 35.69975 38.63453 33.80486	5.16869 14.58564 5.64489 11.12960 10.44974 8.97340 10.12985 5.57452 4.91443 4.19457 6.74849 7.43694 5.42105 43.69931 39.01053 23.82643 17.94872 21.95628	8.43857 39.55836 9.47646 25.88586 23.50427 18.55927 20.48255 9.16801 7.88763 6.27747 11.82001 12.63628 8.40612 79.18092 64.39784 34.91513	4.4 6. 9.1 9.1 6.1 1. 6. 8. 6.7 7.1	52E-05 13E-05 85E-05 64E-05 96E-05 02E-05 04E-05 12E-04 25E-04 11E-05 33E-05 81E-05	1.51E-05 6.97E-05 1.71E-05 4.63E-05 3.19E-05 3.53E-05 1.65E-05 1.38E-05 1.11E-05 2.02E-05 1.44E-05	2.80E-03 7.91E-03 3.06E-03 6.04E-03 5.67E-03 4.87E-03 5.50E-03 3.03E-03 2.28E-03 3.66E-03 4.04E-03 2.94E-03	7.00E-06 3.28E-05 7.86E-06 2.15E-05 1.95E-05 1.54E-05 7.60E-06 6.54E-06 9.80E-06 1.05E-05 6.97E-06	2.8721E-0 8.0787E-0 3.1367E-0 6.2038E-0 5.8312E-0 5.6097E-0 3.1609E-0 2.8124E-0 2.3536E-0 4.1314E-0 3.0412E-0
\$91554.37 4166 \$91530.31 4166 \$91530.32 4166 \$91530.31 4166 \$91530.31 4166 \$91530.31 4166 \$91536.83 4166 \$91454.65 4166 \$91441.97 4166 \$91441.97 4166 \$91452.57 4166 \$91455.677 4166 \$91455.67 4166 \$91455.67 4166 \$91455.75 4166 \$91455.75 4166 \$91556.77 4166 \$91556.77 4166 \$91556.77 4166 \$91556.77 4166 \$91556.77 4166 \$91556.77 4166 \$91556.77 4166 \$91556.74 4166 \$91556.74 4166 \$91556.74 4166 \$91556.74 4166 \$91556.74 4166 \$91556.74 4166 \$91556.74 4166 \$91556.74 4166 \$91556.74 4166 \$91556.74 4166 \$91556.74 4166 \$91556.74 4166 \$91556.74 4166 \$91556.74 4166 \$91556.74 4166 \$91568.84 4166 \$91719.90 4166 \$91568.85 4166 \$91719.90 4166 \$91568.85 4166 \$91719.90 4166 \$91568.85 4166 \$91719.90 4166 \$91598.85 4166 \$91999.14 4166 \$91598.85 4166 \$91999.14 4166	88769.24 88750.20 88750.72 888750.20 88737.17 886889.06 88689.06 88689.06 88689.21 88620.26 88594.21 88514.03 89004.64 89016.57 89063.43 89004.66 89079.61 89079.61 89079.61 89079.84 89071.09 89054.48 89071.09 89056.86 89122.01	38.34351 30.34146 60.31925 62.29774 56.44274 37.76047 69.89826 78.28591 38.24784 52.11165 39.80211 48.86024 7.30561 6.72656 5.32936 8.31911 4.58193 4.48762 4.15852 3.93337 3.94720 3.24662	39.26007 9.64259 26.11319 23.42469 17.98067 19.89184 9.29499 7.79324 11.40742 12.20102 8.09761 113.31047 91.34407 42.58665 39.21223 35.69975 38.63453 33.80486	14.58564 5.6489 11.12960 10.44974 8.97340 10.12985 5.57452 4.91443 4.19457 6.74849 7.43694 5.42105 43.69931 39.01053 23.82643 17.94872 21.95628	39,53836 9,47646 25,88586 23,50427 18,55927 20,48255 9,16801 7,88763 6,27747 11,82001 12,63628 8,40612 79,18092 64,39784 34,91513	6. 4. 9. 9. 9. 6. 1. 6. 8. 6. 7. 1.	13E-05 85E-05 64E-05 96E-05 02E-05 04E-05 12E-04 11E-05 33E-05 81E-05	6.97E-05 1.71E-05 4.63E-05 4.16E-05 3.19E-05 3.53E-05 1.65E-05 1.38E-05 1.11E-05 2.02E-05 2.17E-05 1.44E-05	7.91E-03 3.06E-03 6.04E-03 5.67E-03 4.87E-03 5.50E-03 3.03E-03 2.67E-03 2.28E-03 4.04E-03 2.94E-03	3.28E-05 7.86E-06 2.15E-05 1.95E-05 1.54E-05 1.70E-05 7.60E-06 6.54E-06 9.80E-06 1.05E-05 6.97E-06	8.0787E-0 3.1367E-0 6.2038E-0 5.8312E-0 5.0070E-0 3.1609E-0 2.8124E-0 2.3536E-0 4.1314E-0 3.0412E-0
\$91400.53 \$1530.82 \$1530.82 \$1530.82 \$16391530.83 \$1630.83 \$1630.83 \$1630.83 \$1630.83 \$1630.83 \$1630.84 \$160.65 \$11451.65 \$114	88760.72 88750.20 88737.17 88689.06 886877.03 886875.53 88623.27 88620.26 88596.21 68594.21 88594.21 88594.03 889004.64 69016.57 89063.43 89024.66 69079.61 890770.67 89078.34 69071.09 69054.48 69071.09 69154.65 69122.01 69116.58	30.34146 60.31925 62.29774 56.44274 37.76047 69.89826 78.28591 38.24784 52.11165 39.80211 48.86024 7.30561 6.72656 5.32936 8.31911 4.58193 4.48762 4.15852 3.93337 3.94720 3.24662	9.64259 26.11319 23.42469 17.98067 19.89184 9.29499 7.79324 6.22942 11.40742 12.20102 8.09761 113.31047 91.34407 42.58665 39.21223 35.69975 38.63453 33.80486	5.64489 11.12960 10.44974 8.97340 10.12985 5.577452 4.91443 4.19457 6.74849 7.43694 5.42105 43.69931 39.01053 23.82643 17.94872 21.95628	9.47646 25.88586 23.50427 18.55927 20.48255 9.16801 7.88763 6.27747 11.82001 12.63628 8.40612 79.18092 43.9784 34.91513	4.1 9.1 9. 6.1 1. 6. 8. 6.7 7.1	85E-05 64E-05 96E-05 02E-05 04E-05 12E-04 25E-04 11E-05 33E-05 81E-05	1.71E-05 4.63E-05 4.16E-05 3.19E-05 3.53E-05 1.65E-05 1.38E-05 1.11E-05 2.02E-05 2.17E-05 1.44E-05	3.06E-03 6.04E-03 5.67E-03 4.87E-03 5.50E-03 3.03E-03 2.67E-03 2.28E-03 4.04E-03 2.94E-03	7.86E-06 2.15E-05 1.95E-05 1.54E-05 1.70E-05 7.60E-06 6.54E-06 5.21E-06 9.80E-06 1.05E-05 6.97E-06	3.1367E-0 6.2038E-0 5.8312E-0 5.0070E-0 5.6097E-0 2.8124E-0 2.3536E-0 3.7754E-0 4.1314E-0 3.0412E-0
\$91530.82 416. \$91530.83 416. \$91538.83 416. \$91558.83 416. \$91558.83 416. \$91454.65 416. \$91421.97 416. \$91421.97 416. \$91568.30 416. \$91568.30 416. \$91568.30 416. \$91568.31 416. \$91568.31 416. \$91568.31 416. \$91550.45 416. \$91951.51.55 416. \$91951.51.55 416. \$91951.74 416. \$91951.74 416. \$91951.74 416. \$91951.75 416. \$91951.77 416. \$9168.80 416. \$9168.80 416. \$91552.35 416. \$91552.35 416. \$91552.35 416. \$91552.35 416. \$91568.81 416. \$91568.81 416. \$91574.66 416. \$91794.80 416.	88750.20 88737.17 888689.06 88677.03 886675.53 886623.27 88620.26 88596.21 88594.21 88594.21 88594.03 889004.64 89016.57 89063.43 89074.66 89079.61 890779.61 89078.34 89071.09 89054.48 89071.09 89054.48 89071.09	60.31925 62.29774 56.44274 37.76047 69.89826 78.28591 38.24784 52.11165 39.80211 48.86024 7.30561 6.72656 5.32936 8.31911 4.58193 4.48762 4.15852 3.93337 3.94720 3.24662	26.11319 23.42469 17.98067 19.89184 9.29499 7.79324 6.22942 11.40742 12.20102 8.09761 113.31047 91.34407 42.58665 39.21223 35.69975 38.63453 33.80486	11.12960 10.44974 8.97340 10.12985 5.57452 4.91443 4.19457 6.74849 7.43694 5.42105 43.69931 39.01053 23.82643 17.94872 21.95628	25.88586 23.50427 18.55927 20.48255 9.16801 7.88763 6.27747 11.82001 12.63628 8.40612 79.18092 64.39784 34.91513	9.9.9.1 9.1 6.1 1.1 6.8.8.6.1 7.1	64E-05 96E-05 02E-05 04E-05 12E-04 25E-04 11E-05 33E-05 36E-05 81E-05	4.63E-05 4.16E-05 3.19E-05 3.53E-05 1.65E-05 1.38E-05 1.11E-05 2.02E-05 2.17E-05 1.44E-05	6.04E-03 5.67E-03 4.87E-03 5.50E-03 3.03E-03 2.67E-03 2.28E-03 3.66E-03 4.04E-03 2.94E-03	2.15E-05 1.95E-05 1.54E-05 1.70E-05 7.60E-06 6.54E-06 5.21E-06 9.80E-06 1.05E-05 6.97E-06	6.2038E-0 5.8312E-0 5.0070E-0 5.6097E-0 3.1609E-0 2.8124E-0 2.3536E-0 3.7754E-0 4.1314E-0 3.0412E-0
\$91538.83 416 \$91451.65 \$91461.06 416 \$91461.07 416 \$91461.07 416 \$91549.25 416 \$91561.77 416 \$91551.55 416 \$91561.75 416 \$91561.75 416 \$91561.76 416 \$91561.77 416 \$91571.76 416 \$91571.76 416 \$91571.76 416 \$91571.76 416 \$91571.76 416 \$91571.76 416 \$91571 416 \$91571.76 416 416 416 416 416 416 416 416 416 41	88689.06 88677.03 88675.53 88623.27 88620.26 88596.21 88594.21 88594.21 88514.03 89004.64 89016.57 89024.66 89079.61 89070.67 890778.34 89071.09 89054.48 89071.09 8916.58	56.44274 37.76047 69.89826 78.28591 38.24784 52.11165 39.80211 48.86024 7.30561 6.72656 5.32936 8.31911 4.58193 4.48762 4.15852 3.93337 3.94720 3.24662	17.98067 19.89184 9.29499 7.79324 6.22942 11.40742 12.20102 8.09761 113.31047 91.34407 42.58665 39.21223 35.69975 38.63453 33.80486	8.97340 10.12985 5.57452 4.91443 4.19457 6.74849 7.43694 5.42105 43.69931 39.01053 23.82643 17.94872 21.95628	18.55927 20.48255 9.16801 7.88763 6.27747 11.82001 12.63628 8.40612 79.18092 64.39784 34.91513	9. 6. 1. 6. 8. 6. 7. 1.	02E-05 04E-05 12E-04 25E-04 11E-05 33E-05 36E-05 81E-05	3.19E-05 3.53E-05 1.65E-05 1.38E-05 1.11E-05 2.02E-05 2.17E-05 1.44E-05	4.87E-03 5.50E-03 3.03E-03 2.67E-03 2.28E-03 3.66E-03 4.04E-03 2.94E-03	1.54E-05 1.70E-05 7.60E-06 6.54E-06 5.21E-06 9.80E-06 1.05E-05 6.97E-06	5.0070E-0 5.6097E-0 3.1609E-0 2.8124E-0 2.3536E-0 3.7754E-0 4.1314E-0 3.0412E-0
\$391565.89 416. \$391451.06 416. \$391451.06 416. \$391451.07 416. \$391568.30 416. \$391556.77 416. \$391556.77 416. \$391556.77 416. \$391457.07 416. \$391457.07 416. \$39147.65 416. \$39147.65 416. \$39147.65 416. \$391510.30 416. \$391510.30 416. \$391510.30 416. \$391510.30 416. \$39150.31 416. \$39160.30 416. \$3920035.62 416. \$3920035.62 416. \$3920035.62 416. \$3920035.60 416. \$3920055.66 416.	88677.03 88623.27 88620.26 88596.21 88596.21 88594.21 88594.03 88594.03 88904.64 89016.57 89063.43 89079.61 89079.61 89079.61 89071.09 89054.48 89071.09 8916.58 89122.01	37.76047 69.89826 78.28591 38.24784 52.11165 39.80211 48.86024 7.30561 6.72656 5.3293 8.31911 4.58193 4.48762 4.15852 3.93337 3.94720 3.24662	19.89184 9.29499 7.79324 6.22942 11.40742 12.20102 8.09761 113.31047 91.34407 42.58665 39.21223 35.69975 38.63453 33.80486	10.12985 5.57452 4.91443 4.19457 6.74849 7.43694 5.42105 43.69931 39.01053 23.82643 17.94872 21.95628	20.48255 9.16801 7.88763 6.27747 11.82001 12.63628 8.40612 79.18092 64.39784 34.91513	6. 1. 1. 6. 8. 6. 7. 1.	04E-05 12E-04 25E-04 11E-05 33E-05 36E-05 81E-05	3.53E-05 1.65E-05 1.38E-05 1.11E-05 2.02E-05 2.17E-05 1.44E-05	5.50E-03 3.03E-03 2.67E-03 2.28E-03 3.66E-03 4.04E-03 2.94E-03	1.70E-05 7.60E-06 6.54E-06 5.21E-06 9.80E-06 1.05E-05 6.97E-06	5.6097E-0 3.1609E-0 2.8124E-0 2.3536E-0 3.7754E-0 4.1314E-0 3.0412E-0
\$91454.65 4166 \$91461.06 4166 \$91421.97 4166 \$91492.95 4166 \$91586.30 4166 \$91586.30 4166 \$91591.55 4166 \$91492.07 4166 \$91591.55 4166 \$91492.07 4166 \$91492.07 4166 \$91492.07 4166 \$91492.07 4166 \$91492.07 4166 \$91592.07 4166 \$91698.07 4166 \$91592.07 4166	88675.53 68623.27 68620.26 68596.21 68594.21 68594.21 68594.03 68904.64 689016.57 69063.43 69079.61 69070.67 69078.34 69071.09 69078.34 69178.34 69178.34 69178.34 69178.34 69178.34 69178.34 69178.34	69.89826 78.28591 38.24784 52.11165 39.80211 48.86024 7.30561 6.72656 5.32936 8.31911 4.58193 4.48762 4.15852 3.93337 3.94720 3.24662	9.29499 7.79324 6.22942 11.40742 12.20102 8.09761 113.31047 91.34407 42.58665 39.21223 35.69975 38.63453 33.80486	5.57452 4.91443 4.19457 6.74849 7.43694 5.42105 43.69931 39.01053 23.82643 17.94872 21.95628	9.16801 7.88763 6.27747 11.82001 12.63628 8.40612 79.18092 64.39784 34.91513	1. 1. 6. 8. 6. 7. 1.	12E-04 25E-04 11E-05 33E-05 36E-05 81E-05	1.65E-05 1.38E-05 1.11E-05 2.02E-05 2.17E-05 1.44E-05	3.03E-03 2.67E-03 2.28E-03 3.66E-03 4.04E-03 2.94E-03	7.60E-06 6.54E-06 5.21E-06 9.80E-06 1.05E-05 6.97E-06	3.1609E-0 2.8124E-0 2.3536E-0 3.7754E-0 4.1314E-0 3.0412E-0
931461.06 416. 931542.97 416. 931542.95 416. 931548.30 416. 931556.77 416. 931550.345 416. 931550.345 416. 931550.75 416. 931495.78 416. 931510.69 416. 931511.79 416. 931511.79 416. 931511.79 416. 9315161.82 416. 931562.94 416. 931562.94 416. 931563.97 416. 931563.97 416. 931563.97 416. 931563.97 416. 931563.97 416. 931563.97 416. 931563.97 416. 931563.91 416. 931550.17 416.	88623.27 88620.26 88596.21 88594.21 88594.21 88594.03 89004.64 89016.57 89063.43 89024.66 69079.61 89070.67 89071.09 89054.48 69071.09 69154.48 69122.01 69116.58 69124.18	78.28591 38.24784 52.11165 39.80211 48.86024 7.30561 6.72656 5.32936 8.31911 4.58193 4.48762 4.15852 3.93337 3.94720 3.24662	7.79324 6.22942 11.40742 12.20102 8.09761 113.31047 91.34407 42.58665 39.21223 35.69975 38.63453 33.80486	4.91443 4.19457 6.74849 7.43694 5.42105 43.69931 39.01053 23.82643 17.94872 21.95628	7.88763 6.27747 11.82001 12.63628 8.40612 79.18092 64.39784 34.91513	1.: 6. 8.: 6. 7.: 1.	25E-04 11E-05 33E-05 36E-05 81E-05	1.38E-05 1.11E-05 2.02E-05 2.17E-05 1.44E-05	2.67E-03 2.28E-03 3.66E-03 4.04E-03 2.94E-03	6.54E-06 5.21E-06 9.80E-06 1.05E-05 6.97E-06	2.8124E-0 2.3536E-0 3.7754E-0 4.1314E-0 3.0412E-0
\$91421.97 416. \$91568.30 416. \$91568.30 416. \$91568.77 416. \$91556.77 416. \$91425.07 416. \$91425.07 416. \$91425.07 416. \$91425.07 416. \$91425.07 416. \$91425.07 416. \$91425.07 416. \$91425.07 416. \$915151.05 416. \$915151.05 416. \$915151.07 416. \$91515.05 416. \$91515.05 416. \$91515.07 416. \$9152.35 416. \$9152.35 416. \$91568.08 416. \$91568.08 416. \$91704.06 416. \$91704.06 416. \$91704.06 416. \$91704.06 416. \$91704.06 416. \$91704.06 416. \$91704.06 416. \$91704.06 416. \$91704.06 416. \$91704.06 416. \$91704.06 416. \$91704.06 416. \$91704.06 416. \$91704.06 416. \$91704.06 416. \$91704.06 416. \$91909.14 416. \$91900.39 416. \$91000.39 416. \$91000.39 416. \$91000.39 416.	88620.26 88596.21 88594.21 88514.03 89004.64 89016.57 89063.43 89079.61 89079.81 89071.09 89054.48 89071.09 8916.58 89122.01 89116.58 89124.18	38.24784 52.11165 39.80211 48.86024 7.30561 6.72656 5.32936 8.31911 4.58193 4.48762 4.15852 3.93337 3.94720 3.24662	6.22942 11.40742 12.20102 8.09761 113.31047 91.34407 42.58665 39.21223 35.69975 38.63453 33.80486	4.19457 6.74849 7.43694 5.42105 43.69931 39.01053 23.82643 17.94872 21.95628	6.27747 11.82001 12.63628 8.40612 79.18092 64.39784 34.91513	6. 8. 6. 7. 1. 1.	11E-05 33E-05 36E-05 81E-05	1.11E-05 2.02E-05 2.17E-05 1.44E-05	2.28E-03 3.66E-03 4.04E-03 2.94E-03	5.21E-06 9.80E-06 1.05E-05 6.97E-06	2.3536E-0 3.7754E-0 4.1314E-0 3.0412E-0
\$91568.30 416. \$91561.75 416. \$91503.45 416. \$91503.45 416. \$91503.45 416. \$91503.45 416. \$91503.45 416. \$91142.67 416. \$9147.65 416. \$9147.65 416. \$9147.65 416. \$9148.18 416. \$91516.16 416. \$91516.16 416. \$9161.26 416.	68594.21 68514.03 69004.64 69016.57 69063.43 69079.61 69079.61 690770.67 69071.09 69054.48 69071.09 69054.48 690122.01 69116.58 69124.18	39.80211 48.86024 7.30561 6.72656 5.32936 8.31911 4.58193 4.48762 4.15852 3.93337 3.94720 3.24662	12.20102 8.09761 113.31047 91.34407 42.58665 39.21223 35.69975 38.63453 33.80486	7.43694 5.42105 43.69931 39.01053 23.82643 17.94872 21.95628	12.63628 8.40612 79.18092 64.39784 34.91513	6. 7. 1. 1.	36E-05 81E-05	2.17E-05 1.44E-05	4.04E-03 2.94E-03	1.05E-05 6.97E-06	4.1314E-0 3.0412E-0
\$91556.77 416. \$91457.52 416. \$91425.07 416. \$91425.07 416. \$91425.07 416. \$91425.07 416. \$91425.07 416. \$91425.07 416. \$91425.07 416. \$91425.08 416. \$91501.48 416. \$91501.48 416. \$91501.49 416. \$91501.79 416. \$91612.81 416. \$91615.71 416. \$91615.71 416. \$91615.71 416. \$91615.71 416. \$91615.71 416. \$91615.71 416. \$91615.71 416. \$91615.71 416. \$91615.71 416. \$91615.71 416. \$91615.71 416. \$91615.71 416. \$91615.71 416. \$9161.79 416. \$9	88514,03 69004,64 69016,57 69063,43 69024,66 69079,61 69077,04 69071,09 69054,48 69076,34 69086,86 69122,01 691146,58 69124,18	48.86024 7.30561 6.72656 5.32936 8.31911 4.58193 4.48762 4.15852 3.93337 3.94720 3.24662	8.09761 113.31047 91.34407 42.58665 39.21223 35.69975 38.63453 33.80486	5.42105 43.69931 39.01053 23.82643 17.94872 21.95628	8.40612 79.18092 64.39784 34.91513	7.i 1. 1.i	81E-05	1.44E-05	2.94E-03	6.97E-06	3.0412E-0
\$391511.55 416; \$391425.07 416; \$391427.52 416; \$391427.52 416; \$391487.65 416; \$391495.78 416; \$391583.54 416; \$391583.54 416; \$391583.54 416; \$391596.74 416; \$391596.74 416; \$391596.74 416; \$391596.74 416; \$391612.82 416; \$391612.82 416; \$391639.97 416; \$391639.97 416; \$39152.35 416; \$391596.84 416; \$391596.85 416; \$391596.86 416; \$391698.15 416; \$391698.15 416; \$391698.15 416; \$391698.15 416; \$391698.15 416; \$39199.14 416; \$39199.14 416; \$39199.14 416; \$39199.14 416; \$39199.14 416; \$39199.14 416; \$391982.58 416; \$39199.14 416; \$39199.14 416; \$39199.14 416; \$39199.14 416; \$39199.14 416; \$39190.39 416; \$39190.39 416; \$39190.39 416; \$39190.39 416; \$39190.39 416; \$39190.39 416; \$39190.39 416; \$39190.39 416; \$39190.39 416; \$39190.39 416; \$39190.39 416; \$39190.39 416; \$39190.39 416; \$39190.39 416; \$39190.39 416; \$39190.39 416; \$39190.39 416; \$392002.83 416; \$392002.83 416; \$392002.83 416; \$392002.83 416; \$392002.83 416; \$392002.83 416; \$392002.83 416; \$392002.83 416; \$392002.83 416; \$392002.83 416;	69004.64 69016.57 69063.43 69024.66 69079.61 690778.34 69071.09 69054.48 69086.86 69122.01 69116.58 69124.18	7.30561 6.72656 5.32936 8.31911 4.58193 4.48762 4.15852 3.93337 3.94720 3.24662	113.31047 91.34407 42.58665 39.21223 35.69975 38.63453 33.80486	43.69931 39.01053 23.82643 17.94872 21.95628	79.18092 64.39784 34.91513	1.1 1.1					
\$91503.45 416; \$91427.67 416; \$91447.65 416; \$91447.65 416; \$91447.65 416; \$91447.65 416; \$91497.8 416; \$91510.69 416; \$91590.74 416; \$91590.74 416; \$91590.74 416; \$91612.82 416; \$91612.82 416; \$91612.82 416; \$91612.82 416; \$91612.82 416; \$91620.94 416; \$91630.97 416; \$91630.97 416; \$91549.81 416; \$91550.17 416; \$91550.17 416; \$9150.39 416; \$91910.90 416; \$91910.9	69016.57 690024.66 69079.61 69079.61 69071.09 69078.34 69071.09 69064.48 690122.01 69116.58 69124.18	6.72656 5.32936 8.31911 4.58193 4.48762 4.15852 3.9337 3.94720 3.24662	91.34407 42.58665 39.21223 35.69975 38.63453 33.80486	39.01053 23.82643 17.94872 21.95628	64.39784 34.91513	1,1	47E 0E		2 275 02		
\$91425.07 4166 \$91437.52 4169 \$91447.65 4169 \$91495.78 4166 \$91548.18 4169 \$91596.74 4166 \$91596.35 4166 \$91596.74 4166 \$91698.39 4166 \$91615.71 4166 \$91616.71 4166 \$91616	89063,43 89079,61 89070,67 89070,67 89071,09 89054,48 89086,86 89122,01 89116,58 89124,18	5.32936 8.31911 4.58193 4.48762 4.15852 3.93337 3.94720 3.24662	42.58665 39.21223 35.69975 38.63453 33.80486	23.82643 17.94872 21.95628	34.91513		17E-05 08E-05	2.01E-04 1.62E-04	2.37E-02 2.12E-02	6.57E-05 5.34E-05	2.3992E-0 2.1395E-0
\$91327.52 416; \$91495.78 416; \$91495.78 416; \$91510.69 416; \$91510.69 416; \$91596.74 416; \$91596.74 416; \$91596.74 416; \$91596.74 416; \$91596.74 416; \$91612.82 416; \$91612.82 416; \$91612.82 416; \$91639.97 416; \$91639.97 416; \$91639.97 416; \$91596.55 416; \$91596.55 416; \$91596.55 416; \$91596.56 416; \$91968.19 416; \$91968.19 416; \$91968.80 416; \$9199.14 416; \$9199.14 416; \$9199.14 416; \$9199.14 416; \$9199.14 416; \$9199.14 416; \$9199.14 416; \$9199.14 416; \$9199.14 416; \$9199.14 416; \$9199.14 416; \$9199.14 416; \$9199.14 416; \$9199.14 416; \$9199.14 416; \$9199.14 416; \$9199.15 416; \$9199.14 416; \$9199.1	69024.66 69070.61 69070.67 69078.34 69071.09 69054.48 69086.86 69122.01 69116.58 69124.18 69140.84	8.31911 4.58193 4.48762 4.15852 3.93337 3.94720 3.24662	39.21223 35.69975 38.63453 33.80486	17.94872 21.95628		8 :	52E-06	7.56E-05	1.29E-02	2.90E-05	1.3043E-0
\$91495.78 4166 \$91548.18 4166 \$91548.18 4166 \$91593.54 4166 \$91596.74 4166 \$91591.79 4166 \$91615.71 4166 \$91616.71 4166 \$91616	69070.67 69078.34 69071.09 69054.48 69086.86 69122.01 69116.58 69124.18 69140.84	4.58193 4.48762 4.15852 3.93337 3.94720 3.24662	38.63453 33.80486		00.70041		33E-05	6.96E-05	9.74E-03	3.05E-05	9.8533E-0
\$391510.69 416; \$391583.54 416; \$391596.74 416; \$391596.74 416; \$391596.74 416; \$391591.79 416; \$391612.82 416; \$391612.82 416; \$391639.97 416; \$391639.97 416; \$39152.35 416; \$391552.35 416; \$391552.35 416; \$391550.17 416; \$391638.49 416; \$391598.15 416; \$391638.99 416; \$391638.99 416; \$391638.99 416; \$391638.91 416; \$391638.91 416; \$391982.58 416; \$39199.14 416; \$391390.90 416; \$391582.58 416; \$391984.45 416; \$391984.45 416; \$391984.45 416; \$391984.45 416; \$391984.45 416; \$392035.62 416; \$392035.62 416; \$392035.62 416; \$392035.62 416; \$392035.62 416; \$392035.62 416; \$392035.62 416; \$392035.62 416; \$392035.62 416; \$392035.62 416; \$392035.62 416; \$392035.62 416; \$392035.62 416; \$392035.62 416; \$392035.62 416; \$392035.62 416; \$392035.62 416;	69078.34 69071.09 69054.48 69086.86 69122.01 69116.58 69124.18 69140.84	4.15852 3.93337 3.94720 3.24662	33.80486		28.70481		32E-06	6.34E-05	1.19E-02	2.38E-05	1.2009E-0
\$91548.18 4166 \$91596.74 4166 \$91596.74 4166 \$91596.74 4166 \$91596.74 4166 \$91596.74 4166 \$91596.74 4166 \$91612.82 4166 \$91612.82 4166 \$91639.97 4166 \$91639.97 4166 \$91639.94 4166 \$91559.17 4166 \$91559.17 4166 \$91559.17 4166 \$91628.49 4166 \$91704.66 4166 \$91719.20 4166 \$91704.66 4166	69071.09 69054.48 69086.86 69122.01 69116.58 69124.18 69140.84	3.93337 3.94720 3.24662		24.37207	29.97609		17E-06	6.86E-05	1.32E-02	2.49E-05	1.3326E-0
\$91583.54 416: \$91498.39 416: \$91498.39 416: \$91511.79 416: \$91612.82 416: \$91612.82 416: \$91615.71 416: \$91639.97 416: \$91546.55 416: \$91574.95 416: \$91552.35 416: \$91552.35 416: \$91552.35 416: \$91552.35 416: \$91582.84 416: \$91792.0 416: \$	69054.48 69086.86 69122.01 69116.58 69124.18 69140.84	3.94720 3.24662	34.78006	22.81231	26.55134		65E-06	6.00E-05	1.24E-02	2.20E-05	1.2468E-0
\$91596.74 416: \$91511.79 416: \$91612.82 416: \$91612.82 416: \$91612.82 416: \$91639.97 416: \$91639.97 416: \$91639.97 416: \$91526.94 416: \$91549.81 416: \$91557.15 416: \$91588.49 416: \$91598.49 416: \$91688.08 416: \$9179.20 416: \$91688.08 416: \$9179.20 416: \$91698.15 416: \$9199.14 416: \$9199.14 416: \$9199.14 416: \$9199.14 416: \$9199.14 416: \$9199.14 416: \$9199.14 416: \$9199.14 416: \$9199.14 416: \$9199.14 416: \$9199.14 416: \$9199.14 416: \$9199.14 416: \$9199.14 416: \$9199.14 416: \$9199.14 416: \$9199.14 416: \$9198.80 416:	69086.86 69122.01 69116.58 69124.18 69140.84	3.24662	40.33890	24.13675 27.92704	26.48793 29.08731		29E-06	6.17E-05	1.31E-02 1.52E-02	2.20E-05 2.41E-05	1.3188E-0
\$91498.39 416: \$91612.82 416: \$91615.71 416: \$91615.71 416: \$91615.71 416: \$91626.94 416: \$91636.95 416: \$9157.95 416: \$9152.35 416: \$91552.35 416: \$91552.35 416: \$9152.35 416: \$9152.35 416: \$9152.35 416: \$9152.35 416: \$9152.35 416: \$9152.35 416: \$9152.35 416: \$9152.35 416: \$9152.35 416: \$9152.35 416: \$9152.35 416: \$9152.35 416: \$91704.66 416: \$91719.20 416: \$91794.66 416: \$91799.14 416: \$9199.14 416: \$9199.14 416: \$9199.14 416: \$919168.80 41	69122.01 69116.58 69124.18 69140.84		23.90460	19.60491	19.59709		31E-06 19E-06	7.16E-05 4.24E-05	1.52E-02 1.06E-02	2.41E-05 1.63E-05	1.0703E-0
\$391511.79 416: \$391612.82 416: \$391612.81 416: \$391612.82 416: \$391639.97 416: \$39152.85 416: \$391551.79 416: \$391552.35 416: \$391552.35 416: \$391631.99 416: \$391631.99 416: \$391631.99 416: \$391631.99 416: \$391631.99 416: \$391631.99 416: \$391631.99 416: \$391631.99 416: \$391631.99 416: \$391631.99 416: \$391631.99 416: \$391631.99 416: \$391792.85 416: \$39182.58 416: \$391991.4 416: \$391991.4 416: \$391991.4 416: \$391991.4 416: \$391991.4 416: \$391982.58 416: \$391982.58 416: \$391984.50 416: \$391984.50 416: \$392048.97 416: \$392048.97 416: \$392048.97 416: \$392048.97 416: \$392062.83 416: \$392062.83 416: \$392062.83 416:	69116.58 69124.18 69140.84		20.51570	15.80307	17.43456		35E-06	3.64E-05	8.58E-03	1.45E-05	8.6318E-0
\$91615.71 416: \$91636.94 416: \$91636.94 416: \$91546.55 416: \$91549.81 416: \$91552.35 416: \$91552.35 416: \$91552.35 416: \$91562.84 416: \$91628.49 416: \$91704.66 416: \$91704.66 416: \$91704.66 416: \$91704.66 416: \$91704.66 416: \$91704.66 416: \$91704.66 416: \$91704.66 416: \$91704.66 416: \$91704.66 416: \$91704.66 416: \$91909.14 416: \$919182.58 416: \$91909.14 416: \$91909.14 416: \$91909.14 416: \$91909.14 416: \$91909.14 416: \$91909.14 416: \$91909.14 416: \$91909.14 416: \$91909.14 416: \$91909.14 416: \$91909.14 416: \$91909.14 416: \$91909.14 416: \$91909.14 416: \$91909.14 416: \$91909.14 416: \$91909.14 416: \$91909.14 416: \$91900.16 416: \$91900.16 416: \$92003.62 416: \$92003.62 416: \$92003.62 416: \$92006.83 416: \$92006.84 416: \$92006.85 416: \$92006.85 416: \$92006.85 416: \$92006.85 416: \$92006.86 416: \$9200	69140.84	3.37367	21.28115	16.40199	17.91762	5.3	39E-06	3.78E-05	8.90E-03	1.49E-05	8.9586E-0
\$91639.97 416: \$991546.55 416: \$991547.95 416: \$991549.81 416: \$991552.35 416: \$991550.17 416: \$991688.49 416: \$991688.08 416: \$99179.20 416: \$99179.20 416: \$991882.58 416: \$99199.14 416: \$991882.58 416: \$99199.14 416: \$99199.16 416: \$992082.83 416: \$992082.83 416: \$992082.83 416:		2.67806	15.29487	13.89908	13.50602		28E-06	2.71E-05	7.54E-03	1.12E-05	7.5850E-0
\$91626.94 416: \$91549.81 416: \$91549.81 416: \$91552.35 416: \$91552.35 416: \$91638.49 416: \$91688.08 416: \$91704.66 416: \$91704.66 416: \$91800.39 416: \$91800.39 416: \$91808.58 416: \$9199.14 416: \$9199.14 416: \$9199.14 416: \$91909.16 416: \$91909.16 416:	69187.55	2.49671	13.12795	12.18443	11.83291		99E-06	2.33E-05	6.61E-03	9.81E-06	6.6490E-0
\$91546.55 416; \$91549.81 416; \$91552.35 416; \$91552.35 416; \$91552.35 416; \$91531.99 416; \$91638.49 416; \$91704.66 416; \$91704.66 416; \$91704.66 416; \$91704.66 416; \$91704.66 416; \$91704.66 416; \$91704.66 416; \$91704.66 416; \$91704.66 416; \$91909.14 416; \$91900.16 416; \$920035.62 416; \$920035.62 416; \$920035.62 416; \$920035.62 416; \$920035.62 416; \$920035.66 416;	69196.60	2.04573 2.02327	8.79023 8.56921	8.59724 8.28247	8.23173 8.06318		27E-06 23E-06	1.56E-05 1.52E-05	4.67E-03 4.49E-03	6.83E-06 6.69E-06	4.6910E-0
\$391517.95 416: \$391552.35 416: \$391550.17 416: \$391632.49 416: \$391631.99 416: \$391719.20 416: \$39179.20 416: \$39182.58 416: \$39182.58 416: \$39182.58 416: \$39199.14 416: \$391574.65 416: \$391574.65 416: \$39199.14 416: \$39199.14 416: \$39199.14 416: \$39194.30 416: \$39194.30 416: \$39194.30 416: \$392048.45 416: \$392048.97 416: \$392048.97 416: \$392062.83 416: \$392062.83 416: \$392062.83 416: \$392062.83 416: \$392062.83 416: \$392062.83 416: \$392062.83 416: \$392062.83 416:	69198.77	2.28734	9.93512	8.93617	9.19543		66E-06	1.76E-05	4.49E-03 4.85E-03	7.63E-06	4.8782E-0
\$391549.81 4166 \$391552.35 4168 \$391552.35 4168 \$391552.17 4166 \$391638.49 4166 \$391638.08 4166 \$391638.08 4166 \$39179.20 4166 \$391698.15 4166 \$391882.58 4166 \$391882.58 4166 \$39199.14 4166 \$391574.65 4166 \$39194.49 4166 \$39194.45 4166 \$392035.62 4166 \$392035.62 4166 \$392035.62 4166 \$392035.62 4166 \$392035.62 4166	69134.68	3.06841	17.52382	14.15630	15.13886		91E-06	3.11E-05	7.68E-03	1.26E-05	7.7305E-0
931550.17 416: 931632.49 416: 931631.99 416: 931701.66 416: 931701.66 416: 931701.66 416: 931801.39 416: 931802.58 416: 931802.58 416: 931909.14 416: 931909.14 416: 931909.14 416: 931909.14 416: 931909.14 416: 931909.14 416: 931909.14 416: 931909.14 416: 931909.14 416: 931909.14 416: 931909.14 416: 931909.14 416: 931909.14 416: 931909.14 416: 931909.14 416: 931909.14 416: 931909.14 416: 931909.14 416: 931909.15 416: 931909.16 416: 931909.16 416: 931909.16 416:	69125.63	3.01125	17.91534	14.76188	15.49869		81E-06	3.18E-05	8.01E-03	1.29E-05	8.0600E-0
\$391628.49 416: \$391638.08 416: \$391638.08 416: \$39179.20 416: \$391698.15 416: \$391882.58 416: \$391882.58 416: \$391574.65 416: \$391574.65 416: \$39194.40 416: \$39194.45 416: \$392035.62 416: \$392035.62 416: \$392062.83 416: \$392075.66 416:	69135.05	2.87906	16,27397	13.68256	14.28030		60E-06	2.89E-05	7.42E-03	1.18E-05	7.4702E-0
\$9163.1.99 416: \$91704.66 416: \$91719.20 416: \$91719.20 416: \$91802.39 416: \$91802.39 416: \$91825.85 416: \$91909.14 416: \$9158.80 416: \$91909.14 416: \$9158.80 416: \$91909.14 416: \$9158.80 416: \$91909.14 416: \$91909.14 416: \$91909.14 416: \$91909.14 416: \$9109.14 416: \$9109.14 416: \$9109.14 416: \$9109.14 416: \$9109.14 416: \$9109.14 416: \$9109.14 416: \$9109.14 416: \$9109.14 416: \$9109.14 416: \$9109.14 416: \$9109.14 416: \$9109.14 416: \$9109.15 416: \$9109.15 416: \$9109.15 416:	69157.13	2.64775	13.47446	11.67370	12.11002		23E-06	2.39E-05	6.33E-03	1.00E-05	6.3730E-0
\$9168.08 416: \$91704.66 416: \$91719.20 416: \$91800.39 416: \$91802.58 416: \$91999.14 416: \$91999.14 416: \$91574.65 416: \$91994.90 416: \$92048.97 416: \$92048.97 416: \$92075.66 416: \$92075.66 416: \$92075.66 416:	69277.05	1.61237	5.53016	5.43623	5.35595		58E-06	9.81E-06	2.95E-03	4.44E-06	2.9668E-0
\$91704.66 416: \$91800.39 416: \$91800.39 416: \$91800.39 416: \$91802.58 416: \$91909.14 416: \$91574.65 416: \$9197574.65 416: \$91964.45 416: \$92035.62 416: \$92035.62 416: \$92062.83 416: \$92075.66 416:	69234.45	1.69794 1.71465	6.11975 6.27554	6.01252 6.40238	5.89338 6.02558		71E-06 74E-06	1.09E-05 1.11E-05	3.26E-03 3.47E-03	4.89E-06 5.00E-06	3.2812E-0 3.4931E-0
\$91719.20 416: \$91800.39 416: \$91800.39 416: \$91785.85 416: \$91882.58 416: \$91990.14 416: \$91588.80 416: \$91574.65 416: \$91964.45 416: \$92048.97 416: \$92048.97 416: \$920205.62 416: \$920208.83 416: \$92075.66 416:	69220.42	1.70944	6.14438	6.55964	5.91268		73E-06	1.09E-05	3.56E-03	4.90E-06	3.5782E-0
591800.39 416: 591785.85 416: 591802.58 416: 591909.14 416: 591588.80 416: 591574.65 416: 591964.45 416: 591964.45 416: 592035.62 416: 592048.97 416: 592062.83 416: 592075.66 416:	69208.89	1.72890	6.27410	6.80981	6.04702		76E-06	1.11E-05	3.70E-03	5.01E-06	3.7143E-0
\$91785.85 416: \$91882.58 416: \$91882.58 416: \$91990.14 416: \$91588.80 416: \$91574.65 416: \$91940.90 416: \$91964.45 416: \$92035.62 416: \$92048.97 416: \$92048.97 416: \$92026.83 416: \$92075.66 416:	69165.29	2.01542	8.48203	9.05131	7.98573		22E-06	1.51E-05	4.91E-03	6.62E-06	4.9366E-0
591882.58 416: 591999.14 416: 591588.80 416: 591574.65 416: 591940.90 416: 591964.45 416: 592035.62 416: 592048.97 416: 592062.83 416: 592075.66 416:	69158.77	1.75960	6.57053	7.57478	6.34934		81E-06	1.17E-05	4.11E-03	5.27E-06	4.1302E-
691909.14 4166 691588.80 4166 991574.65 4166 691964.45 4166 692035.62 4166 692048.97 4166 692075.66 4166	69172.81 69138.73	1.72957 1.65165	6.40584 5.75672	7.24684 6.83671	6.17694 5.61602		76E-06 64E-06	1.14E-05 1.02E-05	3.93E-03 3.71E-03	5.12E-06 4.66E-06	3.9518E-0 3.7275E-0
691588.80 4166 691574.65 4166 691940.90 4166 692035.62 4166 692035.62 4166 692048.97 4166 692062.83 4166 692075.66 4166	69134.22	1.60880	5.45218	6.53183	5.35131		57E-06	9.68E-06	3.54E-03	4.44E-06	3.5612E-0
591940.90 4169 591964.45 4169 592035.62 4169 592048.97 4169 592062.83 4169 592075.66 4169	69332.77	1.47725	4.53174	4.39708	4.41980		36E-06	8.04E-06	2.39E-03	3.67E-06	2.4002E-
591964.45 4169 592035.62 4169 592048.97 4169 592062.83 4169 592075.66 4169	69379.94	1.33541	3.77853	3.67583	3.70257		13E-06	6.71E-06	1.99E-03	3.07E-06	2.0066E-
592035.62 4169 592048.97 4169 592062.83 4169 592075.66 4169	69126.13	1.56673	5.12800	6.21758	5.06517		50E-06	9.10E-06	3.37E-03	4.20E-06	3.3898E-
592048.97 4169 592062.83 4169 592075.66 4169	69125.61 69140.52	1.51864 1.34388	4.80643 3.81236	5.87325 4.66917	4.78129 3.85196		43E-06 15E-06	8.53E-06 6.77E-06	3.19E-03 2.53E-03	3.96E-06 3.19E-06	3.2021E-0 2.5459E-0
692062.83 4169 692075.66 4169	69140.26	1.32272	3.69172	4.53246	3.73621		11E-06	6.55E-06	2.46E-03	3.19E-06	2.4713E-
692075.66 4169	69163.29	1.24495	3.35835	4.02174	3.38886		99E-06	5.96E-06	2.18E-03	2.81E-06	2.1932E-(
200400 00 440	69171.40	1.20938	3.19944	3.81969	3.23608		93E-06	5.68E-06	2.07E-03	2.68E-06	2.0831E-0
	69160.15	1.11964	2.72873	3.33563	2.78254		79E <b>-</b> 06	4.84E-06	1.81E-03	2.31E-06	1.8190E-
	69145.49	1.14464	2.80934	3.46427	2.85397		83E-06	4.99E-06	1.88E-03	2.37E-06	1.8891E-
	69145.49 69132.19	1.12543 1.13072	2.72376 2.71740	3.35811 3.37364	2.76553 2.74761		80E-06 81E-06	4.83E-06 4.82E-06	1.82E-03 1.83E-03	2.29E-06 2.28E-06	1.8312E- 1.8396E-
	69126.40	1.12604	2.68375	3.34060	2.70893		80E-06	4.76E-06	1.81E-03	2.25E-06	1.8216E-
	68373.67	75.22017	3.91858	2.75120	4.02156		20E-04	6.95E-06	1.49E-03	3.33E-06	1.6235E-
91453.41 416	68320.26	53.81275	3.32358	2.39339	3.40879	8.0	60E-05	5.90E-06	1.30E-03	2.83E-06	1.3935E-
	68319.55	79.34369	4.07603	3.15303	4.21981		27E-04	7.23E-06	1.71E-03	3.50E-06	1.8486E-
	68212.93	28.44112	2.38316	1.79069	2.44041		55E-05	4.23E-06	9.72E-04	2.02E-06	1.0234E-
	68168.24 68247.96	26.19041 91.37749	2.18353 3.38169	1.66362 2.72719	2.23566 3.49838		19E-05 46E-04	3.88E-06 6.00E-06	9.03E-04 1.48E-03	1.85E-06 2.90E-06	9.5037E- 1.6349E-
	68206.32	57.61665	3.16697	2.69792	3.28249		21E-05	5.62E-06	1.46E-03	2.72E-06	1.5645E-
	68224.10	38.80591	3.41357	3.00836	3.55343		20E-05	6.06E-06	1.63E-03	2.95E-06	1.7035E-
91580.58 416	68186.01	42.39272	3.09569	2.74364	3.21795		78E-05	5.49E-06	1.49E-03	2.67E-06	1.5648E-
	68110.86	81.21065	2.53073	2.20194	2.61662		30E-04	4.49E-06	1.19E-03	2.17E-06	1.3314E-
	68095.63	94.61411	2.43982	2.12187	2.52121		51E-04	4.33E-06	1.15E-03	2.09E-06	1.3091E-
	68117.46 68105.78	91.99664	2.35489	1.91936	2.42804		47E-04	4.18E-06	1.04E-03	2.01E-06	1.1948E-
	68089.54	40.51888 74.28650	2.60610 2.21439	2.38542 1.81829	2.70932 2.28283		48E-05 19E-04	4.63E-06 3.93E-06	1.29E-03 9.87E-04	2.25E-06 1.89E-06	1.3661E- 1.1113E-
	68031.65	12.43239	1.63276	1.29091	1.66944		99E-05	2.90E-06	7.01E-04	1.38E-06	7.2467E-
691468.87 416	68043.84	51.56518	2.00317	1.66034	2.06463		24E-05	3.56E-06	9.01E-04	1.71E-06	9.8869E-
91469.88 416	68026.06	49.92308	1.94646	1.62571	2.00631	7.9	98E-05	3.45E-06	8.82E-04	1.66E-06	9.6712E-
		89.99579	2.26439	2.00192	2.33927		44E-04	4.02E-06	1.09E-03	1.94E-06	1.2362E-
	68055.52	92.37702	2.20323	1.95508	2.27560		48E-04	3.91E-06	1.06E-03	1.89E-06	1.2144E-
	68055.52 68041.30	50.01927 42.76824	2.35825	2.14542	2.44390 2.21380		00E-05 84E-05	4.19E-06	1.16E-03	2.03E-06 1.84E-06	1.2504E- 1.0071E-
	68055.52 68041.30 68062.62	42.76824 80.21075	2.15020 144.69616	1.71950 28.49268	71.06640		84E-05 28E-04	3.82E-06 2.57E-04	9.33E-04 1.55E-02	1.84E-06 5.89E-05	1.0071E-0
ONCUNIT ug/m^3	68055.52 68041.30	22.2.0.0				1.,	•		02		

# **Health Risk Assessment**

## **Off Season 2040 Emissions**

#### **Estimation of On-site Area Emissions During the Off Season**

Size of area source (accounted for in AERMOD): 37,474.9 sq-meters

	On-site	On-site DPM
Season	Activity	(tons)
Off-Season	On-site Equipment*	0.003028571 tons/year

**Total Off-Season (On-site Equipment)** 3.029E-03 tons/year

Average Emission 2.750E+03 grams

8.720E-05 grams/sec 2.327E-09 grams/m2-sec

<sup>\*</sup> Multiplied CalEEMod output by 1/7 to account for reduced use during off season (1 day a month to 1 day a week).

**Diesel Vehicle Emissions (Off Season)** 

#### **Roadway Links Modeled**

Link	Truck Type	Average Speed (mph)	Emission Factor (g/mi)	Trips per Daily (in and out)	Link Length (m)	Link Length (mi)	Ave Emissions Over Link (g/day)	Ave Emissions (lbs/day)	Average Emissions (g/sec)	Emissions for all Vehicles (g/sec)
SLINE2	LHDT1	5 mph	0.024	0.0	603.9	0.38	0.000E+00	0.00E+00	0.000E+00	
	LHDT2	5 mph	0.038	0.0	603.9	0.38	0.000E+00	0.00E+00	0.000E+00	
	MHDT	5 mph	0.005	1.0	603.9	0.38	1.922E-03	4.23E-06	2.224E-08	
	HHDT	5 mph	0.011	2.0	603.9	0.38	8.096E-03	1.78E-05	9.371E-08	
	T7 Ag	5 mph	0.019	1.0	603.9	0.38	7.159E-03	1.58E-05	8.286E-08	1.99E-07
SLINE3	LHDT1	5 mph	0.024	0.0	461	0.29	0.00E+00	0.00E+00	0.00E+00	
	LHDT2	5 mph	0.038	0.0	461	0.29	0.00E+00	0.00E+00	0.00E+00	
	MHDT	5 mph	0.005	1.0	461	0.29	1.47E-03	3.23E-06	1.70E-08	
	HHDT	5 mph	0.011	2.0	461	0.29	6.18E-03	1.36E-05	7.15E-08	
	T7 Ag	5 mph	0.019	1.0	461	0.29	5.47E-03	1.20E-05	6.33E-08	1.52E-07

#### **Diesel Vehicle Emissions (Off Season)**

#### **Diesel truck Idling Emissions**

Onsite Vehicle Travel Segments	Truck Type	DPM Emission Factor (grams/trip)	Number Idling Vehicle Trips/day	Emissions (g/day)	Emissions (lb/day)	Average Emissions (g/sec)	Total Emissions for all Vehicles (g/sec)
SLINE4	LHDT1	0.0011	0.0	0.00E+00	0.00E+00	0.00E+00	
	LHDT2	0.0015	0.0	0.00E+00	0.00E+00	0.00E+00	
	MHDT	0.0005	1.0	4.56E-04	1.00E-06	5.28E-09	
	HHDT	0.0025	2.0	5.02E-03	1.11E-05	5.81E-08	
	T7 Ag	0.0025	1.0	2.51E-03	5.53E-06	2.91E-08	9.24E-08

Off-site DSL Truck Roadway Emissions (Off Season)

Segment ID	Description	% total Trips
SLINE1	Road Segment 1 – Offsite Truck Travel	100.0%
	Total	100.0%

1::::::::::::::::::::::::::::::::::::::				, L	
SLINE1	Road Segment 1 – Offsite Truck Travel	Offsite Truck Travel		100.0%	
			Total	100.0%	
Segment ID:	SLINE1				
Travel Distance:	981.3	981.3 meters			
Operations	24	24 hours/day			
	Daily Trips	<b>Emission Factor</b>	Travel Distance	Emissions	Emissions
Vehicle Class	(trips/day)	(g/mi)	(mi)	(g/day)	(a/sec)
LHDT1-DSL	0	0.012	0.61	00.00	0.00E+00
LHDT2-DSL	0	0.020	0.61	00.00	0.00E+00
MHDT-DSL	_	0.003	0.61	00.00	2.07E-08
HHDT-DSL	2	900.0	0.61	0.01	8.23E-08
T7 Ag	_	0.011	0.61	0.01	7.61E-08
Total	4	I	I	1	1.79E-07

DPM 2040

# **EMFAC2017** Running Diesel Exhaust Emissions in units of grams/mile

			Emission F	actor (g/mi)	
		5 mph	10 mph	25 mph	35 mph
LHDT1	DSL	0.0240	0.0202	0.0116	0.0091
LHDT2	DSL	0.0380	0.0331	0.0197	0.0156
MHDT	DSL	0.0051	0.0045	0.0029	0.0038
HHDT	DSL	0.0108	0.0095	0.0058	0.0078
T7 Ag	DSL	0.0191	0.0168	0.0108	0.0142

# Idling Emissions for Trucks (Emission Factors from CalEEMod\*) in units of grams/trip

	Vehicle	
Vehicle	Speed	DPM
Class	(mph)	(grams/trip)
LHDT1	Idle	0.001134
LHDT2	ldle	0.001491
MHDT	ldle	0.000456
HHDT	ldle	0.002510
T7 Ag	Idle	0.002510

<sup>\*</sup>CalEEMod Version 2020.4.0

1.79E-07 1.99E-07 8.74E-05 9.24E-08

UTM (ug/m3) 3.8484E-03 2.5386E-03 X Y 691511.55 4169004.64 691506.70 4168892.79

Annual Average Total DPM Emission Rate - Off-site Road Segment (grams/sec):
Annual Average Total DPM Emission Rate - On-site-Road Segment 1 (grams/sec):
Annual Average Total DPM Emission Rate - On-site-Road Segment 2 (grams/sec):
Annual Average Total DPM Emission Rate - On-site Truck Idle (grams/sec):

		Unit Emissions VALUES AVERAGED	Unit Emissions VALUES AVERAGED	Unit Emissions VALUES AVERAGED	Unit Emissions VALUES AVERAGED	Offsite Annual DPM Exhaust	Onsite-Road Segment 1 Annual DPM Exhaust	Onsite-Road Segment 2 Annual DPM Exhaust	On-site Truck Idle Annual DPM Exhaust	Total
		AVERAGED		On-site Truck	AVERAGED	w/Actual	w/Actual	w/Actual	w/Actual	lotai
		Offsite Truck	Travel -	Travel -	On-site Truck	Emissions	Emissions	Emissions	Emissions	DPM
X	Υ	Travel	Segment 1	Segment 2	ldle	(ug/m3)	(ug/m3)	(ug/m3)	(ug/m3)	(ug/m3)
591440.11	4168757.21	53.66444	12.48249	6.74768	12.05051	9.61E-06	2.48E-06	5.89E-04	1.11E-06	6.0263E-0
591441.12 591393.51	4168740.17 4168741.18	54.32980 28.25195	11.52916 8.51691	6.40725 5.16869	11.18675 8.43857	9.73E-06 5.06E-06	2.29E-06 1.69E-06	5.60E-04 4.51E-04	1.03E-06 7.80E-07	5.7274E-0 4.5903E-0
691554.37	4168769.24	38.34351	39.26007	14.58564	39.53836	6.87E-06	7.81E-06	1.27E-03	3.65E-06	1.2924E-0
591400.53	4168760.72	30.34146	9.64259	5.64489	9.47646	5.43E-06	1.92E-06	4.93E-04	8.76E-07	5.0132E-0
691530.82	4168750.20	60.31925	26.11319	11.12960	25.88586	1.08E-05	5.19E-06	9.72E-04	2.39E-06	9.9058E-0
591530.31	4168737.17	62.29774	23.42469	10.44974	23.50427	1.12E-05	4.66E-06	9.13E-04	2.17E-06	9.3079E-0
691538.83	4168689.06	56.44274	17.98067	8.97340	18.55927	1.01E-05	3.57E-06	7.84E-04	1.72E-06	7.9924E-0
391565.89	4168677.03	37.76047	19.89184	10.12985	20.48255	6.76E-06	3.95E-06	8.85E-04	1.89E-06	8.9747E-0
691454.65 691461.06	4168675.53 4168623.27	69.89826 78.28591	9.29499 7.79324	5.57452 4.91443	9.16801 7.88763	1.25E-05 1.40E-05	1.85E-06 1.55E-06	4.87E-04 4.29E-04	8.47E-07 7.29E-07	5.0216E-0 4.4558E-0
591421.97	4168620.26	38.24784	6.22942	4.19457	6.27747	6.85E-06	1.24E-06	3.66E-04	5.80E-07	3.7507E-0
691549.25	4168596.21	52.11165	11.40742	6.74849	11.82001	9.33E-06	2.27E-06	5.89E-04	1.09E-06	6.0218E-0
591568.30	4168594.21	39.80211	12.20102	7.43694	12.63628	7.13E-06	2.43E-06	6.50E-04	1.17E-06	6.6035E-0
91556.77	4168514.03	48.86024	8.09761	5.42105	8.40612	8.75E-06	1.61E-06	4.74E-04	7.77E-07	4.8467E-0
691511.55	4169004.64	7.30561	113.31047	43.69931	79.18092	1.31E-06	2.25E-05	3.82E-03	7.32E-06	3.8484E-0
691503.45	4169016.57	6.72656	91.34407	39.01053	64.39784	1.20E-06	1.82E-05	3.41E-03	5.95E-06	3.4330E-0
591425.07 591327.52	4169063.43 4169024.66	5.32936 8.31911	42.58665 39.21223	23.82643 17.94872	34.91513 36.73941	9.54E-07 1.49E-06	8.47E-06 7.80E-06	2.08E-03 1.57E-03	3.23E-06 3.40E-06	2.0939E-0 1.5805E-0
691447.65	4169079.61	4.58193	35.69975	21.95628	28.70481	8.20E-07	7.10E-06	1.92E-03	2.65E-06	1.9285E-0
591495.78	4169070.67	4.48762	38.63453	24.37207	29.97609	8.04E-07	7.68E-06	2.13E-03	2.77E-06	2.1402E-0
591510.69	4169078.34	4.15852	33.80486	22.81231	26.55134	7.45E-07	6.72E-06	1.99E-03	2.45E-06	2.0026E-0
391548.18	4169071.09	3.93337	34.78006	24.13675	26.48793	7.04E-07	6.91E-06	2.11E-03	2.45E-06	2.1185E-0
391583.54	4169054.48	3.94720	40.33890	27.92704	29.08731	7.07E-07	8.02E-06	2.44E-03	2.69E-06	2.4509E-0
691596.74	4169086.86	3.24662	23.90460	19.60491	19.59709	5.81E-07	4.75E-06	1.71E-03	1.81E-06	1.7197E-0
591498.39	4169122.01 4169116.58	3.34401 3.37367	20.51570	15.80307 16.40199	17.43456 17.91762	5.99E-07	4.08E-06	1.38E-03	1.61E-06 1.66E-06	1.3867E-0
691511.79 691612.82	4169116.56	2.67806	21.28115 15.29487	13.89908	13.50602	6.04E-07 4.80E-07	4.23E-06 3.04E-06	1.43E-03 1.21E-03	1.25E-06	1.4392E-0 1.2189E-0
591615.71	4169140.84	2.49671	13.12795	12.18443	11.83291	4.47E-07	2.61E-06	1.06E-03	1.09E-06	1.0685E-0
591639.97	4169187.55	2.04573	8.79023	8.59724	8.23173	3.66E-07	1.75E-06	7.51E-04	7.61E-07	7.5386E-0
691626.94	4169196.60	2.02327	8.56921	8.28247	8.06318	3.62E-07	1.70E-06	7.23E-04	7.45E-07	7.2630E-0
91546.55	4169198.77	2.28734	9.93512	8.93617	9.19543	4.10E-07	1.98E-06	7.81E-04	8.50E-07	7.8383E-0
691517.95	4169134.68	3.06841	17.52382	14.15630	15.13886	5.49E-07	3.48E-06	1.24E-03	1.40E-06	1.2420E-0
591549.81	4169125.63	3.01125	17.91534	14.76188	15.49869	5.39E-07	3.56E-06	1.29E-03	1.43E-06	1.2950E-0
591552.35 591550.17	4169135.05 4169157.13	2.87906 2.64775	16,27397 13,47446	13.68256 11.67370	14.28030 12.11002	5.16E-07 4.74E-07	3.24E-06 2.68E-06	1.20E-03 1.02E-03	1.32E-06 1.12E-06	1.2003E-0 1.0240E-0
591628.49	4169277.05	1.61237	5.53016	5.43623	5.35595	2.89E-07	1.10E-06	4.75E-04	4.95E-07	4.7675E-0
591631.99	4169255.00	1.69794	6.11975	6.01252	5.89338	3.04E-07	1.22E-06	5.25E-04	5.45E-07	5.2727E-0
91668.08	4169234.45	1.71465	6.27554	6.40238	6.02558	3.07E-07	1.25E-06	5.59E-04	5.57E-07	5.6137E-0
691704.66	4169220.42	1.70944	6.14438	6.55964	5.91268	3.06E-07	1.22E-06	5.73E-04	5.47E-07	5.7507E-0
591719.20	4169208.89	1.72890	6.27410	6.80981	6.04702	3.10E-07	1.25E-06	5.95E-04	5.59E-07	5.9697E-0
691698.15	4169165.29	2.01542	8.48203	9.05131	7.98573	3.61E-07	1.69E-06	7.91E-04	7.38E-07	7.9343E-0
691800.39 691785.85	4169158.77 4169172.81	1.75960 1.72957	6.57053 6.40584	7.57478 7.24684	6.34934 6.17694	3.15E-07 3.10E-07	1.31E-06 1.27E-06	6.62E-04 6.33E-04	5.87E-07 5.71E-07	6.6388E-0
591882.58	4169138.73	1.65165	5.75672	6.83671	5.61602	2.96E-07	1.14E-06	5.97E-04	5.19E-07	5.9916E-0
591909.14	4169134.22	1.60880	5.45218	6.53183	5.35131	2.88E-07	1.08E-06	5.71E-04	4.95E-07	5.7243E-0
691588.80	4169332.77	1.47725	4.53174	4.39708	4.41980	2.65E-07	9.01E-07	3.84E-04	4.09E-07	3.8567E-0
91574.65	4169379.94	1.33541	3.77853	3.67583	3.70257	2.39E-07	7.51E-07	3.21E-04	3.42E-07	3.2242E-0
591940.90	4169126.13	1.56673	5.12800	6.21758	5.06517	2.81E-07	1.02E-06	5.43E-04	4.68E-07	5.4489E-0
591964.45 592035.62	4169125.61 4169140.52	1.51864 1.34388	4.80643 3.81236	5.87325 4.66917	4.78129 3.85196	2.72E-07 2.41E-07	9.56E-07 7.58E-07	5.13E-04 4.08E-04	4.42E-07 3.56E-07	5.1471E-0 4.0922E-0
592048.97	4169140.26	1.32272	3.69172	4.53246	3.73621	2.37E-07	7.34E-07	3.96E-04	3.45E-07	3.9724E-0
592062.83	4169163.29	1.24495	3.35835	4.02174	3.38886	2.23E-07	6.68E-07	3.51E-04	3.13E-07	3.5251E-0
692075.66	4169171.40	1.20938	3.19944	3.81969	3.23608	2.17E-07	6.36E-07	3.34E-04	2.99E-07	3.3481E-0
592162.26	4169160.15	1.11964	2.72873	3.33563	2.78254	2.00E-07	5.43E-07	2.91E-04	2.57E-07	2.9237E-0
392164.36	4169145.49	1.14464	2.80934	3.46427	2.85397	2.05E-07	5.59E-07	3.03E-04	2.64E-07	3.0364E-0
592179.53 592194.88	4169145.49 4169132.19	1.12543 1.13072	2.72376 2.71740	3.35811 3.37364	2.76553 2.74761	2.02E-07 2.02E-07	5.42E-07 5.40E-07	2.93E-04 2.95E-04	2.56E-07 2.54E-07	2.9434E-0 2.9569E-0
392194.66 392206.67	4169126.40	1.12604	2.68375	3.34060	0.70000	2.02E-07 2.02E-07	5.40E-07 5.34E-07	2.92E-04	2.50E-07	2.9309E-0
691466.77	4168373.67	75.22017	3.91858	2.75120	2.70893 4.02156	1.35E-05	7.79E-07	2.40E-04	3.72E-07	2.5494E-0
591453.41	4168320.26	53.81275	3.32358	2.39339	3.40879	9.64E-06	6.61E-07	2.09E-04	3.15E-07	2.1968E-0
91537.75	4168319.55	79.34369	4.07603	3.15303	4.21981	1.42E-05	8.10E-07	2.75E-04	3.90E-07	2.9083E-0
691409.97	4168212.93	28.44112	2.38316	1.79069	2.44041	5.09E-06	4.74E-07	1.56E-04	2.26E-07	1.6221E-0
591405.40	4168168.24	26.19041	2.18353	1.66362	2.23566	4.69E-06	4.34E-07	1.45E-04	2.07E-07	1.5065E-0
591535.39	4168247.96	91.37749	3.38169	2.72719	3.49838	1.64E-05	6.72E-07	2.38E-04	3.23E-07	2.5558E-0
591558.74 591586.67	4168206.32 4168224.10	57.61665 38.80591	3.16697 3.41357	2.69792 3.00836	3.28249 3.55343	1.03E-05 6.95E-06	6.30E-07 6.79E-07	2.36E-04 2.63E-04	3.03E-07 3.28E-07	2.4692E-0 2.7074E-0
391580.57 391580.58	4168186.01	42.39272	3.09569	2.74364	3.21795	7.59E-06	6.15E-07	2.40E-04	2.97E-07	2.4817E-0
391545.54	4168110.86	81.21065	2.53073	2.20194	2.61662	1.45E-05	5.03E-07	1.92E-04	2.42E-07	2.0763E-0
391540.46	4168095.63	94.61411	2.43982	2.12187	2.52121	1.69E-05	4.85E-07	1.85E-04	2.33E-07	2.0301E-0
691486.13	4168117.46	91.99664	2.35489	1.91936	2.42804	1.65E-05	4.68E-07	1.68E-04	2.24E-07	1.8482E-0
91586.16	4168105.78	40.51888	2.60610	2.38542	2.70932	7.26E-06	5.18E-07	2.08E-04	2.50E-07	2.1639E-0
691480.55	4168089.54	74.28650	2.21439	1.81829	2.28283	1.33E-05	4.40E-07	1.59E-04	2.11E-07	1.7278E-0
691368.84	4168031.65	12.43239	1.63276	1.29091	1.66944	2.23E-06	3.25E-07	1.13E-04	1.54E-07	1.1547E-0
391468.87 301460.88	4168043.84	51.56518	2.00317	1.66034	2.06463	9.23E-06	3.98E-07	1.45E-04	1.91E-07	1.5486E-0
591469.88 591543.51	4168026.06 4168055.52	49.92308 89.99579	1.94646 2.26439	1.62571 2.00192	2.00631 2.33927	8.94E-06 1.61E-05	3.87E-07 4.50E-07	1.42E-04 1.75E-04	1.85E-07 2.16E-07	1.5152E-0 1.9165E-0
591543.00 591543.00	4168041.30	92.37702	2.20323	1.95508	2.27560	1.65E-05	4.38E-07	1.73E-04 1.71E-04	2.10E-07 2.10E-07	1.8797E-0
591571.44	4168062.62	50.01927	2.35825	2.14542	2.44390	8.96E-06	4.69E-07	1.87E-04	2.10E-07 2.26E-07	1.9706E-0
591452.62	4168100.71	42.76824	2.15020	1.71950	2.21380	7.66E-06	4.27E-07	1.50E-04	2.05E-07	1.5849E-0
	4168892.79	80.21075	144.69616	28.49268	71.06640	1.44E-05	2.88E-05	2.49E-03	6.57E-06	2.5386E-0
591506.70 DNCUN <b>I</b> T uç					7 11000 10					

# **Health Risk Assessment**

## **2050 Emission Estimates**

# **Health Risk Assessment**

## **Peak Season 2050 Emissions**

#### **Estimation of On-site Area Emissions During the Peak Season**

Size of area source (accounted for in AERMOD): 37,474.9 sq-meters

<b>Season</b> Peak Season	On-site Activity On-site Equipment	<b>On-site DPM</b> ( <b>tons)</b> 0.01880	tons/year
Total Peak Seasor	(On-site Equipment)	1.880E-02	tons/year
Average Emission			grams grams/sec grams/m2-sec

**Diesel Vehicle Emissions (Peak Season)** 

**Facility Operations** 

24 hrs/day, 153 days/year (seasonal)

#### **Roadway Links Modeled**

Link	Truck Type	Average Speed (mph)	Emission Factor (g/mi)	Trips per Daily (in and out)	Link Length (m)	Link Length (mi)	Ave Emissions Over Link (g/day)	Ave Emissions (lbs/day)	Average Emissions (g/sec)	Emissions for all Vehicles (g/sec)
SLINE2	LHDT1	5 mph	0.013	0.0	603.9	0.38	0.000E+00	0.00E+00	0.000E+00	
	LHDT2	5 mph	0.031	0.0	603.9	0.38	0.000E+00	0.00E+00	0.000E+00	
	MHDT	5 mph	0.005	3.0	603.9	0.38	5.541E-03	1.22E-05	6.413E-08	
	HHDT	5 mph	0.011	17.0	603.9	0.38	6.746E-02	1.49E-04	7.808E-07	
	T7 Ag	5 mph	0.020	11.0	603.9	0.38	8.137E-02	1.79E-04	9.417E-07	1.79E-06
SLINE3	LHDT1	5 mph	0.013	0.0	461	0.29	0.00E+00	0.00E+00	0.00E+00	
	LHDT2	5 mph	0.031	0.0	461	0.29	0.00E+00	0.00E+00	0.00E+00	
	MHDT	5 mph	0.005	3.0	461	0.29	4.23E-03	9.32E-06	4.90E-08	
	HHDT	5 mph	0.011	17.0	461	0.29	5.15E-02	1.13E-04	5.96E-07	
	T7 Ag	5 mph	0.020	11.0	461	0.29	6.21E-02	1.37E-04	7.19E-07	1.36E-06

#### **Diesel Vehicle Emissions (Peak Season)**

#### **Diesel truck Idling Emissions**

Onsite Vehicle Travel Segments	Truck Type	DPM Emission Factor (grams/trip)	Number Idling Vehicle Trips/day	Emissions (g/day)	Emissions (lb/day)	Average Emissions (g/sec)	Total Emissions for all Vehicles (g/sec)
SLINE4	LHDT1	0.0010	0.0	0.00E+00	0.00E+00	0.00E+00	
	LHDT2	0.0015	0.0	0.00E+00	0.00E+00	0.00E+00	
	MHDT	0.0001	3.0	2.43E-04	5.35E-07	2.81E-09	
	HHDT	0.0020	17.0	3.39E-02	7.46E-05	3.92E-07	
	T7 Ag	0.0020	11.0	2.19E-02	4.83E-05	2.54E-07	6.49E-07

Project Operations

24 hours/day

Off-site DSL Truck Roadway Emissions (Peak Season)

Segment ID	Description		% total Trips
SLINE1	Road Segment 1 – Offsite Truck Travel		100.0%
		Total	100.0%

Segment ID: SLINE1

Travel Distance: 981.3 meters
Operations 24 hours/day

	Daily Trips	<b>Emission Factor</b>	Travel Distance	<b>Emissions</b>	<b>Emissions</b>
Vehicle Class	(trips/day)	(g/mi)	(mi)	(g/day)	(g/sec)
LHDT1-DSL	0	0.008	0.61	0.00	0.00E+00
LHDT2-DSL	0	0.018	0.61	0.00	0.00E+00
MHDT-DSL	3	0.003	0.61	0.01	5.92E-08
HHDT-DSL	17	0.006	0.61	0.06	7.00E-07
T7 Ag	11	0.011	0.61	0.07	8.65E-07
Total	31	_	_	_	1.62E-06

DPM 2050

# **EMFAC2017** Running Diesel Exhaust Emissions in units of grams/mile

			<b>Emission F</b>	actor (g/mi)	
		5 mph	10 mph	25 mph	35 mph
LHDT1	DSL	0.0128	0.0119	0.0075	0.0060
LHDT2	DSL	0.0311	0.0287	0.0180	0.0143
MHDT	DSL	0.0049	0.0043	0.0028	0.0037
HHDT	DSL	0.0106	0.0094	0.0058	0.0078
T7 Ag	DSL	0.0197	0.0173	0.0111	0.0147

# Idling Emissions for Trucks (Emission Factors from CalEEMod\*) in units of grams/trip

	Vehicle	
Vehicle	Speed	DPM
Class	(mph)	(grams/trip)
LHDT1	Idle	0.000981
LHDT2	ldle	0.001544
MHDT	ldle	0.000081
HHDT	ldle	0.001993
T7 Ag	Idle	0.001993

<sup>\*</sup>CalEEMod Version 2020.4.0

Maximum DPM UTM (ug/m3) 2.3980E-02 X Y 691511.55 4169004.64 691506.70 4168892.79

1.5897E-02

Annual Average Total DPM Emission Rate - Off-site Road Segment (grams/sec):
Annual Average Total DPM Emission Rate - On-site-Road Segment 1 (grams/sec):
Annual Average Total DPM Emission Rate - On-site-Road Segment 2 (grams/sec):
Annual Average Total DPM Emission Rate - On-site Truck Idle (grams/sec):

1.62E-06 1.79E-06 5.43E-04 6.49E-07

		Unit Emissions	Unit Emissions	Unit Emissions	Unit Emissions	Offsite	Onsite-Road Segment 1	Onsite-Road Segment 2	On-site Truck Idle	
		VALUES	VALUES	VALUES	VALUES	Annual DPM		Annual DPM	Annual DPM	
		AVERAGED	AVERAGED	AVERAGED	AVERAGED	Exhaust	Exhaust	Exhaust	Exhaust	Total
			On-site Truck			w/Actual	w/Actual	w/Actual	w/Actual	
X	Υ	Offsite Truck Travel	Travel - Segment 1	Travel - Segment 2	On-site Truck Idle	Emissions	Emissions (ug/m3)	Emissions (ug/m3)	Emissions (ug/m3)	DPM (ug/m3)
91440.11	4168757.21	53.66444	12.48249	6.74768	12.05051	(ug/m3) 8.71E-05	2.23E-05	3.66E-03	7.82E-06	3.7790E-0
91441.12	4168740.17	54.32980	11.52916	6.40725	11.18675	8.82E-05	2.06E-05	3.48E-03	7.26E-06	3.5931E-0
91393.51	4168741.18	28.25195	8.51691	5.16869	8.43857	4.59E-05	1.52E-05	2.80E-03	5.47E-06	2.8714E-0
91554.37	4168769.24	38.34351	39.26007	14.58564	39.53836	6.23E-05	7.01E-05	7.92E-03	2.56E-05	8.0731E-0
91400.53	4168760.72	30.34146	9.64259	5.64489	9.47646	4.93E-05	1.72E-05	3.06E-03	6.15E-06	3.1359E-0
91530.82 91530.31	4168750.20 4168737.17	60.31925 62.29774	26.11319 23.42469	11.12960 10.44974	25.88586 23.50427	9.80E-05 1.01E-04	4.67E-05 4.19E-05	6.04E-03 5.67E-03	1.68E-05 1.52E-05	6.2010E-0 5.8290E-0
91538.83	4168689.06	56.44274	17.98067	8.97340	18.55927	9.17E-05	3.21E-05	4.87E-03	1.20E-05	5.0054E-0
91565.89	4168677.03	37.76047	19.89184	10.12985	20.48255	6.13E-05	3.55E-05	5.50E-03	1.33E-05	5.6072E-0
91454.65	4168675.53	69.89826	9.29499	5.57452	9.16801	1.14E-04	1.66E-05	3.03E-03	5.95E-06	3.1612E-0
91461.06	4168623.27	78.28591	7.79324	4.91443	7.88763	1.27E-04	1.39E-05	2.67E-03	5.12E-06	2.8131E-0
91421.97 91549.25	4168620.26 4168596.21	38.24784 52.11165	6.22942 11.40742	4.19457 6.74849	6.27747 11.82001	6.21E-05 8.46E-05	1.11E-05 2.04E-05	2.28E-03 3.66E-03	4.07E-06 7.67E-06	2.3536E-0 3.7748E-0
91568.30	4168594.21	39.80211	12.20102	7.43694	12.63628	6.46E-05	2.18E-05	4.04E-03	8.20E-06	4.1304E-0
91556.77	4168514.03	48.86024	8.09761	5.42105	8.40612	7.93E-05	1.45E-05	2.94E-03	5.45E-06	3.0411E-0
91511.55	4169004.64	7.30561	113.31047	43.69931	79.18092	1.19E-05	2.02E-04	2.37E-02	5.14E-05	2.3980E-0
91503.45	4169016.57	6.72656	91.34407	39.01053	64.39784	1.09E-05	1.63E-04	2.12E-02	4.18E-05	2.1385E-0
91425.07	4169063.43	5.32936	42.58665	23.82643	34.91513	8.65E-06	7.61E-05	1.29E-02	2.26E-05	1.3037E-0
91327.52	4169024.66	8.31911 4.58193	39.21223 35.69975	17.94872 21.95628	36.73941 28.70481	1.35E-05	7.01E-05 6.38E-05	9.74E-03 1.19E-02	2.38E-05	9.8475E-0 1.2005E-0
91447.65 91495.78	4169079.61 4169070.67	4.48762	38.63453	24.37207	29.97609	7.44E-06 7.29E-06	6.90E-05	1.32E-02	1.86E-05 1.94E-05	1.3322E-0
91510.69	4169078.34	4.15852	33.80486	22.81231	26.55134	6.75E-06	6.04E-05	1.24E-02	1.72E-05	1.2464E-0
91548.18	4169071.09	3.93337	34.78006	24.13675	26.48793	6.39E-06	6.21E-05	1.31E-02	1.72E-05	1.3184E-0
91583.54	4169054.48	3.94720	40.33890	27.92704	29.08731	6.41E-06	7.21E-05	1.52E-02	1.89E-05	1.5252E-0
91596.74	4169086.86	3.24662	23.90460	19.60491	19.59709	5.27E-06	4.27E-05	1.06E-02	1.27E-05	1.0700E-0
91498.39 91511.79	4169122.01	3.34401 3.37367	20.51570	15.80307	17.43456	5.43E-06	3.67E-05 3.80E-05	8.58E-03	1.13E-05	8.6291E-0 8.9559E-0
91612.82	4169116.58 4169124.18	2.67806	21.28115 15.29487	16.40199 13.89908	17.91762 13.50602	5.48E-06 4.35E-06	2.73E-05	8.90E-03 7.54E-03	1.16E-05 8.76E-06	7.5829E-0
91615.71	4169140.84	2.49671	13.12795	12.18443	11.83291	4.05E-06	2.35E-05	6.61E-03	7.68E-06	6.6472E-0
91639.97	4169187.55	2.04573	8.79023	8.59724	8.23173	3.32E-06	1.57E-05	4.67E-03	5.34E-06	4.6898E-0
91626.94	4169196.60	2.02327	8.56921	8.28247	8.06318	3.29E-06	1.53E-05	4.49E-03	5.23E-06	4.5184E-0
91546.55	4169198.77	2.28734	9.93512	8.93617	9.19543	3.71E-06	1.78E-05	4.85E-03	5.97E-06	4.8768E-0
91517.95 91549.81	4169134.68 4169125.63	3.06841 3.01125	17.52382 17.91534	14.15630 14.76188	15.13886 15.49869	4.98E-06 4.89E-06	3.13E-05 3.20E-05	7.68E-03 8.01E-03	9.82E-06 1.01E-05	7.7282E-0 8.0577E-0
91552.35	4169135.05	2.87906	16.27397	13.68256	14.28030	4.68E-06	2.91E-05	7.43E-03	9.26E-06	7.4680E-0
91550.17	4169157.13	2.64775	13.47446	11.67370	12.11002	4.30E-06	2.41E-05	6.33E-03	7.86E-06	6.3711E-C
91628.49	4169277.05	1.61237	5.53016	5.43623	5.35595	2.62E-06	9.88E-06	2.95E-03	3.47E-06	2.9660E-0
91631.99	4169255.00	1.69794	6.11975	6.01252	5.89338	2.76E-06	1.09E-05	3.26E-03	3.82E-06	3.2803E-0
91668.08	4169234.45	1.71465	6.27554	6.40238	6.02558	2.78E-06	1.12E-05	3.47E-03	3.91E-06	3.4922E-0
91704.66 91719.20	4169220.42	1.70944	6.14438	6.55964 6.80981	5.91268	2.78E-06	1.10E-05	3.56E-03 3.70E-03	3.84E-06 3.92E-06	3.5773E-0 3.7134E-0
91698.15	4169208.89 4169165.29	1.72890 2.01542	6.27410 8.48203	9.05131	6.04702 7.98573	2.81E-06 3.27E-06	1.12E-05 1.52E-05	4.91E-03	5.18E-06	4.9354E-0
91800.39	4169158.77	1.75960	6.57053	7.57478	6.34934	2.86E-06	1.17E-05	4.11E-03	4.12E-06	4.1293E-0
91785.85	4169172.81	1.72957	6.40584	7.24684	6.17694	2.81E-06	1.14E-05	3.93E-03	4.01E-06	3.9509E-0
91882.58	4169138.73	1.65165	5.75672	6.83671	5.61602	2.68E-06	1.03E-05	3.71E-03	3.64E-06	3.7266E-0
91909.14	4169134.22	1.60880	5.45218	6.53183	5.35131	2.61E-06	9.74E-06	3.54E-03	3.47E-06	3.5604E-0
91588.80 91574.65	4169332.77 4169379.94	1.47725 1.33541	4.53174 3.77853	4.39708 3.67583	4.41980 3.70257	2.40E-06 2.17E-06	8.10E-06 6.75E-06	2.39E-03 1.99E-03	2.87E-06 2.40E-06	2.3995E-0 2.0061E-0
91940.90	4169126.13	1.56673	5.12800	6.21758	5.06517	2.54E-06	9.16E-06	3.37E-03	3.29E-06	3.3890E-0
91964.45	4169125.61	1.51864	4.80643	5.87325	4.78129	2.47E-06	8.59E-06	3.19E-03	3.10E-06	3.2013E-0
92035.62	4169140.52	1.34388	3.81236	4.66917	3.85196	2.18E-06	6.81E-06	2.53E-03	2.50E-06	2.5453E-0
92048.97	4169140.26	1.32272	3.69172	4.53246	3.73621	2.15E-06	6.60E-06	2.46E-03	2.42E-06	2.4708E-0
92062.83	4169163.29	1.24495	3.35835	4.02174	3.38886	2.02E-06	6.00E-06	2.18E-03	2.20E-06	2.1927E-0
92075.66 92162.26	4169171.40 4169160.15	1.20938 1.11964	3.19944 2.72873	3.81969 3.33563	3.23608 2.78254	1.96E-06 1.82E-06	5.72E-06 4.88E-06	2.07E-03 1.81E-03	2.10E-06 1.81E-06	2.0826E-0 1.8186E-0
92164.36	4169145.49	1.14464	2.80934	3.46427	2.85397	1.86E-06	5.02E-06	1.88E-03	1.85E-06	1.8887E-0
92179.53	4169145.49	1.12543	2.72376	3.35811	2.76553	1.83E-06	4.87E-06	1.82E-03	1.79E-06	1.8308E-0
92194.88	4169132.19	1.13072	2.71740	3.37364	2.74761	1.84E-06	4.85E-06	1.83E-03	1.78E-06	1.8392E-0
92206.67	4169126.40	1.12604	2.68375	3.34060	2.70893	1.83E-06	4.79E-06	1.81E-03	1.76E-06	1.8212E-0
91466.77	4168373.67	75.22017 53.81275	3.91858 3.32358	2.75120 2.39339	4.02156 3.40879	1.22E-04	7.00E-06 5.94E-06	1.49E-03 1.30E-03	2.61E-06 2.21E-06	1.6247E-0
91453.41 91537.75	4168320.26 4168319.55	53.81275 79.34369	3.32358 4.07603	3.15303	3.40879 4.21981	8.74E-05 1.29E-04	5.94E-06 7.28E-06	1.71E-03	2.74E-06	1.3943E-0
91409.97	4168212.93	28.44112	2.38316	1.79069	2.44041	4.62E-05	4.26E-06	9.72E-04	1.58E-06	1.0238E-0
91405.40	4168168.24	26.19041	2.18353	1.66362	2.23566	4.25E-05	3.90E-06	9.03E-04	1.45E-06	9.5067E-0
91535.39	4168247.96	91.37749	3.38169	2.72719	3.49838	1.48E-04	6.04E-06	1.48E-03	2.27E-06	1.6366E-0
91558.74	4168206.32	57.61665	3.16697	2.69792	3.28249	9.36E-05	5.66E-06	1.46E-03	2.13E-06	1.5654E-0
91586.67	4168224.10	38.80591	3.41357	3.00836	3.55343	6.30E-05	6.10E-06	1.63E-03	2.31E-06	1.7039E-0
91580.58 91545.54	4168186.01 4168110.86	42.39272 81.21065	3.09569 2.53073	2.74364 2.20194	3.21795 2.61662	6.88E-05 1.32E-04	5.53E-06 4.52E-06	1.49E-03 1.19E-03	2.09E-06 1.70E-06	1.5653E-0 1.3330E-0
91545.54	4168095.63	94.61411	2.43982	2.12187	2.52121	1.54E-04	4.36E-06	1.19E-03	1.64E-06	1.3330E-0
91486.13	4168117.46	91.99664	2.35489	1.91936	2.42804	1.49E-04	4.21E-06	1.04E-03	1.58E-06	1.1967E-0
91586.16	4168105.78	40.51888	2.60610	2.38542	2.70932	6.58E-05	4.66E-06	1.29E-03	1.76E-06	1.3667E-0
91480.55	4168089.54	74.28650	2.21439	1.81829	2.28283	1.21E-04	3.96E-06	9.87E-04	1.48E-06	1.1128E-0
91368.84	4168031.65	12.43239	1.63276	1.29091	1.66944	2.02E-05	2.92E-06	7.01E-04	1.08E-06	7.2472E-0
91468.87	4168043.84	51.56518	2.00317	1.66034	2.06463	8.37E-05	3.58E-06	9.01E-04	1.34E-06	9.8966E-
91469.88 91543.51	4168026.06 4168055.52	49.92308 89.99579	1.94646 2.26439	1.62571 2.00192	2.00631 2.33927	8.11E-05 1.46E-04	3.48E-06 4.05E-06	8.82E-04 1.09E-03	1.30E-06 1.52E-06	9.6806E- 1.2381E-
91543.51	4168055.52	89.99579 92.37702	2.26439	1.95508	2.33927	1.46E-04 1.50E-04	4.05E-06 3.94E-06	1.09E-03 1.06E-03	1.52E-06 1.48E-06	1.2381E-0
	4168062.62	50.01927	2.35825	2.14542	2.44390	8.12E-05	4.21E-06	1.16E-03	1.59E-06	1.2513E-0
91571.44		42.76824	2.15020	1.71950	2.21380	6.95E-05	3.84E-06	9.33E-04	1.44E-06	1.0078E-0
91571.44 91452.62	4168100.71		2.10020			0.55L-05			1.112 00	
	4168892.79	80.21075	144.69616	28.49268	71.06640	1.30E-04	2.59E-04	1.55E-02	4.61E-05	1.5897E-0

# **Health Risk Assessment**

## **Off Season 2050 Emissions**

#### **Estimation of On-site Area Emissions During the Off Season**

Size of area source (accounted for in AERMOD): 37,474.9 sq-meters

	On-site	On-site PM10
Season	Activity	(tons)
Off-Season	On-site Equipment*	0.003028571 tons/year

**Total Off-Season (On-site Equipment)** 3.029E-03 tons/year

Average Emission 2.750E+03 grams

8.720E-05 grams/sec 2.327E-09 grams/m2-sec

<sup>\*</sup> Multiplied CalEEMod output by 1/7 to account for reduced use during off season (1 day a month to 1 day a week).

**Diesel Vehicle Emissions (Off Season)** 

#### **Roadway Links Modeled**

Link	Truck Type	Average Speed (mph)	Emission Factor (g/mi)	Trips per Daily (in and out)	Link Length (m)	Link Length (mi)	Ave Emissions Over Link (g/day)	Ave Emissions (lbs/day)	Average Emissions (g/sec)	Emissions for all Vehicles (g/sec)
SLINE2	LHDT1	5 mph	0.013	0.0	603.9	0.38	0.000E+00	0.00E+00	0.000E+00	
	LHDT2	5 mph	0.031	0.0	603.9	0.38	0.000E+00	0.00E+00	0.000E+00	
	MHDT	5 mph	0.005	1.0	603.9	0.38	1.847E-03	4.07E-06	2.138E-08	
	HHDT	5 mph	0.011	2.0	603.9	0.38	7.936E-03	1.75E-05	9.185E-08	
	T7 Ag	5 mph	0.020	1.0	603.9	0.38	7.397E-03	1.63E-05	8.561E-08	1.99E-07
SLINE3	LHDT1	5 mph	0.013	0.0	461	0.29	0.00E+00	0.00E+00	0.00E+00	
	LHDT2	5 mph	0.031	0.0	461	0.29	0.00E+00	0.00E+00	0.00E+00	
	MHDT	5 mph	0.005	1.0	461	0.29	1.41E-03	3.11E-06	1.63E-08	
	HHDT	5 mph	0.011	2.0	461	0.29	6.06E-03	1.33E-05	7.01E-08	
	T7 Ag	5 mph	0.020	1.0	461	0.29	5.65E-03	1.24E-05	6.54E-08	1.52E-07

#### **Diesel Vehicle Emissions (Off Season)**

#### **Diesel truck Idling Emissions**

Onsite Vehicle Travel Segments	Truck Type	DPM Emission Factor (grams/trip)	Number Idling Vehicle Trips/day	Emissions (g/day)	Emissions (lb/day)	Average Emissions (g/sec)	Total Emissions for all Vehicles (g/sec)
SLINE4	LHDT1	0.0010	0.0	0.00E+00	0.00E+00	0.00E+00	
	LHDT2	0.0015	0.0	0.00E+00	0.00E+00	0.00E+00	
	MHDT	0.0001	1.0	8.10E-05	1.78E-07	9.38E-10	
	HHDT	0.0020	2.0	3.99E-03	8.78E-06	4.61E-08	
	T7 Ag	0.0020	1.0	1.99E-03	4.39E-06	2.31E-08	7.01E-08

#### Off-site DSL Truck Roadway Emissions (Off Season)

Segment ID	Description	% total Trips
SLINE1	Road Segment 1 – Offsite Truck Travel	100.0%
	Total	100.0%

Segment ID: SLINE1

Travel Distance: 981.3 meters
Operations 24 hours/day

	Daily Trips	<b>Emission Factor</b>	Travel Distance	<b>Emissions</b>	<b>Emissions</b>
Vehicle Class	(trips/day)	(g/mi)	(mi)	(g/day)	(g/sec)
LHDT1-DSL	0	0.008	0.61	0.00	0.00E+00
LHDT2-DSL	0	0.018	0.61	0.00	0.00E+00
MHDT-DSL	1	0.003	0.61	0.00	1.97E-08
HHDT-DSL	2	0.006	0.61	0.01	8.23E-08
T7 Ag	1	0.011	0.61	0.01	7.86E-08
Total	4	_	_	_	1.81E-07

DPM 2050

# **EMFAC2017** Running Diesel Exhaust Emissions in units of grams/mile

			<b>Emission F</b>	actor (g/mi)	
		5 mph	10 mph	25 mph	35 mph
LHDT1	DSL	0.0128	0.0119	0.0075	0.0060
LHDT2	DSL	0.0311	0.0287	0.0180	0.0143
MHDT	DSL	0.0049	0.0043	0.0028	0.0037
HHDT	DSL	0.0106	0.0094	0.0058	0.0078
T7 Ag	DSL	0.0197	0.0173	0.0111	0.0147

# Idling Emissions for Trucks (Emission Factors from CalEEMod\*) in units of grams/trip

	Vehicle	
Vehicle	Speed	DPM
Class	(mph)	(grams/trip)
LHDT1	Idle	0.000981
LHDT2	ldle	0.001544
MHDT	ldle	0.000081
HHDT	ldle	0.001993
T7 Ag	Idle	0.001993

<sup>\*</sup>CalEEMod Version 2020.4.0

Maximum
DPM
(ug/m3)
3.8466E-03
69150
2.5371E-03
69150

X Y 691511.55 4169004.64 691506.70 4168892.79

Annual Average Total DPM Emission Rate - Off-site Road Segment (grams/sec):
Annual Average Total DPM Emission Rate - On-site-Road Segment 1 (grams/sec):
Annual Average Total DPM Emission Rate - On-site-Road Segment 2 (grams/sec):
Annual Average Total DPM Emission Rate - On-site Truck Idle (grams/sec):

1.81E-07 1.99E-07 8.74E-05 7.01E-08

No.   Column   Teach			Unit Emissions VALUES	Unit Emissions VALUES	Unit Emissions VALUES	Unit Emissions VALUES	Offsite Annual DPM	Onsite-Road Segment 1 Annual DPM	Onsite-Road Segment 2 Annual DPM	On-site Truck Idle Annual DPM	
Column   C			AVERAGED			AVERAGED					Total
X			O#: 11 - 1			0					DDM
9914-11 418077-27	¥	<b>Y</b>									(ug/m3)
98941-17   46970-17   44980-17   54,2000   1,00010   3,00020   3,00020   3,00020   4,0											6.0245E-04
98194.5.2   480780.2   36.3488   36.3588   36.3588   5.35868   5.25668   1.276.0   1.2											5.7258E-04
991503.22 49820.72 20.3414							5.10E-06				4.5889E-04
9691502.2 4769750.2											1.2916E-03
961532.31 416973.47											5.0116E-04 9.9010E-04
98195825 4 169800.00 95.44270 1.00007 95.00007 9											9.3037E-04
69146.06   416975.53   69.89089   9.29499   5.79402   9.18911   1.266-06   1.855-66   4.875-07   4.266-07   5.70204   4.18602.27   1.266-07   4.266-07   5.70204   4.18602.27   4.18602.2											7.9892E-04
Self Self.   Self-Self-Self-Self-Self-Self-Self-Self-	691565.89	4168677.03	37.76047	19.89184	10.12985	20.48255	6.82E-06	3.96E-06	8.85E-04	1.44E-06	8.9708E-04
Self-Light   Sel											5.0207E-04
681562.52   4169569.21   \$2.11.65   11.40742   \$2.72.00   \$7.600											4.4553E-04
Belles   1985											6.0201E-04
98195.77   48514.03   4.8600.4   6.00761   5.42105   5.40105   3.852.63   1.915.04   4.355.63   3.916.03   3.921.03   3.9											6.6014E-04
981945.45 4189016.57											4.8457E-04
698192,707   4199002,469   6.319911   3.021222   17.91672   3.71901   3.021223   17.91672   3.71901   3.021223   17.91673   3.021223   17.91673   3.021223   17.91673   3.021223   17.91673   3.021223   17.91673   3.021223   17.91673   3.021223   17.91673   3.021223   17.91673   3.021223   17.91673   3.021223   17.91673   3.021223   17.91673   3.021223   3.0212											3.8466E-03
B81912.52   416902.4 66											3.4315E-03
691416.76   480076.07   4.89193   35.69975   21.95020   23.70041   0.28.607   7.106-06   1.025-00   2.106-06   2.106-06   2.006-00											2.0932E-03 1.5797E-03
98145.73 489072.67											1.9279E-03
89195.18   490971.00   3.9337   3.77006   24.19075   26.4973   7.19076   5.920-60   2.445-03   2.040-06   2.450-06   2.445-06   2.450-06   2.45		4169070.67									2.1395E-03
691503.54 4169054.68 3.9470 40.3890 27.92704 29.96731 7.13E-07 8.02E-06 2.4E-03 2.04E-06 2.4505 691503.64 416902.01 3.34401 20.1570 15.00307 17.43456 6.04E-07 4.05E-06 1.33E-03 1.72E-06 7.718 691603.94 416912.01 3.34401 20.1570 15.00307 17.43456 6.04E-07 4.05E-06 1.33E-03 1.72E-06 7.718 691612.22 416912.18 3.34401 20.1570 15.00307 17.43456 6.04E-07 4.05E-06 1.33E-03 1.72E-06 7.718 691612.24 416912.18 2.4780 12.2E-07 13.12705 12.16443 11.83201 4.5E-07 2.61E-06 1.05E-03 8.07E-07 1.718 691613.01 4169107.55 2.04573 8.76923 8.05924 8.23173 3.70E-07 7.7586 8.30E-07 1.05E-03 8.00E-03 8.00											2.0020E-03
681566,74   4169086,66   3,24662   23,9440   19,50709   5,87E-07   4,75E-06   1,7TE-03   1,3TE-06											2.1179E-03
98148.39 4 (18912.01) 3.34401 20.51570 15.20007 17.43456 6.04E-07 4.08E-06 1.38E-03 1.22E-06 1.38E 981615.77 4 (18910.16.58 3.37397 2.28115 16.40199 17.19762 4.04E-07 3.04E-06 1.27E-03 8.47E-07 1.08E 981615.77 4 (18910.06.69 2.4897 1.389906 1.359062 4.94E-07 3.04E-06 1.27E-03 8.47E-07 1.08E 981615.87 4 (18910.06.69 2.4897 1.312793 1.328906 1.359062 4.94E-07 3.04E-06 1.27E-03 8.97E-07 1.08E 981615.87 4 (18910.06.69 2.4897 1.312793 1.328906 1.359062 4.94E-07 3.04E-06 1.27E-03 8.97E-07 1.08E 981615.87 4 (18919.07.79 2.28734 9.93512 8.03817 9.19543 4.15E-07 1.08E-06 7.23E-04 6.86E-07 7.83E 981615.87 4 (18919.07.79 2.28734 9.93512 8.03817 9.19543 4.15E-07 1.08E-06 7.23E-04 6.86E-07 7.83E 981615.95 4 (18919.07.79 2.28734 9.93512 8.03817 9.19543 4.15E-07 1.08E-06 7.23E-04 6.86E-07 7.83E 981615.95 4 (18913.06.69 3.08B41 17.52382 14.15E30 15.13886 5.54E-07 3.48E-06 1.24E-03 1.00E-06 1.24H 981615.95 4 (18913.06.69 3.08B41 17.52382 14.15E30 15.13886 5.54E-07 3.48E-06 1.26E-03 1.00E-06 1.24H 981615.95 4 (18913.06.69 3.08B41 17.52382 14.15E30 15.13886 5.54E-07 3.48E-06 1.26E-03 1.00E-06 1.24H 981615.95 4 (18913.06.69 3.08B41 17.52382 14.15E30 15.13886 5.54E-07 3.48E-06 1.26E-03 1.00E-06 1.24H 981615.95 4 (18913.06.69 3.08B41 17.52382 14.15E30 15.13886 5.54E-07 3.48E-06 1.26E-03 1.00E-06 1.24H 981615.95 4 (18913.06.69 3.08B41 17.52382 14.15E30 15.13886 5.4E-07 3.24E-06 1.26E-03 1.00E-06 1.24H 981615.95 4 (18913.06.69 3.08E-07 1.26E-06 1.24E-03 1.00E-06 1.24H 981615.95 4 (18913.06.69 3.08E-07 1.26E-06 1.26E-03 1.00E-06 1.24H 981615.99 4 (18913.06.69 3.08E-07 1.26E-06 1.24E-03 1.00E-06											2.4503E-03 1.7192E-03
691517.79   4169145.16   3.37367   21,28115   16,40199   17,91762   6.10E-07   4.23E-06   1.48E-03   1.26E-06   1.48E-07   1.21E-08   0.17E-08   0.17E-0											1.7192E-03 1.3863E-03
696165,71   46940,84   2.49671   13,12795   12,19443   1,83291   4,51E-07   2,81E-08   1,08E-03   8,30E-07   1,05E,66   61639,87   4169187,55   2,04573   8,79023   8,59724   8,23173   3,70E-07   7,75E-04   5,75E-07   7,75E-06   61639,84   4169196,76   2,22743   9,35512   8,20247   8,06518   3,68E-07   1,70E-06   7,23E-14   5,68E-07   7,26E-14   6,68E-07   7,26E-07   6,68E-07   7,26E-07   6,68E-07   7,26E-07   6,68E-07   7,26E-07   6,68E-07   7,26E-07   6,68E-07   7,26E-07   6,6											1.4388E-03
69169.97   4169197.55   2.04673   8.79023   8.59724   8.23173   3.70E-07   7.55E-08   7.51E-04   5.77E-07   7.58E   69156.65   4169196.07   2.28734   9.39512   8.99317   9.19543   4.15E-07   1.70E-08   7.23E-04   6.66E-07   7.38E-08   691517.95   4169134.68   3.06841   17.52828   14.15630   5.18660   5.5E-07   3.48E-08   1.24E-03   1.06E-08   1.24E-13   69156.81   4169125.53   3.01122   17.15334   14.75188   15.48869   5.44E-07   3.58E-08   1.29E-03   1.06E-08   1.24E-13   69156.81   4169125.53   3.01122   17.15334   14.75188   15.48869   5.44E-07   3.58E-08   1.29E-03   1.06E-08   1.24E-13   69156.81   4169125.53   3.01122   17.15334   14.75188   15.48869   5.44E-07   3.58E-08   1.29E-03   1.06E-08   1.24E-13   69156.81   4169125.53   3.01122   17.15334   14.75188   15.48869   5.4E-07   3.4E-09   1.24E-03   1.06E-08   1.24E-13   69156.81   4169125.53   3.01122   17.15334   14.75188   15.48869   5.4E-07   3.4E-09   1.24E-03   1.06E-08   1.24E-03   69168.81   4169125.75   1.24E-03   1.06E-08   1.24E-03   1.06E-08   1.24E-03   69163.19   416925.00   1.69794   6.11975   6.01252   5.89388   3.07E-07   1.22E-08   5.5E-04   4.7E-07   5.6E-08   691631.99   416925.00   1.69794   6.11975   6.01252   5.89388   3.07E-07   1.22E-08   5.5E-04   4.7E-07   5.6E-08   691704.66   4468220.42   1.70044   6.14439   6.59844   5.91288   3.0E-07   1.22E-08   5.5E-04   4.7E-07   5.6E-08   691704.66   4468220.42   1.70044   6.14439   6.19395   6											1.2186E-03
69158.89 4 169196.60											1.0682E-03
69154.65.5 4169198.77											7.5368E-04
891517.395   169193.488   3.06841   17.52382   14.15500   15.13866   5.54E-07   3.48E-06   1.24E-03   1.09E-06   1.24E-03   1.09E-06   1.29E-06   1.09E-06   1.29E-07   1.29E-06   1.29E-07											7.8363E-04
891598.18   1691326.83   3.01125   17.91534   14.76188   15.49869   5.44E-07   3.56E-06   1.29E-03   1.06E-06   1.29E-03   6.15267   6.1											1.2417E-03
89159.17   4189157.13   2.64775   13.47246   11.67370   12.11002   4.786-07   2.686-08   1.02E-03   3.49E-07   4.7866   61828.14   4189255.00   1.68727   5.58595   2.91E-07   1.10E-06   4.75E-04   3.75E-07   4.7866   61861.89   418925.50   1.69794   6.11975   6.01252   5.89338   3.07E-07   1.22E-06   5.59E-04   4.32E-07   5.6712   6.96794   6.9				17.91534	14.76188	15.49869	5.44E-07				1.2947E-03
80168.49 4169277.05 1.61237 5.53016 5.49623 5.56595 2.91E-07 1.10E-06 4.75E-04 3.76E-07 4.76E 801631.99 4169255.00 1.6974 6.1176 6.01252 5.89338 3.07E-07 1.22E-06 5.52E-04 4.13E-07 5.72F-0 80168.00 4169234.45 1.71465 6.27554 6.40238 6.02558 3.10E-07 1.25E-06 5.59E-04 4.23E-07 6.612 801704.66 4169220.42 1.70944 6.1438 6.55964 5.91268 3.00E-07 1.25E-06 5.59E-04 4.22E-07 6.612 801698.15 1.469165.29 2.01542 8.4023 9.05131 7.98573 3.64E-07 1.25E-06 5.95E-04 4.24E-07 6.988 801698.15 1.72890 6.57053 7.57478 6.39934 3.18E-07 1.13E-06 6.52E-04 4.25E-07 6.837 801786.85 1.469132.37 1.75960 6.57053 7.57478 6.39934 3.18E-07 1.13E-06 6.52E-04 4.45E-07 6.637 801908.15 1.469132.22 1.6080 5.57672 6.3867 6.1602 2.99E-07 1.14E-06 5.97E-04 3.94E-07 6.990 801909.14 1.4169134.22 1.6080 5.45218 6.53183 5.35131 2.91E-07 1.16E-06 5.97E-04 3.94E-07 6.990 801909.14 1.4169134.22 1.6080 5.45218 6.53183 5.35131 2.91E-07 1.08E-06 5.97E-04 3.94E-07 6.990 801574.65 1.46932.29 1.33541 3.77853 3.67893 3.70257 2.41E-07 7.51E-07 3.34E-04 3.0E-07 3.3857 801909.14 1.9093.20 1.33541 3.77853 3.67893 3.70257 2.41E-07 7.58E-07 1.02E-06 5.43E-04 3.9E-07 6.2478 801909.14 1.9093.20 1.59840 3.35855 4.27129 2.74E-07 9.05E-07 7.58E-07 4.08E-07 3.25E-07 6.4478 802048.97 4169134.52 1.3388 3.31236 4.66917 3.58966 2.43E-07 7.58E-07 7.58E-07 3.51E-04 3.55E-07 6.4478 802048.97 4169140.52 1.33488 3.31236 4.66917 3.35896 2.43E-07 7.58E-07 1.02E-06 5.43E-04 3.9E-07 5.6478 802048.97 4169140.52 1.33488 3.81236 4.66917 3.35896 2.43E-07 7.58E-07 3.51E-04 2.58E-07 3.55E-07 5.64E-07 3.55E-07 5.64E											1.2000E-03
891631.99 4169255.00											1.0237E-03
69168.06 4169224.45 1.71465 6.2754 6.40238 6.02558 3.10E-07 1.22E-06 5.59E-04 4.23E-07 5.6126 691701.66 416920.89 1.72890 6.27410 6.80981 6.04702 3.12E-07 1.22E-06 5.59E-04 4.23E-07 5.9126 69189.15 4169108.89 1.72890 6.27410 6.80981 6.04702 3.12E-07 1.25E-06 5.59E-04 4.24E-07 5.98E 61898.15 4169158.77 1.75990 6.57053 7.57478 6.34934 3.18E-07 1.31E-06 6.62E-04 4.45E-07 6.93E-0391785.85 4169178.31 1.72957 6.05084 7.24846 6.17694 3.13E-07 1.27E-06 6.32E-04 4.45E-07 6.350-039182.58 4169138.73 1.65165 5.75672 6.33671 5.61602 2.98E-07 1.12E-06 6.52E-04 4.45E-07 6.350-039180.15 4169138.73 1.65165 5.75672 6.33671 5.61602 2.98E-07 1.14E-06 5.37E-04 3.94E-07 5.992-039190.14 4169134.22 1.60880 5.45218 6.53185 5.35131 2.91E-07 1.08E-06 5.77E-04 3.94E-07 5.992-0391574.65 4169339.77 1.47725 4.53174 4.39708 4.41980 2.67E-07 9.01E-07 3.34E-04 2.60E-07 3.522-039180.90 4169126.13 1.56673 5.12800 6.27758 5.06517 2.33E-07 7.51E-07 3.27E-04 2.60E-07 3.22E-04 4.69379.94 1.33541 3.7583 3.7583 3.75257 2.41E-07 9.05E-06 5.43E-04 3.55E-07 5.4465-03920.56 4169140.52 1.34388 3.81226 4.66917 3.35948 6.22E-07 7.55E-07 9.55E-07 5.13E-04 3.35E-07 5.4465-03920.56 4169140.52 1.34388 3.81226 4.66917 3.35948 2.29E-07 7.55E-07 5.35E-07 4.08E-06 1.32E-08 5.33E-07 5.4465-03920.56 4169140.52 1.34388 3.81236 4.66917 3.35988 2.27E-07 5.55E-07 5.55E-07 5.35E-04 4.05E-04 2.70E-07 4.09E-04 5.27E-07 3.35E-07 5.27E-04 5.27E-07 3.35E-07 5.27E-04 5.27E-07 5.35E-07 5.27E-07 5.2											4.7663E-04 5.2714E-04
891704.66 4169220.42 1.7094 6.14438 6.55964 5.91268 3.09E-07 1.25E-06 5.75E-04 4.15E-07 5.79B-091719.20 4169208.89 1.7280 6.2710 6.08916 6.04702 3.12E-07 1.25E-06 5.95E-04 4.25E-07 5.98B-09180.39 4169158.77 1.7590 6.57053 7.57478 6.34934 3.18E-07 1.31E-06 6.62E-04 4.45E-07 6.687-091758.85 4169172.21 1.72957 6.40594 7.24684 6.17694 3.13E-07 1.27E-06 6.32E-04 4.35E-07 6.59B-09180.25B 4169138.73 1.56156 5.75672 6.36371 5.61602 2.98E-07 1.14E-06 5.37E-04 4.35E-07 6.59B-09190.91 4.469138.73 1.56156 5.75672 6.36371 5.51602 2.98E-07 1.14E-06 5.57E-04 3.98E-07 6.59B-09190.91 4.469332.77 1.4725 4.53174 4.39708 4.41990 2.67E-07 9.01E-07 3.24E-04 3.35E-07 5.59B-09190.91 4.469332.77 1.4725 4.53174 4.39708 4.41990 2.67E-07 9.01E-07 3.24E-04 2.60E-07 3.23E-07 5.39B-09190.91 4.469136.13 1.56673 5.18200 6.21758 5.05617 2.83E-07 1.02E-06 5.71E-04 3.55E-07 5.73E-091940.90 4.469126.13 1.56673 5.18200 6.21758 5.05617 2.83E-07 1.02E-06 5.71E-04 3.55E-07 5.4476 6.9039.24 4.469126.51 1.51864 4.80643 5.87225 4.76129 2.74E-07 9.5EE-07 5.13E-04 3.55E-07 5.4476 6.90205.82 4.469140.52 1.3438 3.81236 4.66917 3.85196 2.47E-07 7.55E-07 1.02E-06 5.75E-04 4.09E-04 2.0EE-07 3.09E-07 5.09E-0205.83 4.469140.26 1.32272 3.69172 4.52346 3.73621 2.99E-07 7.34E-07 3.36E-07 5.48E-04 2.0EE-07 3.91E-04 2.0EE-07 3.0EE-07 3											5.6124E-04
691719.20 4169208.89 1.72890 6.27410 6.80981 6.04702 3.12E-07 1.5EE-06 5.5EE-04 4.24E-07 5.98E 61989.15 469165.87 1.05E-06 1.05E-07 7.91E-04 4.26E-07 6.95E-07 7.93E-08 61980.39 416915.87 1.75990 6.57053 7.57478 6.34934 3.18E-07 1.31E-06 6.6EE-04 4.45E-07 6.95E-07 7.93E-08 61982.58 416913.87 1.75957 6.3506.48 7.24864 6.17694 3.15E-07 1.27E-06 6.6EE-04 4.45E-07 6.95E-07 6.95E-08 61982.58 416913.87 1.5EE-08 6.35E-04 4.45E-07 6.95E-08 61982.58 416913.87 1.5EE-08 6.35E-04 4.45E-07 6.95E-08 61980.14 4.69614.22 1.56080 5.45E-18 6.5376.6 6.33E-04 1.16E-06 5.37E-04 3.94E-07 5.99C-08 61980.14 4.69614.22 1.56080 5.45E-18 6.5318 5.35131 2.91E-07 1.05E-06 5.571E-04 3.94E-07 5.99C-08 61574.65 4.56218 6.53174 4.99708 4.41980 2.67E-07 9.01E-07 3.86E-07 5.75E-08 61574.65 4.59174 4.99708 4.41980 2.67E-07 9.01E-07 3.86E-07 3.21E-04 2.60E-07 3.85E-08 61574.65 4.69612.56 1 1.51864 4.80643 5.87225 4.76129 2.74E-07 9.55E-07 5.32E-04 3.55E-07 5.4166 820235.62 4169140.52 1.34388 3.81236 4.66917 3.85E-08 5.06517 2.83E-07 7.51E-07 9.55E-07 5.13E-04 3.35E-07 5.4166 820235.62 4169140.52 1.34388 3.81236 4.66917 3.85E-08 2.24E-07 7.34E-07 7.55E-07 3.95E-07 4.06E-04 2.75E-07 4.09E-04 2.75E-07 4.											5.7494E-04
691900,39 4169198,77 1,75960 6,57053 7,57478 6,34934 3,18E-07 1,27E-06 6,33E-04 4,35E-07 6,357 691788,85 4169172,81 1,72957 6,05964 7,24848 6,17694 3,13E-07 1,27E-06 6,33E-04 4,33E-07 5,996 691909,14 4169134,22 1,60890 5,45E-18 6,36371 5,61602 2,98E-07 1,14E-06 6,57E-04 3,95E-07 5,723 691988,80 4169332,77 1,47725 4,53174 4,39708 4,41980 2,67E-07 9,01E-07 3,84E-04 3,75E-07 5,723 691588,80 4169332,77 1,47725 4,53174 4,39708 4,41980 2,67E-07 9,01E-07 3,84E-04 3,75E-07 3,223 691574.65 416937.94 1,33541 3,77863 3,7653 3,70257 2,41E-07 7,51E-07 3,21E-04 2,80E-07 3,82E-08 619574.65 1,4169125.61 1,51864 4,80643 5,73725 4,71E-9 2,74E-07 9,56E-07 5,13E-08 69203.6,22 416914.0,52 1,34388 3,81236 4,66917 3,85E-08 2,43E-07 9,56E-07 5,13E-08 69203.6,22 416914.0,52 1,34388 3,81236 4,86917 3,85E-108 2,33E-07 7,34E-07 3,92E-08 2,33E-07 4,16916.0,25 1,34388 3,81236 4,86917 3,88E-108 2,33E-07 7,34E-07 3,92E-07 4,09E-04 2,80E-07 5,14E-08 2,00E-07 4,10E-08 4,16917.5,169 4,169	691719.20					6.04702	3.12E-07				5.9683E-04
69178.8.56 4169172.81											7.9326E-04
691882.58 4169138.73 1.65165 5.75672 6.83671 5.61602 2.98E-07 1.14E-06 5.97E-04 3.94E-07 5.990. 691909.14 4169134.22 1.60880 5.45218 6.53183 5.35131 2.91E-07 1.08E-06 5.71E-04 3.75E-07 5.732. 691588.80 4169332.77 1.47725 4.53144 4.39708 4.41980 2.67E-07 9.01E-07 3.84E-04 3.10E-07 3.855 691574.65 4169373.94 1.33541 3.57853 3.67583 3.70257 2.41E-07 7.51E-07 3.21E-04 2.80E-07 3.2328 891940.90 4169126.13 1.56673 5.12800 6.21758 5.06517 2.83E-07 1.02E-06 5.43E-04 2.80E-07 3.23E-07 891964.45 4169125.61 1.51864 4.80643 5.87325 4.76129 2.74E-07 9.56E-07 5.13E-04 3.55E-07 5.146 89203.52 4169140.52 1.34388 3.81236 4.69917 3.85196 2.49E-07 7.59E-07 4.00E-04 2.70E-07 4.099114-090.00 4.00E-07 4.009114-090.00 4.00E-07 4.00E-											6.6374E-04
69199.14 4169134.22 1,80880 5,45218 6,53183 5,35131 2,916-07 1,08E-06 5,716-04 3,75E-07 5,73S.561574.65 416933.277 1,47725 4,53174 4,39708 4,14190 2,676-07 9,016-07 3,24E-04 2,00E-07 3,22S.561574.65 4169379.94 1,33541 3,77853 3,67583 3,70257 2,41E-07 7,51E-07 3,21E-04 2,60E-07 3,22S.561574.65 4169379.94 1,13541 1,56873 5,12800 6,21758 5,06517 2,83E-07 1,02E-06 5,43E-04 3,55E-07 5,447 691964.45 4169125.61 1,51864 4,80643 5,87325 4,78129 2,74E-07 9,56E-07 5,13E-04 3,55E-07 5,447 691964.45 4169125.61 1,14684 4,80643 5,87325 4,78129 2,74E-07 9,56E-07 5,13E-04 3,55E-07 5,447 69203.62 4,169140.52 1,32872 3,89172 4,53246 3,73621 2,39E-07 7,34E-07 3,9E-04 2,26E-07 3,971 69206.28 4,169140.28 1,32272 3,89172 4,53246 3,73621 2,39E-07 7,34E-07 3,5E-04 2,26E-07 3,371 69206.28 4,169140.28 1,32272 3,89172 4,53246 3,73621 2,39E-07 7,34E-07 3,5E-04 2,26E-07 3,374 69206.28 4,169140.28 1,32272 3,89172 4,53246 3,73621 2,39E-07 6,68E-07 3,54E-04 2,27E-07 3,32F-04 2,27E-07 3,34E-04 2,27E-07 3,35E-04 2,27E-07 3,37E-04 2,27E-04 1,27E-04											5.9904E-04
691574.65 4169379.94 1.33541 3.77853 3.67533 3.70257 2.41E-Q7 7.51E-Q7 3.21E-Q4 2.60E-Q7 3.22581940.00 4169126.13 1.56673 5.12800 6.21788 5.06517 2.83E-Q7 1.02E-Q6 5.43E-Q4 3.55E-Q7 5.447691964.45 4169140.52 1.34388 3.81236 4.66917 3.85196 2.44E-Q7 7.58E-Q7 4.08E-Q4 2.70E-Q7 4.09169204.93 4169140.52 1.34388 3.81236 4.66917 3.85196 2.44E-Q7 7.58E-Q7 4.08E-Q4 2.70E-Q7 4.09169204.93 4169140.26 1.32272 3.69172 4.53246 3.73621 2.39E-Q7 7.34E-Q7 3.96E-Q4 2.67E-Q7 3.971692062.83 4169163.29 1.24495 3.36935 4.02174 3.39886 2.25E-Q7 6.68E-Q7 3.51E-Q4 2.37E-Q7 3.371692062.83 4169163.29 1.24495 3.36935 4.02174 3.39886 2.25E-Q7 6.68E-Q7 3.51E-Q4 2.37E-Q7 3.347-Q62162.26 4169171.40 1.20938 3.19944 3.81969 3.23608 2.19E-Q7 6.38E-Q7 3.34E-Q4 2.27E-Q7 3.347-Q62162.26 4169160.15 1.11964 2.72873 3.33563 2.78254 2.02E-Q7 5.43E-Q7 2.91E-Q4 1.95E-Q7 2.925-Q4 4.109145.49 1.12644 2.80934 3.46427 2.85397 2.07E-Q7 5.59E-Q7 3.035E-Q4 1.94E-Q7 2.93E-Q4 4.109145.49 1.12644 2.80934 3.46427 2.85397 2.07E-Q7 5.43E-Q7 2.93E-Q4 1.94E-Q7 2.93E-Q4 4.109145.49 1.12644 2.80934 3.34642 2.774761 2.Q4E-Q7 5.42E-Q7 2.93E-Q4 1.94E-Q7 2.94E-Q4 2.82E-Q7 4.109145.49 1.126Q4 2.68375 3.34600 2.70893 2.03E-Q7 5.34E-Q7 2.93E-Q4 1.94E-Q7 2.99E-Q4 4.10914-Q7											5.7232E-04
691940.90 4169126.13 1.56673 5.12800 6.21758 5.06517 2.83E-07 1.02E-06 5.43E-04 3.55E-07 5.1467 691964.8 4169125.61 1.51864 4.80643 5.87325 4.76129 2.74E-07 9.56E-07 5.13E-04 3.35E-07 5.1467 692035.62 4169140.52 1.34388 3.81236 4.66917 3.85196 2.43E-07 7.58E-07 4.08E-04 2.27E-07 4.091 692062.83 4169160.25 1.32272 3.989172 4.63246 3.73621 2.39E-07 7.58E-07 6.86E-07 3.51E-04 2.38E-07 3.574 692062.83 4169160.29 1.24495 3.35895 4.02174 3.338866 2.25E-07 6.68E-07 3.51E-04 2.38E-07 3.574 692075.66 4169171.40 1.20938 3.19944 3.81969 3.23608 2.19E-07 6.36E-07 3.34E-04 2.27E-07 3.347 692162.26 4169160.15 1.11964 2.72873 3.33563 2.78254 2.02E-07 5.43E-07 2.91E-04 1.95E-07 2.93E-04 692162.26 4169160.15 1.11964 2.72873 3.33563 2.78254 2.02E-07 5.43E-07 2.91E-04 1.95E-07 2.93E-04 692179.53 4169145.49 1.12543 2.72376 3.35864 2.774761 2.0E-07 5.59E-07 3.03E-04 2.00E-07 3.0356 692179.53 4169145.49 1.12643 2.72376 3.33784 2.77613 2.0E-07 5.40E-07 5.40E-07 2.93E-04 1.94E-07 2.9426 692164.8 4169132.19 1.13072 2.71740 3.37364 2.77653 2.03E-07 5.44E-07 2.92E-04 1.95E-07 2.9426 692164.8 4169132.69 1.12604 2.86875 3.34060 2.70893 2.03E-07 5.34E-07 2.92E-04 1.90E-07 2.92E-04 691453.41 4168320.26 53.81275 3.32358 2.75120 4.02156 1.36E-05 7.79E-07 2.40E-04 2.82E-07 2.5496 691453.41 4168320.26 53.81275 3.32358 2.75120 4.02156 1.36E-05 7.79E-07 2.40E-04 2.82E-07 2.5496 691453.41 4168320.26 53.81275 3.32358 2.75120 4.02156 1.36E-05 7.79E-07 2.40E-04 2.82E-07 2.5496 691455.39 4168247.96 91.37749 3.83169 2.77219 3.49838 1.65E-05 6.72E-07 2.36E-04 2.36E-07 2.96E-04 691455.39 416824.09 4168168.24 2.619041 2.18553 1.66862 2.259339 4.07603 3.55333 7.01E-06 6.16E-07 2.36E-04 2.45E-07 2.566 691505.89 4168160.14 42.93272 3.03669 2.74364 3.21795 7.66E-06 6.16E-07 2.36E-04 2.45E-07 2.566 691505.89 4168160.14 42.93272 3.03669 2.74364 3.21795 7.66E-06 6.16E-07 2.36E-04 2.45E-07 2.566 691505.89 4168160.14 42.93272 3.03669 2.74364 3.21795 7.66E-06 6.16E-07 2.36E-04 2.45E-07 2.566 691505.89 4168105.78 4168095.63 94.61411 2.43982 2.12187 2.52121 1.71E-05 4	691588.80		1.47725	4.53174			2.67E-07		3.84E-04		3.8557E-04
691964.46 4169125.61 1.51864 4.80643 5.87325 4.78129 2.74E-07 9.56E-07 5.13E-04 3.35E-07 5.146 692035.62 4169140.52 1.34388 3.81236 4.66917 3.85196 2.438E-07 7.58E-07 4.09E-04 2.70E-07 4.09E-04 692048.97 4169140.26 1.32272 3.89172 4.53246 3.78621 2.39E-07 7.58E-07 4.09E-04 2.70E-07 3.971 692062.83 4169163.29 1.22495 3.35835 4.02174 3.38868 2.25E-07 6.68E-07 3.34E-04 2.27E-07 3.524 692075.66 4169171.40 1.20938 3.19944 3.81969 3.23808 2.19E-07 6.58E-07 3.34E-04 2.27E-07 3.34E-04 692075.66 4169161.5 1.11964 2.72873 3.33563 2.78254 2.02E-07 5.59E-07 3.03E-04 1.95E-07 2.932 692162.26 4169161.5 1.11964 2.72873 3.33563 2.78254 2.02E-07 5.59E-07 3.03E-04 2.02F-07 5.99E-07 6.99E-07 2.99E-07 6.99E-07 2.99E-07 5.99E-07 2.99E-07 6.99E-07 3.09E-07 2.99E-07 6.99E-07 2.99E-07 2.99E-07 6.99E-07 2.99E-07 6.99E-07 2.99E-07 2.99E-07 6.99E-07 2.99E-07 2.99E-07 6.99E-07 2.99E-07 2.99E-07 6.99E-07 2.99E-07 2.99E											3.2234E-04
69203.6.2 4169140.52											5.4478E-04
692048.97 4169140.26 1.32272 3.69172 4.53246 3.73621 2.39E-07 7.34E-07 3.96E-04 2.62E-07 3.51E-04 692062.83 4169163.29 1.24495 3.35835 4.02174 3.38866 2.25E-07 6.68E-07 3.51E-04 2.38E-07 3.524-692075.66 4169171.40 1.20938 3.19944 3.81969 3.23608 2.19E-07 6.36E-07 3.34E-04 2.27E-07 3.34F-04 692162.26 4169160.15 1.11964 2.72873 3.33563 2.78254 2.02E-07 5.43E-07 2.91E-04 1.95E-07 2.923-692163.26 4169145.49 1.12643 2.72873 3.35634 2.7256 2.03E-07 5.42E-07 5.43E-07 2.91E-04 1.95E-07 2.923-692163.26 4169145.49 1.12643 2.7276 3.35611 2.76553 2.03E-07 5.42E-07 2.93E-04 1.94E-07 2.945-069220.667 4169126.40 1.12604 2.668375 3.34060 2.70893 2.03E-07 5.42E-07 2.92E-04 1.99E-07 2.92E-04 6.9126.67 4169126.40 1.12604 2.668375 3.34060 2.70893 2.03E-07 5.34E-07 2.92E-04 1.90E-07 2.92E-04 6.91453.41 4168320.26 53.81275 3.32358 2.75120 4.02156 1.36E-05 7.79E-07 2.40E-04 2.38E-07 2.5966-091453.41 4168320.26 53.81275 3.32358 2.79393 3.40879 9.72E-06 6.61E-07 2.75E-04 2.99E-04 2.39E-07 2.1966-091405.41 4168319.55 79.34389 4.07603 3.15303 4.21981 1.43E-05 8.10E-07 2.75E-04 2.99E-04 2.39E-07 2.1966-091405.40 4168168.24 26.19041 2.18353 1.66362 2.23566 4.73E-06 4.74E-07 1.56E-04 1.71E-07 1.50E-091405.44 416820.32 57.61665 3.16697 2.69792 3.28499 1.04E-05 6.03E-07 2.38E-04 2.49E-07 2.56E-04 6.91535.39 4168247.96 91.37749 3.38169 2.72719 3.49838 1.65E-05 6.72E-07 2.38E-04 2.49E-07 2.56E-04 6.91536.54 416810.86 81.21065 2.55073 2.20194 2.61662 1.47E-05 5.03E-07 1.92E-04 1.92E-07 2.40E-04 2.60E-07 2.40E-04 2.6											4.0913E-04
692062.83 4169163.29 1,24495 3,35835 4,02174 3,38866 2,25E-07 6,68E-07 3,51E-04 2,3EE-07 3,347-692075.66 4169171.40 1,20938 3,19944 3,81099 3,23608 2,19E-07 6,36E-07 3,34E-04 2,27E-07 3,347-692162.26 4169160.15 1,11964 2,72873 3,33563 2,78254 2,02E-07 5,43E-07 2,91E-04 1,95E-07 2,923-692164.36 4169145.49 1,14646 2,80934 3,46427 2,85397 2,07E-07 5,59E-07 3,03E-04 2,00E-07 5,09E-07 3,03E-04 2,00E-07 6,92179.53 4169145.49 1,12543 2,72376 3,35811 2,76553 2,03E-07 5,40E-07 5,40E-07 2,93E-04 1,94E-07 2,942-692194.88 4169132.19 1,13072 2,71740 3,37364 2,74761 2,04E-07 5,40E-07 5,40E-07 2,95E-04 1,93E-07 2,942-692194.88 4169132.19 1,13072 2,71740 3,37364 2,74761 2,04E-07 5,40E-07 2,95E-04 1,93E-07 2,92E-04 2,93E-04 2,93E-04 2,93E-04 2,93E-07 2,93E-04 2,93E-04 2,93E-07 2,93E-04 2,93E-07 2,93E-04 2,93E-07 2,93E-04 2,93E-07 2,93E-											3.9715E-04
692162.26 4169160.15 1.11964 2.72873 3.33563 2.78254 2.02E-07 5.43E-07 2.91E-04 1.95E-07 2.923** 692164.36 4169145.49 1.12543 2.72376 3.35811 2.76553 2.03E-07 5.42E-07 2.93E-04 1.94E-07 2.9426** 692194.88 4169132.19 1.13072 2.71740 3.37364 2.74761 2.04E-07 5.40E-07 2.95E-04 1.93E-07 2.95E** 692206.67 4169126.40 1.12604 2.88375 3.34060 2.70893 2.03E-07 5.34E-07 2.92E-04 1.90E-07 2.95E** 691466.77 4168373.67 75.22017 3.91858 2.75120 4.02156 1.36E-05 7.79E-07 2.40E-04 2.92E-07 2.95E** 691453.41 4.68320.26 53.81275 3.32358 2.39339 3.40879 9.72E-06 6.61E-07 2.09E-04 2.99E-07 2.96E** 691409.97 4168212.93 28.44112 2.38316 1.79069 2.44041 5.14E-06 4.74E-07 1.56E-04 1.71E-07 1.50E** 691405.40 4168168.24 2.61.9041 2.18353 1.66362 2.23566 4.73E-06 4.34E-07 1.35E-04 1.57E-07 1.50E** 691586.67 416820.632 57.61665 3.16697 2.69729 3.28249 1.04E-05 6.30E-07 2.36E-04 2.49E-07 2.70F** 691586.67 4168210.86 81.21065 3.48369 2.72719 3.49838 1.65E-05 6.72E-07 2.33E-04 2.49E-07 2.70F** 691586.67 416824.10 38.80591 3.41357 3.09869 2.74364 3.21795 7.66E-06 6.16E-07 2.68E-04 2.49E-07 2.70F** 691586.67 416810.86 81.21065 2.53073 2.20194 2.61662 1.47E-05 6.03E-07 2.68E-04 2.49E-07 2.70F** 691586.67 416810.86 81.21065 2.53073 2.20194 2.61662 1.47E-05 6.03E-07 2.68E-04 1.70E-07 1.90E-07 2.07F** 691586.67 416810.86 81.21065 2.53073 2.20194 2.61662 1.47E-05 6.03E-07 2.68E-04 1.70E-07 1.90E-07 2.03F** 691586.67 416810.86 81.21065 2.53073 2.20194 2.61662 1.47E-05 6.03E-07 1.92E-04 1.84E-07 2.07F** 691586.16 416810.578 40.51888 2.60610 2.38542 2.70932 7.32E-06 5.18E-07 1.92E-04 1.90E-07 2.07F** 691486.87 4168043.84 51.56518 2.00317 1.66034 2.06463 9.32E-06 3.35E-07 1.13E-04 1.17E-07 1.548* 691585.31 4168043.84 51.56518 2.00317 1.66034 2.00643 9.32E-06 3.35E-07 1.13E-04 1.17E-07 1.548* 691585.31 4168043.34 51.56518 2.00317 1.56063 2.00643 9.32E-06 3.35E-07 1.13E-04 1.17E-07 1.548* 691585.31 4168043.34 51.56518 2.00317 1.56034 2.00643 9.32E-06 3.35E-07 1.13E-04 1.17E-07 1.548* 691585.30 4168043.34 51.56518 2.00317 1.56034 2.00643 9.32E-06 3.35E-07	692062.83	4169163.29	1.24495	3.35835	4.02174	3.38886	2.25E-07	6.68E-07	3.51E-04	2.38E-07	3.5244E-04
692164.36 4169145.49 1.14464 2.80934 3.46427 2.85397 2.07E-07 5.59E-07 3.03E-04 2.00E-07 3.035E-04 692179.53 4169145.49 1.12543 2.72376 3.35811 2.76553 2.03E-07 5.42E-07 2.93E-04 1.94E-07 2.9466 692194.88 4169132.19 1.13072 2.71740 3.37364 2.74761 2.04E-07 5.40E-07 2.95E-04 1.94E-07 2.956 692206.67 4169126.40 1.12604 2.69375 3.34060 2.70893 2.03E-07 5.34E-07 2.92E-04 1.90E-07 2.95E 691466.77 4168373.67 75.22017 3.91858 2.75120 4.20156 1.36E-05 7.95E-07 2.92E-04 1.90E-07 2.92E-04 691453.41 4168320.26 53.81275 3.3258 2.39339 3.40879 9.72E-06 6.61E-07 2.09E-04 2.39E-07 2.5494 691453.41 4168320.26 53.81275 3.3258 2.39339 3.40879 9.72E-06 6.61E-07 2.09E-04 2.39E-07 2.90E 691409.97 4168212.93 28.44112 2.38316 1.79069 2.44041 5.14E-06 4.74E-07 1.56E-04 1.71E-07 1.6224 691405.40 4168168.24 26.19041 2.18353 1.66362 2.23566 4.73E-06 4.34E-07 1.45E-04 1.57E-07 1.50E 691535.39 4168247.96 91.37749 3.38169 2.72719 3.49838 1.65E-05 6.72E-07 2.38E-04 2.45E-07 2.5566 691585.74 4168206.32 57.61665 3.16697 2.69792 3.28249 1.04E-05 6.30E-07 2.36E-04 2.49E-07 2.5566 691586.67 4168224.10 38.80591 3.41357 3.00836 3.55343 7.01E-06 6.79E-07 2.36E-04 2.49E-07 2.7071 691540.46 4168108.61 42.39272 3.09569 2.74364 3.21795 7.66E-06 6.16E-07 2.05E-04 1.84E-07 2.071691540.46 4168108.63 4168168.01 42.39272 3.09569 2.74364 2.451662 1.47E-05 5.03E-07 1.95E-04 1.84E-07 2.071691540.46 4168095.63 94.61411 2.43982 2.12187 2.5211 1.71E-05 4.85E-07 1.85E-04 1.77E-07 2.031691486.13 4168117.46 91.99664 2.35489 1.91936 2.42804 1.66E-05 4.68E-07 1.85E-04 1.77E-07 2.031691486.13 4168105.78 40.51888 2.60610 2.38542 2.70932 7.32E-06 5.18E-07 2.08E-04 1.90E-07 1.7286 691486.87 4168095.52 89.99579 2.26439 2.00192 2.33927 1.63E-05 4.50E-07 1.15E-04 1.57E-07 1.566 691543.51 4168005.52 89.99579 2.26439 2.00192 2.33927 1.63E-05 4.50E-07 1.75E-04 1.64E-07 1.5164 691468.87 4168005.52 89.99579 2.26439 2.00192 2.33927 1.63E-05 4.50E-07 1.75E-04 1.64E-07 1.9176 691543.51 4168005.62 50.01927 2.36825 5.14542 2.00603 9.00E-06 4.59E-07 1.75E-04 1.64E-07 1.9176 691543.51 41	692075.66										3.3474E-04
692179.53 4169145.49 1.12543 2.72376 3.58811 2.76553 2.03E-07 5.42E-07 2.93E-04 1.94E-07 2.95E-0692206.67 4169132.19 1.13072 2.71740 3.37364 2.74761 2.04E-07 5.40E-07 5.95E-04 1.93E-07 2.95E-0692206.67 4169126.40 1.12604 2.68375 3.34060 2.70893 2.03E-07 5.34E-07 2.92E-04 1.90E-07 2.92E-04 6.91453.41 4168320.26 53.81275 3.32358 2.39339 3.40879 9.72E-06 6.61E-07 2.09E-04 2.82E-07 2.5496 6.91453.41 4168320.26 53.81275 3.32358 2.39339 3.40879 9.72E-06 6.61E-07 2.09E-04 2.89E-07 2.90E-07 2											2.9231E-04
692194.88         4169132.19         1,13072         2,71740         3,37364         2,74761         2,04E-07         5,40E-07         2,95E-04         1,93E-07         2,956           692206.67         4169126.40         1,12604         2,68375         3,34060         2,70893         2,03E-07         5,34E-07         2,92E-04         1,90E-07         2,927           691466.77         4168320.26         53,81275         3,32358         2,39339         3,40879         9,72E-06         6,61E-07         2,09E-04         2,39E-07         2,1966           691537.75         4168319.55         79,34369         4,07603         3,15303         4,21981         1,43E-05         8,10E-07         2,79E-04         2,99E-07         2,908           691409.97         4168212.93         28,44112         2,38316         1,79069         2,44041         5,14E-06         4,74E-07         1,55E-04         2,90E-07         2,908           691405.40         4168168.24         26,19041         2,18353         1,66362         2,23566         4,73E-06         4,34E-07         1,45E-04         1,57E-07         1,506           691585.87         4168246.00         91.37749         3,38169         2,27219         3,49838         1,65E-05         6,72E-07         2,36											2.9428E-04
69206.67 4169126.40 1.12604 2.68375 3.34060 2.70893 2.03E-07 5.34E-07 2.92E-04 1.90E-07 2.92T. 691466.77 4168373.67 75.22017 3.91858 2.75120 4.02156 1.36E-05 7.79E-07 2.40E-04 2.82E-07 2.5491 691453.41 4168320.26 53.81275 3.32358 2.39339 3.40879 9.72E-06 6.61E-07 2.09E-04 2.39E-07 2.1966 691537.75 4168319.55 79.34369 4.07603 3.15303 4.21981 1.43E-05 8.10E-07 2.75E-04 2.96E-07 2.908 691409.97 4168212.93 28.44112 2.38316 1.79069 2.44041 5.14E-06 4.74E-07 1.56E-04 1.71E-07 1.50E-04 691409.97 4168212.93 28.44112 2.38316 1.79069 2.44041 5.14E-06 4.74E-07 1.56E-04 1.71E-07 1.50E-04 691409.97 416824.96 91.37749 3.38169 2.72719 3.49838 1.65E-05 6.72E-07 2.38E-04 2.45E-07 2.5566 691535.39 4168247.96 91.37749 3.38169 2.72719 3.49838 1.65E-05 6.72E-07 2.38E-04 2.45E-07 2.5566 691586.67 4168206.32 57.61665 3.16697 2.69792 3.28249 1.04E-05 6.30E-07 2.36E-04 2.30E-07 2.70E-07 691580.58 4168186.01 3.80591 3.41357 3.00836 3.55343 7.01E-06 6.79E-07 2.63E-04 2.49E-07 2.70T 691580.58 4168186.01 42.39272 3.09569 2.74364 3.21795 7.66E-06 6.16E-07 2.40E-04 2.26E-07 2.70T 691540.46 4168110.86 81.21065 2.53073 2.20194 2.61662 1.47E-05 5.03E-07 1.92E-04 1.84E-07 2.07T 691540.46 4168110.86 81.21065 2.53073 2.20194 2.61662 1.47E-05 5.03E-07 1.92E-04 1.84E-07 2.07T 691586.16 4168110.86 91.99664 2.35489 1.91936 2.42804 1.66E-05 4.68E-07 1.68E-04 1.70E-07 2.03T 691486.13 4168117.46 91.99664 2.35489 1.91936 2.42804 1.66E-05 4.68E-07 1.68E-04 1.70E-07 2.03T 691480.55 4168095.63 94.61411 2.43932 2.21887 2.52121 1.71E-05 4.88E-07 1.68E-04 1.70E-07 1.72E 691480.55 4168095.63 94.61451 2.43239 1.63276 1.29091 1.66944 2.25E-06 3.25E-07 1.13E-04 1.17E-07 1.1546 691480.85 416803.84 4168031.65 12.43239 1.63276 1.29091 1.66944 2.25E-06 3.25E-07 1.13E-04 1.17E-07 1.1546 691480.85 416803.84 4168032.60 49.92308 1.94646 1.62571 2.00631 9.02E-06 3.87E-07 1.45E-04 1.45E-07 1.5486 691480.85 416803.84 4168032.60 49.92308 1.94646 1.62571 2.00631 9.02E-06 3.87E-07 1.15E-04 1.45E-07 1.5486 691480.88 4168026.06 49.92308 1.94646 1.62571 2.00631 9.02E-06 3.87E-07 1.											2.9563E-04
691453.41         4168320.26         53.81275         3.32358         2.93339         3.40879         9.72E-06         6.61E-07         2.09E-04         2.39E-07         2.1966           691537.75         4168319.55         79.34369         4.07603         3.15303         4.21981         1.43E-05         8.10E-07         2.75E-04         2.96E-07         2.9081           691409.97         4168212.93         28.44112         2.38316         1.79069         2.44041         5.14E-06         4.74E-07         1.56E-04         1.71E-07         1.6262           691405.40         4168168.24         26.19041         2.18353         1.66362         2.23566         4.73E-06         4.34E-07         1.45E-04         1.57E-07         1.506-691536.39         4.68247.96         91.37749         3.38169         2.72719         3.49838         1.65E-05         6.72E-07         2.38E-04         2.45E-07         2.5566         691586.74         4168224.10         38.80591         3.41357         3.00836         3.55343         7.01E-06         6.79E-07         2.63E-04         2.49E-07         2.7073         691586.65         4168186.01         42.39272         3.09569         2.74364         3.21795         7.66E-06         6.16E-07         2.40E-07         2.4816         691586.65		1100100 10		2.68375					2.92E-04		2.9273E-04
691537.75         4168319.55         79,34369         4,07603         3,15303         4,21981         1,43E-05         8,10E-07         2,75E-04         2,96E-07         2,908:691409.97           691409.97         4168212.93         28,44112         2,38316         1,79069         2,44041         5,14E-06         4,74E-07         1,56E-04         1,77E-07         1,50E-04           691405.40         4168168.24         26,19041         2,1853         1,66362         2,23566         4,73E-06         4,34E-07         1,45E-04         1,7E-07         1,50E-04           691535.39         4168247.96         91,37749         3,38169         2,72719         3,49838         1,65E-05         6,7EE-07         2,36E-04         2,45E-07         2,566           691586.67         4168206.32         57,61665         3,16697         2,69792         3,28249         1,04E-05         6,79E-07         2,36E-04         2,49E-07         2,707           691586.67         4168206.32         57,61665         3,16697         2,699792         3,28249         1,04E-05         6,79E-07         2,36E-04         2,30E-07         2,26E-07         2,469           691580.68         416810.86         81.21065         2,53273         3,09569         2,74364         3,21795											2.5498E-04
691409.97         4168212.93         28.44112         2.38316         1.79089         2.44041         5.14E-06         4.74E-07         1.56E-04         1.71E-07         1.6226           691405.40         4168168.24         26.19041         2.18553         1.66362         2.23566         4.73E-06         4.34E-07         1.45E-04         1.57E-07         1.50E-606           691535.39         4168247.96         91.37749         3.38169         2.72719         3.49838         1.65E-05         6.72E-07         2.36E-04         2.30E-07         2.469-60           691586.67         4168224.10         38.80591         3.41357         3.00836         3.55343         7.01E-06         6.79E-07         2.63E-04         2.30E-07         2.469-07           691580.58         4168186.01         42.39272         3.09569         2.74364         3.21795         7.66E-06         6.16E-07         2.40E-04         2.26E-07         2.4816           691580.58         4168110.86         81.21065         2.53073         2.20194         2.61662         1.47E-05         5.03E-07         1.92E-04         1.86E-07         2.08T-0           691580.64         4168105.78         94.61411         2.43982         2.12187         2.52121         1.71E-05         5.03E-07											2.1969E-04
691405.40   4168168.24   26,19041   2,18353   1,66362   2,23566   4,73E-06   4,34E-07   1,45E-04   1,57E-07   1,506-691535.39   4168247.96   91.37749   3.38169   2.72719   3.49838   1,65E-05   6,72E-07   2.38E-04   2.36E-07   2.45E-07   2.4											1.6220E-04
691536.39         4168247.96         91.37749         3.38169         2.72719         3.49838         1.65E-05         6.72E-07         2.38E-04         2.45E-07         2.5666           691558.74         4168206.32         57.61665         3.16697         2.69792         3.28249         1.04E-05         6.30E-07         2.36E-04         2.49E-07         2.70E-07         2.4696         691586.67         4168224.10         38.80591         3.41357         3.00836         3.55343         7.01E-06         6.79E-07         2.63E-04         2.49E-07         2.70F         691580.58         4168180.01         42.39272         3.09569         2.74364         3.21795         7.66E-06         6.16E-07         2.40E-04         2.26E-07         2.4816         691545.54         4168110.86         81.21065         2.53073         2.20194         2.61662         1.71E-05         5.03E-07         1.92E-04         1.84E-07         2.077         691540.46         4168110.86         81.21065         2.53073         2.21197         2.52121         1.71E-05         5.03E-07         1.92E-04         1.84E-07         2.077         691540.46         4168117.46         91.99664         2.35489         1.91936         2.42804         1.66E-05         4.68E-07         1.68E-04         1.70E-07         1.849											1.5064E-04
691586.67 4168224.10 38.80591 3.41357 3.00836 3.55343 7.01E-06 6.79E-07 2.63E-04 2.49E-07 2.707. 691580.58 4168186.01 42.39272 3.09569 2.74364 3.21795 7.66E-06 6.16E-07 2.40E-04 2.49E-07 2.707. 691540.46 416810.86 81.21065 2.53073 2.20194 2.61662 1.47E-05 5.03E-07 1.92E-04 1.84E-07 2.077. 691540.46 4168095.63 94.61411 2.43982 2.12187 2.52121 1.71E-05 4.85E-07 1.85E-04 1.77E-07 2.031. 691486.13 4168117.46 91.99664 2.35489 1.91936 2.42804 1.66E-05 4.68E-07 1.68E-04 1.70E-07 1.849. 691586.16 4168105.78 40.51888 2.60610 2.38542 2.70932 7.32E-06 5.18E-07 2.08E-04 1.90E-07 2.1644. 691480.55 4168089.54 74.28650 2.21439 1.81829 2.28283 1.34E-05 4.40E-07 1.59E-04 1.60E-07 1.728. 691368.44 4168031.65 12.43239 1.63276 1.29091 1.66944 2.25E-06 3.25E-07 1.13E-04 1.17E-07 1.548. 691468.87 4168043.84 51.56518 2.00317 1.66034 2.06463 9.32E-06 3.87E-07 1.45E-04 1.45E-07 1.516. 691543.51 416805.52 89.99579 2.26439 2.00192 2.33927 1.63E-05 4.50E-07 1.75E-04 1.60E-07 1.9176. 691543.00 4168041.30 92.37702 2.20323 1.95508 2.27560 1.67E-05 4.38E-07 1.71E-04 1.60E-07 1.9176. 691543.00 4168041.30 92.37702 2.23323 1.95508 2.27560 1.67E-05 4.89E-07 1.71E-04 1.60E-07 1.9176. 691543.00 4168041.30 92.37702 2.23323 1.95508 2.27560 1.67E-05 4.89E-07 1.71E-04 1.60E-07 1.9176. 691543.00 4168041.30 92.37702 2.23323 1.95508 2.27560 1.67E-05 4.89E-07 1.71E-04 1.60E-07 1.9176. 691543.00 4168041.30 92.37702 2.23323 1.95508 2.27560 1.67E-05 4.89E-07 1.71E-04 1.60E-07 1.9176.	691535.39										2.5565E-04
691580.58 4168186.01 42.39272 3.09569 2.74364 3.21795 7.66E-06 6.16E-07 2.40E-04 2.26E-07 2.4811 691545.54 4168110.86 81.21065 2.53073 2.20194 2.61662 1.47E-05 5.03E-07 1.92E-04 1.84E-07 2.0771 691545.54 4168110.86 91.46111 2.43982 2.12187 2.52121 1.71E-05 4.85E-07 1.92E-04 1.77E-07 2.03T1 691486.13 4168117.46 91.99664 2.35489 1.91936 2.42804 1.66E-05 4.68E-07 1.68E-04 1.70E-07 1.2848 691586.16 4168105.78 40.51888 2.60610 2.38542 2.70932 7.32E-06 5.18E-07 2.08E-04 1.90E-07 2.1644 691480.55 4168098.54 74.26650 2.21439 1.81829 2.28283 1.34E-05 4.40E-07 1.59E-04 1.60E-07 1.7284 691368.84 4168031.65 12.43239 1.63276 1.29091 1.66944 2.25E-06 3.25E-07 1.13E-04 1.17E-07 1.75E-04 691468.87 4168043.84 51.56518 2.00317 1.66034 2.06463 9.32E-06 3.28E-07 1.45E-04 1.45E-07 1.5486 691468.88 4168026.06 49.92308 1.94646 1.62571 2.00631 9.02E-06 3.87E-07 1.42E-04 1.45E-07 1.5486 691543.81 416805.52 89.99579 2.26439 2.00192 2.33927 1.63E-05 4.50E-07 1.75E-04 1.64E-07 1.9176 691543.01 4168041.30 92.37702 2.20323 1.95508 2.27560 1.67E-05 4.38E-07 1.71E-04 1.60E-07 1.9176 691543.01 4168062.62 50.01927 2.35825 2.14539 2.44390 9.04E-06 4.99E-07 1.87E-04 1.71E-07 1.57E-04 691547.04 4168062.62 50.01927 2.35825 2.14539 2.44390 9.04E-06 4.99E-07 1.87E-04 1.71E-07 1.57E	691558.74										2.4694E-04
691545.54 416810.86 81.21065 2.53073 2.20194 2.61662 1.47E-05 5.03E-07 1.92E-04 1.84E-07 2.0776 691540.46 4168095.63 94.61411 2.43982 2.12187 2.52121 1.71E-05 4.85E-07 1.85E-04 1.77E-07 2.031* 691486.13 4168117.46 91.99664 2.35489 1.91936 2.42804 1.66E-05 4.68E-07 1.68E-04 1.70E-07 1.849* 691586.16 4168105.78 40.51888 2.60610 2.38542 2.70932 7.32E-06 5.18E-07 2.08E-04 1.90E-07 2.164* 691480.55 416809.54 74.28650 2.21439 1.81829 2.28283 1.34E-05 4.40E-07 1.59E-04 1.60E-07 1.728* 691586.84 4168031.65 12.43239 1.63276 1.29091 1.66944 2.25E-06 3.25E-07 1.13E-04 1.17E-07 1.154* 691468.87 4168043.84 51.56518 2.00317 1.66034 2.06463 9.32E-06 3.98E-07 1.45E-04 1.45E-07 1.59E-04 691469.88 4168026.06 49.92308 1.94646 1.62571 2.00631 9.02E-06 3.87E-07 1.42E-04 1.41E-07 1.515* 691543.51 4168055.52 89.99579 2.26439 2.00192 2.33927 1.63E-05 4.50E-07 1.75E-04 1.64E-07 1.917* 691543.00 4168041.30 92.37702 2.20323 1.95508 2.27560 1.67E-05 4.38E-07 1.17E-04 1.67E-07 1.880* 691541.44 4168052.62 50.01927 2.35825 2.14542 2.44390 9.04E-06 4.69E-07 1.18F-04 1.71E-07 1.917*											2.7073E-04
691540.46 4168095.63 94.61411 2.43982 2.12187 2.52121 1.71E-05 4.85E-07 1.85E-04 1.77E-07 2.031-691486.13 416817.46 91.99664 2.35489 1.91936 2.42804 1.66E-05 4.68E-07 1.68E-04 1.70E-07 2.16E-04 691586.16 4168105.78 40.51888 2.60610 2.38542 2.70932 7.32E-06 5.18E-07 2.08E-04 1.90E-07 2.16E-04 691480.55 4168089.54 74.28650 2.21439 1.81829 2.28283 1.34E-05 4.40E-07 1.59E-04 1.60E-07 1.7286691368.84 4168031.65 12.43239 1.63276 1.29091 1.666944 2.25E-06 3.25E-07 1.13E-04 1.17E-07 1.5486691480.88 4168034.84 51.56518 2.00317 1.66034 2.08463 9.32E-06 3.87E-07 1.45E-04 1.45E-07 1.548669149.88 4168026.06 49.92308 1.94646 1.62571 2.00631 9.02E-06 3.87E-07 1.42E-04 1.41E-07 1.516691543.51 4168055.52 89.99579 2.26439 2.00192 2.33927 1.63E-05 4.50E-07 1.75E-04 1.64E-07 1.9176691543.00 4168041.30 92.37702 2.20323 1.95508 2.27560 1.67E-05 4.38E-07 1.71E-04 1.60E-07 1.87E-06 691543.01 4168041.30 92.37702 2.23323 1.95508 2.27560 1.67E-05 4.38E-07 1.71E-04 1.60E-07 1.87E-06 691543.01 4168062.62 50.01927 2.35825 2.14542 2.44390 9.04E-06 4.69E-07 1.78E-04 1.71E-07 1.9176											2.4816E-04
691486.13         416817.46         91.99664         2.35489         1.91936         2.42804         1.66E-05         4.68E-07         1.68E-04         1.70E-07         1.8497           691586.16         4168105.78         40.51888         2.60610         2.38542         2.70932         7.32E-06         5.8E-07         2.08E-04         1.90E-07         1.70E-07         1.72E-04         1.60E-07         1.72E-04         1.60E-07         1.72E-04         1.60E-07         1.72E-07         1.72E-											2.0770E-04 2.0311E-04
691586.16         4168105.78         40.51888         2.60610         2.38542         2.70932         7.32E-06         5.18E-07         2.08E-04         1.90E-07         2.1640           691480.55         4168089.54         74.28650         2.21439         1.81829         2.28283         1.34E-05         4.40E-07         1.59E-04         1.60E-07         1.7281           691468.87         4168031.65         12.43239         1.63276         1.29091         1.66944         2.25E-06         3.25E-07         1.13E-04         1.17E-07         1.1543           691468.87         4168043.84         51.56518         2.00317         1.66034         2.06463         9.32E-06         3.98E-07         1.45E-04         1.45E-07         1.5164           691543.51         4168055.52         89.99579         2.26439         2.00192         2.33927         1.63E-05         4.50E-07         1.75E-04         1.64E-07         1.9174           691543.00         4168041.30         92.37702         2.20323         1.95508         2.27560         1.67E-05         4.50E-07         1.75E-04         1.67E-07         1.8800           691571.44         4168062.62         50.01927         2.35825         2.14542         2.44390         9.04E-06         4.69E-07         <											1.8492E-04
691480.55 4168089.54 74.28650 2.21439 1.81829 2.28283 1.34E-05 4.40E-07 1.59E-04 1.60E-07 1.7286 691368.84 4168031.65 12.43239 1.63276 1.29091 1.666944 2.25E-06 3.25E-06 3.25E-07 1.13E-04 1.17E-07 1.5486 691468.87 4168043.84 51.56518 2.00317 1.66034 2.06463 9.32E-06 3.89E-07 1.45E-04 1.45E-07 1.5486 691469.88 4168026.06 49.92308 1.94646 1.62571 2.00631 9.02E-06 3.87E-07 1.42E-04 1.41E-07 1.5156 691543.51 4168055.52 89.99579 2.26439 2.00192 2.33927 1.63E-05 4.50E-07 1.75E-04 1.64E-07 1.9178 691543.00 4168041.30 92.37702 2.20323 1.95508 2.27560 1.67E-05 4.38E-07 1.71E-04 1.60E-07 1.87E-06 691571.44 4168062.62 50.01927 2.35825 2.14542 2.44390 9.04E-06 4.69E-07 1.87E-04 1.71E-07 1.9178 691541.44 4168062.62	691586.16	4168105.78	40.51888	2.60610	2.38542	2.70932	7.32E-06	5.18E-07	2.08E-04	1.90E-07	2.1640E-04
691468.87 4168043.84 51.56518 2.00317 1.66034 2.06463 9.32E-06 3.98E-07 1.45E-04 1.45E-07 1.5486 691469.88 4168026.06 49.92308 1.94646 1.62571 2.00631 9.02E-06 3.87E-07 1.42E-04 1.41E-07 1.5156 691543.51 4168055.52 89.99579 2.26439 2.00192 2.33927 1.63E-05 4.50E-07 1.75E-04 1.64E-07 1.9176 691543.00 4168041.30 92.37702 2.20323 1.95508 2.27560 1.67E-05 4.38E-07 1.71E-04 1.60E-07 1.88E-07 1.71E-04 1.60E-07 1.8706 691571.44 4168062.62 50.01927 2.35825 2.14542 2.44390 9.04E-06 4.69E-07 1.87E-04 1.71E-07 1.9706											1.7285E-04
691469.88 4168026.06 49.92308 1.94646 1.62571 2.00631 9.02E-06 3.87E-07 1.42E-04 1.41E-07 1.5156 (691543.51 4168055.52 89.99579 2.26439 2.00192 2.33927 1.63E-05 4.50E-07 1.75E-04 1.64E-07 1.9176 (691543.00 4168041.30 92.37702 2.20323 1.95508 2.27560 1.67E-05 4.38E-07 1.71E-04 1.60E-07 1.87E-07 1.9176 (691571.44 4168062.62 50.01927 2.35825 2.14542 2.44390 9.04E-06 4.69E-07 1.87E-04 1.71E-07 1.9176 (691571.44 4168062.62 50.01927 2.35825 2.14542 2.44390 9.04E-06 4.69E-07 1.87E-04 1.71E-07 1.9176 (691571.44 4168062.62 50.01927 2.35825 2.14542 2.44390 9.04E-06 4.69E-07 1.87E-04 1.71E-07 1.9176 (691571.44 4168062.62 50.01927 2.35825 2.14542 2.44390 9.04E-06 4.69E-07 1.87E-04 1.71E-07 1.9176 (691571.44 4168062.62 50.01927 2.35825 2.14542 2.44390 9.04E-06 4.69E-07 1.87E-04 1.71E-07 1.9176 (691571.44 4168062.62 50.01927 2.35825 2.14542 2.44390 9.04E-06 4.69E-07 1.87E-04 1.71E-07 1.9176 (691571.44 4168062.62 50.01927 2.35825 2.14542 2.44390 9.04E-06 4.69E-07 1.87E-04 1.71E-07 1.9176 (691571.44 4168062.62 50.01927 2.35825 2.14542 2.44390 9.04E-06 4.69E-07 1.87E-04 1.71E-07 1.9176 (691571.44 4168062.62 50.01927 2.35825 2.14542 2.44390 9.04E-06 4.69E-07 1.87E-04 1.71E-07 1.9176 (691571.44 4168062.62 50.01927 2.35825 2.14542 2.44390 9.04E-06 4.69E-07 1.87E-04 1.71E-07 1.9176 (691571.44 4168062.62 50.01927 2.35825 2.14542 2.44390 9.04E-06 4.69E-07 1.87E-04 1.71E-07 1.9176 (691571.44 4168062.62 50.01927 2.35825 2.14542 2.44390 9.04E-06 4.69E-07 1.87E-04 1.71E-07 1.9176 (691571.44 4168062.62 50.01927 2.35825 2.14542 2.44390 9.04E-06 4.69E-07 1.87E-04 1.71E-07 1.9176 (691571.44 4168062.62 50.01927 2.35825 2.14542 2.44390 9.04E-06 4.69E-07 1.87E-04 1.71E-07 1.9176 (691571.44 4168062.62 50.01927 2.35825 2.14542 2.44390 9.04E-06 4.69E-07 1.87E-04 1.71E-07 1.9176 (691571.44 4168062.62 50.01927 2.35825 2.14542 2.44390 9.04E-06 4.69E-07 1.87E-07 1.87E-04 1.71E-07 1.9176 (691571.44 4168062.62 50.01927 2.35825 2.14542 2.44390 9.04E-06 4.69E-07 1.87E-07 1.9176 (691571.44 4168062.62 50.01927 2.35825 2.14542 2.44390 9.04E-06 4.69E-07 1.87E											1.1545E-04
691543.51 4168055.52 89,99579 2,26439 2,00192 2,33927 1,63E-05 4,50E-07 1,75E-04 1,64E-07 1,917: 691543.00 4168041.30 92,37702 2,20323 1,95508 2,27560 1,67E-05 4,38E-07 1,71E-04 1,60E-07 1,880: 691571,44 4168062.62 50,01927 2,35825 2,14542 2,44390 9,04E-06 4,69E-07 1,87E-04 1,71E-07 1,970:											1.5489E-04
691543.00 4168041.30 92.37702 2.20323 1.95508 2.27560 1.67E-05 4.38E-07 1.71E-04 1.60E-07 1.880 691571.44 4168062.62 50.01927 2.35825 2.14542 2.44390 9.04E-06 4.69E-07 1.87E-04 1.71E-07 1.9708											1.5156E-04 1.9175E-04
691571.44 4168062.62 50.01927 2.35825 2.14542 2.44390 9.04E-06 4.69E-07 1.87E-04 1.71E-07 1.9708											1.8807E-04
	691571.44										1.9708E-04
	691452.62		42.76824	2.15020		2.21380	7.73E-06	4.28E-07			1.5851E-04
			80.21075	144.69616	28.49268	71.06640	1.45E-05	2.88E-05	2.49E-03	4.98E-06	2.5371E-03
CONCUNIT ug/m^3 DEPUNIT g/m^2											

ATTACHMENT B
Health Risk Assessment (Dust-generating Almond Processing Operations)

#### **Cancer Risk from Almond Hulling Operations**

#### **Almond Processing Emissions Profile Applied**

Maximum Cancer Risk 9.65250

UTM 691506.7, 4168892.79

Receptor On-site residential receptor (REC #81)

Maximum Cancer Risk Offsite 5.64610

UTM 691511.55, 4169004.64

Receptor Off-site residential receptor (REC #16)

*HARP -	- HRACalc v221	118 6/8/2022 7	7:16:31 AM - Cai	ncer Risk - Input F	File: F:\AS_HRA\HRA (v3)\HARP\AS\hra\HullAllHRAInput.h	nra
REC	GRP	Χ	Υ	RISK_SUM	SCENARIO	Cancer Risk per Million
1	ALL	691440.11	4168757.21	8.23E-07	70YrCancerDerived InhSoilDermMMilk FAH16to70	0.82290
2	ALL	691441.12	4168740.17	7.74E-07	70YrCancerDerived_InhSoilDermMMilk_FAH16to70	0.77364
3	ALL	691393.51	4168741.18	5.56E-07	70YrCancerDerived_InhSoilDermMMilk_FAH16to70	0.55585
4	ALL	691554.37	4168769.24	4.11E-06	70YrCancerDerived_InhSoilDermMMilk_FAH16to70	4.10600
5	ALL	691400.53	4168760.72	6.27E-07	70YrCancerDerived_InhSoilDermMMilk_FAH16to70	0.62742
6	ALL	691530.82	4168750.2	2.30E-06	70YrCancerDerived_InhSoilDermMMilk_FAH16to70	2.30230
7	ALL	691530.31	4168737.17	2.11E-06	70YrCancerDerived_InhSoilDermMMilk_FAH16to70	2.11150
8	ALL	691538.83	4168689.06	1.77E-06	70YrCancerDerived_InhSoilDermMMilk_FAH16to70	1.76520
9	ALL	691565.89	4168677.03	2.09E-06	70YrCancerDerived_InhSoilDermMMilk_FAH16to70	2.09310
10	ALL	691454.65	4168675.53	6.67E-07	70YrCancerDerived_InhSoilDermMMilk_FAH16to70	0.66738
11	ALL	691461.06	4168623.27	6.03E-07	70YrCancerDerived_InhSoilDermMMilk_FAH16to70	0.60271
12	ALL	691421.97	4168620.26	4.48E-07	70YrCancerDerived_InhSoilDermMMilk_FAH16to70	0.44780
13	ALL	691549.25	4168596.21	1.13E-06	70YrCancerDerived_InhSoilDermMMilk_FAH16to70	1.12930
14	ALL	691568.3	4168594.21	1.24E-06	70YrCancerDerived_InhSoilDermMMilk_FAH16to70	1.23920
15	ALL	691556.77	4168514.03	7.94E-07	70YrCancerDerived_InhSoilDermMMilk_FAH16to70	0.79379
16	ALL	691511.55	4169004.64	5.65E-06	70YrCancerDerived_InhSoilDermMMilk_FAH16to70	5.64610
17	ALL	691503.45	4169016.57	4.76E-06	70YrCancerDerived_InhSoilDermMMilk_FAH16to70	4.76370
18	ALL	691425.07	4169063.43	2.94E-06	70YrCancerDerived_InhSoilDermMMilk_FAH16to70	2.93550
19	ALL	691327.52	4169024.66	3.85E-06	70YrCancerDerived_InhSoilDermMMilk_FAH16to70	3.84620
20	ALL	691447.65	4169079.61	2.43E-06	70YrCancerDerived_InhSoilDermMMilk_FAH16to70	2.43320
21	ALL	691495.78	4169070.67	2.38E-06	70YrCancerDerived_InhSoilDermMMilk_FAH16to70	2.38320
22	ALL	691510.69	4169078.34	2.10E-06	70YrCancerDerived_InhSoilDermMMilk_FAH16to70	2.09610
23	ALL	691548.18	4169071.09	2.03E-06	70YrCancerDerived_InhSoilDermMMilk_FAH16to70	2.02850
24	ALL	691583.54	4169054.48	2.11E-06	70YrCancerDerived_InhSoilDermMMilk_FAH16to70	2.11170
25	ALL	691596.74	4169086.86	1.47E-06	70YrCancerDerived_InhSoilDermMMilk_FAH16to70	1.47310
26	ALL	691498.39	4169122.01	1.44E-06	70YrCancerDerived_InhSoilDermMMilk_FAH16to70	1.44210
27	ALL	691511.79	4169116.58	1.46E-06	70YrCancerDerived_InhSoilDermMMilk_FAH16to70	1.46410
28	ALL	691612.82	4169124.18	1.05E-06	70YrCancerDerived_InhSoilDermMMilk_FAH16to70	1.04520
29	ALL	691615.71	4169140.84	9.26E-07	70YrCancerDerived_InhSoilDermMMilk_FAH16to70	0.92589
30	ALL	691639.97	4169187.55	6.58E-07	70YrCancerDerived_InhSoilDermMMilk_FAH16to70	0.65778
31	ALL	691626.94	4169196.6	6.49E-07	70YrCancerDerived_InhSoilDermMMilk_FAH16to70	0.64876
32	ALL	691546.55	4169198.77	7.68E-07	70YrCancerDerived_InhSoilDermMMilk_FAH16to70	0.76793
33	ALL	691517.95	4169134.68	1.25E-06	70YrCancerDerived_InhSoilDermMMilk_FAH16to70	1.25090
34	ALL	691549.81	4169125.63	1.24E-06	70YrCancerDerived_InhSoilDermMMilk_FAH16to70	1.24420
35	ALL	691552.35	4169135.05	1.15E-06	70YrCancerDerived_InhSoilDermMMilk_FAH16to70	1.15080
36	ALL	691550.17	4169157.13	9.89E-07	70YrCancerDerived_InhSoilDermMMilk_FAH16to70	0.98949
37	ALL	691628.49	4169277.05	4.43E-07	70YrCancerDerived_InhSoilDermMMilk_FAH16to70	0.44337
38	ALL	691631.99	4169255	4.84E-07	70YrCancerDerived_InhSoilDermMMilk_FAH16to70	0.48416
39	ALL	691668.08	4169234.45	4.89E-07	70YrCancerDerived_InhSoilDermMMilk_FAH16to70	0.48900
40	ALL	691704.66	4169220.42	4.80E-07	70YrCancerDerived_InhSoilDermMMilk_FAH16to70	0.48025
41	ALL	691719.2	4169208.89	4.93E-07	70YrCancerDerived_InhSoilDermMMilk_FAH16to70	0.49255
42	ALL	691698.15	4169165.29	6.38E-07	70YrCancerDerived_InhSoilDermMMilk_FAH16to70	0.63801
43	ALL	691800.39	4169158.77	5.29E-07	70YrCancerDerived_InhSoilDermMMilk_FAH16to70	0.52949
44	ALL	691785.85	4169172.81	5.16E-07	70YrCancerDerived_InhSoilDermMMilk_FAH16to70	0.51600
45	ALL	691882.58	4169138.73	4.76E-07	70YrCancerDerived_InhSoilDermMMilk_FAH16to70	0.47560
46	ALL	691909.14	4169134.22	4.58E-07	70YrCancerDerived_InhSoilDermMMilk_FAH16to70	0.45792
47	ALL	691588.8	4169332.77	3.78E-07	70YrCancerDerived_InhSoilDermMMilk_FAH16to70	0.37829
48	ALL	691574.65	4169379.94	3.22E-07	70YrCancerDerived_InhSoilDermMMilk_FAH16to70	0.32210
49	ALL	691940.9	4169126.13	4.43E-07	70YrCancerDerived_InhSoilDermMMilk_FAH16to70	0.44260
50	ALL	691964.45	4169125.61	4.22E-07	70YrCancerDerived_InhSoilDermMMilk_FAH16to70	0.42174
51	ALL	692035.62	4169140.52	3.45E-07	70YrCancerDerived_InhSoilDermMMilk_FAH16to70	0.34511
52	ALL	692048.97	4169140.26	3.36E-07	70YrCancerDerived_InhSoilDermMMilk_FAH16to70	0.33597
53	ALL	692062.83	4169163.29	3.06E-07	70YrCancerDerived_InhSoilDermMMilk_FAH16to70	0.30592

54	ALL	692075.66	4169171.4	2.92E-07	70YrCancerDerived_InhSoilDermMMilk_FAH16to70	0.29203
55	ALL	692162.26	4169160.15	2.56E-07	70YrCancerDerived_InhSoilDermMMilk_FAH16to70	0.25619
56	ALL	692164.36	4169145.49	2.64E-07	70YrCancerDerived_InhSoilDermMMilk_FAH16to70	0.26384
57	ALL	692179.53	4169145.49	2.56E-07	70YrCancerDerived_InhSoilDermMMilk_FAH16to70	0.25645
58	ALL	692194.88	4169132.19	2.57E-07	70YrCancerDerived_InhSoilDermMMilk_FAH16to70	0.25654
59	ALL	692206.67	4169126.4	2.54E-07	70YrCancerDerived_InhSoilDermMMilk_FAH16to70	0.25399
60	ALL	691466.77	4168373.67	3.42E-07	70YrCancerDerived_InhSoilDermMMilk_FAH16to70	0.34204
61	ALL	691453.41	4168320.26	2.87E-07	70YrCancerDerived_InhSoilDermMMilk_FAH16to70	0.28744
62	ALL	691537.75	4168319.55	3.82E-07	70YrCancerDerived_InhSoilDermMMilk_FAH16to70	0.38216
63	ALL	691409.97	4168212.93	2.00E-07	70YrCancerDerived_InhSoilDermMMilk_FAH16to70	0.20006
64	ALL	691405.4	4168168.24	1.84E-07	70YrCancerDerived_InhSoilDermMMilk_FAH16to70	0.18366
65	ALL	691535.39	4168247.96	3.15E-07	70YrCancerDerived_InhSoilDermMMilk_FAH16to70	0.31470
66	ALL	691558.74	4168206.32	2.98E-07	70YrCancerDerived_InhSoilDermMMilk_FAH16to70	0.29781
67	ALL	691586.67	4168224.1	3.27E-07	70YrCancerDerived_InhSoilDermMMilk_FAH16to70	0.32693
68	ALL	691580.58	4168186.01	2.94E-07	70YrCancerDerived_InhSoilDermMMilk_FAH16to70	0.29419
69	ALL	691545.54	4168110.86	2.35E-07	70YrCancerDerived_InhSoilDermMMilk_FAH16to70	0.23450
70	ALL	691540.46	4168095.63	2.25E-07	70YrCancerDerived_InhSoilDermMMilk_FAH16to70	0.22533
71	ALL	691486.13	4168117.46	2.12E-07	70YrCancerDerived_InhSoilDermMMilk_FAH16to70	0.21154
72	ALL	691586.16	4168105.78	2.47E-07	70YrCancerDerived_InhSoilDermMMilk_FAH16to70	0.24651
73	ALL	691480.55	4168089.54	1.98E-07	70YrCancerDerived_InhSoilDermMMilk_FAH16to70	0.19826
74	ALL	691368.84	4168031.65	1.36E-07	70YrCancerDerived_InhSoilDermMMilk_FAH16to70	0.13577
75	ALL	691468.87	4168043.84	1.78E-07	70YrCancerDerived_InhSoilDermMMilk_FAH16to70	0.17818
76	ALL	691469.88	4168026.06	1.73E-07	70YrCancerDerived_InhSoilDermMMilk_FAH16to70	0.17324
77	ALL	691543.51	4168055.52	2.09E-07	70YrCancerDerived_InhSoilDermMMilk_FAH16to70	0.20888
78	ALL	691543	4168041.3	2.03E-07	70YrCancerDerived_InhSoilDermMMilk_FAH16to70	0.20302
79	ALL	691571.44	4168062.62	2.21E-07	70YrCancerDerived_InhSoilDermMMilk_FAH16to70	0.22058
80	ALL	691452.62	4168100.71	1.89E-07	70YrCancerDerived_InhSoilDermMMilk_FAH16to70	0.18911
81	ALL	691506.7	4168892.79	9.65E-06	70YrCancerDerived_InhSoilDermMMilk_FAH16to70	9.65250

## NonCancerChronic from Almond Hulling Operations Almond Processing Emissions Profile Applied

Chronic Max HI UTM Receptor 0.31293 691506.7, 4168892.79 On-site residential receptor (REC #81)

Chronic Max HI at Offsite Receptor
UTM 691511.55, 4169004.64
Receptor Off-site residential receptor (REC #16)

*HARP - I	*HARP - HRACalc v22118 6/8/2022 7:16:31 AM - Chronic Risk - Input File: F:\AS_HRA\HRA (v3\\HARP\AS\hra\HullAllhRaInput.hra																		
REC	GRP	X	Υ	SCENARIO	CV	CNS	IMMUN		SILV	REPRO/DE		SKIN	EYE	BONE/TEE			ODOR	GENERAL	
1	ALL	691440.11	4168757.21	NonCancerChronicDerived_InhSoilDermMMilk	1.43E-02			1.39E-03 5									0.00E+00		
3	ALL ALL	691441.12 691393.51	4168740.17 4168741.18	NonCancerChronicDerived_InhSoilDermMMilk NonCancerChronicDerived_InhSoilDermMMilk	1.34E-02 9.64E-03	2.51E-02 1.80E-02	0.00E+00 0.00E+00	1.30E-03 5 9.36E-04 3		1.45E-02 1.04E-02	1.43E-02 1.03E-02		0.00E+00 0.00E+00	0.00E+00 0.00E+00	0.00E+00 0.00E+00	7.83E-04 5.63E-04	0.00E+00 0.00E+00	0.00E+00 0.00E+00	
4	ALL	691554.37	4168769.24	NonCancerChronicDerived InhSoilDermMMilk	7.12E-02	1.33E-01	0.00E+00		2.85E-05	7.71E-02	7.61E-02	7.12E-02	0.00E+00	0.00E+00	0.00E+00	4.16E-03	0.00E+00	0.00E+00	1.33E-01
5	ALL	691400.53	4168760.72	NonCancerChronicDerived_InhSoilDermMMilk	1.09E-02	2.03E-02	0.00E+00	1.06E-03 4		1.18E-02	1.16E-02		0.00E+00	0.00E+00	0.00E+00	6.35E-04	0.00E+00	0.00E+00	
6	ALL	691530.82	4168750.2	NonCancerChronicDerived_InhSoilDermMMilk	3.99E-02	7.46E-02	0.00E+00	3.88E-03 1		4.33E-02	4.27E-02	3.99E-02	0.00E+00	0.00E+00	0.00E+00	2.33E-03	0.00E+00	0.00E+00	7.46E-02
7 8	ALL ALL	691530.31 691538.83	4168737.17 4168689.06	NonCancerChronicDerived_InhSoilDermMMilk NonCancerChronicDerived_InhSoilDermMMilk	3.66E-02 3.06E-02	6.85E-02 5.72E-02	0.00E+00 0.00E+00	3.56E-03 1 2.97E-03 1		3.97E-02 3.32E-02	3.91E-02 3.27E-02	3.66E-02 3.06E-02	0.00E+00 0.00E+00	0.00E+00 0.00E+00	0.00E+00 0.00E+00	2.14E-03 1.79E-03	0.00E+00 0.00E+00	0.00E+00 0.00E+00	6.85E-02 5.72E-02
9	ALL	691565.89	4168689.06	NonCancerChronicDerived_InhSoilDermMMilk	3.63E-02	6.79E-02	0.00E+00	3.52E-03 1		3.32E-02 3.93E-02	3.27E-02 3.88F-02		0.00E+00	0.00E+00	0.00E+00	2.12E-03	0.00E+00		
10	ALL	691454.65	4168675.53	NonCancerChronicDerived_InhSoilDermMMilk	1.16E-02	2.16E-02	0.00E+00	1.12E-03 4			1.24E-02		0.00E+00	0.00E+00	0.00E+00	6.75E-04	0.00E+00	0.00E+00	
11	ALL	691461.06	4168623.27	$Non Cancer Chronic Derived\_Inh Soil Derm MMilk$	1.05E-02	1.95E-02	0.00E+00	1.01E-03 4	4.18E-06	1.13E-02	1.12E-02	1.04E-02	0.00E+00	0.00E+00	0.00E+00	6.10E-04	0.00E+00	0.00E+00	
12	ALL	691421.97	4168620.26	NonCancerChronicDerived_InhSoilDermMMilk	7.76E-03	1.45E-02	0.00E+00	7.54E-04 3		8.41E-03	8.30E-03	7.76E-03	0.00E+00	0.00E+00	0.00E+00	4.53E-04	0.00E+00	0.00E+00	1.45E-02
13 14	ALL ALL	691549.25 691568.3	4168596.21 4168594.21	NonCancerChronicDerived_InhSoilDermMMilk NonCancerChronicDerived_InhSoilDermMMilk	1.96E-02 2.15E-02	3.66E-02 4.02E-02	0.00E+00 0.00E+00	1.90E-03 7 2.09E-03 8		2.12E-02 2.33E-02	2.09E-02 2.30E-02	1.96E-02 2.15E-02	0.00E+00 0.00E+00	0.00E+00 0.00E+00	0.00E+00 0.00E+00	1.14E-03 1.25E-03	0.00E+00 0.00E+00	0.00E+00 0.00E+00	3.66E-02 4.02E-02
15	ALL	691556.77	4168514.03	NonCancerChronicDerived_InhSoilDermMMilk	1.38E-02	2.57E-02	0.00E+00	1.34E-03 5		1.49E-02	1.47E-02	1.38E-02	0.00E+00	0.00E+00	0.00E+00	8.03E-04	0.00E+00	0.00E+00	2.57E-02
16	ALL	691511.55	4169004.64	NonCancerChronicDerived_InhSoilDermMMilk	9.79E-02	1.83E-01	0.00E+00	9.51E-03 3	3.91E-05	1.06E-01	1.05E-01	9.79E-02	0.00E+00	0.00E+00	0.00E+00	5.71E-03	0.00E+00	0.00E+00	1.83E-01
17	ALL	691503.45	4169016.57	$Non Cancer Chronic Derived\_Inh Soil Derm MMilk$	8.26E-02	1.54E-01	0.00E+00		3.30E-05	8.95E-02	8.83E-02	8.26E-02	0.00E+00	0.00E+00	0.00E+00	4.82E-03	0.00E+00	0.00E+00	1.54E-01
18 19	ALL ALL	691425.07 691327.52	4169063.43 4169024.66	NonCancerChronicDerived_InhSoilDermMMilk NonCancerChronicDerived_InhSoilDermMMilk	5.09E-02 6.67E-02	9.52E-02 1.25E-01	0.00E+00 0.00E+00	4.94E-03 2 6.48E-03 2		5.51E-02 7.23E-02	5.44E-02 7.13E-02		0.00E+00 0.00E+00	0.00E+00 0.00E+00	0.00E+00 0.00E+00	2.97E-03 3.89E-03	0.00E+00 0.00E+00		9.52E-02 1.25E-01
20	ALL	691447.65	4169024.66	NonCancerChronicDerived_InhSoilDermMMilk	4.22E-02	7.89E-02	0.00E+00	4.10E-03 1		4.57E-02	4.51E-02		0.00E+00	0.00E+00	0.00E+00	2.46E-03	0.00E+00		
21	ALL	691495.78	4169070.67	NonCancerChronicDerived_InhSoilDermMMilk	4.13E-02	7.73E-02	0.00E+00	4.01E-03 1		4.48E-02	4.42E-02	4.13E-02	0.00E+00	0.00E+00	0.00E+00	2.41E-03	0.00E+00	0.00E+00	7.73E-02
22	ALL	691510.69	4169078.34	NonCancerChronicDerived_InhSoilDermMMilk	3.63E-02	6.80E-02	0.00E+00	3.53E-03 1		3.94E-02	3.89E-02		0.00E+00	0.00E+00	0.00E+00	2.12E-03	0.00E+00		
23	ALL	691548.18	4169071.09	NonCancerChronicDerived_InhSoilDermMMilk	3.52E-02	6.58E-02	0.00E+00	3.42E-03 1		3.81E-02	3.76E-02	3.52E-02	0.00E+00	0.00E+00	0.00E+00	2.05E-03	0.00E+00	0.00E+00	6.58E-02
24 25	ALL ALL	691583.54 691596.74	4169054.48 4169086.86	NonCancerChronicDerived_InhSoilDermMMilk NonCancerChronicDerived InhSoilDermMMilk	3.66E-02 2.55E-02	6.85E-02 4.78E-02	0.00E+00 0.00E+00	3.56E-03 1 2.48E-03 1		3.97E-02 2.77E-02	3.91E-02 2.73E-02	3.66E-02 2.55E-02	0.00E+00 0.00E+00	0.00E+00 0.00E+00	0.00E+00 0.00E+00	2.14E-03 1.49E-03	0.00E+00 0.00E+00	0.00E+00 0.00E+00	6.85E-02 4.78E-02
26	ALL	691498.39	4169122.01	NonCancerChronicDerived_InhSoilDermMMilk	2.50E-02	4.78E-02	0.00E+00	2.48E-03 1		2.77E-02 2.71E-02	2.67E-02		0.00E+00	0.00E+00	0.00E+00	1.45E-03	0.00E+00		
27	ALL	691511.79	4169116.58	NonCancerChronicDerived_InhSoilDermMMilk	2.54E-02	4.75E-02	0.00E+00	2.47E-03 1	1.02E-05	2.75E-02	2.71E-02	2.54E-02	0.00E+00	0.00E+00	0.00E+00	1.48E-03	0.00E+00	0.00E+00	4.75E-02
28	ALL	691612.82	4169124.18	$Non Cancer Chronic Derived\_Inh Soil Derm MMilk$	1.81E-02	3.39E-02	0.00E+00	1.76E-03 7		1.96E-02	1.94E-02		0.00E+00	0.00E+00	0.00E+00	1.06E-03	0.00E+00		0.000
29	ALL	691615.71	4169140.84	NonCancerChronicDerived_InhSoilDermMMilk	1.61E-02	3.00E-02	0.00E+00	1.56E-03 6		1.74E-02	1.72E-02	1.60E-02	0.00E+00	0.00E+00	0.00E+00	9.37E-04	0.00E+00	0.00E+00	3.00E-02
30 31	ALL ALL	691639.97 691626.94	4169187.55 4169196.6	NonCancerChronicDerived_InhSoilDermMMilk NonCancerChronicDerived_InhSoilDermMMilk	1.14E-02 1.12E-02	2.13E-02 2.10E-02	0.00E+00 0.00E+00	1.11E-03 4 1.09E-03 4		1.24E-02 1.22E-02	1.22E-02 1.20E-02	1.14E-02 1.12E-02	0.00E+00 0.00E+00	0.00E+00 0.00E+00	0.00E+00 0.00E+00	6.66E-04 6.57E-04	0.00E+00 0.00E+00	0.00E+00 0.00E+00	2.13E-02 2.10E-02
32	ALL	691546.55	4169198.77	NonCancerChronicDerived_InhSoilDermMMilk	1.33E-02	2.49E-02	0.00E+00	1.29E-03 5		1.44E-02	1.42E-02	1.33E-02	0.00E+00	0.00E+00	0.00E+00	7.77E-04	0.00E+00	0.00E+00	2.49E-02
33	ALL	691517.95	4169134.68	NonCancerChronicDerived_InhSoilDermMMilk	2.17E-02	4.06E-02	0.00E+00	2.11E-03 8		2.35E-02	2.32E-02	2.17E-02	0.00E+00	0.00E+00	0.00E+00	1.27E-03	0.00E+00	0.00E+00	4.06E-02
34	ALL	691549.81	4169125.63	$Non Cancer Chronic Derived\_Inh Soil Derm MMilk$	2.16E-02	4.03E-02	0.00E+00	2.10E-03 8		2.34E-02	2.31E-02	2.16E-02	0.00E+00	0.00E+00	0.00E+00	1.26E-03	0.00E+00	0.00E+00	4.03E-02
35 36	ALL ALL	691552.35 691550.17	4169135.05 4169157.13	NonCancerChronicDerived_InhSoilDermMMilk NonCancerChronicDerived_InhSoilDermMMilk	2.00E-02 1.72E-02	3.73E-02 3.21E-02	0.00E+00 0.00E+00	1.94E-03 7 1.67E-03 6		2.16E-02 1.86E-02	2.13E-02 1.83E-02	1.99E-02 1.71E-02	0.00E+00 0.00E+00	0.00E+00 0.00E+00	0.00E+00 0.00E+00	1.16E-03 1.00E-03	0.00E+00 0.00E+00	0.00E+00 0.00E+00	3.73E-02 3.21E-02
37	ALL	691628.49	4169157.15	NonCancerChronicDerived_InhSoilDermMMilk	7.69E-03	1.44E-02	0.00E+00	7.47E-04 3		8.33E-03	8.22E-03	7.68E-03	0.00E+00	0.00E+00	0.00E+00	4.49E-04	0.00E+00		
38	ALL	691631.99	4169255	NonCancerChronicDerived_InhSoilDermMMilk	8.39E-03	1.57E-02	0.00E+00	8.15E-04 3		9.10E-03	8.97E-03	8.39E-03	0.00E+00	0.00E+00	0.00E+00	4.90E-04	0.00E+00	0.00E+00	1.57E-02
39	ALL	691668.08	4169234.45	$Non Cancer Chronic Derived\_Inh Soil Derm MMilk$	8.48E-03	1.59E-02	0.00E+00	8.23E-04 3		9.19E-03	9.06E-03	8.48E-03	0.00E+00	0.00E+00	0.00E+00	4.95E-04	0.00E+00	0.00E+00	1.59E-02
40	ALL	691704.66	4169220.42	NonCancerChronicDerived_InhSoilDermMMilk	8.33E-03	1.56E-02	0.00E+00	8.09E-04 3		9.02E-03	8.90E-03	8.32E-03	0.00E+00	0.00E+00	0.00E+00	4.86E-04	0.00E+00	0.00E+00	1.56E-02
41 42	ALL ALL	691719.2 691698.15	4169208.89 4169165.29	NonCancerChronicDerived_InhSoilDermMMilk NonCancerChronicDerived_InhSoilDermMMilk	8.54E-03 1.11E-02	1.60E-02 2.07E-02	0.00E+00 0.00E+00	8.29E-04 3 1.07E-03 4		9.25E-03 1.20E-02	9.13E-03 1.18E-02	8.54E-03 1.11E-02	0.00E+00 0.00E+00	0.00E+00 0.00E+00	0.00E+00 0.00E+00	4.98E-04 6.46E-04	0.00E+00 0.00E+00	0.00E+00 0.00E+00	1.60E-02 2.07E-02
43	ALL	691800.39	4169158.77	NonCancerChronicDerived_InhSoilDermMMilk	9.18E-03	1.72E-02	0.00E+00	8.92E-04 3		9.95E-03	9.81E-03	9.18E-03	0.00E+00	0.00E+00	0.00E+00	5.36E-04	0.00E+00	0.00E+00	
44	ALL	691785.85	4169172.81	NonCancerChronicDerived_InhSoilDermMMilk	8.95E-03	1.67E-02	0.00E+00	8.69E-04 3	3.58E-06	9.69E-03	9.56E-03	8.94E-03	0.00E+00	0.00E+00	0.00E+00	5.22E-04	0.00E+00	0.00E+00	1.67E-02
45	ALL	691882.58	4169138.73	$Non Cancer Chronic Derived\_Inh Soil Derm MMilk$	8.25E-03	1.54E-02	0.00E+00	8.01E-04 3		8.93E-03	8.82E-03		0.00E+00	0.00E+00	0.00E+00	4.81E-04	0.00E+00	0.00E+00	
46 47	ALL	691909.14 691588.8	4169134.22	NonCancerChronicDerived_InhSoilDermMMilk	7.94E-03 6.56E-03	1.48E-02 1.23E-02	0.00E+00 0.00E+00	7.71E-04 3 6.37E-04 2		8.60E-03 7.11E-03	8.49E-03 7.01E-03	7.94E-03 6.56E-03	0.00E+00 0.00E+00	0.00E+00 0.00E+00	0.00E+00 0.00E+00	4.63E-04 3.83E-04	0.00E+00 0.00E+00	0.00E+00 0.00E+00	1.48E-02 1.23E-02
47	ALL ALL	691574.65	4169332.77 4169379.94	NonCancerChronicDerived_InhSoilDermMMilk NonCancerChronicDerived_InhSoilDermMMilk	5.58E-03	1.23E-02 1.04E-02	0.00E+00 0.00E+00	5.42E-04 2		6.05E-03	5.97E-03	5.58E-03	0.00E+00	0.00E+00	0.00E+00	3.83E-04 3.26E-04	0.00E+00		1.23E-02 1.04E-02
49	ALL	691940.9	4169126.13	NonCancerChronicDerived_InhSoilDermMMilk	7.67E-03	1.43E-02	0.00E+00	7.45E-04 3		8.31E-03	8.20E-03	7.67E-03	0.00E+00	0.00E+00	0.00E+00	4.48E-04	0.00E+00	0.00E+00	1.43E-02
50	ALL	691964.45	4169125.61	$Non Cancer Chronic Derived\_Inh Soil Derm MMilk$	7.31E-03	1.37E-02	0.00E+00	7.10E-04 2		7.92E-03	7.82E-03	7.31E-03	0.00E+00	0.00E+00	0.00E+00	4.27E-04	0.00E+00	0.00E+00	1.37E-02
51	ALL	692035.62	4169140.52	NonCancerChronicDerived_InhSoilDermMMilk	5.98E-03	1.12E-02	0.00E+00	5.81E-04 2		6.48E-03	6.40E-03	5.98E-03	0.00E+00	0.00E+00	0.00E+00	3.49E-04	0.00E+00	0.00E+00	1.12E-02
52 53	ALL ALL	692048.97 692062.83	4169140.26 4169163.29	NonCancerChronicDerived_InhSoilDermMMilk NonCancerChronicDerived_InhSoilDermMMilk	5.83E-03 5.30E-03	1.09E-02 9.92E-03	0.00E+00 0.00E+00	5.66E-04 2 5.15E-04 2		6.31E-03 5.75E-03	6.23E-03 5.67E-03	5.82E-03 5.30E-03	0.00E+00 0.00E+00	0.00E+00 0.00E+00	0.00E+00 0.00E+00	3.40E-04 3.10E-04	0.00E+00 0.00E+00	0.00E+00 0.00E+00	1.09E-02 9.92E-03
54	ALL	692075.66	4169171.4	NonCancerChronicDerived InhSoilDermMMilk	5.06E-03	9.47E-03	0.00E+00	4.92E-04 2		5.49E-03	5.41E-03	5.06E-03	0.00E+00	0.00E+00	0.00E+00	2.96E-04	0.00E+00		9.47E-03
55	ALL	692162.26	4169160.15	NonCancerChronicDerived_InhSoilDermMMilk	4.44E-03	8.31E-03	0.00E+00	4.31E-04 1	1.78E-06	4.81E-03	4.75E-03	4.44E-03	0.00E+00	0.00E+00	0.00E+00	2.59E-04	0.00E+00	0.00E+00	8.31E-03
56	ALL	692164.36	4169145.49	NonCancerChronicDerived_InhSoilDermMMilk	4.57E-03	8.55E-03	0.00E+00	4.44E-04 1		4.96E-03	4.89E-03	4.57E-03	0.00E+00	0.00E+00	0.00E+00	2.67E-04	0.00E+00	0.00E+00	8.55E-03
57 58	ALL ALL	692179.53 692194.88	4169145.49 4169132.19	NonCancerChronicDerived_InhSoilDermMMilk NonCancerChronicDerived_InhSoilDermMMilk	4.45E-03 4.45E-03	8.31E-03 8.32E-03	0.00E+00 0.00E+00	4.32E-04 1 4.32E-04 1		4.82E-03 4.82E-03	4.75E-03 4.76E-03	4.44E-03 4.45E-03	0.00E+00 0.00E+00	0.00E+00 0.00E+00	0.00E+00 0.00E+00	2.60E-04 2.60E-04	0.00E+00 0.00E+00	0.00E+00 0.00E+00	8.31E-03 8.32E-03
59	ALL	692206.67	4169126.4	NonCancerChronicDerived_InhSoilDermMMilk	4.40E-03	8.23E-03	0.00E+00	4.28E-04 1		4.77E-03	4.71E-03	4.40E-03	0.00E+00	0.00E+00	0.00E+00	2.57E-04	0.00E+00	0.00E+00	8.23E-03
60	ALL	691466.77	4168373.67	NonCancerChronicDerived_InhSoilDermMMilk	5.93E-03	1.11E-02	0.00E+00	5.76E-04 2		6.43E-03	6.34E-03	5.93E-03	0.00E+00	0.00E+00	0.00E+00	3.46E-04	0.00E+00	0.00E+00	1.11E-02
61	ALL	691453.41	4168320.26	NonCancerChronicDerived_InhSoilDermMMilk	4.98E-03	9.32E-03	0.00E+00	4.84E-04 1		5.40E-03	5.33E-03		0.00E+00	0.00E+00	0.00E+00	2.91E-04	0.00E+00	0.00E+00	
62 63	ALL ALL	691537.75 691409.97	4168319.55 4168212.93	NonCancerChronicDerived_InhSoilDermMMilk NonCancerChronicDerived_InhSoilDermMMilk	6.63E-03 3.47E-03	1.24E-02 6.49E-03	0.00E+00 0.00E+00	6.43E-04 2 3.37E-04 1		7.18E-03 3.76E-03	7.08E-03 3.71E-03	6.62E-03 3.47E-03	0.00E+00 0.00E+00	0.00E+00 0.00E+00	0.00E+00 0.00E+00	3.87E-04 2.02E-04	0.00E+00 0.00E+00	0.00E+00 0.00E+00	1.24E-02 6.49E-03
64	ALL	691405.4	4168168.24	NonCancerChronicDerived_InhSoilDermMMilk	3.18E-03	5.95E-03	0.00E+00	3.09E-04 1		3.45E-03	3.40E-03	3.18E-03	0.00E+00	0.00E+00	0.00E+00	1.86E-04	0.00E+00	0.00E+00	5.95E-03
65	ALL	691535.39	4168247.96	NonCancerChronicDerived_InhSoilDermMMilk	5.46E-03	1.02E-02	0.00E+00	5.30E-04 2		5.91E-03	5.83E-03		0.00E+00	0.00E+00	0.00E+00	3.18E-04	0.00E+00	0.00E+00	1.02E-02
66	ALL	691558.74	4168206.32	$Non Cancer Chronic Derived\_Inh Soil Derm MMilk$	5.16E-03	9.65E-03	0.00E+00	5.01E-04 2		5.59E-03	5.52E-03	5.16E-03	0.00E+00	0.00E+00	0.00E+00	3.01E-04	0.00E+00	0.00E+00	9.65E-03
67	ALL	691586.67	4168224.1	NonCancerChronicDerived_InhSoilDermMMilk	5.67E-03	1.06E-02	0.00E+00	5.50E-04 2		6.14E-03	6.06E-03	5.67E-03	0.00E+00	0.00E+00	0.00E+00	3.31E-04	0.00E+00	0.00E+00	1.06E-02
68 69	ALL ALL	691580.58 691545.54	4168186.01 4168110.86	NonCancerChronicDerived_InhSoilDermMMilk NonCancerChronicDerived InhSoilDermMMilk	5.10E-03 4.07E-03	9.54E-03 7.60E-03	0.00E+00 0.00E+00	4.95E-04 2 3.95E-04 1		5.53E-03 4.41E-03	5.45E-03 4.35E-03	5.10E-03 4.06E-03	0.00E+00	0.00E+00 0.00E+00	0.00E+00 0.00E+00	2.98E-04 2.37E-04	0.00E+00 0.00E+00	0.00E+00	9.54E-03 7.60E-03
70	ALL	691540.46	4168095.63	NonCancerChronicDerived_InhSoilDermMMilk	3.91E-03	7.80E-03 7.31E-03	0.00E+00	3.79E-04 1		4.41E-03 4.23E-03	4.35E-03 4.18E-03	3.91E-03	0.00E+00	0.00E+00	0.00E+00	2.37E-04 2.28E-04	0.00E+00	0.00E+00	7.31E-03
71	ALL	691486.13	4168117.46	NonCancerChronicDerived_InhSoilDermMMilk	3.67E-03	6.86E-03	0.00E+00	3.56E-04 1		3.97E-03	3.92E-03	3.67E-03	0.00E+00	0.00E+00	0.00E+00	2.14E-04	0.00E+00		6.86E-03
72	ALL	691586.16	4168105.78	NonCancerChronicDerived_InhSoilDermMMilk	4.27E-03	7.99E-03	0.00E+00	4.15E-04 1		4.63E-03	4.57E-03	4.27E-03	0.00E+00	0.00E+00	0.00E+00	2.49E-04	0.00E+00	0.00E+00	7.99E-03
73 74	ALL ALL	691480.55 691368.84	4168089.54 4168031.65	NonCancerChronicDerived_InhSoilDermMMilk NonCancerChronicDerived_InhSoilDermMMilk	3.44E-03 2.35E-03	6.43E-03 4.40E-03	0.00E+00 0.00E+00	3.34E-04 1 2.29E-04 9		3.72E-03 2.55E-03	3.67E-03 2.52E-03	3.44E-03 2.35E-03	0.00E+00 0.00E+00	0.00E+00 0.00E+00	0.00E+00 0.00E+00	2.01E-04 1.37E-04	0.00E+00 0.00E+00	0.00E+00 0.00E+00	6.43E-03 4.40E-03
74 75	ALL	691368.84	4168031.65	NonCancerChronicDerived_InhSoilDermMMilk NonCancerChronicDerived_InhSoilDermMMilk	2.35E-03 3.09E-03	5.78E-03	0.00E+00	3.00E-04 9		2.55E-03 3.35E-03	3.30E-03	3.09E-03	0.00E+00	0.00E+00 0.00E+00	0.00E+00 0.00E+00	1.80E-04	0.00E+00	0.00E+00	4.40E-03 5.78E-03
76	ALL	691469.88	4168026.06	NonCancerChronicDerived_InhSoilDermMMilk	3.00E-03	5.62E-03	0.00E+00	2.92E-04 1		3.25E-03	3.21E-03	3.00E-03	0.00E+00	0.00E+00	0.00E+00	1.75E-04	0.00E+00	0.00E+00	5.62E-03
77	ALL	691543.51	4168055.52	${\sf NonCancerChronicDerived\_InhSoilDermMMilk}$	3.62E-03	6.77E-03	0.00E+00	3.52E-04 1		3.92E-03	3.87E-03	3.62E-03	0.00E+00	0.00E+00	0.00E+00	2.11E-04	0.00E+00	0.00E+00	6.77E-03
78	ALL	691543	4168041.3	NonCancerChronicDerived_InhSoilDermMMilk	3.52E-03	6.58E-03	0.00E+00	3.42E-04 1			3.76E-03		0.00E+00	0.00E+00		2.05E-04	0.00E+00		
79 80	ALL ALL	691571.44 691452.62	4168062.62 4168100.71	NonCancerChronicDerived_InhSoilDermMMilk NonCancerChronicDerived_InhSoilDermMMilk	3.82E-03 3.28E-03	7.15E-03 6.13E-03	0.00E+00 0.00E+00	3.71E-04 1 3.18E-04 1			4.09E-03 3.51E-03		0.00E+00 0.00E+00	0.00E+00 0.00E+00	0.00E+00 0.00E+00	2.23E-04 1.91E-04	0.00E+00 0.00E+00		
81	ALL	691506.7	4168892.79	NonCancerChronicDerived_InhSoilDermMMilk	1.67E-01	3.13E-01	0.00E+00	1.63E-02 6		1.81E-01	1.79E-01		0.00E+00	0.00E+00	0.00E+00	9.77E-03	0.00E+00		

### NonCancer Acute Hazard from Almond Hulling Operations Almond Processing Emissions Profile Applied

Acute Max HI UTM Receptor

0.94006 691506.7, 4168892.79 On-site residential receptor (REC #81)

Acute Max HI at Offsite Receptor UTM Receptor

0.41438 691511.55, 4169004.64 Off-site residential receptor (REC #16)

*HARP - HI	RACalc v221 GRP	.18 6/8/2022 7:16:	31 AM - Acute Risk - Y	Input File: F:\AS_HRA\H SCENARIO				KIDNEY	GILV	REPRO/DEVE R	ESP	SKIN	EYE	BONE/TEETH I	ENDO	BLOOD	ODOR	GENERAL MAXHI	
1	ALL	691440.11	4168757.21	NonCancerAcute	5.68E-02	1.06E-01	1.36E-01	0.00E+00	0.00E+00	1.06E-01	2.00E-01	0.00E+00	4.59E-03	0.00E+00	0.00E+00	0.00E+00	0.00E+00	0.00E+00	2.00E-01
2	ALL	691441.12	4168740.17	NonCancerAcute	5.56E-02	1.04E-01	1.33E-01	0.00E+00	0.00E+00	1.04E-01	1.95E-01	0.00E+00	4.49E-03	0.00E+00	0.00E+00	0.00E+00	0.00E+00	0.00E+00	1.95E-01
3	ALL	691393.51	4168741.18	NonCancerAcute	4.31E-02	8.04E-02	1.03E-01	0.00E+00	0.00E+00	8.04E-02	1.51E-01	0.00E+00	3.48E-03	0.00E+00	0.00E+00	0.00E+00	0.00E+00	0.00E+00	1.51E-01
4	ALL	691554.37	4168769.24	NonCancerAcute	1.04E-01	1.94E-01	2.50E-01	0.00E+00	0.00E+00	1.94E-01	3.66E-01	0.00E+00	8.41E-03	0.00E+00	0.00E+00	0.00E+00	0.00E+00	0.00E+00	3.66E-01
5	ALL	691400.53	4168760.72	NonCancerAcute	4.79E-02	8.95E-02	1.15E-01	0.00E+00	0.00E+00	8.95E-02	1.68E-01	0.00E+00	3.87E-03	0.00E+00	0.00E+00	0.00E+00	0.00E+00	0.00E+00	1.68E-01
6	ALL	691530.82	4168750.2	NonCancerAcute	8.79E-02	1.64E-01	2.11E-01	0.00E+00	0.00E+00	1.64E-01	3.09E-01	0.00E+00	7.09E-03	0.00E+00	0.00E+00	0.00E+00	0.00E+00	0.00E+00	3.09E-01
7	ALL	691530.31	4168737.17	NonCancerAcute	7.61E-02	1.42E-01	1.83E-01	0.00E+00	0.00E+00	1.42E-01	2.68E-01	0.00E+00	6.15E-03	0.00E+00	0.00E+00	0.00E+00	0.00E+00	0.00E+00	2.68E-01
8	ALL	691538.83	4168689.06	NonCancerAcute	5.40E-02	1.01E-01	1.30E-01	0.00E+00	0.00E+00	1.01E-01	1.90E-01	0.00E+00	4.36E-03	0.00E+00	0.00E+00	0.00E+00	0.00E+00	0.00E+00	1.90E-01
9	ALL	691565.89	4168677.03	NonCancerAcute	6.35E-02	1.19E-01	1.52E-01	0.00E+00	0.00E+00	1.19E-01	2.23E-01	0.00E+00	5.13E-03	0.00E+00	0.00E+00	0.00E+00	0.00E+00	0.00E+00	2.23E-01
10	ALL	691454.65	4168675.53	NonCancerAcute	5.89E-02	1.10E-01	1.41E-01	0.00E+00	0.00E+00	1.10E-01	2.07E-01	0.00E+00	4.76E-03	0.00E+00	0.00E+00	0.00E+00	0.00E+00	0.00E+00	2.07E-01
11	ALL	691461.06	4168623.27	NonCancerAcute	3.37E-02	6.29E-02	8.09E-02	0.00E+00	0.00E+00	6.29E-02	1.19E-01	0.00E+00	2.72E-03	0.00E+00	0.00E+00	0.00E+00	0.00E+00	0.00E+00	1.19E-01
12	ALL	691421.97	4168620.26	NonCancerAcute	4.33E-02	8.08E-02	1.04E-01	0.00E+00	0.00E+00	8.08E-02	1.52E-01	0.00E+00	3.50E-03	0.00E+00	0.00E+00	0.00E+00	0.00E+00	0.00E+00	1.52E-01
13	ALL	691549.25	4168596.21	NonCancerAcute	4.09E-02	7.64E-02	9.83E-02	0.00E+00	0.00E+00	7.64E-02	1.44E-01	0.00E+00	3.31E-03	0.00E+00	0.00E+00	0.00E+00	0.00E+00	0.00E+00	1.44E-01
14	ALL	691568.3	4168594.21	NonCancerAcute	4.00E-02	7.46E-02	9.59E-02	0.00E+00	0.00E+00	7.46E-02	1.40E-01	0.00E+00	3.23E-03	0.00E+00	0.00E+00	0.00E+00	0.00E+00	0.00E+00	1.40E-01
15	ALL	691556.77	4168514.03	NonCancerAcute	2.97E-02	5.55E-02	7.13E-02	0.00E+00	0.00E+00	5.55E-02	1.04E-01	0.00E+00	2.40E-03	0.00E+00	0.00E+00	0.00E+00	0.00E+00	0.00E+00	1.04E-01
16	ALL	691511.55	4169004.64	NonCancerAcute	1.18E-01	2.20E-01	2.83E-01	0.00E+00	0.00E+00	2.20E-01	4.14E-01	0.00E+00	9.52E-03	0.00E+00	0.00E+00	0.00E+00	0.00E+00	0.00E+00	4.14E-01
17	ALL	691503.45	4169016.57	NonCancerAcute	1.03E-01	1.92E-01	2.47E-01	0.00E+00	0.00E+00	1.92E-01	3.61E-01	0.00E+00	8.30E-03	0.00E+00	0.00E+00	0.00E+00	0.00E+00	0.00E+00	3.61E-01
18	ALL	691425.07	4169063.43	NonCancerAcute	5.39E-02	1.01E-01	1.29E-01	0.00E+00	0.00E+00	1.01E-01	1.89E-01	0.00E+00	4.35E-03	0.00E+00	0.00E+00	0.00E+00	0.00E+00	0.00E+00	1.89E-01
19	ALL	691327.52	4169024.66	NonCancerAcute	4.63E-02	8.64E-02	1.11E-01	0.00E+00	0.00E+00	8.64E-02	1.63E-01	0.00E+00	3.74E-03	0.00E+00	0.00E+00	0.00E+00	0.00E+00	0.00E+00	1.63E-01
20	ALL	691447.65	4169079.61	NonCancerAcute	5.44E-02	1.02E-01	1.31E-01	0.00E+00	0.00E+00	1.02E-01	1.91E-01	0.00E+00	4.40E-03	0.00E+00	0.00E+00	0.00E+00	0.00E+00	0.00E+00	1.91E-01
21	ALL	691495.78	4169070.67	NonCancerAcute	6.03E-02	1.13E-01	1.45E-01	0.00E+00	0.00E+00	1.13E-01	2.12E-01	0.00E+00	4.87E-03	0.00E+00	0.00E+00	0.00E+00	0.00E+00	0.00E+00	2.12E-01
22	ALL	691510.69	4169078.34	NonCancerAcute	5.39E-02	1.01E-01	1.29E-01	0.00E+00	0.00E+00	1.01E-01	1.89E-01	0.00E+00	4.35E-03	0.00E+00	0.00E+00	0.00E+00	0.00E+00	0.00E+00	1.89E-01
23	ALL	691548.18	4169071.09	NonCancerAcute	5.97E-02	1.12E-01	1.43E-01	0.00E+00	0.00E+00	1.12E-01	2.10E-01	0.00E+00	4.82E-03	0.00E+00	0.00E+00	0.00E+00	0.00E+00	0.00E+00	2.10E-01
24	ALL	691583.54	4169054.48	NonCancerAcute	7.22E-02	1.35E-01	1.73E-01	0.00E+00	0.00E+00	1.35E-01	2.54E-01	0.00E+00	5.83E-03	0.00E+00	0.00E+00	0.00E+00	0.00E+00	0.00E+00	2.54E-01
25	ALL	691596.74	4169086.86	NonCancerAcute	6.14E-02	1.15E-01	1.47E-01	0.00E+00	0.00E+00	1.15E-01	2.16E-01	0.00E+00	4.96E-03	0.00E+00	0.00E+00	0.00E+00	0.00E+00	0.00E+00	2.16E-01
26	ALL	691498.39	4169122.01	NonCancerAcute	4.03E-02	7.52E-02	9.67E-02	0.00E+00	0.00E+00	7.52E-02	1.42E-01	0.00E+00	3.25E-03	0.00E+00	0.00E+00	0.00E+00	0.00E+00	0.00E+00	1.42E-01
27	ALL	691511.79	4169116.58	NonCancerAcute	4.16E-02	7.77E-02	9.99E-02	0.00E+00	0.00E+00	7.77E-02	1.46E-01	0.00E+00	3.36E-03	0.00E+00	0.00E+00	0.00E+00	0.00E+00	0.00E+00	1.46E-01
28	ALL	691612.82	4169124.18	NonCancerAcute	4.67E-02	8.71E-02	1.12E-01	0.00E+00	0.00E+00	8.71E-02	1.64E-01	0.00E+00	3.77E-03	0.00E+00	0.00E+00	0.00E+00	0.00E+00	0.00E+00	1.64E-01
29	ALL	691615.71	4169140.84	NonCancerAcute	4.22E-02	7.88E-02	1.01E-01	0.00E+00	0.00E+00	7.88E-02	1.48E-01	0.00E+00	3.41E-03	0.00E+00	0.00E+00	0.00E+00	0.00E+00	0.00E+00	1.48E-01
30	ALL	691639.97	4169187.55	NonCancerAcute	3.04E-02	5.68E-02	7.30E-02	0.00E+00	0.00E+00	5.68E-02	1.07E-01	0.00E+00	2.46E-03	0.00E+00	0.00E+00	0.00E+00	0.00E+00	0.00E+00	1.07E-01
31	ALL	691626.94	4169196.6	NonCancerAcute	3.10E-02	5.78E-02	7.43E-02	0.00E+00	0.00E+00	5.78E-02	1.09E-01	0.00E+00	2.50E-03	0.00E+00	0.00E+00	0.00E+00	0.00E+00	0.00E+00	1.09E-01
32	ALL	691546.55	4169198.77	NonCancerAcute	2.96E-02	5.52E-02	7.09E-02	0.00E+00	0.00E+00	5.52E-02	1.04E-01	0.00E+00	2.39E-03	0.00E+00	0.00E+00	0.00E+00	0.00E+00	0.00E+00	1.04E-01
33	ALL	691517.95	4169134.68	NonCancerAcute	3.96E-02	7.39E-02	9.51E-02	0.00E+00	0.00E+00	7.39E-02	1.39E-01	0.00E+00	3.20E-03	0.00E+00	0.00E+00	0.00E+00	0.00E+00	0.00E+00	1.39E-01
34	ALL	691549.81	4169125.63	NonCancerAcute	4.29E-02	8.01E-02	1.03E-01	0.00E+00	0.00E+00	8.01E-02	1.51E-01	0.00E+00	3.47E-03	0.00E+00	0.00E+00	0.00E+00	0.00E+00	0.00E+00	1.51E-01
35	ALL	691552.35	4169135.05	NonCancerAcute	4.07E-02	7.59E-02	9.76E-02	0.00E+00	0.00E+00	7.59E-02	1.43E-01	0.00E+00	3.28E-03	0.00E+00	0.00E+00	0.00E+00	0.00E+00	0.00E+00	1.43E-01
36	ALL	691550.17	4169157.13	NonCancerAcute	3.61E-02	6.74E-02	8.66E-02	0.00E+00	0.00E+00	6.74E-02	1.27E-01	0.00E+00	2.92E-03	0.00E+00	0.00E+00	0.00E+00	0.00E+00	0.00E+00	1.27E-01
37	ALL	691628.49	4169277.05	NonCancerAcute	2.38E-02	4.44E-02	5.71E-02	0.00E+00	0.00E+00	4.44E-02	8.36E-02	0.00E+00	1.92E-03	0.00E+00	0.00E+00	0.00E+00	0.00E+00	0.00E+00	8.36E-02
38	ALL	691631.99	4169255	NonCancerAcute	2.49E-02	4.65E-02	5.97E-02	0.00E+00	0.00E+00	4.65E-02	8.75E-02	0.00E+00	2.01E-03	0.00E+00	0.00E+00	0.00E+00	0.00E+00	0.00E+00	8.75E-02
39	ALL	691668.08	4169234.45	NonCancerAcute	2.45E-02	4.58E-02	5.89E-02	0.00E+00	0.00E+00	4.58E-02	8.63E-02	0.00E+00	1.98E-03	0.00E+00	0.00E+00	0.00E+00	0.00E+00	0.00E+00	8.63E-02
40	ALL	691704.66	4169220.42	NonCancerAcute	2.81E-02	5.24E-02	6.73E-02	0.00E+00	0.00E+00	5.24E-02	9.86E-02	0.00E+00	2.27E-03	0.00E+00	0.00E+00	0.00E+00	0.00E+00	0.00E+00	9.86E-02
41	ALL	691719.2	4169208.89	NonCancerAcute	2.68E-02	5.01E-02	6.44E-02	0.00E+00	0.00E+00	5.01E-02	9.43E-02	0.00E+00	2.17E-03	0.00E+00	0.00E+00	0.00E+00	0.00E+00	0.00E+00	9.43E-02
42	ALL	691698.15	4169165.29	NonCancerAcute	3.29E-02	6.14E-02	7.89E-02	0.00E+00	0.00E+00	6.14E-02	1.16E-01	0.00E+00	2.65E-03	0.00E+00	0.00E+00	0.00E+00	0.00E+00	0.00E+00	1.16E-01
43	ALL	691800.39	4169158.77	NonCancerAcute	2.58E-02	4.81E-02	6.19E-02	0.00E+00	0.00E+00	4.81E-02	9.06E-02	0.00E+00	2.08E-03	0.00E+00	0.00E+00	0.00E+00	0.00E+00	0.00E+00	9.06E-02
44	ALL	691785.85	4169172.81	NonCancerAcute	2.51E-02	4.69E-02	6.02E-02	0.00E+00	0.00E+00	4.69E-02	8.82E-02	0.00E+00	2.03E-03	0.00E+00	0.00E+00	0.00E+00	0.00E+00	0.00E+00	8.82E-02
45	ALL	691882.58	4169138.73	NonCancerAcute	2.04E-02	3.80E-02	4.89E-02	0.00E+00	0.00E+00	3.80E-02	7.16E-02	0.00E+00	1.65E-03	0.00E+00	0.00E+00	0.00E+00	0.00E+00	0.00E+00	7.16E-02
46	ALL	691909.14	4169134.22	NonCancerAcute	1.95E-02	3.63E-02	4.67E-02	0.00E+00	0.00E+00	3.63E-02	6.84E-02	0.00E+00	1.57E-03	0.00E+00	0.00E+00	0.00E+00	0.00E+00	0.00E+00	6.84E-02
47	ALL	691588.8	4169332.77	NonCancerAcute	1.80E-02	3.37E-02	4.33E-02	0.00E+00	0.00E+00	3.37E-02	6.34E-02	0.00E+00	1.46E-03	0.00E+00	0.00E+00	0.00E+00	0.00E+00	0.00E+00	6.34E-02
48	ALL	691574.65	4169379.94	NonCancerAcute	1.62E-02	3.02E-02	3.88E-02	0.00E+00	0.00E+00	3.02E-02	5.69E-02	0.00E+00	1.31E-03	0.00E+00	0.00E+00	0.00E+00	0.00E+00	0.00E+00	5.69E-02
49	ALL	691940.9	4169126.13	NonCancerAcute	1.80E-02	3.35E-02	4.31E-02	0.00E+00	0.00E+00	3.35E-02	6.32E-02	0.00E+00	1.45E-03	0.00E+00	0.00E+00	0.00E+00	0.00E+00	0.00E+00	6.32E-02
50	ALL	691964.45	4169125.61	NonCancerAcute	1.67E-02	3.12E-02	4.02E-02	0.00E+00	0.00E+00	3.12E-02	5.88E-02	0.00E+00	1.35E-03	0.00E+00	0.00E+00	0.00E+00	0.00E+00	0.00E+00	5.88E-02
51	ALL	692035.62	4169140.52	NonCancerAcute	1.44E-02	2.68E-02	3.44E-02	0.00E+00	0.00E+00	2.68E-02	5.04E-02	0.00E+00	1.16E-03	0.00E+00	0.00E+00	0.00E+00	0.00E+00	0.00E+00	5.04E-02
52	ALL	692048.97	4169140.26	NonCancerAcute	1.42E-02	2.64E-02	3.40E-02	0.00E+00	0.00E+00	2.64E-02	4.98E-02	0.00E+00	1.14E-03	0.00E+00	0.00E+00	0.00E+00	0.00E+00	0.00E+00	4.98E-02
53	ALL	692062.83	4169163.29	NonCancerAcute	1.28E-02	2.40E-02	3.08E-02	0.00E+00	0.00E+00	2.40E-02	4.51E-02	0.00E+00	1.04E-03	0.00E+00	0.00E+00	0.00E+00	0.00E+00	0.00E+00	4.51E-02
54	ALL	692075.66	4169171.4	NonCancerAcute	1.24E-02	2.31E-02	2.97E-02	0.00E+00	0.00E+00	2.31E-02	4.35E-02	0.00E+00	9.99E-04	0.00E+00	0.00E+00	0.00E+00	0.00E+00	0.00E+00	4.35E-02
55	ALL	692162.26	4169160.15	NonCancerAcute	1.07E-02	1.99E-02	2.56E-02	0.00E+00	0.00E+00	1.99E-02	3.75E-02	0.00E+00	8.61E-04	0.00E+00	0.00E+00	0.00E+00	0.00E+00	0.00E+00	3.75E-02
56	ALL	692164.36	4169145.49	NonCancerAcute	1.08E-02	2.02E-02	2.60E-02	0.00E+00	0.00E+00	2.02E-02	3.81E-02	0.00E+00	8.76E-04	0.00E+00	0.00E+00	0.00E+00	0.00E+00	0.00E+00	3.81E-02
57	ALL	692179.53	4169145.49	NonCancerAcute	1.05E-02	1.97E-02	2.53E-02	0.00E+00	0.00E+00	1.97E-02	3.70E-02	0.00E+00	8.51E-04	0.00E+00	0.00E+00	0.00E+00	0.00E+00	0.00E+00	3.70E-02
58	ALL	692194.88	4169132.19	NonCancerAcute	1.03E-02	1.92E-02	2.46E-02	0.00E+00	0.00E+00	1.92E-02	3.61E-02	0.00E+00	8.29E-04	0.00E+00	0.00E+00	0.00E+00	0.00E+00	0.00E+00	3.61E-02
59	ALL	692206.67	4169126.4	NonCancerAcute	1.01E-02	1.88E-02	2.42E-02	0.00E+00	0.00E+00	1.88E-02	3.55E-02	0.00E+00	8.15E-04	0.00E+00	0.00E+00	0.00E+00	0.00E+00	0.00E+00	3.55E-02
60	ALL	691466.77	4168373.67	NonCancerAcute	1.51E-02	2.83E-02	3.63E-02	0.00E+00	0.00E+00	2.83E-02	5.32E-02	0.00E+00	1.22E-03	0.00E+00	0.00E+00	0.00E+00	0.00E+00	0.00E+00	5.32E-02
61	ALL	691453.41	4168320.26	NonCancerAcute	1.32E-02	2.47E-02	3.17E-02	0.00E+00	0.00E+00	2.47E-02	4.65E-02	0.00E+00	1.07E-03	0.00E+00	0.00E+00	0.00E+00	0.00E+00	0.00E+00	4.65E-02
62	ALL	691537.75	4168319.55	NonCancerAcute	1.70E-02	3.18E-02	4.09E-02	0.00E+00	0.00E+00	3.18E-02	5.99E-02	0.00E+00	1.38E-03	0.00E+00	0.00E+00	0.00E+00	0.00E+00	0.00E+00	5.99E-02
63	ALL	691409.97	4168212.93	NonCancerAcute	1.03E-02	1.92E-02	2.47E-02	0.00E+00	0.00E+00	1.92E-02	3.62E-02	0.00E+00	8.32E-04	0.00E+00	0.00E+00	0.00E+00	0.00E+00	0.00E+00	3.62E-02
64	ALL	691405.4	4168168.24	NonCancerAcute	9.47E-03	1.77E-02	2.27E-02	0.00E+00	0.00E+00	1.77E-02	3.33E-02	0.00E+00	7.65E-04	0.00E+00	0.00E+00	0.00E+00	0.00E+00	0.00E+00	3.33E-02
65	ALL	691535.39	4168247.96	NonCancerAcute	1.45E-02	2.71E-02	3.48E-02	0.00E+00	0.00E+00	2.71E-02	5.09E-02	0.00E+00	1.17E-03	0.00E+00	0.00E+00	0.00E+00	0.00E+00	0.00E+00	5.09E-02
66	ALL	691558.74	4168206.32	NonCancerAcute	1.22E-02	2.28E-02	2.93E-02	0.00E+00	0.00E+00	2.28E-02	4.29E-02	0.00E+00	9.84E-04	0.00E+00	0.00E+00	0.00E+00	0.00E+00	0.00E+00	4.29E-02
67	ALL	691586.67	4168224.1	NonCancerAcute	1.09E-02	2.04E-02	2.62E-02	0.00E+00	0.00E+00	2.04E-02	3.84E-02	0.00E+00	8.83E-04	0.00E+00	0.00E+00	0.00E+00	0.00E+00	0.00E+00	3.84E-02
68	ALL	691580.58	4168186.01	NonCancerAcute	1.03E-02	1.92E-02	2.47E-02	0.00E+00	0.00E+00	1.92E-02	3.61E-02	0.00E+00	8.30E-04	0.00E+00	0.00E+00	0.00E+00	0.00E+00	0.00E+00	3.61E-02
69	ALL	691545.54	4168110.86	NonCancerAcute	1.06E-02	1.98E-02	2.55E-02	0.00E+00	0.00E+00	1.98E-02	3.73E-02	0.00E+00	8.58E-04	0.00E+00	0.00E+00	0.00E+00	0.00E+00	0.00E+00	3.73E-02
70	ALL	691540.46	4168095.63	NonCancerAcute	1.05E-02	1.95E-02	2.51E-02	0.00E+00	0.00E+00	1.95E-02	3.68E-02	0.00E+00	8.45E-04	0.00E+00	0.00E+00	0.00E+00	0.00E+00	0.00E+00	3.68E-02
71	ALL	691486.13	4168117.46	NonCancerAcute	1.07E-02	2.00E-02	2.58E-02	0.00E+00	0.00E+00	2.00E-02	3.78E-02	0.00E+00	8.67E-04	0.00E+00	0.00E+00	0.00E+00	0.00E+00	0.00E+00	3.78E-02
72	ALL	691586.16	4168105.78	NonCancerAcute	8.77E-03	1.64E-02	2.10E-02	0.00E+00	0.00E+00	1.64E-02	3.08E-02	0.00E+00	7.08E-04	0.00E+00	0.00E+00	0.00E+00	0.00E+00	0.00E+00	3.08E-02
73	ALL	691480.55	4168089.54	NonCancerAcute	1.02E-02	1.90E-02	2.44E-02	0.00E+00	0.00E+00	1.90E-02	3.57E-02	0.00E+00	8.20E-04	0.00E+00	0.00E+00	0.00E+00	0.00E+00	0.00E+00	3.57E-02
74	ALL	691368.84	4168031.65	NonCancerAcute	7.48E-03	1.40E-02	1.79E-02	0.00E+00	0.00E+00	1.40E-02	2.63E-02	0.00E+00	6.04E-04	0.00E+00	0.00E+00	0.00E+00	0.00E+00	0.00E+00	2.63E-02
75	ALL	691468.87	4168043.84	NonCancerAcute	9.16E-03	1.71E-02	2.20E-02	0.00E+00	0.00E+00	1.71E-02	3.22E-02	0.00E+00	7.40E-04	0.00E+00	0.00E+00	0.00E+00	0.00E+00	0.00E+00	3.22E-02
76	ALL	691469.88	4168026.06	NonCancerAcute	9.06E-03	1.69E-02	2.17E-02	0.00E+00	0.00E+00	1.69E-02	3.18E-02	0.00E+00	7.31E-04	0.00E+00	0.00E+00	0.00E+00	0.00E+00	0.00E+00	3.18E-02
77	ALL	691543.51	4168055.52	NonCancerAcute	9.64E-03	1.80E-02	2.31E-02	0.00E+00	0.00E+00	1.80E-02	3.39E-02	0.00E+00	7.78E-04	0.00E+00	0.00E+00	0.00E+00	0.00E+00	0.00E+00	3.39E-02
78	ALL	691543	4168041.3	NonCancerAcute	9.41E-03	1.76E-02	2.26E-02	0.00E+00	0.00E+00	1.76E-02	3.31E-02	0.00E+00	7.60E-04	0.00E+00	0.00E+00	0.00E+00	0.00E+00	0.00E+00	3.31E-02
79	ALL	691571.44	4168062.62	NonCancerAcute	8.40E-03	1.57E-02	2.02E-02	0.00E+00	0.00E+00	1.57E-02	2.95E-02	0.00E+00	6.78E-04	0.00E+00	0.00E+00	0.00E+00	0.00E+00	0.00E+00	2.95E-02
80	ALL	691452.62	4168100.71	NonCancerAcute	8.78E-03	1.64E-02	2.11E-02	0.00E+00	0.00E+00	1.64E-02	3.09E-02	0.00E+00	7.09E-04	0.00E+00	0.00E+00	0.00E+00	0.00E+00	0.00E+00	3.09E-02
81	ALL	691506.7	4168892.79	NonCancerAcute	2.67E-01	4.99E-01	6.42E-01	0.00E+00	0.00E+00	4.99E-01	9.40E-01	0.00E+00	2.16E-02	0.00E+00	0.00E+00	0.00E+00	0.00E+00	0.00E+00	9.40E-01

#### **Almond Processing Emissions From Permitted Sources**

170 - outbound meats. Mid Aug- Mid Oct.

ALMONDS, UPC: 020527015776 weighs 169 g/metric cup (5.6 oz/US cup)

https://www.aqua-calc.com/calculate/food-volume-to-weight/substance/almonds-coma-and-blank-upc-column--blank-020527015776

 169g
 1 metric cup

 1 metric cup
 0.0003270 cy

516819.5719 g/cy

30.6 cy per load

170 loads

5202 cy almonds

2688495413 g almonds

2963.558067 tons almonds per year

							Factors for Ass	es Independent Variable	
	Filter	able PM	Condensable Inorganic PN			PM-10b	PM-10b	2963.558 tons almonds per year	
	kg/Mg	lb/ton	kg/Mg	lb/ton	kg/Mg	lb/ton	lb/ton	lb PM10/yr	
Unloading	0.03	0.06	ND	ND	ND	ND	0.06	177.8135	
Precleaning cyclone	0.48	0.95	ND	ND	0.41	0.82	0.82	2430.118	
Precleaning baghouse	0.0084	0.017	ND	ND	0.0075	0.015	0.015	44.45337	
Hulling/separating cyclone	0.57	1.1	ND	ND	0.41	0.81	0.81	2400.482	
Hulling/separating baghouse	0.0078	0.016	ND	ND	0.0065	0.013	0.013	38.52625	
Hulling/shelling baghouse	0.026	0.051	0.0068	0.014	ND	ND	0.051	151.1415	
Classifier screen deck cyclone	0.2	0.4	ND	ND	0.16	0.31	0.31	918.703	
Air leg	0.26	0.51	ND	ND	ND	ND	0.51	1511.415	
Roaster	ND	ND	ND	ND	ND	ND	ND	N/A	
Source: EPA "9 10 2 1 Almond Pr	ocessing"								

Green highlight = emission factor used in the anlaysis

**Total 7672.652** lbs/PM10 per year 3.836326 tons/PM10 per year

metric cups cubic yards  $1 \equiv 0.0003270$  $3,058.22 \equiv 1$ 

30.6

12.8

0.000001102311 tons

1.1023E-06

 Peak Season
 Mid Aug- Mid Oct.

 Peak Season
 66 days

 Maximum Per Day
 116.2523 lbs/PM10 per day

 0.058126 tons/PM10 per day

District Toxic Profile ID	58
Description	Almond Processing Dust Emissions
Source	Emission factors are derived from the 1997 soil profile, "Composite of three almond orchards" from EPA Speciate 4.0., test data from Central Valley CA Almond Growers.

#### Project Emissions (lbs)

Pollutant Name	Emission Factor	Emission Factor Units	CAS#	
Aluminum	9.58E-02	Ib/Ib PM10	7429905	
Ammonia	1.98E-03	lb/lb PM10	7664417	
Antimony	1.02E-04	lb/lb PM10	7440360	
Arsenic	5,00E-06	lb/lb PM10	7440382	
Barium	8.75E-04	lb/lb PM10	7440393	
Bromine	1.10E-05	lb/lb PM10	7726956	
Cadmium	3.00E-06	lb/lb PM10	7440439	
Chromium	1.20E-05	Ib/Ib PM10	7440473	
Chromium, hexavalent (& compounds)	6.00E-07	lb/lb PM10	18540299	
Cobalt	8.00E-06	Ib/Ib PM10	7440484	
Copper	1.69E-04	lb/lb PM10	7440508	
Lead	6.20E-05	Ib/Ib PM10	7439921	
Manganese	1.04E-03	lb/lb PM10	7439965	
Mercury	1.30E-05	lb/lb PM10	7439976	
Nickel	1.20E-05	lb/lb PM10	7440020	
Phosphorus	1.57E-03	lb/lb PM10	7723140	
Selenium	3.00E-06	lb/lb PM10	7782492	
Silver	3.00E-06	lb/lb PM10	7440224	
SULFATES	1.01E-02	lb/lb PM10	9960	
Vanadium (fume or dust)	4.20E-05	lb/lb PM10	7440622	
Zinc	1.58E-03	lb/lb PM10	7440666	

Total Per Year	Maximum per Day	Maximum per Day
7.35E+02	1.11E+01	9.28081E-01
1.52E+01	2.30E-01	1.91816E-02
7.83E-01	1.19E-02	9.88145E-04
3.84E-02	5.81E-04	4.84385E-05
6.71E+00	1.02E-01	8.47673E-03
8.44E-02	1.28E-03	1.06565E-04
2.30E-02	3.49E-04	2.90631E-05
9.21E-02	1.40E-03	1.16252E-04
4.60E-03	6.98E-05	5.81262E-06
6.14E-02	9.30E-04	7.75015E-05
1.30E+00	1.96E-02	1.63722E-03
4.76E-01	7.21E-03	6.00637E-04
7.98E+00	1.21E-01	1.00752E-02
9.97E-02	1.51E-03	1.25940E-04
9.21E-02	1.40E-03	1.16252E-04
1.20E+01	1.83E-01	1.52097E-02
2.30E-02	3.49E-04	2.90631E-05
2.30E-02	3.49E-04	2.90631E-05
7.75E+01	1.17E+00	9.78457E-02
3.22E-01	4.88E-03	4.06883E-04
1.21E+01	1.84E-01	1.53066E-02

*	AERMOD (21112 AERMET ( 1808	): G:\AS_HRA\H 1):	RA (v3)\HRA (v3	).isc					06/07/ 15:30		2
*	MODELING OPTI	ONS USED: Reg		LEV FLGP	OL RURAL	ADJ_U	*				
*	PLOT FOR A	FILE OF HIGH TOTAL OF 81	1ST HIGH 1-HR RECEPTORS.	VALUES F	OR SOURCE	GROUP:	ALL				
*	FORMA	T: (3(1X,F13.5)	,3(1X,F8.2),3X,	A5,2X,A8,	2X,A5,5X,	A8,2X,I	8)				
*	X	Υ	AVERAGE CONC	ZELEV	ZHILL	ZFLAG	AVE	GRP	RANK	NET ID	DATE(CONC)
	691440.11	4168757.21	1861.13278	42.67	42.67	1.2	1-HR	ALL	 1ST		13020301
	691441.12	4168740.17	1821.45581	42.67	42.67		1-HR	ALL	1ST		13120108
	691393.51	4168741.18	1411.54252	42.46	42.46	1.2	1-HR	ALL	1ST		17121021
	691554.37	4168769.24	3413.80949	42.67	42.67	1.2	1-HR	ALL	1ST		14010802
	691400.53	4168760.72	1570.47759	42.37		1.2	1-HR	ALL	1ST		14021105
	691530.82		2878.84952	42.67			1-HR	ALL	1ST		14010209
	691530.31		2494.59431	42.67			1-HR	ALL	1ST		14010209
	691538.83		1769.32114	42.67			1-HR	ALL	1ST		14010802
	691565.89		2080.46036	42.67			1-HR	ALL	1ST		14021408
	691454.65		1931.33387	42.67			1-HR	ALL	1ST		17123009
	691461.06 691421.97		1105.08713 1419.28955	42.67 42.67			1-HR 1-HR	ALL ALL	1ST 1ST		13012906 17123009
	691549.25		1341.5932	42.67			1-HR	ALL	1ST		14021408
	691568.3		1309.25521	42.67			1-HR	ALL	1ST		14021408
	691556.77		973.98265	42.67			1-HR	ALL	1ST		14021408
	691511.55		3863.21397	42.67			1-HR	ALL	1ST		13110608
	691503.45		3369.32854	42.67			1-HR	ALL	1ST		13110608
	691425.07		1765.27713	42.22			1-HR	ALL	1ST		13021108
	691327.52	4169024.66	1516.93732	41.9			1-HR	ALL	1ST		16010809
	691447.65	4169079.61	1783.9095	42.14	42.14	1.2	1-HR	ALL	1ST		13110608
	691495.78	4169070.67	1975.85324	42.67	42.67	1.2	1-HR	ALL	1ST		14011617
	691510.69	4169078.34	1765.49374	42.67	42.67	1.2	1-HR	ALL	1ST		15120408
	691548.18	4169071.09	1957.47439	42.67	42.67	1.2	1-HR	ALL	1ST		16092707
	691583.54		2365.53861	42.67			1-HR	ALL	1ST		17072306
	691596.74		2013.04687	42.67			1-HR	ALL	1ST		13011717
	691498.39		1319.70197	42.43			1-HR	ALL	1ST		15120408
	691511.79		1364.24485	42.64			1-HR	ALL	1ST		13111808
	691612.82		1528.9746	42.67			1-HR	ALL	1ST		13011717
	691615.71		1383.39976	42.67 42.67			1-HR 1-HR	ALL ALL	1ST 1ST		13011717 16022023
	691639.97 691626.94		997.40908 1015.03824	42.67 42.67			1-HR	ALL	151 1ST		13011717
	691546.55		968.45675	42.43			1-HR	ALL	1ST		16092707
	691517.95		1298.06664	42.52			1-HR	ALL	1ST		13111808
	691549.81		1406.77746	42.67			1-HR	ALL	1ST		16092707
	691552.35		1332.87361	42.67			1-HR	ALL	1ST		16092707
	691550.17		1183.05972	42.66			1-HR	ALL	1ST		16092707
	691628.49	4169277.05	779.61178	42.67	42.67	1.2	1-HR	ALL	1ST		13011717
	691631.99	4169255	815.6151	42.67	42.67	1.2	1-HR	ALL	1ST		13011717
	691668.08		804.23999	42.67	42.67	1.2	1-HR	ALL	1ST		13060806
	691704.66		919.26207	42.67			1-HR	ALL	1ST		14021508
	691719.2		879.09029	42.67			1-HR	ALL	1ST		14021208
	691698.15		1077.02078	42.67			1-HR	ALL	1ST		14021208
	691800.39		844.78641	42.67			1-HR	ALL	1ST		14021708
	691785.85		822.52733	42.67			1-HR	ALL	1ST		14021708
	691882.58 691909.14		667.85196 637.42104	42.67 42.67			1-HR	ALL	1ST 1ST		14122104 17012408
	691588.8		591.39419	42.67			1-HR 1-HR	ALL ALL	151 1ST		15021520
	691574.65		530.24426	39.49			1-HR	ALL	1ST		17072306
	691940.9		588.88936	41.51			1-HR	ALL	1ST		13122217
	691964.45		548.54472				1-HR	ALL	1ST		16022424
	692035.62		470.24569	43			1-HR	ALL	1ST		14010317
	692048.97		463.91647	43.13			1-HR	ALL	1ST		14010317
	692062.83		420.66485	41.26			1-HR	ALL	1ST		16120418
	692075.66	4169171.4	405.46409	41.8	41.8	1.2	1-HR	ALL	1ST		16120418
	692162.26	4169160.15	349.29165	43.81	43.81	1.2	1-HR	ALL	1ST		16022320
	692164.36	4169145.49	355.43872	44.07	44.07	1.2	1-HR	ALL	1ST		13020219

692179.53	4169145.49	345.335	43.91	43.91	1.2 1-HR	ALL	1ST	13020219
692194.88	4169132.19	336.51075	43.58	43.58	1.2 1-HR	ALL	1ST	16022101
692206.67	4169126.4	330.69305	43.38	43.38	1.2 1-HR	ALL	1ST	13010317
691466.77	4168373.67	496.15405	42.38	42.38	1.2 1-HR	ALL	1ST	17121505
691453.41	4168320.26	433.27254	42.37	42.37	1.2 1-HR	ALL	1ST	17121505
691537.75	4168319.55	558.52738	42.37	42.37	1.2 1-HR	ALL	1ST	14021408
691409.97	4168212.93	337.55671	42.37	42.37	1.2 1-HR	ALL	1ST	15120405
691405.4	4168168.24	310.41559	42.37	42.37	1.2 1-HR	ALL	1ST	15120405
691535.39	4168247.96	474.86609	42.37	42.37	1.2 1-HR	ALL	1ST	14021408
691558.74	4168206.32	399.52611	42.37	42.37	1.2 1-HR	ALL	1ST	14021408
691586.67	4168224.1	358.38363	42.37	42.37	1.2 1-HR	ALL	1ST	13020206
691580.58	4168186.01	336.77735	42.37	42.37	1.2 1-HR	ALL	1ST	13020206
691545.54	4168110.86	348.03936	42.37	42.37	1.2 1-HR	ALL	1ST	14021408
691540.46	4168095.63	342.83387	42.37	42.37	1.2 1-HR	ALL	1ST	14021408
691486.13	4168117.46	351.93639	42.37	42.37	1.2 1-HR	ALL	1ST	14021408
691586.16	4168105.78	287.24026	42.37	42.37	1.2 1-HR	ALL	1ST	13020206
691480.55	4168089.54	332.69463	42.37	42.37	1.2 1-HR	ALL	1ST	14021408
691368.84	4168031.65	245.0257	42.06	42.06	1.2 1-HR	ALL	1ST	15120405
691468.87	4168043.84	300.12527	42.37	42.37	1.2 1-HR	ALL	1ST	14021408
691469.88	4168026.06	296.7577	42.37	42.37	1.2 1-HR	ALL	1ST	14021408
691543.51	4168055.52	315.90919	42.37	42.37	1.2 1-HR	ALL	1ST	14021408
691543	4168041.3	308.31187	42.37	42.37	1.2 1-HR	ALL	1ST	14021408
691571.44	4168062.62	275.28543	42.37	42.37	1.2 1-HR	ALL	1ST	14021408
691452.62	4168100.71	287.83864	42.37	42.37	1.2 1-HR	ALL	1ST	14021408
691506.7	4168892.79	8764.05177	42.67	42.67	1.2 1-HR	ALL	1ST	13030108

<sup>\*\*</sup> CONCUNIT ug/ m^3

<sup>\*\*</sup> DEPUNIT g/m^ 2

PIOT PIOT PILE OF PROVED PALES PROVIDED PALES PROV	*	AERMOD (21112 AERMET ( 1808	1):	RA (v3)\HRA (v3	).isc					6/7/2002 15:30:04		2
*** FORMA** T. (21 XF312)*** AVERAGE CONC.*** AD ACXAM.** ZALRA.**					LEV FLGP ACROSS			CE GROUP	: ALL			
691841.12 4168740.17 8.77405 42.67 42.67 1.2 PERIOD ALL 43824 691554.37 416876.072 6.71.02 42.37 42.67 1.2 PERIOD ALL 43824 691554.37 416876.072 6.71.02 42.37 42.67 1.2 PERIOD ALL 43824 69150.03 416876.072 6.71.02 42.37 42.67 1.2 PERIOD ALL 43824 69150.03 416876.072 6.71.02 42.37 42.67 1.2 PERIOD ALL 43824 69150.03 1 4168737.17 22.58.67 42.67 42.67 1.2 PERIOD ALL 43824 691530.31 4168737.17 22.58.67 42.67 42.67 1.2 PERIOD ALL 43824 691565.89 4168677.03 22.58.93 42.67 42.67 1.2 PERIOD ALL 43824 691565.89 416867.03 22.58.93 42.67 42.67 1.2 PERIOD ALL 43824 69164.65 4168675.33 7.13753 42.67 42.67 1.2 PERIOD ALL 43824 69164.06 4168623.27 6.45.98 42.67 42.67 1.2 PERIOD ALL 43824 69164.06 4168623.27 6.45.98 42.67 42.67 1.2 PERIOD ALL 43824 691540.29 416863.21 12.07764 42.67 42.67 1.2 PERIOD ALL 43824 691540.29 4168596.21 12.07764 42.67 42.67 1.2 PERIOD ALL 43824 691568.3 4168596.21 13.25517 42.67 42.67 1.2 PERIOD ALL 43824 691568.3 4168596.21 13.25517 42.67 42.67 1.2 PERIOD ALL 43824 691568.3 4168514.03 8.4805 42.67 42.67 1.2 PERIOD ALL 43824 691568.3 4168514.03 8.4805 42.67 42.67 1.2 PERIOD ALL 43824 691569.3 4168016.57 5.05.94747 42.67 42.67 1.2 PERIOD ALL 43824 691569.5 4168008.34 31.93944 42.22 42.67 1.2 PERIOD ALL 43824 691569.5 4169008.43 31.93944 42.22 42.22 1.2 PERIOD ALL 43824 691425.07 4169008.43 31.93944 42.22 42.22 1.2 PERIOD ALL 43824 691425.07 4169008.43 31.93944 42.22 42.22 1.2 PERIOD ALL 43824 691569.78 4169070.67 5.54876 42.67 1.2 PERIOD ALL 43824 691569.78 4169070.67 5.54876 42.67 1.2 PERIOD ALL 43824 691589.78 4169070.67 5.54876 42.67 1.2 PERIOD ALL 43824 691589.78 4169070.67 5.54876 42.67 42.67 1.2 PERIOD ALL 43824 691589.78 4169070.67 5.54876 42.67 42.67 1.2 PERIOD ALL 43824 691589.79 416918.68 5.55884 42.67 42.67 1.2 PERIOD ALL 43824 691589.78 4169070.67 5.54876 42.67 42.67 1.2 PERIOD ALL 43824 691589.78 4169070.67 5.54876 42.67 42.67 1.2 PERIOD ALL 43824 691589.78 4169070.67 5.54876 42.67 42.67 1.2 PERIOD ALL 43824 691589.78 4169070.68 5.55884 42.67 42.67 1.2 PERIOD ALL 43824 691589.79 416918.55	*	FORMA	T: (3(1X,F13.5)	,3(1X,F8.2),2X,				AVE	GRP	NUM HRS	NET ID	
691441.12 4168740.17 8.77405 42.67 42.67 12.PERIOD ALL 43824 69139.51 416876.12 43.937 42.66 42.67 12.PERIOD ALL 43824 69150.82 416876.72 6.7102 42.37 42.67 12.PERIOD ALL 43824 69150.82 416875.02 24.6311 42.67 42.67 12.PERIOD ALL 43824 69150.82 416875.02 24.6312 42.67 42.67 12.PERIOD ALL 43824 69150.83 4166877.03 22.36567 42.67 42.67 12.PERIOD ALL 43824 69150.83 4166877.03 22.36593 42.67 42.67 12.PERIOD ALL 43824 69156.89 4166877.03 22.36593 42.67 42.67 12.PERIOD ALL 43824 69156.89 4166877.03 22.36593 42.67 42.67 12.PERIOD ALL 43824 69164.06 4166623.77 6.4598 42.67 42.67 12.PERIOD ALL 43824 69164.06 4166623.77 6.4598 42.67 42.67 12.PERIOD ALL 43824 69156.89 4166870.30 42.36568 42.67 42.67 12.PERIOD ALL 43824 69156.80 416691.51 42.67 42.67 42.67 12.PERIOD ALL 43824 69156.83 416690.64 41.66523.77 6.4598 42.67 42.67 12.PERIOD ALL 43824 69156.83 416690.65 13 12.07764 42.67 42.67 12.PERIOD ALL 43824 69156.83 416690.65 13 12.07764 42.67 42.67 12.PERIOD ALL 43824 69156.87 416690.65 13 12.07764 42.67 42.67 12.PERIOD ALL 43824 69156.87 416690.65 13 12.07764 42.67 42.67 12.PERIOD ALL 43824 69157.57 416690.65 13 12.07764 42.67 42.67 12.PERIOD ALL 43824 69157.57 416690.65 13 12.07764 42.67 42.67 12.PERIOD ALL 43824 69157.57 416690.65 13 12.07764 42.67 42.67 12.PERIOD ALL 43824 69157.57 416690.65 13 12.5917 42.67 42.67 12.PERIOD ALL 43824 69157.57 416690.87 13 12.5914 42.67 42.67 12.PERIOD ALL 43824 69158.78 416907.67 50.3647 42.67 42.67 12.PERIOD ALL 43824 69157.59 416690.87 13 12.5954 42.67 42.67 12.PERIOD ALL 43824 69157.50 416690.87 12.6932 42.67 42.67 12.PERIOD ALL 43824 69158.78 416907.67 50.58476 42.67 42.67 12.PERIOD ALL 43824 69158.78 416907.67 50.58476 42.67 42.67 12.PERIOD ALL 43824 69158.78 416907.68 15.7518 42.67 42.67 12.PERIOD ALL 43824 69158.58 416915.57 50.58476 42.67 42.67 12.PERIOD ALL 43824 69158.59 416919.66 50.58484 42.64 42.64 42.64 12.PERIOD ALL 43824 69158.59 416919.60 60 61.57518 42.67 42.67 12.PERIOD ALL 43824 69158.59 416919.60 60 61.57518 42.67 42.67 12.PERIOD ALL 43824 69158.59 416919.50 51.575		691440.11	4168757.21	8.80089	42.67	42.67	1.2	PERIOD	ALL	— ———— 43824		_
69155-3.37 4168769.24 43,9137 42,67 42,67 12, PERIOD ALL 43824 691400.53 4168760.72 24,62312 42,67 42,67 12, PERIOD ALL 43824 691530.81 4168737.17 22,58267 42,67 42,67 12, PERIOD ALL 43824 691530.83 4168689.06 18,87879 42,67 42,67 12, PERIOD ALL 43824 691536.83 4168689.06 18,87879 42,67 42,67 12, PERIOD ALL 43824 691556.89 4168677.03 22,38593 42,67 42,67 12, PERIOD ALL 43824 691456.65 416867.53 7.13753 42,67 42,67 12, PERIOD ALL 43824 691456.65 416867.53 7.13753 42,67 42,67 12, PERIOD ALL 43824 691451.65 416862.32 6,478917 42,67 42,67 12, PERIOD ALL 43824 691451.97 416852.25 4168596.21 12,07764 42,67 42,67 12, PERIOD ALL 43824 69156.83 4168596.21 12,07764 42,67 42,67 12, PERIOD ALL 43824 69156.83 4168594.21 12,03764 42,67 42,67 12, PERIOD ALL 43824 691556.77 4168514.03 8,4895 42,67 42,67 12, PERIOD ALL 43824 691556.77 4168514.03 8,4895 42,67 42,67 12, PERIOD ALL 43824 691575.57 416901.57 50,94747 42,67 42,67 12, PERIOD ALL 43824 691590.3-5 416901.57 50,94747 42,67 42,67 12, PERIOD ALL 43824 691457.5 416901.57 50,94747 42,67 42,67 12, PERIOD ALL 43824 691457.5 416907.67 50,94747 42,67 42,67 12, PERIOD ALL 43824 691457.5 416907.8 416907.8 41,13477 41,9 41,9 12, PERIOD ALL 43824 69147.65 416907.8 416907.8 42,47 42,57 12, PERIOD ALL 43824 69147.65 416907.8 416907.8 42,47 42,57 12, PERIOD ALL 43824 691487.8 416907.8 416907.8 42,47 42		691441.12	4168740.17	8.27405	42.67	42.67			ALL			
691400.53		691393.51	4168741.18	5.94478	42.46	42.46	1.2	PERIOD	ALL	43824		
691530.82 4168750.2 24.62312 42.67 42.67 12.PERIOD ALL 43824 691530.31 4168737.17 22.S8267 42.67 42.67 12.PERIOD ALL 43824 691538.83 4168687.03 22.38593 42.67 42.67 12.PERIOD ALL 43824 691565.89 4168675.53 7.13753 42.67 42.67 12.PERIOD ALL 43824 69146.106 4168623.27 6.44598 42.67 42.67 12.PERIOD ALL 43824 69146.106 4168623.27 6.44598 42.67 42.67 12.PERIOD ALL 43824 69146.106 4168623.27 6.44598 42.67 42.67 12.PERIOD ALL 43824 691549.25 416859.62.1 12.07764 42.67 42.67 12.PERIOD ALL 43824 691549.25 416859.62.1 12.07764 42.67 42.67 12.PERIOD ALL 43824 691556.37 416859.62.1 12.07764 42.67 42.67 12.PERIOD ALL 43824 691556.33 416859.42.1 13.25317 42.67 42.67 12.PERIOD ALL 43824 691556.34 4168514.03 8.4895 42.67 42.67 12.PERIOD ALL 43824 691556.37 4169004.64 63.38419 42.67 42.67 12.PERIOD ALL 43824 69151.55 4169004.64 63.38419 42.67 42.67 12.PERIOD ALL 43824 691425.07 416906.343 31.39544 42.22 42.22 12.PERIOD ALL 43824 691425.07 416906.343 31.39544 42.22 42.22 12.PERIOD ALL 43824 691457.5 416907.6 26.02284 42.14 42.14 12.PERIOD ALL 43824 69147.65 416907.8 42.67 42.67 12.PERIOD ALL 43824 69147.65 416907.8 42.67 42.67 12.PERIOD ALL 43824 69147.6 416907.8 416907.8 42.67 42.67 12.PERIOD ALL 43824 69155.8 416907.8 42.67 42.67 42.67 12.PERIOD ALL 43824 69158.5 416907.6 25.8876 42.67 42.67 12.PERIOD ALL 43824 69158.5 416907.8 42.67 42.67 12.PERIOD ALL 43824 69158.5 416907.8 42.67 42.67 42.67 12.PERIOD ALL 43824 69159.7 416905.8 6 15.75518 42.67 42.67 12.PERIOD ALL 43824 69159.7 416905.8 6 15.75518 42.67 42.67 12.PERIOD ALL 43824 69159.7 416918.7 5 12.62238 42.67 42.67 12.PERIOD ALL 43824 69159.7 416918.7 5 12.62238 42.67 42.67 12.PERIOD ALL 43824 69159.9 416918.7 5 12.62238 42.67 42.67 12.PERIOD ALL 43824 69150.9 416918.7 5 12.62238 42.67 42.67 12.PERIOD ALL 43824 69160.9 416918.7 5 12.62238 42.67 42.67 12.PE		691554.37	4168769.24	43.9137	42.67	42.67	1.2	PERIOD	ALL	43824		
691530.31 4168737.17 22.58267 42.67 42.67 12.PERIOD ALL 43824 691538.83 4168689.06 18.87879.72 42.67 42.67 12.PERIOD ALL 43824 691545.65 4168675.53 7.13753 42.67 42.67 12.PERIOD ALL 43824 691545.65 4168675.53 7.13753 42.67 42.67 12.PERIOD ALL 43824 691640.06 168623.27 6.44598 42.67 42.67 12.PERIOD ALL 43824 691640.06 168623.27 4168620.26 4.78917 42.67 42.67 12.PERIOD ALL 43824 691549.5 4168596.21 12.07764 42.67 42.67 12.PERIOD ALL 43824 69156.93 4168594.21 13.25317 42.67 42.67 12.PERIOD ALL 43824 69156.73 4168514.03 8.4895 42.67 42.67 12.PERIOD ALL 43824 69155.67 4168514.03 8.4895 42.67 42.67 12.PERIOD ALL 43824 691511.55 4169016.57 50.94747 42.67 42.67 12.PERIOD ALL 43824 69153.45 4169016.57 50.94747 42.67 42.67 12.PERIOD ALL 43824 69150.45 4169016.57 50.94747 42.67 42.67 12.PERIOD ALL 43824 691425.07 4169024.66 41.13477 41.9 41.9 12.PERIOD ALL 43824 691425.07 4169076.7 25.6476 42.67 42.67 12.PERIOD ALL 43824 691457.65 4169076.7 25.4876 42.67 42.67 12.PERIOD ALL 43824 691459.8 4169076.7 25.4876 42.67 42.67 12.PERIOD ALL 43824 691495.78 4169076.07 25.4876 42.67 42.67 12.PERIOD ALL 43824 69158.34 4169078.34 22.41755 42.67 42.67 12.PERIOD ALL 43824 69158.38 4169078.04 22.43755 42.67 42.67 12.PERIOD ALL 43824 69158.38 4169078.06 22.43755 42.67 42.67 12.PERIOD ALL 43824 69159.8 4169078.34 22.43755 74.67 42.67 12.PERIOD ALL 43824 69159.78 4169078.34 22.43755 74.67 42.67 12.PERIOD ALL 43824 69159.8 4169078.35 42.67 42.67 12.PERIOD ALL 43824 69159.8 4169078.35 42.67 42.67 12.PERIOD ALL 43824 69159.8 4169078.8 51.575518 42.67 42.67 12.PERIOD ALL 43824 69159.8 4169078.6 51.575518 42.67 42.67 12.PERIOD ALL 43824 69159.8 4169078.6 51.575518 42.67 42.67 12.PERIOD ALL 43824 69159.8 416918.7 55 74.6948 74.67 42.67 12.PERIOD ALL 43824 69159.8 416918.5 51.585794 42.67 42.67 12.PERIOD ALL 43824 69159.9 416918.7 55 74.6948 74.67 42.67 12.PERIOD ALL 438		691400.53	4168760.72	6.7102	42.37	42.37	1.2	PERIOD	ALL	43824		
691538.83 4168689.06 18.87879 42.67 42.67 1.2 PERIOD ALL 43824 691454.65 4168675.33 7.13753 42.67 42.67 1.2 PERIOD ALL 43824 691454.65 4168675.53 7.13753 42.67 42.67 1.2 PERIOD ALL 43824 691461.06 4168623.27 6.44598 42.67 42.67 1.2 PERIOD ALL 43824 691461.06 4168623.27 6.44598 42.67 42.67 1.2 PERIOD ALL 43824 691549.25 4168596.21 12.07764 42.67 42.67 1.2 PERIOD ALL 43824 691549.25 4168596.21 12.07764 42.67 42.67 1.2 PERIOD ALL 43824 691568.3 4168594.21 13.25317 42.67 42.67 1.2 PERIOD ALL 43824 691556.37 4168514.03 8.4895 42.67 42.67 1.2 PERIOD ALL 43824 691556.73 4168916.57 50.94747 42.67 42.67 1.2 PERIOD ALL 43824 691503.45 4169016.57 50.94747 42.67 42.67 1.2 PERIOD ALL 43824 691503.45 4169016.57 50.94747 42.67 42.67 1.2 PERIOD ALL 43824 691425.07 4169063.43 31.39544 42.22 42.22 1.2 PERIOD ALL 43824 691437.55 4169070.67 25.4876 42.67 1.2 PERIOD ALL 43824 691447.65 4169079.61 26.02284 42.14 42.14 1.2 PERIOD ALL 43824 691447.65 4169079.61 26.02284 42.14 42.14 1.2 PERIOD ALL 43824 691505.88 4169070.67 25.4876 42.67 1.2 PERIOD ALL 43824 691505.88 4169070.67 25.4876 42.67 42.67 1.2 PERIOD ALL 43824 69158.38 4169070.67 25.4876 42.67 42.67 1.2 PERIOD ALL 43824 69158.38 4169070.67 25.4876 42.67 42.67 1.2 PERIOD ALL 43824 69158.38 4169070.67 12.64878 42.67 42.67 1.2 PERIOD ALL 43824 69158.38 4169070.67 12.64878 42.67 42.67 1.2 PERIOD ALL 43824 69158.38 4169070.67 12.64878 42.67 42.67 1.2 PERIOD ALL 43824 69158.38 4169070.67 12.64878 42.67 42.67 1.2 PERIOD ALL 43824 69158.39 416918.89 1.5 1.5 1.5 1.5 1.5 1.5 1.5 1.5 1.5 1.5												
691565.88 4168677.03 22.38593 42.67 42.67 1.2 PERIOD ALL 43824 691461.06 4168623.27 6.44598 42.67 42.67 1.2 PERIOD ALL 43824 691461.06 4168623.27 6.44598 42.67 42.67 1.2 PERIOD ALL 43824 691461.06 4168620.26 4.78917 42.67 42.67 1.2 PERIOD ALL 43824 691549.25 4168502.11 12.07764 42.67 42.67 1.2 PERIOD ALL 43824 691568.3 4168596.21 13.25317 42.67 42.67 1.2 PERIOD ALL 43824 691568.3 4168594.21 13.25317 42.67 42.67 1.2 PERIOD ALL 43824 691566.77 4168514.03 8.8495 42.67 42.67 1.2 PERIOD ALL 43824 691556.77 4168514.03 8.8495 42.67 42.67 1.2 PERIOD ALL 43824 691550.77 416901.64 60.38419 42.67 42.67 1.2 PERIOD ALL 43824 691503.45 416901.657 50.94747 42.67 42.67 1.2 PERIOD ALL 43824 691503.45 416901.657 50.94747 42.67 42.67 1.2 PERIOD ALL 43824 691327.52 4169024.66 41.13477 41.9 41.9 1.2 PERIOD ALL 43824 691495.78 4169079.61 26.02284 42.14 42.14 12.PERIOD ALL 43824 691495.78 4169079.67 25.4876 42.67 42.67 1.2 PERIOD ALL 43824 69150.69 4169078.34 22.41755 42.67 42.67 1.2 PERIOD ALL 43824 691538.34 416907.67 25.4876 42.67 42.67 1.2 PERIOD ALL 43824 691583.34 416907.67 25.4876 42.67 42.67 1.2 PERIOD ALL 43824 691583.34 416907.69 1.169432 42.67 42.67 1.2 PERIOD ALL 43824 691583.34 416907.69 1.169432 42.67 42.67 1.2 PERIOD ALL 43824 691583.34 416907.69 1.169432 42.67 42.67 1.2 PERIOD ALL 43824 69158.74 416908.68 15.757518 42.67 42.67 1.2 PERIOD ALL 43824 69158.28 416912.48 13.1783 42.67 42.67 1.2 PERIOD ALL 43824 69151.79 416916.58 15.65794 42.67 42.67 1.2 PERIOD ALL 43824 691515.71 4169140.84 9.90236 42.67 42.67 1.2 PERIOD ALL 43824 691515.71 4169140.84 9.90236 42.67 42.67 1.2 PERIOD ALL 43824 691615.79 416916.58 15.65794 42.67 42.67 1.2 PERIOD ALL 43824 691515.79 416916.58 15.65794 42.67 42.67 1.2 PERIOD ALL 43824 691515.79 416916.58 15.65794 42.67 42.67 1.2 PERIOD ALL 43824 69156.59 416912.56 6.93844 42.67 42.67 1.2 PERIOD ALL 43824 69156.59 416918.75 51.6608.85 13.35696 42.67 42.67 1.2 PERIOD ALL 43824 69156.89 4169125.63 13.36656 42.67 42.67 1.2 PERIOD ALL 43824 69156.89 4169125.63 13.3666 42.67 42.67 1.2 PERIOD ALL 438												
691454.65 4186675.53 7.13763 42.67 42.67 1.2 PERIOD ALL 43824 691461.06 4168623.27 6.44598 42.67 42.67 1.2 PERIOD ALL 43824 69149.25 4168596.21 12.07764 42.67 42.67 1.2 PERIOD ALL 43824 691549.25 4168596.21 13.25317 42.67 42.67 1.2 PERIOD ALL 43824 691568.3 4168594.21 13.25317 42.67 42.67 1.2 PERIOD ALL 43824 691556.77 4188514.03 8.4895 42.67 42.67 1.2 PERIOD ALL 43824 691556.77 4168514.03 8.4895 42.67 42.67 1.2 PERIOD ALL 43824 691515.55 4169004.64 60.38419 42.67 42.67 1.2 PERIOD ALL 43824 691503.45 4169016.57 50.94747 42.67 42.67 1.2 PERIOD ALL 43824 691475.07 4169063.43 31.39544 42.22 42.22 1.2 PERIOD ALL 43824 691475.07 4169063.43 31.39544 42.22 42.22 1.2 PERIOD ALL 43824 691475.5 4169070.67 25.4876 42.67 42.67 1.2 PERIOD ALL 43824 691476.5 4169070.67 25.4876 42.67 42.67 1.2 PERIOD ALL 43824 691476.5 4169070.67 25.4876 42.67 42.67 1.2 PERIOD ALL 43824 691510.09 4169078.34 22.4755 42.67 42.67 1.2 PERIOD ALL 43824 691548.18 4169071.09 21.69432 42.67 42.67 1.2 PERIOD ALL 43824 691548.18 4169070.9 21.69432 42.67 42.67 1.2 PERIOD ALL 43824 691596.74 4169068.66 15.75518 42.67 42.67 1.2 PERIOD ALL 43824 69151.79 416916.88 15.65794 42.67 42.67 1.2 PERIOD ALL 43824 69151.79 416916.58 15.65794 42.67 42.67 12.2 PERIOD ALL 43824 69151.79 416916.58 15.65794 42.67 42.67 12.2 PERIOD ALL 43824 69151.79 416916.58 15.65794 42.67 42.67 12.2 PERIOD ALL 43824 69151.79 416916.88 15.65794 42.67 42.67 12.2 PERIOD ALL 43824 69151.79 416916.88 15.65794 42.67 42.67 12.2 PERIOD ALL 43824 69151.79 416916.6 6.93844 42.67 42.67 12.2 PERIOD ALL 43824 69163.91 4169126.6 6.93844 42.67 42.67 12.2 PERIOD ALL 43824 69163.91 4169126.89 13.39696 42.67 42.67 12.2 PERIOD ALL 43824 691517.95 416918.85 15.65794 42.67 42.67 12.2 PERIOD ALL 43824 691518.89 4169196.6 6.93844 42.67 42.67 12.2 PERIOD ALL 43824 69163.91 4169196.6 6.93844 42.67 42.67 12.2 PERIOD ALL 43824 69163.91 416918.89 1.5 65784 42.67 42.67 12.2 PERIOD ALL 43824 69165.91 416918.89 1.5 65844 42.67 42.67 12.2 PERIOD ALL 43824 69158.89 416918.75 5 7.03493 42.67 42.67 12.2 PERIOD ALL 4382												
691461.06 4168623.27 6.44598 42.67 42.67 1.2 PERIOD ALL 43824 691549.25 4168596.21 12.07764 42.67 42.67 1.2 PERIOD ALL 43824 691568.3 4168594.21 13.25317 42.67 42.67 1.2 PERIOD ALL 43824 691568.3 4168594.21 13.25317 42.67 42.67 1.2 PERIOD ALL 43824 691556.77 4168514.03 8.8495 42.67 42.67 1.2 PERIOD ALL 43824 691511.55 4169004.64 60.38419 42.67 42.67 1.2 PERIOD ALL 43824 691503.45 4169016.57 50.94747 42.67 42.67 1.2 PERIOD ALL 43824 691503.45 4169016.57 50.94747 42.67 42.67 1.2 PERIOD ALL 43824 691503.45 4169016.57 50.94747 42.67 42.67 1.2 PERIOD ALL 43824 691425.07 4169063.43 31.39544 42.22 42.22 1.2 PERIOD ALL 43824 691447.65 4169079.61 42.60224 42.14 1.9 41.9 1.2 PERIOD ALL 43824 691495.78 4169070.67 25.4876 42.67 42.67 1.2 PERIOD ALL 43824 691495.78 4169070.67 25.4876 42.67 42.67 1.2 PERIOD ALL 43824 691510.69 4169078.34 22.44755 42.67 42.67 1.2 PERIOD ALL 43824 691548.18 4169071.09 21.69432 42.67 42.67 1.2 PERIOD ALL 43824 691548.18 4169071.09 21.69432 42.67 42.67 1.2 PERIOD ALL 43824 691548.18 4169074.81 22.54755 42.67 42.67 1.2 PERIOD ALL 43824 691548.18 4169074.81 22.54755 42.67 42.67 1.2 PERIOD ALL 43824 691549.39 416912.01 15.42339 42.467 42.67 1.2 PERIOD ALL 43824 691549.39 416912.01 15.42339 42.47 42.67 1.2 PERIOD ALL 43824 691511.79 416916.58 15.55574 42.67 42.67 1.2 PERIOD ALL 43824 69151.79 416916.58 15.55574 42.67 42.67 1.2 PERIOD ALL 43824 69151.79 416916.58 15.55574 42.67 42.67 1.2 PERIOD ALL 43824 69151.79 416916.58 15.55574 42.67 42.67 1.2 PERIOD ALL 43824 69156.71 416915.66 6.93844 42.67 42.67 1.2 PERIOD ALL 43824 69156.57 416919.57 5 7.03493 42.67 42.67 1.2 PERIOD ALL 43824 69156.59 416919.56 6.93844 42.67 42.67 1.2 PERIOD ALL 43824 69156.59 416919.56 6.93844 42.67 42.67 1.2 PERIOD ALL 43824 69155.75 416919.57 5 7.03493 42.67 42.67 1.2 PERIOD ALL 43824 69156.59 416919.57 5 7.03493 42.67 42.67 1.2 PERIOD ALL 43824 69156.59 416919.57 5 7.03493 42.67 42.67 1.2 PERIOD ALL 43824 69155.93 416915.50 3 13.30656 42.67 42.67 1.2 PERIOD ALL 43824 69155.93 416915.59 5 1.5866 42.67 42.67 1.2 PERIOD ALL												
691421.97 4168620.26 4.78917 42.67 42.67 1.2 PERIOD ALL 43824 691568.3 4168596.21 12.07764 42.67 42.67 12.2 PERIOD ALL 43824 691568.3 4168594.21 13.25317 42.67 42.67 12.2 PERIOD ALL 43824 691556.77 4168514.03 8.4895 42.67 42.67 12.2 PERIOD ALL 43824 691556.77 4168514.03 8.4895 42.67 42.67 12.2 PERIOD ALL 43824 691503.45 416904.64 60.38419 42.67 42.67 12.2 PERIOD ALL 43824 691503.45 416904.64 60.38419 42.67 42.67 12.2 PERIOD ALL 43824 691425.07 4169063.43 31.39544 42.22 42.22 12.2 PERIOD ALL 43824 691347.55 4169074.66 41.13477 41.9 41.9 12.2 PERIOD ALL 43824 691447.65 4169079.61 26.02284 42.14 42.14 12.2 PERIOD ALL 43824 691510.69 4169078.34 22.41755 42.67 42.67 12.2 PERIOD ALL 43824 691510.69 4169078.34 22.41755 42.67 42.67 12.2 PERIOD ALL 43824 691598.38 4169071.09 21.69432 42.67 42.67 12.2 PERIOD ALL 43824 691598.34 4169070.09 12.69432 42.67 42.67 12.2 PERIOD ALL 43824 691598.34 416908.86 15.75518 42.67 42.67 12.2 PERIOD ALL 43824 691596.74 4169086.86 15.75518 42.67 42.67 12.2 PERIOD ALL 43824 691596.74 4169086.86 15.75518 42.67 42.67 12.2 PERIOD ALL 43824 691511.79 4169116.58 15.65794 42.64 42.64 12.2 PERIOD ALL 43824 691511.79 4169116.58 15.65794 42.64 42.64 12.2 PERIOD ALL 43824 691511.79 4169140.84 9.90336 42.67 42.67 12.2 PERIOD ALL 43824 691511.79 4169140.84 9.90336 42.67 42.67 12.2 PERIOD ALL 43824 691517.79 4169140.84 9.90336 42.67 42.67 12.2 PERIOD ALL 43824 691517.79 4169140.84 9.90336 42.67 42.67 12.2 PERIOD ALL 43824 691517.79 4169140.84 9.90336 42.67 42.67 12.2 PERIOD ALL 43824 691517.79 4169140.85 9.90336 42.67 42.67 12.2 PERIOD ALL 43824 691517.79 4169140.85 9.90336 42.67 42.67 12.2 PERIOD ALL 43824 691517.79 4169140.85 9.90336 42.67 42.67 12.2 PERIOD ALL 43824 691517.79 4169140.86 13.37849 42.64 42.64 12.2 PERIOD ALL 43824 691517.79 4169140.86 13.37849 42.67 42.67 12.2 PERIOD ALL 43824 691517.79 4169140.86 13.37849 42.67 42.67 12.2 PERIOD ALL 43824 691517.79 4169140.86 13.37849 42.67 42.67 12.2 PERIOD ALL 43824 691552.89 4169140.26 5.93844 42.67 42.67 12.2 PERIOD ALL 43824 691517.79 4169157.59												
691549.25 4168596.21 12.07764 42.67 42.67 1.2 PERIOD ALL 43824 691568.3 4168594.21 13.25317 42.67 42.67 12.PERIOD ALL 43824 691556.77 4168514.03 8.895 42.67 42.67 12.PERIOD ALL 43824 691556.577 416904.64 60.38419 42.67 42.67 12.PERIOD ALL 43824 691503.45 416904.64 60.38419 42.67 42.67 12.PERIOD ALL 43824 691425.07 4169063.43 31.39544 42.22 42.22 12.PERIOD ALL 43824 691425.07 4169063.43 31.39544 42.22 42.22 12.PERIOD ALL 43824 691425.07 4169076.67 25.4876 42.67 12.PERIOD ALL 43824 691495.78 4169079.61 26.02284 42.14 42.14 12.PERIOD ALL 43824 691495.78 4169078.34 22.41755 42.67 42.67 12.PERIOD ALL 43824 69158.38 4169071.09 21.69432 42.67 42.67 12.PERIOD ALL 43824 691583.54 4169074.69 21.69432 42.67 42.67 12.PERIOD ALL 43824 691583.54 4169074.48 22.41755 42.67 42.67 12.PERIOD ALL 43824 691583.54 4169054.48 22.58433 42.67 42.67 12.PERIOD ALL 43824 691583.54 4169054.48 22.58433 42.67 42.67 12.PERIOD ALL 43824 691498.39 416912.01 15.42339 42.43 42.43 12.PERIOD ALL 43824 691511.79 4169116.58 15.65794 42.64 42.64 12.PERIOD ALL 43824 691511.79 4169116.58 15.65794 42.67 42.67 12.PERIOD ALL 43824 691615.71 4169140.84 9.90236 42.67 42.67 12.PERIOD ALL 43824 691615.71 4169140.84 9.90236 42.67 42.67 12.PERIOD ALL 43824 691615.71 4169140.84 9.90236 42.67 42.67 12.PERIOD ALL 43824 691639.97 4169187.55 7.03493 42.67 42.67 12.PERIOD ALL 43824 691639.97 4169187.55 7.03493 42.67 42.67 12.PERIOD ALL 43824 691639.97 4169187.55 7.03493 42.67 42.67 12.PERIOD ALL 43824 691636.69 4169198.75 82.1298 42.43 42.43 12.PERIOD ALL 43824 691636.69 4169198.75 82.1298 42.43 42.67 42.67 12.PERIOD ALL 43824 691639.97 4169187.55 7.03493 42.67 42.67 12.PERIOD ALL 43824 691636.69 416918.75 82.1298 42.43 42.43 12.PERIOD ALL 43824 691639.99 4169187.55 7.03493 42.67 42.67 12.PERIOD ALL 43824 691639.99 4169187.55 7.03493 42.67 42.67 12.PERIOD ALL 43824 691639.99 4169187.55 7.03493 42.67 42.67 12.PERIOD ALL 43824 691638.15 416918.75 7.05498 42.67 42.67 12.PERIOD ALL 43824 691638.99 416918.77 82.1298 82.49 42.64 42.67 12.PERIOD ALL 43824 691638.99 416918.77												
691568.3 4168594.21 13.25317 42.67 42.67 1.2 PERIOD ALL 43824 69150.75 4169004.64 63.38419 42.67 42.67 1.2 PERIOD ALL 43824 691503.45 4169016.57 50.94747 42.67 42.67 1.2 PERIOD ALL 43824 691503.45 4169063.43 13.39544 42.22 42.22 1.2 PERIOD ALL 43824 691327.52 4169024.66 41.13477 41.9 41.9 1.2 PERIOD ALL 43824 691327.52 4169024.66 41.13477 41.9 41.9 1.2 PERIOD ALL 43824 691347.65 4169079.61 26.02284 42.14 42.14 1.2 PERIOD ALL 43824 691510.69 4169078.34 42.22 42.22 1.2 PERIOD ALL 43824 691510.69 4169078.34 42.24 42.14 42.14 1.2 PERIOD ALL 43824 691510.69 4169078.34 22.41755 42.67 42.67 12. PERIOD ALL 43824 691530.69 4169078.34 22.41755 42.67 42.67 12. PERIOD ALL 43824 691583.54 4169054.48 22.58433 42.67 42.67 12. PERIOD ALL 43824 691596.74 4169086.86 15.75518 42.67 42.67 12. PERIOD ALL 43824 691596.74 4169086.86 15.75518 42.67 42.67 12. PERIOD ALL 43824 691511.79 4169106.81 15.42339 42.43 42.43 12. PERIOD ALL 43824 691615.71 4169140.84 9.90236 42.67 42.67 12. PERIOD ALL 43824 691615.71 4169140.84 9.90236 42.67 42.67 12. PERIOD ALL 43824 691615.71 4169140.84 9.90236 42.67 42.67 12. PERIOD ALL 43824 691615.71 4169194.89 9.90236 42.67 42.67 12. PERIOD ALL 43824 691615.71 4169194.89 9.90236 42.67 42.67 12. PERIOD ALL 43824 691615.71 4169194.89 9.90236 42.67 42.67 12. PERIOD ALL 43824 691659.97 4169187.55 7.03493 42.67 42.67 12. PERIOD ALL 43824 691659.97 4169187.55 7.03493 42.67 42.67 12. PERIOD ALL 43824 691549.81 4169195.66 6.93844 42.67 42.67 12. PERIOD ALL 43824 691549.81 4169195.65 13.30656 42.67 42.67 12. PERIOD ALL 43824 691549.81 4169195.66 6.93844 42.67 42.67 12. PERIOD ALL 43824 691549.81 4169195.65 13.30656 42.67 42.67 12. PERIOD ALL 43824 691559.35 4169135.05 12.30788 42.67 42.67 12. PERIOD ALL 43824 691559.35 4169135.05 12.30788 42.67 42.67 12. PERIOD ALL 43824 691549.81 4169157.55 13.30666 42.67 42.67 12. PERIOD ALL 43824 69168.89 4169157.85 13.30666 42.67 42.67 12. PERIOD ALL 43824 69168.89 4169157.85 13.30666 42.67 42.67 12. PERIOD ALL 43824 69168.89 4169157.85 13.30666 42.67 42.67 12. PERIOD ALL 4382												
691556.77 4168914.03 8.84895 42.67 42.67 1.2 PERIOD ALL 43824 691503.45 4169004.64 60.38419 42.67 42.67 1.2 PERIOD ALL 43824 691503.45 4169016.57 50.94747 42.67 42.67 1.2 PERIOD ALL 43824 691425.07 4169063.43 31.39544 42.22 42.22 1.2 PERIOD ALL 43824 691427.65 4169079.61 26.02284 42.14 42.14 1.2 PERIOD ALL 43824 691447.65 4169079.61 26.02284 42.14 42.14 1.2 PERIOD ALL 43824 691495.78 4169070.67 25.4876 42.67 42.67 1.2 PERIOD ALL 43824 691510.69 4169078.34 22.41755 42.67 42.67 1.2 PERIOD ALL 43824 691581.8 4169071.09 21.69432 42.67 42.67 1.2 PERIOD ALL 43824 691583.54 4169054.48 22.58433 42.67 42.67 1.2 PERIOD ALL 43824 691596.74 4169086.66 15.75518 42.67 42.67 1.2 PERIOD ALL 43824 691596.74 4169086.86 15.75518 42.67 42.67 1.2 PERIOD ALL 43824 691597.74 4169116.58 15.65794 42.67 42.67 1.2 PERIOD ALL 43824 691598.75 4169124.18 11.1783 42.67 42.67 1.2 PERIOD ALL 43824 691612.82 4169124.18 11.1783 42.67 42.67 1.2 PERIOD ALL 43824 691615.71 4169146.84 9.90236 42.67 42.67 1.2 PERIOD ALL 43824 691615.75 4169187.55 7.03493 42.67 42.67 1.2 PERIOD ALL 43824 691599.97 4169187.55 7.03493 42.67 42.67 1.2 PERIOD ALL 43824 69159.97 4169187.55 7.03493 42.67 42.67 1.2 PERIOD ALL 43824 69159.99 4169187.55 7.03493 42.67 42.67 1.2 PERIOD ALL 43824 69159.91 416915.63 13.37849 42.52 42.67 1.2 PERIOD ALL 43824 69159.91 416915.63 13.37849 42.52 42.67 1.2 PERIOD ALL 43824 69159.93 4169125.63 13.30656 42.67 42.67 1.2 PERIOD ALL 43824 69159.81 4169125.63 13.30656 42.67 42.67 1.2 PERIOD ALL 43824 69159.81 4169125.63 13.30656 42.67 42.67 1.2 PERIOD ALL 43824 69159.81 4169135.63 13.37849 42.52 42.52 1.2 PERIOD ALL 43824 69159.81 4169135.63 13.37849 42.52 42.52 1.2 PERIOD ALL 43824 69159.81 4169135.63 13.37849 42.52 42.52 1.2 PERIOD ALL 43824 69159.81 4169135.63 13.37849 42.52 42.57 1.2 PERIOD ALL 43824 69159.85 4169135.05 12.6788 42.67 42.67 1.2 PERIOD ALL 43824 69159.85 4169135.05 12.6788 42.67 42.67 1.2 PERIOD ALL 43824 69159.85 4169135.05 12.6788 42.67 42.67 1.2 PERIOD ALL 43824 69159.85 4169135.05 12.6788 42.67 42.67 1.2 PERIOD ALL 4382												
691511.55 4169004.64 60.38419 42.67 42.67 1.2 PERIOD ALL 43824 69152.57 4169016.57 50.94747 42.67 42.67 1.2 PERIOD ALL 43824 691425.07 4169063.43 31.39544 42.22 42.22 1.2 PERIOD ALL 43824 691327.52 4169024.66 41.13477 41.9 41.9 1.2 PERIOD ALL 43824 69147.65 4169079.61 26.02284 42.14 42.14 1.2 PERIOD ALL 43824 691495.78 4169070.67 25.4876 42.67 42.67 1.2 PERIOD ALL 43824 691510.69 4169078.34 22.41755 42.67 42.67 1.2 PERIOD ALL 43824 691510.69 4169071.09 21.69432 42.67 42.67 1.2 PERIOD ALL 43824 691583.54 4169076.48 22.58433 42.67 42.67 1.2 PERIOD ALL 43824 691596.74 416908.68 15.75518 42.67 42.67 1.2 PERIOD ALL 43824 691596.74 416908.68 15.75518 42.67 42.67 1.2 PERIOD ALL 43824 691596.73 4169126.10 15.42339 42.43 42.43 12. PERIOD ALL 43824 691511.79 4169116.58 15.65794 42.64 42.64 12. PERIOD ALL 43824 691612.82 4169124.18 11.1783 42.67 42.67 1.2 PERIOD ALL 43824 691615.71 4169140.84 9.99036 42.67 42.67 1.2 PERIOD ALL 43824 691615.71 4169140.84 9.99036 42.67 42.67 1.2 PERIOD ALL 43824 691639.97 4169187.55 7.03493 42.67 42.67 1.2 PERIOD ALL 43824 691639.97 4169187.55 7.03493 42.67 42.67 1.2 PERIOD ALL 43824 691539.97 4169187.55 7.03493 42.67 42.67 1.2 PERIOD ALL 43824 691539.97 4169187.55 7.03493 42.67 42.67 1.2 PERIOD ALL 43824 691525.93 4169134.68 13.37849 42.67 42.67 1.2 PERIOD ALL 43824 691550.17 4169155.13 10.58254 42.67 42.67 1.2 PERIOD ALL 43824 691550.17 4169155.13 10.58254 42.67 42.67 1.2 PERIOD ALL 43824 691550.17 4169157.13 10.58254 42.67 42.67 1.2 PERIOD ALL 43824 691550.17 4169157.13 10.58254 42.67 42.67 1.2 PERIOD ALL 43824 691550.17 4169157.13 10.58254 42.67 42.67 1.2 PERIOD ALL 43824 691550.39 416927.05 4.74176 42.67 42.67 1.2 PERIOD ALL 43824 691550.39 416927.05 4.74176 42.67 42.67 1.2 PERIOD ALL 43824 691580.89 4169270.50 4.74176 42.67 42.67 1.2 PERIOD ALL 43824 691580.89 4169270.50 4.74176 42.67 42.67 1.2 PERIOD ALL 43824 691580.59 4169135.79 5.5866 42.67 42.67 1.2 PERIOD ALL 43824 691560.99 4169250.39 5.26774 42.67 42.67 1.2 PERIOD ALL 43824 69158.85 4169138.73 5.08666 42.67 42.67 1.2 PERIOD AL												
691503.45 4169016.57 50.94747 42.67 42.67 1.2 PERIOD ALL 43824 691425.07 4169063.43 31.39544 42.22 42.22 1.2 PERIOD ALL 43824 691427.65 4169079.61 26.02284 42.14 42.14 1.2 PERIOD ALL 43824 691447.65 4169070.67 25.4876 42.67 42.67 12. PERIOD ALL 43824 691457.85 4169070.67 25.4876 42.67 42.67 12. PERIOD ALL 43824 691510.69 4169078.34 22.41755 42.67 42.67 12. PERIOD ALL 43824 691510.69 4169078.34 22.41755 42.67 42.67 12. PERIOD ALL 43824 691548.18 4169071.09 21.69432 42.67 42.67 12. PERIOD ALL 43824 691583.54 4169054.48 22.58433 42.67 42.67 12. PERIOD ALL 43824 691598.39 4169122.01 15.42339 42.43 42.43 12. PERIOD ALL 43824 691698.39 4169122.01 15.42339 42.43 42.43 12. PERIOD ALL 43824 691612.22 416914.18 11.1783 42.67 42.67 12. PERIOD ALL 43824 691613.21 4169140.84 9.90236 42.67 42.67 12. PERIOD ALL 43824 691639.39 4169125.75 7.03493 42.67 42.67 12. PERIOD ALL 43824 691639.97 4169185.55 7.03493 42.67 42.67 12. PERIOD ALL 43824 691639.97 4169187.55 7.03493 42.67 42.67 12. PERIOD ALL 43824 691639.97 4169187.55 7.03493 42.67 42.67 12. PERIOD ALL 43824 691639.97 4169187.55 7.03493 42.67 42.67 12. PERIOD ALL 43824 691559.91 4169187.55 7.03493 42.67 42.67 12. PERIOD ALL 43824 691549.81 4169125.63 13.30556 42.67 42.67 12. PERIOD ALL 43824 691552.35 4169135.05 12.30798 42.67 42.67 12. PERIOD ALL 43824 691549.81 4169125.63 13.30656 42.67 42.67 12. PERIOD ALL 43824 691549.81 4169125.63 13.30656 42.67 42.67 12. PERIOD ALL 43824 691549.81 4169125.63 13.30656 42.67 42.67 12. PERIOD ALL 43824 691549.81 4169157.13 10.58254 42.67 42.67 12. PERIOD ALL 43824 691580.89 1469125.63 13.30656 42.67 42.67 12. PERIOD ALL 43824 691580.89 1469125.63 13.30656 42.67 42.67 12. PERIOD ALL 43824 691580.89 1469125.63 13.30656 42.67 42.67 12. PERIOD ALL 43824 691580.89 1469125.63 13.30656 42.67 42.67 12. PERIOD ALL 43824 691580.89 1469125.63 13.30656 42.67 42.67 12. PERIOD ALL 43824 691648.99 1469255 5.17807 42.67 42.67 12. PERIOD ALL 43824 691648.99 1469255 5.17807 42.67 42.67 12. PERIOD ALL 43824 691648.99 1469255 5.17807 42.67 42.67 12. PERIOD												
691425.07 4169063.43 31.39544 42.22 42.22 1.2 PERIOD ALL 43824 691327.52 4169024.66 41.13477 41.9 41.9 1.2 PERIOD ALL 43824 691447.65 4169079.61 26.02284 42.14 42.14 12. PERIOD ALL 43824 691495.78 4169070.67 25.4876 42.67 42.67 12. PERIOD ALL 43824 691510.69 4169078.34 22.41755 42.67 42.67 12. PERIOD ALL 43824 691548.18 4169071.09 21.69432 42.67 42.67 12. PERIOD ALL 43824 691583.54 4169076.48 22.58433 42.67 42.67 12. PERIOD ALL 43824 691596.74 4169086.86 15.75518 42.67 42.67 12. PERIOD ALL 43824 691498.39 416912.01 15.42339 42.43 42.43 12. PERIOD ALL 43824 691511.79 4169116.58 15.65794 42.64 42.64 12. PERIOD ALL 43824 691615.71 4169140.84 9.90236 42.67 42.67 12. PERIOD ALL 43824 691615.71 4169140.84 9.90236 42.67 42.67 12. PERIOD ALL 43824 691639.97 4169186.6 6.9384 42.67 42.67 12. PERIOD ALL 43824 691639.97 416918.5 6.03844 42.67 42.67 12. PERIOD ALL 43824 691515.79 416913.68 13.37649 42.67 42.67 12. PERIOD ALL 43824 691549.55 4169134.68 13.37849 42.52 42.67 12. PERIOD ALL 43824 691519.79 54 169151.65 6.03844 42.67 42.67 12. PERIOD ALL 43824 691519.79 54 169151.65 6.03844 42.67 42.67 12. PERIOD ALL 43824 691519.95 4169136.88 13.37849 42.52 42.52 12. PERIOD ALL 43824 691519.95 4169136.88 13.37849 42.67 42.67 12. PERIOD ALL 43824 691519.95 4169135.05 12.30798 42.67 42.67 12. PERIOD ALL 43824 691550.17 4169157.13 10.58254 42.66 42.66 12. PERIOD ALL 43824 691550.17 4169157.13 10.58254 42.67 42.67 12. PERIOD ALL 43824 691550.17 4169157.13 10.58254 42.67 42.67 12. PERIOD ALL 43824 691638.99 4169277.05 4.74176 42.67 42.67 12. PERIOD ALL 43824 691638.99 4169257.05 4.74176 42.67 42.67 12. PERIOD ALL 43824 691608.89 4169237.05 4.74176 42.67 42.67 12. PERIOD ALL 43824 691608.89 4169237.05 4.74176 42.67 42.67 12. PERIOD ALL 43824 691608.89 4169234.45 5.22982 42.67 42.67 12. PERIOD ALL 43824 691608.89 4169255 5.1860 42.67 42.67 12. PERIOD ALL 43824 691608.89 4169156.29 6.82343 42.67 42.67 12. PERIOD ALL 43824 691608.89 4169156.29 6.82343 42.67 42.67 12. PERIOD ALL 43824 691608.89 4169156.29 6.82343 42.67 42.67 12. PERIOD A		691503.45	4169016.57									
691447.65 4169079.61 26.02284 42.14 42.14 1.2 PERIOD ALL 43824 691495.78 4169070.67 25.4876 42.67 42.67 1.2 PERIOD ALL 43824 691510.69 4169078.34 22.41755 42.67 42.67 1.2 PERIOD ALL 43824 691548.18 4169071.09 21.69432 42.67 42.67 1.2 PERIOD ALL 43824 691583.54 4169054.48 22.58433 42.67 42.67 1.2 PERIOD ALL 43824 691596.74 4169086.86 15.75518 42.67 42.67 1.2 PERIOD ALL 43824 691498.39 4169122.01 15.42339 42.43 42.43 1.2 PERIOD ALL 43824 691511.79 4169116.58 15.65794 42.66 42.66 1.2 PERIOD ALL 43824 691612.82 4169124.18 11.1783 42.67 42.67 1.2 PERIOD ALL 43824 691612.82 4169124.18 11.1783 42.67 42.67 1.2 PERIOD ALL 43824 691615.71 4169140.84 9.90236 42.67 42.67 1.2 PERIOD ALL 43824 691639.97 4169187.55 7.03493 42.67 42.67 1.2 PERIOD ALL 43824 691639.97 4169187.55 7.03493 42.67 42.67 1.2 PERIOD ALL 43824 69154.65 4169198.77 8.21298 42.43 42.43 1.2 PERIOD ALL 43824 69154.55 4169134.68 13.37849 42.52 42.52 1.2 PERIOD ALL 43824 69154.93 1 416915.63 13.30656 42.67 42.67 1.2 PERIOD ALL 43824 69154.93 1 416915.63 13.30656 42.67 42.67 1.2 PERIOD ALL 43824 691550.17 4169134.68 13.37849 42.52 42.52 1.2 PERIOD ALL 43824 691550.17 4169157.13 10.58254 42.66 42.66 1.2 PERIOD ALL 43824 69168.89 4169277.05 4.74176 42.67 42.67 1.2 PERIOD ALL 43824 69168.89 4169277.05 4.74176 42.67 42.67 1.2 PERIOD ALL 43824 69168.08 4169270.05 4.74176 42.67 42.67 1.2 PERIOD ALL 43824 691631.99 416925.59 5.17807 42.67 42.67 1.2 PERIOD ALL 43824 69168.08 4169234.45 5.22982 42.67 42.67 1.2 PERIOD ALL 43824 691698.15 4169155.29 6.82343 42.67 42.67 1.2 PERIOD ALL 43824 69179.2 4169208.89 5.26774 42.67 42.67 1.2 PERIOD ALL 43824 69179.2 4169208.89 5.26774 42.67 42.67 1.2 PERIOD ALL 43824 69179.2 4169208.89 5.26774 42.67 42.67 1.2 PERIOD ALL 43824 69179.2 4169208.89 5.26774 42.67 42.67 1.2 PERIOD ALL 43824 691909.14 4169135.77 5.66285 42.67 42.67 1.2 PERIOD ALL 43824 691909.14 4169135.27 5.66285 42.67 42.67 1.2 PERIOD ALL 43824 691909.14 4169135.2 42.67 42.67 1.2 PERIOD ALL 43824 691909.4 4169156.13 4.73356 41.61 42.67 42.67 1.2 PERIOD ALL 43824 691909.		691425.07	4169063.43	31.39544	42.22	42.22	1.2	PERIOD		43824		
691495.78		691327.52	4169024.66	41.13477	41.9	41.9	1.2	PERIOD	ALL	43824		
691510.69 4169078.34 22.41755 42.67 42.67 1.2 PERIOD ALL 43824 691584.18 4169074.09 21.69432 42.67 42.67 1.2 PERIOD ALL 43824 691583.54 4169054.48 22.58433 42.67 42.67 1.2 PERIOD ALL 43824 691596.74 4169086.86 15.75518 42.67 42.67 1.2 PERIOD ALL 43824 691498.39 4169122.01 15.42339 42.43 42.43 1.2 PERIOD ALL 43824 691591.79 4169116.58 15.65794 42.64 42.64 1.2 PERIOD ALL 43824 691615.71 4169140.84 9.90236 42.67 42.67 1.2 PERIOD ALL 43824 691612.82 4169124.18 11.1783 42.67 42.67 1.2 PERIOD ALL 43824 691639.97 4169187.55 7.03493 42.67 42.67 1.2 PERIOD ALL 43824 691639.97 4169187.55 7.03493 42.67 42.67 1.2 PERIOD ALL 43824 691546.55 4169139.77 8.21298 42.43 42.43 1.2 PERIOD ALL 43824 691546.55 4169136.66 6.93844 42.67 42.67 1.2 PERIOD ALL 43824 691546.55 4169135.05 12.30798 42.67 42.67 1.2 PERIOD ALL 43824 691549.81 4169125.63 13.30656 42.67 42.67 1.2 PERIOD ALL 43824 691549.81 4169125.63 13.30656 42.67 42.67 1.2 PERIOD ALL 43824 691552.35 4169135.05 12.30798 42.67 42.67 1.2 PERIOD ALL 43824 691552.35 4169135.05 12.30798 42.67 42.67 1.2 PERIOD ALL 43824 691550.17 4169157.13 10.58254 42.66 42.66 1.2 PERIOD ALL 43824 69168.49 416927.05 4.74176 42.67 42.67 1.2 PERIOD ALL 43824 69168.89 416927.05 4.74176 42.67 42.67 1.2 PERIOD ALL 43824 69168.08 4169234.45 5.22982 42.67 42.67 1.2 PERIOD ALL 43824 691698.99 416925.5 5.17807 42.67 42.67 1.2 PERIOD ALL 43824 691698.08 4169234.45 5.22982 42.67 42.67 1.2 PERIOD ALL 43824 691698.89 5.56724 42.67 42.67 1.2 PERIOD ALL 43824 691698.15 4169158.77 5.66288 42.67 42.67 1.2 PERIOD ALL 43824 691698.15 4169158.77 5.66288 42.67 42.67 1.2 PERIOD ALL 43824 691909.14 4169158.77 5.66288 42.67 42.67 1.2 PERIOD ALL 43824 691909.14 4169134.22 48.8945 42.67 42.67 1.2 PERIOD ALL 43824 691909.14 4169134.22 48.8945 42.67 42.67 1.2 PERIOD ALL 43824 691909.14 4169134.22 48.8945 42.67 42.67 1.2 PERIOD ALL 43824 691909.14 4169134.22 48.8945 42.67 42.67 1.2 PERIOD ALL 43824 691909.14 4169134.22 48.8945 42.67 42.67 1.2 PERIOD ALL 43824 691904.9 4169134.92 48.8945 42.67 42.67 1.2 PERIOD ALL 43824 691904.		691447.65	4169079.61	26.02284	42.14	42.14	1.2	PERIOD	ALL	43824		
691548.18 4169071.09 21.69432 42.67 42.67 1.2 PERIOD ALL 43824 691596.74 4169068.66 15.75518 42.67 42.67 1.2 PERIOD ALL 43824 691596.74 4169068.66 15.75518 42.67 42.67 1.2 PERIOD ALL 43824 691498.39 4169122.01 15.42339 42.43 42.43 1.2 PERIOD ALL 43824 691511.79 4169116.58 15.65794 42.64 42.64 1.2 PERIOD ALL 43824 691612.82 4169124.18 11.1783 42.67 42.67 1.2 PERIOD ALL 43824 691615.71 4169140.84 9.90236 42.67 42.67 1.2 PERIOD ALL 43824 69163.9.97 4169187.55 7.03493 42.67 42.67 1.2 PERIOD ALL 43824 69163.9.97 4169187.55 7.03493 42.67 42.67 1.2 PERIOD ALL 43824 691546.55 4169196.6 6.93844 42.67 42.67 1.2 PERIOD ALL 43824 691540.59 4169140.84 9.90236 42.67 42.67 1.2 PERIOD ALL 43824 691540.59 4169158.75 8.21298 42.43 42.67 1.2 PERIOD ALL 43824 691540.59 4169134.68 13.37849 42.52 42.52 1.2 PERIOD ALL 43824 691552.35 4169135.05 12.30798 42.67 42.67 1.2 PERIOD ALL 43824 691552.35 4169135.05 12.30798 42.67 42.67 1.2 PERIOD ALL 43824 691552.85 4169157.13 10.58254 42.66 42.66 1.2 PERIOD ALL 43824 691638.49 4169277.05 4.74176 42.67 42.67 1.2 PERIOD ALL 43824 69168.89 4169277.05 4.74176 42.67 42.67 1.2 PERIOD ALL 43824 691691.99 4169255 5.17807 42.67 42.67 1.2 PERIOD ALL 43824 691704.66 416920.42 5.13624 42.67 42.67 1.2 PERIOD ALL 43824 691791.2 416928.89 5.26774 42.67 42.67 1.2 PERIOD ALL 43824 691792.4 4169158.77 5.66285 42.67 42.67 1.2 PERIOD ALL 43824 691698.15 4169158.77 5.66285 42.67 42.67 1.2 PERIOD ALL 43824 69180.39 4169158.77 5.66285 42.67 42.67 1.2 PERIOD ALL 43824 691909.14 4169134.22 4.89745 42.67 42.67 1.2 PERIOD ALL 43824 691909.14 4169138.73 5.08646 42.67 42.67 1.2 PERIOD ALL 43824 691909.14 4169134.22 4.89745 42.67 42.67 1.2 PERIOD ALL 43824 691909.14 4169134.22 4.89745 42.67 42.67 1.2 PERIOD ALL 43824 691909.4 4169158.79 5.66285 42.67 42.67 1.2 PERIOD ALL 43824 691909.4 4169158.79 5.66285 42.67 42.67 1.2 PERIOD ALL 43824 691909.4 4169158.79 5.66285 42.67 42.67 1.2 PERIOD ALL 43824 691909.4 4169158.79 5.66285 42.67 42.67 1.2 PERIOD ALL 43824 691909.4 4169134.22 4.89745 42.67 42.67 1.2 PERIOD ALL 43824 6919		691495.78	4169070.67					PERIOD				
691583.54 4169054.48 22.58433 42.67 42.67 1.2 PERIOD ALL 43824 691596.74 4169086.86 15.75518 42.67 42.67 1.2 PERIOD ALL 43824 691498.39 4169122.01 15.42339 42.43 1.2 PERIOD ALL 43824 691511.79 4169116.58 15.65794 42.64 42.64 12. PERIOD ALL 43824 691612.82 4169124.18 11.783 42.67 42.67 1.2 PERIOD ALL 43824 691615.71 4169140.84 9.90236 42.67 42.67 1.2 PERIOD ALL 43824 691639.97 4169187.55 7.03493 42.67 42.67 1.2 PERIOD ALL 43824 691639.97 4169187.55 7.03493 42.67 42.67 1.2 PERIOD ALL 43824 69154.6.55 4169198.77 8.21298 42.43 42.43 1.2 PERIOD ALL 43824 69154.55 4169198.77 8.21298 42.43 42.43 1.2 PERIOD ALL 43824 691549.81 4169125.63 13.30656 42.67 42.67 1.2 PERIOD ALL 43824 691552.35 4169135.05 12.30798 42.67 42.67 1.2 PERIOD ALL 43824 691550.17 4169157.13 10.58254 42.66 42.66 12 PERIOD ALL 43824 691628.49 4169277.05 4.74176 42.67 42.67 12. PERIOD ALL 43824 691638.99 4169257.05 4.74176 42.67 42.67 12. PERIOD ALL 43824 691638.99 4169257.05 4.74176 42.67 42.67 12. PERIOD ALL 43824 691691.99 4169257.05 4.74176 42.67 42.67 12. PERIOD ALL 43824 691691.99 4169257.05 4.74176 42.67 42.67 12. PERIOD ALL 43824 691691.99 4169257.05 4.74176 42.67 42.67 12. PERIOD ALL 43824 691691.99 4169257.05 4.74176 42.67 42.67 12. PERIOD ALL 43824 691698.89 4169234.45 5.22982 42.67 42.67 12. PERIOD ALL 43824 691698.15 4169135.29 6.82343 42.67 42.67 12. PERIOD ALL 43824 691698.15 4169135.29 6.82343 42.67 42.67 12. PERIOD ALL 43824 691698.15 4169155.29 6.82343 42.67 42.67 12. PERIOD ALL 43824 691698.15 4169158.77 5.66285 42.67 42.67 12. PERIOD ALL 43824 691909.14 4169134.22 4.89745 42.67 42.67 12. PERIOD ALL 43824 691909.14 4169134.22 4.89745 42.67 42.67 12. PERIOD ALL 43824 691909.14 4169134.22 4.89745 42.67 42.67 12. PERIOD ALL 43824 691909.14 4169134.22 4.89745 42.67 42.67 12. PERIOD ALL 43824 691909.4 4169136.73 5.08646 42.67 42.67 12. PERIOD ALL 43824 691909.4 4169136.73 5.08646 42.67 42.67 12. PERIOD ALL 43824 691909.4 4169136.73 5.08646 42.67 42.67 12. PERIOD ALL 43824 691909.9 4169158.77 5.66285 42.67 42.67 12. PERIOD ALL 43824 69190												
691596.74 4169086.86 15.75518 42.67 42.67 1.2 PERIOD ALL 43824 691498.39 4169122.01 15.42339 42.43 42.43 1.2 PERIOD ALL 43824 691511.79 4169116.58 15.65794 42.64 42.64 1.2 PERIOD ALL 43824 691612.82 4169124.18 11.1783 42.67 42.67 1.2 PERIOD ALL 43824 691615.71 4169140.84 9.90236 42.67 42.67 1.2 PERIOD ALL 43824 691639.97 4169187.55 7.03493 42.67 42.67 1.2 PERIOD ALL 43824 691626.94 4169196.6 6.93844 42.67 42.67 1.2 PERIOD ALL 43824 691546.55 4169198.77 8.21298 42.43 42.43 1.2 PERIOD ALL 43824 691549.81 4169125.63 13.30656 42.67 42.67 1.2 PERIOD ALL 43824 691549.81 4169125.63 13.30656 42.67 42.67 1.2 PERIOD ALL 43824 691552.35 4169135.05 12.30798 42.67 42.67 1.2 PERIOD ALL 43824 691550.17 4169157.13 10.58254 42.66 42.66 1.2 PERIOD ALL 43824 691631.99 4169255 5.17807 42.67 42.67 1.2 PERIOD ALL 43824 691631.99 4169255 5.17807 42.67 42.67 1.2 PERIOD ALL 43824 691683.99 4169255 5.17807 42.67 42.67 1.2 PERIOD ALL 43824 691688.89 4169247.05 4.74176 42.67 42.67 1.2 PERIOD ALL 43824 691688.89 4169247.05 4.74176 42.67 42.67 1.2 PERIOD ALL 43824 691688.89 4169248.45 5.22982 42.67 42.67 1.2 PERIOD ALL 43824 691688.89 4169248.45 5.2282 42.67 42.67 1.2 PERIOD ALL 43824 691704.66 4169220.42 5.13624 42.67 42.67 1.2 PERIOD ALL 43824 691688.89 4169238.45 5.2282 42.67 42.67 1.2 PERIOD ALL 43824 691698.15 4169165.29 6.82343 42.67 42.67 1.2 PERIOD ALL 43824 691698.15 4169165.29 6.82343 42.67 42.67 1.2 PERIOD ALL 43824 691698.15 4169165.29 6.82343 42.67 42.67 1.2 PERIOD ALL 43824 691698.15 4169165.29 6.82343 42.67 42.67 1.2 PERIOD ALL 43824 691698.15 4169165.29 6.82343 42.67 42.67 1.2 PERIOD ALL 43824 691988.5 4169138.73 5.08646 42.67 42.67 1.2 PERIOD ALL 43824 691988.5 4169138.73 5.08646 42.67 42.67 1.2 PERIOD ALL 43824 691988.5 4169138.73 5.08646 42.67 42.67 1.2 PERIOD ALL 43824 691684.5 4169136.22 4.89745 42.67 42.67 1.2 PERIOD ALL 43824 691984.5 4169136.22 4.89745 42.67 42.67 1.2 PERIOD ALL 43824 691984.5 4169136.22 4.89745 42.67 42.67 1.2 PERIOD ALL 43824 691984.5 4169136.22 4.89745 42.67 42.67 1.2 PERIOD ALL 43824 69168.89 416												
691498.39 4169122.01 15.42339 42.43 42.43 1.2 PERIOD ALL 43824 691511.79 4169116.58 15.65794 42.64 42.64 12.9 PERIOD ALL 43824 691612.82 4169124.18 11.1783 42.67 42.67 1.2 PERIOD ALL 43824 691615.71 4169140.84 9.90236 42.67 42.67 1.2 PERIOD ALL 43824 691639.97 4169187.55 7.03493 42.67 42.67 1.2 PERIOD ALL 43824 691639.97 4169187.55 7.03493 42.67 42.67 1.2 PERIOD ALL 43824 69156.64 4169198.77 8.21298 42.43 42.43 1.2 PERIOD ALL 43824 691546.55 4169198.77 8.21298 42.43 42.43 1.2 PERIOD ALL 43824 691549.81 4169125.63 13.37849 42.52 42.52 1.2 PERIOD ALL 43824 691549.81 4169125.63 13.30656 42.67 42.67 1.2 PERIOD ALL 43824 691550.35 4169135.05 12.30798 42.67 42.67 1.2 PERIOD ALL 43824 691550.17 4169157.13 10.58254 42.66 42.66 1.2 PERIOD ALL 43824 691638.99 416927.05 4.74176 42.67 42.67 1.2 PERIOD ALL 43824 691638.99 416927.05 4.74176 42.67 42.67 1.2 PERIOD ALL 43824 691638.99 4169255 5.17807 42.67 42.67 1.2 PERIOD ALL 43824 691688.08 4169234.45 5.22982 42.67 42.67 1.2 PERIOD ALL 43824 691688.08 416923.45 5.22982 42.67 42.67 1.2 PERIOD ALL 43824 69179.9 4169255 5.17807 42.67 42.67 1.2 PERIOD ALL 43824 691698.15 416913.05 63.33 42.67 42.67 1.2 PERIOD ALL 43824 691698.15 416915.71 5.66285 42.66 42.66 1.2 PERIOD ALL 43824 69179.2 416920.89 5.26774 42.67 42.67 1.2 PERIOD ALL 43824 691698.15 416915.77 5.66285 42.67 42.67 1.2 PERIOD ALL 43824 691698.15 416915.78 5.66285 42.67 42.67 1.2 PERIOD ALL 43824 69199.14 416915.79 5.66285 42.67 42.67 1.2 PERIOD ALL 43824 69199.14 416915.79 5.66285 42.67 42.67 1.2 PERIOD ALL 43824 69199.14 416913.42 4.89745 42.67 42.67 1.2 PERIOD ALL 43824 69199.14 416915.71 5.66285 42.67 42.67 1.2 PERIOD ALL 43824 69190.14 416915.71 5.66285 42.67 42.67 1.2 PERIOD ALL 43824 69190.14 416913.42 4.89745 42.67 42.67 1.2 PERIOD ALL 43824 69190.14 416913.42 4.89745 42.67 42.67 1.2 PERIOD ALL 43824 69190.14 416913.42 4.89745 42.67 42.67 1.2 PERIOD ALL 43824 69190.14 416913.42 4.89745 42.67 42.67 1.2 PERIOD ALL 43824 69190.14 416913.42 4.89745 42.67 42.67 1.2 PERIOD ALL 43824 69190.14 416913.42 4.89745 42.67 4												
691511.79												
691612.82 4169124.18 11.1783 42.67 42.67 1.2 PERIOD ALL 43824 691615.71 4169140.84 9.90236 42.67 42.67 1.2 PERIOD ALL 43824 691639.97 4169187.55 7.03493 42.67 42.67 1.2 PERIOD ALL 43824 691626.94 4169196.6 6.39844 42.67 42.67 1.2 PERIOD ALL 43824 691546.55 4169198.77 8.21298 42.43 42.43 1.2 PERIOD ALL 43824 691546.55 4169198.77 8.21298 42.43 42.43 1.2 PERIOD ALL 43824 691549.81 4169125.63 13.30656 42.67 42.67 1.2 PERIOD ALL 43824 691552.35 4169135.05 12.30798 42.67 42.67 1.2 PERIOD ALL 43824 691550.17 4169157.13 10.58254 42.66 42.66 1.2 PERIOD ALL 43824 691628.49 4169277.05 4.74176 42.67 42.67 1.2 PERIOD ALL 43824 69168.89 4169234.45 5.22982 42.67 42.67 1.2 PERIOD ALL 43824 691631.99 416925.5 5.17807 42.67 42.67 1.2 PERIOD ALL 43824 691638.08 4169234.45 5.22982 42.67 42.67 1.2 PERIOD ALL 43824 691696.80 4169220.42 5.1674 42.67 42.67 1.2 PERIOD ALL 43824 691698.15 4169126.99 6.82343 42.67 42.67 1.2 PERIOD ALL 43824 691698.15 4169165.29 6.82343 42.67 42.67 1.2 PERIOD ALL 43824 691698.15 4169158.77 5.66285 42.67 42.67 1.2 PERIOD ALL 43824 69188.25 4169172.81 5.51861 42.67 42.67 1.2 PERIOD ALL 43824 69188.25 4169172.81 5.51861 42.67 42.67 1.2 PERIOD ALL 43824 691980.39 4169158.77 5.66285 42.67 42.67 1.2 PERIOD ALL 43824 691982.58 4169172.81 5.51861 42.67 42.67 1.2 PERIOD ALL 43824 691980.39 4169158.77 5.66285 42.67 42.67 1.2 PERIOD ALL 43824 691982.58 416913.87 5.08646 42.67 42.67 1.2 PERIOD ALL 43824 691980.39 4169158.77 5.66285 42.67 42.67 1.2 PERIOD ALL 43824 691982.58 4169138.73 5.08646 42.67 42.67 1.2 PERIOD ALL 43824 691980.39 4169138.73 5.08646 42.67 42.67 1.2 PERIOD ALL 43824 691980.39 4169138.73 5.08646 42.67 42.67 1.2 PERIOD ALL 43824 691909.14 4169134.22 4.88745 42.67 42.67 1.2 PERIOD ALL 43824 691909.14 4169134.22 4.88745 42.67 42.67 1.2 PERIOD ALL 43824 691909.14 4169134.22 4.88745 42.67 42.67 1.2 PERIOD ALL 43824 691909.14 4169134.22 4.88745 42.67 42.67 1.2 PERIOD ALL 43824 691964.45 4169135.61 4.51052 41.62 41.62 1.2 PERIOD ALL 43824 691964.45 4169125.61 4.51052 41.62 41.62 1.2 PERIOD ALL 43824 69196												
691615.71 4169140.84 9.90236 42.67 42.67 1.2 PERIOD ALL 43824 691639.97 4169187.55 7.03493 42.67 42.67 1.2 PERIOD ALL 43824 691626.94 4169196.6 6.93844 42.67 42.67 1.2 PERIOD ALL 43824 691546.55 4169198.77 8.21298 42.43 42.43 1.2 PERIOD ALL 43824 691547.95 4169134.68 13.37849 42.52 42.52 1.2 PERIOD ALL 43824 691549.81 4169125.63 13.30656 42.67 42.67 1.2 PERIOD ALL 43824 691552.35 4169135.05 12.30798 42.67 42.67 1.2 PERIOD ALL 43824 691552.35 4169135.05 12.30798 42.67 42.67 1.2 PERIOD ALL 43824 691638.49 4169277.05 4.74176 42.67 42.67 1.2 PERIOD ALL 43824 691638.9 4169277.05 4.74176 42.67 42.67 1.2 PERIOD ALL 43824 691688.08 4169234.45 5.22982 42.67 42.67 1.2 PERIOD ALL 43824 691680.88 4169234.45 5.22982 42.67 42.67 1.2 PERIOD ALL 43824 691719.2 416920.89 5.26774 42.67 42.67 1.2 PERIOD ALL 43824 691698.15 4169165.29 6.82343 42.67 42.67 1.2 PERIOD ALL 43824 691698.15 4169165.29 6.82343 42.67 42.67 1.2 PERIOD ALL 43824 691882.58 4169138.73 5.66285 42.67 42.67 1.2 PERIOD ALL 43824 69179.2 4169208.89 5.26774 42.67 42.67 1.2 PERIOD ALL 43824 691698.15 4169163.29 6.82343 42.67 42.67 1.2 PERIOD ALL 43824 691698.15 4169163.29 6.82343 42.67 42.67 1.2 PERIOD ALL 43824 69179.2 4169208.9 5.26774 42.67 42.67 1.2 PERIOD ALL 43824 69179.3 4169138.73 5.66285 42.67 42.67 1.2 PERIOD ALL 43824 69179.8.18 5.51861 42.67 42.67 1.2 PERIOD ALL 43824 69179.8.18 5.51861 42.67 42.67 1.2 PERIOD ALL 43824 69179.8.18 5.51861 42.67 42.67 1.2 PERIOD ALL 43824 69179.8.8 4169138.73 5.08646 42.67 42.67 1.2 PERIOD ALL 43824 691909.14 4169134.22 4.89745 42.67 42.67 1.2 PERIOD ALL 43824 691909.14 4169134.22 4.89745 42.67 42.67 1.2 PERIOD ALL 43824 691940.9 4169126.13 4.73356 41.51 41.05 1.2 PERIOD ALL 43824 691588.8 4169332.77 4.04581 41.05 41.05 1.2 PERIOD ALL 43824 691940.9 4169125.61 4.73356 41.51 41.51 1.2 PERIOD ALL 43824 691940.9 4169125.61 4.51052 41.62 41.62 41.62 1.2 PERIOD ALL 43824 691940.9 4169125.61 4.51052 41.62 41.62 41.62 1.2 PERIOD ALL 43824 691940.9 4169125.61 4.51052 41.62 41.62 41.62 1.2 PERIOD ALL 43824 692035.62 4169140.52 3.69												
691639.97 4169187.55 7.03493 42.67 42.67 1.2 PERIOD ALL 43824 691626.94 4169196.6 6.93844 42.67 42.67 1.2 PERIOD ALL 43824 691546.55 4169198.77 8.21298 42.43 42.43 1.2 PERIOD ALL 43824 691517.95 4169134.68 13.37849 42.52 42.52 1.2 PERIOD ALL 43824 691549.81 4169125.63 13.30656 42.67 42.67 1.2 PERIOD ALL 43824 691552.35 4169135.05 12.30798 42.67 42.67 1.2 PERIOD ALL 43824 691550.17 4169157.13 10.58254 42.66 42.66 1.2 PERIOD ALL 43824 691628.49 4169277.05 4.74176 42.67 42.67 1.2 PERIOD ALL 43824 691631.99 4169255 5.17807 42.67 42.67 1.2 PERIOD ALL 43824 691680.80 4169234.45 5.22982 42.67 42.67 1.2 PERIOD ALL 43824 691704.66 4169220.42 5.13624 42.67 42.67 1.2 PERIOD ALL 43824 691719.2 4169208.89 5.26774 42.67 42.67 1.2 PERIOD ALL 43824 691698.15 4169165.29 6.82343 42.67 42.67 1.2 PERIOD ALL 43824 69188.58 4169138.77 5.66285 42.67 42.67 1.2 PERIOD ALL 43824 69188.58 4169138.73 5.08646 42.67 42.67 1.2 PERIOD ALL 43824 69188.58 4169138.73 5.08646 42.67 42.67 1.2 PERIOD ALL 43824 691909.14 4169134.22 4.89745 42.67 42.67 1.2 PERIOD ALL 43824 691588.8 4169332.77 4.04581 41.05 41.05 1.2 PERIOD ALL 43824 69154.5 4169135.61 4.73356 41.51 41.51 1.2 PERIOD ALL 43824 691940.9 4169126.13 4.73356 41.51 41.51 1.2 PERIOD ALL 43824 691940.9 4169125.61 4.51052 41.62 41.62 1.2 PERIOD ALL 43824 691940.9 4169125.61 4.51052 41.62 41.62 1.2 PERIOD ALL 43824 691940.9 4169125.61 4.51052 41.62 41.62 1.2 PERIOD ALL 43824 691940.9 4169125.61 4.51052 41.62 41.62 1.2 PERIOD ALL 43824 691964.45 4169125.61 4.51052 41.62 41.62 1.2 PERIOD ALL 43824 691964.45 4169125.61 4.51052 41.62 41.62 1.2 PERIOD ALL 43824 691964.59 4169140.52 3.69096 43 43.13 43.13 1.2 PERIOD ALL 43824 692048.97 4169140.26 3.59318 43.13 43.13 1.2 PERIOD ALL 43824												
691626.94 4169196.6 6.93844 42.67 42.67 1.2 PERIOD ALL 43824 691546.55 4169198.77 8.21298 42.43 42.43 1.2 PERIOD ALL 43824 691517.95 4169134.68 13.37849 42.52 42.52 1.2 PERIOD ALL 43824 691549.81 4169125.63 13.30656 42.67 42.67 1.2 PERIOD ALL 43824 691552.35 4169135.05 12.30798 42.67 42.67 1.2 PERIOD ALL 43824 691550.17 4169157.13 10.58254 42.66 42.66 1.2 PERIOD ALL 43824 691628.49 4169277.05 4.74176 42.67 42.67 1.2 PERIOD ALL 43824 691631.99 4169255 5.17807 42.67 42.67 1.2 PERIOD ALL 43824 691668.08 4169234.45 5.22982 42.67 42.67 1.2 PERIOD ALL 43824 691704.66 4169220.42 5.13624 42.67 42.67 1.2 PERIOD ALL 43824 691791.2 4169208.89 5.26774 42.67 42.67 1.2 PERIOD ALL 43824 691698.15 4169165.29 6.82343 42.67 42.67 1.2 PERIOD ALL 43824 691898.15 4169165.29 6.82343 42.67 42.67 1.2 PERIOD ALL 43824 691882.58 4169172.81 5.51861 42.67 42.67 1.2 PERIOD ALL 43824 691882.58 4169138.73 5.08646 42.67 42.67 1.2 PERIOD ALL 43824 691882.58 4169138.73 5.08646 42.67 42.67 1.2 PERIOD ALL 43824 691909.14 4169134.22 4.89745 42.67 42.67 1.2 PERIOD ALL 43824 691909.14 4169134.22 4.89745 42.67 42.67 1.2 PERIOD ALL 43824 691909.14 4169134.22 4.89745 42.67 42.67 1.2 PERIOD ALL 43824 691909.14 4169134.22 4.89745 42.67 42.67 1.2 PERIOD ALL 43824 691909.14 4169134.22 4.89745 42.67 42.67 1.2 PERIOD ALL 43824 691909.14 4169134.22 4.89745 42.67 42.67 1.2 PERIOD ALL 43824 691909.14 4169134.22 4.89745 42.67 42.67 1.2 PERIOD ALL 43824 691909.44 4169134.22 4.89745 42.67 42.67 1.2 PERIOD ALL 43824 691909.44 4169134.22 4.89745 42.67 42.67 1.2 PERIOD ALL 43824 691909.44 4169134.22 4.89745 42.67 42.67 1.2 PERIOD ALL 43824 691964.45 4169379.94 3.44478 39.49 39.49 39.49 1.2 PERIOD ALL 43824 691964.45 4169125.61 4.51052 41.62 41.62 1.2 PERIOD ALL 43824 691964.45 4169125.61 4.51052 41.62 41.62 1.2 PERIOD ALL 43824 691964.95 4169140.52 3.69096 43 41.51 41.51 1.2 PERIOD ALL 43824 691964.95 4169140.52 3.69096 43 43 1.2 PERIOD ALL 43824 692035.62 4169140.52 3.69096 43 43.13 43.13 1.2 PERIOD ALL 43824 692048.97 4169140.56 3.59318 43.13 43.13 1.2 PERIOD ALL 4												
691546.55 4169198.77 8.21298 42.43 42.43 1.2 PERIOD ALL 43824 691517.95 4169134.68 13.37849 42.52 42.52 1.2 PERIOD ALL 43824 691549.81 4169125.63 13.30656 42.67 42.67 1.2 PERIOD ALL 43824 691552.35 4169135.05 12.30798 42.67 42.67 1.2 PERIOD ALL 43824 691550.17 4169157.13 10.58254 42.66 42.66 12. PERIOD ALL 43824 691638.49 4169277.05 4.74176 42.67 42.67 1.2 PERIOD ALL 43824 691631.99 4169255 5.17807 42.67 42.67 1.2 PERIOD ALL 43824 69168.08 4169234.45 5.22982 42.67 42.67 1.2 PERIOD ALL 43824 691704.66 4169220.42 5.13624 42.67 42.67 1.2 PERIOD ALL 43824 691719.2 4169208.89 5.26774 42.67 42.67 1.2 PERIOD ALL 43824 691698.15 4169165.29 6.82343 42.67 42.67 1.2 PERIOD ALL 43824 69180.39 4169158.77 5.66285 42.67 42.67 1.2 PERIOD ALL 43824 691785.85 4169172.81 5.51861 42.67 42.67 1.2 PERIOD ALL 43824 691882.58 4169138.73 5.08646 42.67 42.67 1.2 PERIOD ALL 43824 69189.58 4169138.73 5.08646 42.67 42.67 1.2 PERIOD ALL 43824 69189.58 4169138.73 5.08646 42.67 42.67 1.2 PERIOD ALL 43824 691990.14 4169134.22 4.89745 42.67 42.67 1.2 PERIOD ALL 43824 691909.14 4169134.22 4.89745 42.67 42.67 1.2 PERIOD ALL 43824 691909.14 4169134.22 4.89745 42.67 42.67 1.2 PERIOD ALL 43824 691909.14 4169134.22 4.89745 42.67 42.67 1.2 PERIOD ALL 43824 691909.14 4169134.22 4.89745 42.67 42.67 1.2 PERIOD ALL 43824 691909.14 4169134.22 4.89745 42.67 42.67 1.2 PERIOD ALL 43824 691909.14 4169134.22 4.89745 42.67 42.67 1.2 PERIOD ALL 43824 691909.14 4169134.22 4.89745 42.67 42.67 1.2 PERIOD ALL 43824 691909.14 4169134.22 4.89745 42.67 42.67 1.2 PERIOD ALL 43824 691940.9 4169126.13 4.73356 41.51 41.51 1.2 PERIOD ALL 43824 691940.9 4169126.13 4.73356 41.51 41.51 1.2 PERIOD ALL 43824 691940.9 4169125.61 4.51052 41.62 1.2 PERIOD ALL 43824 691940.9 4169125.61 4.51052 41.62 1.2 PERIOD ALL 43824 691964.45 4169135.61 4.51052 41.62 1.2 PERIOD ALL 43824 691968.97 4169140.52 3.69096 43 43 11.2 PERIOD ALL 43824 692035.62 4169140.52 3.69096 43 43.13 1.2 PERIOD ALL 43824												
691549.81 4169125.63 13.30656 42.67 42.67 1.2 PERIOD ALL 43824 691552.35 4169135.05 12.30798 42.67 42.67 1.2 PERIOD ALL 43824 691550.17 4169157.13 10.58254 42.66 42.66 1.2 PERIOD ALL 43824 691628.49 4169277.05 4.74176 42.67 42.67 1.2 PERIOD ALL 43824 691631.99 4169255 5.17807 42.67 42.67 1.2 PERIOD ALL 43824 691668.08 4169234.45 5.22982 42.67 42.67 1.2 PERIOD ALL 43824 691704.66 416920.42 5.13624 42.67 42.67 1.2 PERIOD ALL 43824 69179.2 4169208.89 5.26774 42.67 42.67 1.2 PERIOD ALL 43824 691800.39 4169158.77 5.66285 42.67 42.67 1.2 PERIOD ALL 43824 691800.39 4169158.77 5.66285 42.67 42.67 1.2 PERIOD ALL 43824 691882.58 4169172.81 5.51861 42.67 42.67 1.2 PERIOD ALL 43824 691909.14 4169138.73 5.08646 42.67 42.67 1.2 PERIOD ALL 43824 691909.14 4169138.73 5.08646 42.67 42.67 1.2 PERIOD ALL 43824 691909.14 4169134.22 4.89745 42.67 42.67 1.2 PERIOD ALL 43824 691909.14 4169134.22 4.89745 42.67 42.67 1.2 PERIOD ALL 43824 691909.14 4169134.22 4.89745 42.67 42.67 1.2 PERIOD ALL 43824 691909.14 4169134.22 4.89745 42.67 42.67 1.2 PERIOD ALL 43824 691909.14 4169134.22 4.89745 42.67 42.67 1.2 PERIOD ALL 43824 691909.14 4169134.22 4.89745 42.67 42.67 1.2 PERIOD ALL 43824 691909.14 4169134.22 4.89745 42.67 42.67 1.2 PERIOD ALL 43824 691909.14 4169134.22 4.89745 42.67 42.67 1.2 PERIOD ALL 43824 691909.4 4169136.13 4.73356 41.51 41.05 1.2 PERIOD ALL 43824 691940.9 4169126.13 4.73356 41.51 41.51 1.2 PERIOD ALL 43824 691964.45 4169125.61 4.51052 41.62 41.62 1.2 PERIOD ALL 43824 691964.45 4169125.61 4.51052 41.62 41.62 1.2 PERIOD ALL 43824 692035.62 4169140.52 3.69096 43 43 13 1.2 PERIOD ALL 43824 692035.62 4169140.52 3.69096 43 43.13 1.2 PERIOD ALL 43824 692035.62 4169140.52 3.69096 43 43.13 1.2 PERIOD ALL 43824 692035.62 4169140.26 3.59318 43.13 43.13 1.2 PERIOD ALL 43824												
691552.35 4169135.05 12.30798 42.67 42.67 1.2 PERIOD ALL 43824 691550.17 4169157.13 10.58254 42.66 42.66 1.2 PERIOD ALL 43824 691628.49 4169277.05 4.74176 42.67 42.67 1.2 PERIOD ALL 43824 691631.99 4169255 5.17807 42.67 42.67 1.2 PERIOD ALL 43824 691668.08 4169234.45 5.22982 42.67 42.67 1.2 PERIOD ALL 43824 691704.66 4169220.42 5.13624 42.67 42.67 1.2 PERIOD ALL 43824 691719.2 4169208.89 5.26774 42.67 42.67 1.2 PERIOD ALL 43824 691698.15 4169165.29 6.82343 42.67 42.67 1.2 PERIOD ALL 43824 691800.39 4169158.77 5.66285 42.67 42.67 1.2 PERIOD ALL 43824 691785.85 4169172.81 5.51861 42.67 42.67 1.2 PERIOD ALL 43824 691882.58 4169138.73 5.08646 42.67 42.67 1.2 PERIOD ALL 43824 691999.14 4169134.22 4.89745 42.67 42.67 1.2 PERIOD ALL 43824 691999.14 4169332.77 4.04581 41.05 41.05 1.2 PERIOD ALL 43824 691574.65 4169379.94 3.44478 39.49 39.49 1.2 PERIOD ALL 43824 691964.45 4169125.61 4.51052 41.62 41.62 1.2 PERIOD ALL 43824 692035.62 4169140.52 3.69096 43 43 1.2 PERIOD ALL 43824 692035.62 4169140.52 3.69096 43 43 1.2 PERIOD ALL 43824 692048.97 4169140.26 3.59318 43.13 43.13 1.2 PERIOD ALL 43824		691517.95	4169134.68	13.37849	42.52	42.52	1.2	PERIOD	ALL	43824		
691550.17 4169157.13 10.58254 42.66 42.66 1.2 PERIOD ALL 43824 691628.49 4169277.05 4.74176 42.67 42.67 1.2 PERIOD ALL 43824 691631.99 4169255 5.17807 42.67 42.67 1.2 PERIOD ALL 43824 691668.08 4169234.45 5.22982 42.67 42.67 1.2 PERIOD ALL 43824 691704.66 4169220.42 5.13624 42.67 42.67 1.2 PERIOD ALL 43824 691719.2 4169208.89 5.26774 42.67 42.67 1.2 PERIOD ALL 43824 691698.15 4169165.29 6.82343 42.67 42.67 1.2 PERIOD ALL 43824 691800.39 4169158.77 5.66285 42.67 42.67 1.2 PERIOD ALL 43824 691785.85 4169172.81 5.51861 42.67 42.67 1.2 PERIOD ALL 43824 691882.58 4169138.73 5.08646 42.67 42.67 1.2 PERIOD ALL 43824 691909.14 4169134.22 4.89745 42.67 42.67 1.2 PERIOD ALL 43824 691999.14 416934.22 4.89745 42.67 42.67 1.2 PERIOD ALL 43824 691588.8 4169332.77 4.04581 41.05 41.05 1.2 PERIOD ALL 43824 691574.65 4169379.94 3.44478 39.49 39.49 1.2 PERIOD ALL 43824 691940.9 4169126.13 4.73356 41.51 41.51 1.2 PERIOD ALL 43824 691964.45 4169125.61 4.51052 41.62 41.62 1.2 PERIOD ALL 43824 692035.62 4169140.52 3.69096 43 43 1.2 PERIOD ALL 43824 692035.62 4169140.52 3.69096 43 43.13 1.2 PERIOD ALL 43824		691549.81	4169125.63	13.30656	42.67	42.67	1.2	PERIOD	ALL	43824		
691628.49 4169277.05 4.74176 42.67 42.67 1.2 PERIOD ALL 43824 691631.99 4169255 5.17807 42.67 42.67 1.2 PERIOD ALL 43824 691668.08 4169234.45 5.22982 42.67 42.67 1.2 PERIOD ALL 43824 691704.66 4169220.42 5.13624 42.67 42.67 1.2 PERIOD ALL 43824 691719.2 4169208.89 5.26774 42.67 42.67 1.2 PERIOD ALL 43824 691698.15 4169165.29 6.82343 42.67 42.67 1.2 PERIOD ALL 43824 691800.39 4169158.77 5.66285 42.67 42.67 1.2 PERIOD ALL 43824 691785.85 4169172.81 5.51861 42.67 42.67 1.2 PERIOD ALL 43824 691882.58 4169138.73 5.08646 42.67 42.67 1.2 PERIOD ALL 43824 691909.14 4169134.22 4.89745 42.67 42.67 1.2 PERIOD ALL 43824 691588.8 4169332.77 4.04581 41.05 41.05 1.2 PERIOD ALL 43824 691574.65 4169379.94 3.44478 39.49 39.49 1.2 PERIOD ALL 43824 691940.9 4169126.13 4.73356 41.51 41.51 1.2 PERIOD ALL 43824 691964.45 4169125.61 4.51052 41.62 41.62 1.2 PERIOD ALL 43824 692035.62 4169140.52 3.69096 43 43 1.2 PERIOD ALL 43824 692048.97 4169140.26 3.59318 43.13 43.13 1.2 PERIOD ALL 43824		691552.35	4169135.05	12.30798	42.67	42.67	1.2	PERIOD	ALL	43824		
691631.99			4169157.13									
691668.08 4169234.45 5.22982 42.67 42.67 1.2 PERIOD ALL 43824 691704.66 4169220.42 5.13624 42.67 42.67 1.2 PERIOD ALL 43824 691719.2 4169208.89 5.26774 42.67 42.67 1.2 PERIOD ALL 43824 691698.15 4169165.29 6.82343 42.67 42.67 1.2 PERIOD ALL 43824 691800.39 4169158.77 5.66285 42.67 42.67 1.2 PERIOD ALL 43824 691785.85 4169172.81 5.51861 42.67 42.67 1.2 PERIOD ALL 43824 691882.58 4169138.73 5.08646 42.67 42.67 1.2 PERIOD ALL 43824 691909.14 4169134.22 4.89745 42.67 42.67 1.2 PERIOD ALL 43824 691588.8 4169332.77 4.04581 41.05 41.05 1.2 PERIOD ALL 43824 691574.65 4169379.94 3.44478 39.49 39.49 1.2 PERIOD ALL 43824 691940.9 4169126.13 4.73356 41.51 41.51 1.2 PERIOD ALL 43824 691964.45 4169125.61 4.51052 41.62 41.62 1.2 PERIOD ALL 43824 692035.62 4169140.52 3.69096 43 43 13 1.2 PERIOD ALL 43824 692048.97 4169140.26 3.59318 43.13 43.13 1.2 PERIOD ALL 43824												
691704.66 4169220.42 5.13624 42.67 42.67 1.2 PERIOD ALL 43824 691719.2 4169208.89 5.26774 42.67 42.67 1.2 PERIOD ALL 43824 691698.15 4169165.29 6.82343 42.67 42.67 1.2 PERIOD ALL 43824 691800.39 4169158.77 5.66285 42.67 42.67 1.2 PERIOD ALL 43824 691785.85 4169172.81 5.51861 42.67 42.67 1.2 PERIOD ALL 43824 691882.58 4169138.73 5.08646 42.67 42.67 1.2 PERIOD ALL 43824 691909.14 4169134.22 4.89745 42.67 42.67 1.2 PERIOD ALL 43824 691588.8 4169332.77 4.04581 41.05 41.05 1.2 PERIOD ALL 43824 691574.65 4169379.94 3.44478 39.49 39.49 1.2 PERIOD ALL 43824 691940.9 4169126.13 4.73356 41.51 41.51 1.2 PERIOD ALL 43824 691964.45 4169125.61 4.51052 41.62 41.62 1.2 PERIOD ALL 43824 692035.62 4169140.52 3.69096 43 43 13 1.2 PERIOD ALL 43824 692048.97 4169140.26 3.59318 43.13 43.13 1.2 PERIOD ALL 43824												
691719.2       4169208.89       5.26774       42.67       42.67       1.2 PERIOD       ALL       43824         691698.15       4169165.29       6.82343       42.67       42.67       1.2 PERIOD       ALL       43824         691800.39       4169158.77       5.66285       42.67       42.67       1.2 PERIOD       ALL       43824         691785.85       4169172.81       5.51861       42.67       42.67       1.2 PERIOD       ALL       43824         691882.58       4169138.73       5.08646       42.67       42.67       1.2 PERIOD       ALL       43824         691909.14       4169134.22       4.89745       42.67       42.67       1.2 PERIOD       ALL       43824         691588.8       4169332.77       4.04581       41.05       41.05       1.2 PERIOD       ALL       43824         691574.65       4169379.94       3.44478       39.49       39.49       1.2 PERIOD       ALL       43824         691940.9       4169125.61       4.73356       41.51       41.51       1.2 PERIOD       ALL       43824         692035.62       4169140.52       3.69096       43       43       1.2 PERIOD       ALL       43824         692048.97												
691698.15 4169165.29 6.82343 42.67 42.67 1.2 PERIOD ALL 43824 691800.39 4169158.77 5.66285 42.67 42.67 1.2 PERIOD ALL 43824 691785.85 4169172.81 5.51861 42.67 42.67 1.2 PERIOD ALL 43824 691882.58 4169138.73 5.08646 42.67 42.67 1.2 PERIOD ALL 43824 691909.14 4169134.22 4.89745 42.67 42.67 1.2 PERIOD ALL 43824 691588.8 4169332.77 4.04581 41.05 41.05 1.2 PERIOD ALL 43824 691574.65 4169379.94 3.44478 39.49 39.49 1.2 PERIOD ALL 43824 691940.9 4169126.13 4.73356 41.51 41.51 1.2 PERIOD ALL 43824 691964.45 4169125.61 4.51052 41.62 41.62 1.2 PERIOD ALL 43824 692035.62 4169140.52 3.69096 43 43 13 1.2 PERIOD ALL 43824 692048.97 4169140.26 3.59318 43.13 43.13 1.2 PERIOD ALL 43824												
691800.39												
691785.85 4169172.81 5.51861 42.67 42.67 1.2 PERIOD ALL 43824 691882.58 4169138.73 5.08646 42.67 42.67 1.2 PERIOD ALL 43824 691909.14 4169134.22 4.89745 42.67 42.67 1.2 PERIOD ALL 43824 691588.8 4169332.77 4.04581 41.05 41.05 1.2 PERIOD ALL 43824 691574.65 4169379.94 3.44478 39.49 39.49 1.2 PERIOD ALL 43824 691940.9 4169126.13 4.73356 41.51 41.51 1.2 PERIOD ALL 43824 691964.45 4169125.61 4.51052 41.62 41.62 1.2 PERIOD ALL 43824 692035.62 4169140.52 3.69096 43 43 1.2 PERIOD ALL 43824 692048.97 4169140.26 3.59318 43.13 43.13 1.2 PERIOD ALL 43824												
691882.58       4169138.73       5.08646       42.67       42.67       1.2 PERIOD       ALL       43824         691909.14       4169134.22       4.89745       42.67       42.67       1.2 PERIOD       ALL       43824         691588.8       4169332.77       4.04581       41.05       41.05       1.2 PERIOD       ALL       43824         691574.65       4169379.94       3.44478       39.49       39.49       1.2 PERIOD       ALL       43824         691940.9       4169126.13       4.73356       41.51       41.51       1.2 PERIOD       ALL       43824         691964.45       4169125.61       4.51052       41.62       41.62       1.2 PERIOD       ALL       43824         692035.62       4169140.52       3.69096       43       43       1.2 PERIOD       ALL       43824         692048.97       4169140.26       3.59318       43.13       43.13       1.2 PERIOD       ALL       43824												
691909.14 4169134.22 4.89745 42.67 42.67 1.2 PERIOD ALL 43824 691588.8 4169332.77 4.04581 41.05 41.05 1.2 PERIOD ALL 43824 691574.65 4169379.94 3.44478 39.49 39.49 1.2 PERIOD ALL 43824 691940.9 4169126.13 4.73356 41.51 41.51 1.2 PERIOD ALL 43824 691964.45 4169125.61 4.51052 41.62 41.62 1.2 PERIOD ALL 43824 692035.62 4169140.52 3.69096 43 43 1.2 PERIOD ALL 43824 692048.97 4169140.26 3.59318 43.13 43.13 1.2 PERIOD ALL 43824												
691588.8       4169332.77       4.04581       41.05       41.05       1.2 PERIOD       ALL       43824         691574.65       4169379.94       3.44478       39.49       39.49       1.2 PERIOD       ALL       43824         691940.9       4169126.13       4.73356       41.51       41.51       1.2 PERIOD       ALL       43824         691964.45       4169125.61       4.51052       41.62       41.62       1.2 PERIOD       ALL       43824         692035.62       4169140.52       3.69096       43       43       1.2 PERIOD       ALL       43824         692048.97       4169140.26       3.59318       43.13       43.13       1.2 PERIOD       ALL       43824												
691574.65 4169379.94 3.44478 39.49 39.49 1.2 PERIOD ALL 43824 691940.9 4169126.13 4.73356 41.51 41.51 1.2 PERIOD ALL 43824 691964.45 4169125.61 4.51052 41.62 41.62 1.2 PERIOD ALL 43824 692035.62 4169140.52 3.69096 43 43 1.2 PERIOD ALL 43824 692048.97 4169140.26 3.59318 43.13 43.13 1.2 PERIOD ALL 43824												
691940.9       4169126.13       4.73356       41.51       41.51       1.2 PERIOD       ALL       43824         691964.45       4169125.61       4.51052       41.62       41.62       1.2 PERIOD       ALL       43824         692035.62       4169140.52       3.69096       43       43       1.2 PERIOD       ALL       43824         692048.97       4169140.26       3.59318       43.13       43.13       1.2 PERIOD       ALL       43824												
692035.62 4169140.52 3.69096 43 43 1.2 PERIOD ALL 43824 692048.97 4169140.26 3.59318 43.13 43.13 1.2 PERIOD ALL 43824		691940.9										
692048.97 4169140.26 3.59318 43.13 43.13 1.2 PERIOD ALL 43824		691964.45	4169125.61	4.51052	41.62	41.62	1.2	PERIOD	ALL	43824		
		692035.62	4169140.52	3.69096	43	43	1.2	PERIOD	ALL	43824		
692062.83 4169163.29 3.27177 41.26 43.28 1.2 PERIOD ALL 43824			4169140.26	3.59318					ALL			
		692062.83	4169163.29	3.27177	41.26	43.28	1.2	PERIOD	ALL	43824		

692075.66	4169171.4	3.12325	41.8	41.8	1.2 PERIOD	ALL	43824
692162.26	4169160.15	2.73993	43.81	43.81	1.2 PERIOD	ALL	43824
692164.36	4169145.49	2.82172	44.07	44.07	1.2 PERIOD	ALL	43824
692179.53	4169145.49	2.74266	43.91	43.91	1.2 PERIOD	ALL	43824
692194.88	4169132.19	2.74367	43.58	43.58	1.2 PERIOD	ALL	43824
692206.67	4169126.4	2.71639	43.38	43.38	1.2 PERIOD	ALL	43824
691466.77	4168373.67	3.65808	42.38	42.38	1.2 PERIOD	ALL	43824
691453.41	4168320.26	3.07416	42.37	42.37	1.2 PERIOD	ALL	43824
691537.75	4168319.55	4.08713	42.37	42.37	1.2 PERIOD	ALL	43824
691409.97	4168212.93	2.13965	42.37	42.37	1.2 PERIOD	ALL	43824
691405.4	4168168.24	1.96427	42.37	42.37	1.2 PERIOD	ALL	43824
691535.39	4168247.96	3.3657	42.37	42.37	1.2 PERIOD	ALL	43824
691558.74	4168206.32	3.18505	42.37	42.37	1.2 PERIOD	ALL	43824
691586.67	4168224.1	3.49647	42.37	42.37	1.2 PERIOD	ALL	43824
691580.58	4168186.01	3.14638	42.37	42.37	1.2 PERIOD	ALL	43824
691545.54	4168110.86	2.50793	42.37	42.37	1.2 PERIOD	ALL	43824
691540.46	4168095.63	2.40989	42.37	42.37	1.2 PERIOD	ALL	43824
691486.13	4168117.46	2.26241	42.37	42.37	1.2 PERIOD	ALL	43824
691586.16	4168105.78	2.63639	42.37	42.37	1.2 PERIOD	ALL	43824
691480.55	4168089.54	2.12034	42.37	42.37	1.2 PERIOD	ALL	43824
691368.84	4168031.65	1.45201	42.06	42.06	1.2 PERIOD	ALL	43824
691468.87	4168043.84	1.90565	42.37	42.37	1.2 PERIOD	ALL	43824
691469.88	4168026.06	1.85276	42.37	42.37	1.2 PERIOD	ALL	43824
691543.51	4168055.52	2.23394	42.37	42.37	1.2 PERIOD	ALL	43824
691543	4168041.3	2.17131	42.37	42.37	1.2 PERIOD	ALL	43824
691571.44	4168062.62	2.35906	42.37	42.37	1.2 PERIOD	ALL	43824
691452.62	4168100.71	2.02256	42.37	42.37	1.2 PERIOD	ALL	43824
691506.7	4168892.79	103.2325	42.67	42.67	1.2 PERIOD	ALL	43824

\*\* CONCUNIT ug/ m^3

\*\* DEPUNIT g/m^

2

#### DEPARTMENT OF PLANNING AND COMMUNITY DEVELOPMENT

1010 10th Street, Suite 3400, Modesto, CA 95354

Planning Phone: (209) 525-6330 Fax: (209) 525-5911 Building Phone: (209) 525-6557 Fax: (209) 525-7759

# **Stanislaus County**

# PLANNING AND COMMUNITY DEVELOPMENT

# **Amended Mitigation Monitoring and Reporting Program**

(New text is in bold font and deleted text is in strikethrough.) Adapted from CEQA Guidelines sec. 15097 Final Text, October 26, 1998 March 12, 2025

1. Project title and location: Use Permit Application No. PLN2019-0075

Masroc Farms

616 N. Hopper Road, on the southeast corner of Hopper Road and Creekside Lane, north of the Modesto Irrigation District Main Canal, in the

Modesto area. APNs 009-016-024 & -025.

David Zwald, Masroc Farms Project Applicant name and address:

> 616 N. Hopper Road Modesto, CA 953

3. Person Responsible for Implementing

Mitigation Program (Applicant Representative): David Zwald, Masroc Farms

4. Contact person at County: Kristen Anaya, Senior Planner

(209) 525-6330

#### MITIGATION MEASURES AND MONITORING PROGRAM:

#### XII. NOISE

No. 1 Mitigation Measure: Noise control measures, consisting of noise barriers, greaseable bearings.

rubber surfaces, bag house exhaust silencers, acoustic screens, and equipment shielding, as identified in the Environmental Noise Assessment Update by Bollard Acoustical Consultants, Inc. dated October 25, 2024 shall be implemented and maintained during facility operations where noisegenerating hulling, shelling, sorting equipment, and auger lines are used, unless alternative measures providing equivalent or greater noise attenuation are approved and implemented pursuant to Mitigation Measure

No. 3.

Who Implements the Measure: Operator/Property Owner

When should the measure be implemented: Upon project approval

When should it be completed: Ongoing

Who verifies compliance: Stanislaus County Planning Department, in

consultation with a qualified noise consultant

**EXHIBIT E** 292

Other Responsible Agencies: N/A

No. 2 Mitigation Measure: Prior to start of the 2025 almond harvest season, the existing auger line

motor shall be replaced with a quieter model, subject to all applicable

building permitting requirements.

Who Implements the Measure: Operator/Property Owner

When should the measure be implemented: Prior to the start of the 2025 almond harvest

season

When should it be completed: Prior to the start of the 2025 almond harvest

season

Who verifies compliance: Stanislaus County Planning Department, in

consultation with a qualified noise consultant

Other Responsible Agencies: N/A

No. 3 Mitigation Measure:

Noise levels associated with on-site activities shall comply with all applicable Stanislaus County noise standards. In the event that a documented noise complaint is received by the County, for noise resulting from activities associated with Use Permit No. PLN2019-0075, such complaint shall be investigated to determine if the allowable noise standards were exceeded. A documented noise complaint shall be considered one of the following:

- **A)** mMultiple bona fide complaints received during a 24-hour period from more than one property owner and/or resident of the surrounding area; or,
- B) rReceipt of noise measurements showing exceeded noise standards from a noise consultant determined by the County Planning Director to be qualified; or,
- **C)** FReceipt of results from noise monitoring equipment calibrated by a noise consultant determined by the County Planning Director to be qualified and showing exceeded noise standards.

Upon receipt of a documented noise complaint, the County mayshall require additional noise analysis to be conducted, at the operator's/property owner's expenseest, in order to determine if noise standards may have been exceeded, or to identify sound control measures to reduce onsite noise in the event the documented complaint via the methods identified in B or C above show exceeded noise standards.

An exception to the noise analysis may be allowed by the County if the applicant has identified the source of the noise exceedance and provided verification of operational changes within 48 hours of being notified by the County, and the complaining party makes no further bona fide complaints for 48 hours.

Any additional noise analysis required to be conducted, including review, acceptance, development of recommended sound controls, and/or inspection associated with noise mitigation, shall be conducted by a qualified noise consultant, whose contract shall be procured either by the County Planning Department or by the operator/property owner. Should the County Planning Department procure the contract, a deposit based on actual cost of the noise analysis shall be made with the Planning

Department, by the operator/property owner, prior to any work being conducted. Should the operator/property owner choose to procure their own noise consultant, they shall be responsible to pay the County's costs to hire a third party to review the noise analysis if determined necessary. Upon receiving written notice from the County of the need for additional noise analysis or third-party review, the operator/property owner shall submit a deposit, in the amount determined necessary by the County, within 30-days of the deposit amount being identified by the County. The property owner/operator shall implement any **new or** additional sound control measures required to reduce noise to allowable levels within 30 days of the County having accepted the analysis as adequate. Additional time to implement County-approved sound control measures may be approved at the discretion of the Planning Director upon written request outlining the need for additional time and the interim steps to be taken to address the noise issues.

In the event the facility is determined to have exceeded noise standards, all equipment determined to be the source of exceedances shall cease operation during the daytime (7:00 a.m. to 10:00 p.m.) or nighttime (10:00 p.m. to 7:00 a.m.) period where exceedances occurred until sound reductions to comply with sound limits are achieved.

Who Implements the Measure:	Operator/Property Owner
When should the measure be implemented:	Upon project approval
When should it be completed:	Ongoing
Who verifies compliance:	Stanislaus County Planning Department, in consultation with a qualified noise consultant
Other Responsible Agencies:	N/A
I, the undersigned, do hereby certify that I understand Mitigation Program for the above listed project.	d and agree to be responsible for implementing the
Person Responsible for Implementing Mitigation Program	Date

#### DEPARTMENT OF PLANNING AND COMMUNITY DEVELOPMENT



1010 10<sup>TH</sup> Street, Suite 3400, Modesto, CA 95354 Planning Phone: (209) 525-6330 Fax: (209) 525-5911 Building Phone: (209) 525-6557 Fax: (209) 525-7759

# MITIGATED NEGATIVE DECLARATION

**NAME OF PROJECT:** Use Permit Application No. PLN2019-0075 – Masroc Farms

**LOCATION OF PROJECT:** 616 N. Hopper Lane, on the southeast corner of Hopper Road

and Creekside Lane, in the Modesto area.

**PROJECT DEVELOPER:** Dave Zwald, Masroc Farms

**DESCRIPTION OF PROJECT:** Request to expand and modify an existing almond hulling facility by adding shelling activities on-site, expanding outdoor storage, and permitting an existing 2,500 square-foot office and breakroom, on two parcels totaling 36.84± acres in the General Agriculture (A-2-40) zoning district.

Based upon the Initial Study, dated January 22, 2025 (amended on <u>March 12, 2025</u>), the Environmental Coordinator finds as follows:

- 1. This project does not have the potential to degrade the quality of the environment, nor to curtail the diversity of the environment.
- 2. This project will not have a detrimental effect upon either short-term or long-term environmental goals.
- 3. This project will not have impacts which are individually limited but cumulatively considerable.
- 4. This project will not have environmental impacts which will cause substantial adverse effects upon human beings, either directly or indirectly.

The aforementioned findings are contingent upon the following mitigation measures (if indicated) which shall be incorporated into this project:

- Noise control measures, consisting of noise barriers, greaseable bearings, rubber surfaces, bag house exhaust silencers, acoustic screens, and equipment shielding, as identified in the Environmental Noise Assessment Update by Bollard Acoustical Consultants, Inc. dated October 25, 2024 shall be implemented and maintained during facility operations where noise-generating hulling, shelling, sorting equipment, and auger lines are used, unless alternative measures providing equivalent or greater noise attenuation are approved and implemented pursuant to Mitigation Measure No. 3.
- 2. Prior to start of the 2025 almond harvest season, the existing auger line motor shall be replaced with a quieter model, subject to all applicable building permitting requirements.
- 3. Noise levels associated with on-site activities shall comply with all applicable Stanislaus County noise standards. In the event that a documented noise complaint is received by the County, for noise resulting from activities associated with Use Permit No. PLN2019-0075, such complaint shall be investigated to determine if the allowable noise standards were exceeded. A documented noise complaint shall be considered one of the following:
  - A) Multiple bona fide complaints received during a 24-hour period from more than one property owner and/or resident of the surrounding area; or,

UP PLN2019-0075 Mitigated Negative Declaration March 20, 2025 Page 2

- B) Receipt of noise measurements showing exceeded noise standards from a noise consultant determined by the County Planning Director to be qualified; or,
- C) Receipt of results from noise monitoring equipment calibrated by a noise consultant determined by the County Planning Director to be qualified and showing exceeded noise standards.

Upon receipt of a documented noise complaint, the County shall require additional noise analysis to be conducted, at the operator's/property owner's expense, in order to determine if noise standards may have been exceeded, or to identify sound control measures to reduce on-site noise in the event the documented complaint via the methods identified in B or C above show exceeded noise standards.

An exception to the noise analysis may be allowed by the County if the applicant has identified the source of the noise exceedance and provided verification of operational changes within 48 hours of being notified by the County, and the complaining party makes no further bona fide complaints for 48 hours.

Any additional noise analysis required to be conducted, including review, acceptance, development of recommended sound controls, and/or inspection associated with noise mitigation, shall be conducted by a qualified noise consultant, whose contract shall be procured either by the County Planning Department or by the operator/property owner. Should the County Planning Department procure the contract, a deposit based on actual cost of the noise analysis shall be made with the Planning Department, by the operator/property owner, prior to any work being conducted. Should the operator/property owner choose to procure their own noise consultant, they shall be responsible to pay the County's costs to hire a third party to review the noise analysis if determined necessary. Upon receiving written notice from the County of the need for additional noise analysis or third-party review, the operator/property owner shall submit a deposit, in the amount determined necessary by the County, within 30-days of the deposit amount being identified by the County. The property owner/operator shall implement any additional sound control measures required to reduce noise to allowable levels within 30 days of the County having accepted the analysis as adequate. Additional time to implement County-approved sound control measures may be approved at the discretion of the Planning Director upon written request outlining the need for additional time and the interim steps to be taken to address the noise issues.

In the event the facility is determined to have exceeded noise standards, all equipment determined to be the source of exceedances shall cease operation during the daytime (7:00 a.m. to 10:00 p.m.) or nighttime (10:00 p.m. to 7:00 a.m.) period where exceedances occurred until sound reductions to comply with sound limits are achieved.

The Initial Study and other environmental documents are available for public review at the Department of Planning and Community Development, 1010 10th Street, Suite 3400, Modesto, California.

Initial Study prepared by: Kristen Anaya, Senior Planner

Submit comments to: Stanislaus County

Planning and Community Development Department

1010 10th Street, Suite 3400 Modesto, California 95354

## Masroc Farms Revised Project Description

The project is to permit and expand an existing legal non-conforming use at 616 N. Hopper Road for an almond hulling facility. In addition to the huller, the site includes almond orchards.

#### Historic Use

The use was established in 1968 by Duane Modean. Masroc Farms acquired the facility in 2011. Recordkeeping at the facility prior to the acquisition by Masroc Farms was spotty, so the following information is estimated and based upon information represented to Masroc Farms. The tonnage hulled ranged from 3.0 to 4.5 million meat pounds, depending on the size of the annual crop. The facility operated 7 days per week for 16 - 18 hours per day. The seasonal operation went from August to December. Vehicle trips averaged over 1,000 field runs hauled in 30-foot bobtail trucks. During the peak season, the facility employed seven (7) persons plus part-time truck drivers for the "morning and evening rush" for a total of ten (10) or eleven (11) employees.

## **Current Facility Information**

#### **Facilities**

The facilities (current and proposed) are shown on the Site Plan. Prominent among them are the huller building, various equipment sheds and agricultural storage, an office, and a house and detached garage.

Also included are a drainage pond, stockpile areas, and solar panels.

The site is served by an established well and septic system.

The proposed future auger line will provide additional storage for hulls but does not correspond to any increase in vehicle trips, employees, or months/hours of operation. No other future facilities are proposed.

1

The chart below summarizes the main facilities.

297 EXHIBIT G

Structure	Size	Status
Single Family Dwelling	900 sf	Existing
Garage	550 sf	Existing
Ag Storage Building	2150 sf	Existing
Shop/restroom	2100 sf	Existing
Office	2500 sf	Existing
Equipment Shed	6670 sf	Existing
Equipment Shed	5400 sf	Existing
Bag Houses	n/a	Existing
Huller	5400 sf	Existing
Water tank	10,000 gallon	Existing
Scale	n/a	Existing
Ground mount solar	n/a	Existing
Auger	n/a	Existing
Auger Extension	n/a	Future Proposed

## **Facility Process**

Inbound nuts are field run. Outbound products include almond meats, almonds inshell, hash, shells, hulls, and trash.

Field run almonds are brought to the site and either processed directly or stored in a stockpile. Whether processed directly or from a stockpile, the almonds go to a pit which is the in-bound portion of the huller. They are moved by elevator to the huller building where the hulling and shelling process takes place. Processed almonds (both meats and in-shell) are then placed in bins. The bins are stored inside the same building until picked up by the processors. No product is re-run through the huller/sheller. No other processes such as pasteurization or packaging are conducted.

The hulls and shells are sold to local dairies which transport those byproducts from the site. After the season is over, accumulated dirt is hauled off in one (1) or two (2) days in January or February.

Stockpiles last the length of the season, which averages 12 to 15 weeks. The processors' empty meat bins are on site during the length of the peak season with the last bin being removed usually on the last day of that season.

The machinery inside the huller building is not used during the off season although it might be turned on for maintenance on an occasional basis. Two (2) forklifts are used on the site intermittingly during the peak season to move bins. One (1) loader is used to collect and load both stockpiles and trash during the peak season. The loader is used during the off season to load trucks hauling away hulls until those are depleted.

Hash is separated during the hulling and shelling processes, so it is processed during the peak season. Once hulls and shells reach the outdoor piles, they are not brought back inside for additional machine processing. Water is not used in the processing. Fumigation of stockpiles occurs only during "bad worm" years under tarps which cover the stockpiles, and the fumigation is conducted by an outside licensed company.

The average tonnage that Masroc Farms hulls is 6 million meat pounds. It could be as low as 5.0 to 5.5 million meat pounds in low crop yield years. The maximum would be 7.0 million meat pounds.

## {CONTINUED ON NEXT PAGE}

# Peak v. Off-Peak Operation

Peak season runs from mid-August to November with the facility operating seven (7) days per week; twenty-four (24) hours per day. Employee count totals seven (7) with four (4) full-time and three (3) part-time employees. There are no current plans to have additional employees although there could be a need at some point for an additional employee or two.

Off-season runs from late-November to mid-August with the facility operating Monday through Friday or Saturday from 7 a.m. to 4 p.m. Employee count is four (4) full-time employees, however two (2) of these do work in the adjoining orchards so the actual employee count for the huller during the off-season is two (2) full-time employees.

{CONTINUED ON NEXT PAGE}

# Vehicle Trips

Vehicle trips are summarized the chart below.

Trip Type	Vehicle Type	Number of Trips	Trip Frequency	Dates
Employee Peak Season	personal vehicle	2	daily	mid-August to November
Employee Off Season	personal vehicle	2	Monday-Friday or Saturday	November to mid-August
Customer Visits Peak Season	personal vehicle	occasional perhaps 10	occasional	mid-August to November
Customer Visits Off Season	n/a	n/a	n/a	n/a
Inbound field run almonds	semi-trucks with double trailers	470	varies from 1-2 to 12 trips/day	mid-August to late-October
Outbound meats & in-shell	semi-trucks either flatbed or double trailer	170	1-2/day	mid-August to November
Outbound shells	semi-truck w/belt drive trailer	132	1 or 2/day	mid-August to mid-January at latest
Outbound hulls	semi-truck w/belt drive trailer	200	varies	mid-August to June
As-needed trash	10-wheeler dump trucks	85	spread over one or two days	January or February
As-needed other	various	very few	occasional	varies

Customer trips are from eastern Stanislaus County. There are no longer-range regional trips.

# **Other Services**

No other services currently are provided to outside orchards. Masroc Farms previously engaged in various off-site services but discontinued sweeping 7-8 years ago, harvesting 5-6 years ago, and shaking last year for outside orchards.

February 24, 2025

Kristen Anaya, Senior Planner Stanislaus County Planning and Community Development 1010 Tenth Street, Suite 3400 Modesto, CA 95354

SUBJECT: PLN 2019-0075 Masroc Farms - Initial Study

Dear Ms. Anaya:

Thank you for giving us this opportunity to comment on the proposed expansion of the hulling operation located at 616 N. Hopper Rd.

We have lived on Hopper Road for more than 26 years. We are very familiar with the operation of the previous nonconforming use operated by Duane Modean. For 19 of those years, we lived comfortably and without complaint even when the hulling facility operated 24 hours a day. The hulling facility typically ran from mid-August to the end of October, scaling back operation from 24 hours a day to daytime only by the middle of October. Truck traffic consisted largely of individual panel trucks and almond carts pulled by passenger trucks. The rest of the year, the property owner cultivated his large almond orchard. During that time, we had no complaints about traffic or noise. Although we never measured the noise levels using a sound meter, the noise was acceptable for residential purposes and did not disturb our inside or outside activities appreciably.

We are the original complainants who raised concerns to the County Planning Department beginning December 2018 due to the extremely high level of noise (a whining/cranking sound measuring roughly 62-65 dBA), banging on trailers, and backup beepers throughout the night. The sound was high enough to cause vibrations in the walls of our home and could be heard and felt in rooms fully enclosed by walls with no windows or outside access. Needless to say, this disturbed our sleep patterns and caused us a great amount of stress. It was also a violation of the County's Noise Ordinance. If not for that noise, it is unlikely the County would have ever heard of this project and this process would never have been started.

Over a three-year period prior to our complaint, we noticed a steady increase in the length of time the huller ran from the end of October to the first week of January. We also saw almond trees removed to create a stockpile area, parking of numerous large truck/trailer combinations on the site, and the construction of an elevated auger line to a new stockpile area. We conducted research with County staff and found that the expansion we were seeing was expressly prohibited by a prior County land use permit issued at the Staff Approval level. We also learned from County staff that many physical changes, including the construction of the elevated auger line and the conversion of a number of existing buildings to alternative uses, did not obtain building permits from the County. Later, County staff let us know that the noise we were hearing was generated by improperly maintained wood bearings.

302 EXHIBIT H

It has taken us over six (6) years to get to this point. Some of our concerns about noise have been addressed by the operator in consultation with Bollard Acoustical Consultants. (The noise study does not address the noise generated by banging on the side of the trailers or the backup beepers.) But this has not occurred without great cost to us personally. We spent more than \$8,000 obtaining a study from an independent noise consultant, Saxelby Acoustics, and buying sound measuring equipment to satisfy County staff's demands for accurate measurement. Our consultant's report is referred to in those prepared by Bollard Acoustical Consultants and is attached herein for inclusion, in its entirety, into the public record.

As local residents who receive no financial benefit from this project, we continue to be disappointed that we have had to spend so much money performing the County's mandated duties. The County, not local residents, should be responsible for ensuring compliance with the County's laws and code, including purchasing the necessary equipment and spending the time necessary to determine if noise violates the Noise Ordinance.

That being said, over the past two (2) years, the operator has been generally operating at the levels reported in the latest report by Bollard Acoustical (47 dBA), with the exception of one four-day period in 2023 and occasionally when the machinery starts up (usually less than 30 minutes). Although this level does, in fact, exceed the Noise Ordinance standards, we are able to sleep at night and conduct outside activities in our backyard. My concern is that someone reviewing this report might think that 47 dBA is being approved through the issuance of this permit. It should be made clear that it is not. What the study says is that the consultant was unable to extract sounds like dog barking, the humming of mosquitos, and other noises in their sound measurements. In our own measurements, we have removed these sounds when we have taken measurements and the noise generated by the facility averages 45 dBA. During the times the facility is not operating, evening sounds typically average 33 dBA. In other words, the County noise ordinance allows the huller to operate at more than twice the sound level of our typical evening ambient noise. We make this point because there seems to be a tendency among noise consultants to discount one (1) or two (2) dBA differences as insignificant. We believe you have to draw a line somewhere. A standard is a standard. The County's Noise Ordinance is very clear and establishes that line. It is 45 dBA averaged over any one-hour period- not over the entire night and not for a number of days. For higher noise levels, the time allowed is shorter.

Traffic impacts have also been a concern for us. We continue to believe the County's Public Works Department is focusing too much on traffic volume and not considering traffic safety when evaluating this project. The use of large trucks and trailer combinations is new to this use and directly related to its expansion. Although we are zoned A-2, this is a relatively densely populated area. Many parcels along Hopper Rd., Creekside Lane, and Georgia Rd. are three (3) to ten (10) acres in size.

Attached are our more detailed comments on the Initial Study. We make these comments in the spirit of avoiding future complaints. This facility could change hands in the future, so we want to avoid spending more time and money to protect our way of life and our home. It is our desire and preference never to have to complain about how this facility is running ever again. We hope the County will give thoughtful consideration to our comments.

Thank you again for the opportunity to comment on this proposal. You can reach me or my wife at (209) 522-7711 or (209) 409-4912.

Sincerely,

Thomas J. Douglas and Debra Whitmore 548 N. Hopper Rd. Modesto, CA 95357-1818

Attachment 1: Detailed comments on the Initial Study

Attachment 2: Noise measurements and observations of Masroc Farms hulling noise by Saxelby Acoustics

# ATTACHMENT 1 - DETAILED COMMENTS ON THE INITIAL STUDY

#### 1. PROJECT DESCRIPTION:

First, the project description is vague on which and how much hulling and shelling activities occur during the peak and off-peak season. Continuous operation of the hulling facility in both the peak- and off-season would have a very different and disruptive impact on the neighborhood than operating the facility during the peak season alone. The project description explains how many employees will be on site during each period but does not go into much detail about what they are doing and whether the facility is operating or not. We believe it is the County's assumption that hulling and shelling occur only during the peak season, but this is not clearly established in the project description. We would like to see a more precise definition of what is occurring during these operational periods. Should hulling and shelling operations be allowed to occur in the off-peak season (in other words, throughout the entire year), we would want to have the opportunity to provide additional comments as this would be a significant change in the project compared to its historical operation.

Second, it is important that industrial use of the hulling facility be prohibited. In the past, the operator has processed "hash" causing them to operate well beyond the traditional hulling season. In the "Agriculture and Forest Resources" section of the Initial Study, County staff state:

"No processing (e.g., "value-adding" activities such as roasting, flavoring, slicing, or otherwise combining with other ingredients) of any kind takes place onsite, nor does pasteurization or creation of "hash"."

This restriction should be included in the project description. A condition of approval for the project should also be added to prohibit these activities.

### 2. NOISE:

Our primary concern here is the lack of an immediate enforcement action by the County to address nuisance noise. The County has been aware that the operation has not been complying with the Noise Ordinance since 2018. We provided noise readings from a calibrated noise meter but County staff were not willing to accept our data as documentation. After several months of complaining, County staff verified our noise complaint by visiting the site. The facility hired Bollard Acoustical Consultants to prepare a noise analysis which showed the facility to be in compliance (see the April 2020 report), so we had an independent study conducted in November 2020, during the hulling season, documenting the noise violations. In 2021, Bollard Acoustical Consultants prepared two additional studies which concluded the facility was not meeting the County's nighttime standard and recommended the operation be restricted to daytime hours. Yet, the huller continued to operate 24 hours a day for three more seasons. It wasn't until October 2024, when Bollard Acoustical Consultants conducted a

new noise study, that the County learned the facility was operating "generally" in compliance with the Noise Ordinance (i.e., two (2) dBA over the 45 dBA noise limit).

While we do agree that the facility has operated much better over the past two (2) years allowing us to live our lives in relative comfort, we are concerned about the potential for future noise violations as the equipment ages and/or personnel changes result in a lack of maintenance. Although the current facility <u>can</u> comply with the County's Noise Standards, there is no guarantee that it will continue to be. Much depends on the operator maintaining a commitment to operate the facility in accordance with this permit and make ongoing modifications as necessary should noise levels rise for whatever reason.

CEQA requires mitigation to a less than significant level to adopt a Mitigated Negative Declaration for a project. In this case, compliance with the County's noise standards is required to achieve a level of insignificance. Mitigation measures are intended to ensure such compliance on an ongoing basis. Given the ongoing issues of compliance with this operator, the County has added mitigation measure 3 to allow neighbors the opportunity to identify noise violations; however, this measure is quite vague on how the County will achieve immediate and sufficient mitigation. It also does not guarantee the County will do anything at all as it states the County "may" require a new noise analysis but that is all. In its current form, this mitigation measure does not trigger any specific action to achieve compliance with the County's noise standards and thereby achieve adequate mitigation. A mitigation measure requiring more study doesn't accomplish mitigation. It simply establishes yet another process much like this one- a process that has lasted more than six (6) years.

The 2021 study by Bollard establishes the appropriate remedy for these violationsnamely, limiting the operation to daytime hours only. Mitigation measure 3 should be written in such a manner that any documented violation triggers this remedy. As currently written, the measure gives the County great latitude in deciding whether or not it will respond to a documented noise violation and contains no specific remedy to achieve adequate mitigation. Limiting the facility's hours of operation to daytime hours until the source of the violation can be identified and corrected is required. The fact that the noise violation has stopped is not an adequate response to periodic noise violations. The source of these periodic noise violations needs to be identified and a plan developed to correct it. In these cases, the County should not allow the facility to operate at nighttime hours until the source of the problem is identified and a plan adopted to ensure it is corrected. We would suggest the County require either a shortterm plan to address maintenance or personnel issues or a long-term study to identify physical or procedural changes at the site. Meanwhile, the facility would be required to operate during the daytime hours only. If a short-term plan is approved, but later proves ineffective (a new noise violation), a long-term noise analysis needs to be prepared to determine how to avoid noise impacts to neighboring properties. Allowing the facility to continue operating at night during such investigations does not provide mitigation.

While we continue to have trouble with the idea that mitigation measure 3 places a tremendous burden on neighbors to identify noise violations, we believe that such documentation should be sufficient for the County to require the facility to immediately cease nighttime activities. Mitigation measure 3 as written doesn't trigger an action once a neighbor has submitted a documented noise violation. In fact, it establishes not just one hoop (the neighbors' readings), but two (a new noise study), before the County would potentially require changes to be made to the operation. All the while the facility may or may not be continuing to violate the County's noise ordinance. Mitigation measure 3 needs to be written to accept a documented noise violation by a neighbor or by County staff as evidence of a violation and take a specific action (limiting operation to nighttime activity) until it can be determined a method or corrective action will ensure that future violations do not occur through either the approval and implementation of a short-term plan or a long-term noise study.

Furthermore, mitigation measure 3 does <u>not</u> actually <u>require</u> the County to require a new noise study. The measure states the County "may" require a new noise analysis. To ensure adequate mitigation, the measure should establish a specific and nondiscretionary action by the County to achieve mitigation of the environmental impact. This can be corrected by requiring the County to immediately limit the operator to daytime activities until a plan or new study can be performed and its recommendations implemented.

#### 3. NOISE:

The noise analysis prepared by Bollard Acoustical Consultants never evaluated two noise sources that can be particularly disturbing – banging on trailers and backup beepers. For the Sierra Grain project on Geer Road, the County required the operator to install sensors on their back up beepers so they only emitted sound if a person or object was near the vehicle emitting the sound. This minimizes the number of times the beeper goes off. Banging on trailers can probably be addressed by locating the trailers in such a manner that buildings or other barriers block sound transmission to our home. These noise sources should at least be addressed in the conditions of approval for the project.

#### 4. TRANSPORTATION:

We continue to be concerned about traffic safety given the large double truck-trailer combinations used by the facility. We noted several potential solutions in our November 2019 response to the Early Consultation notice. Based on the discussion in this Initial Study, it is apparent County Public Works will not require the operator to make any improvements, instead focusing on traffic volume, not the road geometrics of our street. Their response ignores the fact that young children are present and require our protection. One of our neighbors has even erected a sign asking drivers to slow down for children. We suggest the following be added to the project so that the unthinkable does not occur- namely the severe death or injury of a child or adult.

First, the speeds of the large trucks should be limited to a maximum of 25 miles per hour. North Hopper Road has no posted speed limit; therefore, vehicles are permitted to travel 55 miles per hour. While many of the truck drivers going to and from the site travel at lower speeds, we have seen some take the lack of a speed limit to mean they can travel at much higher speeds. Stopping distances for these vehicles are quite long relative to a passenger car or pickup truck. In fact, empty truck-trailer combinations (which often travel faster on our street) have longer stopping distances than loaded ones. In an abundance of caution, we request the County post a 25 mile per hour speed limit sign that applies to these large vehicles.

Second, we believe the intersection of Highway 132 and North Hopper Road needs to be widened to accommodate the large truck-trailer combinations operated by the huller. We have provided the County with several pictures illustrating what we see on the road quite frequently- trucks turning into opposing traffic lanes. Traffic on Highway 132 is increasing every day, making it harder for even passenger vehicles to make left or right turns onto or out of North Hopper Road. In the past year, we witnessed an accident between a far smaller truck that turned onto Roscoe Road hitting an oncoming car approaching the intersection. The visibility at the Roscoe intersection was limited by trees which we believe contributed to the accident. North Hopper Road has similar visibility issues as new almond trees grow to maturity. If the County will not require the huller facility to make this improvement, we urge the County to widen the North Hopper Road intersection to improve the radius of the intersection to STAA standards to accommodate the large truck-trailer combinations being operated by the huller facility.



November 4, 2020

Debbie Whitmore 548 N Hopper Rd. Modesto, CA 95350

Subject:

Noise measurements and observations of Masrock Farms hulling noise

Dear Ms. Whitmore:

The following is our review of noise levels associated with he Masrock Farms hulling operations, as collected on your property. This letter is based upon our site visit conducted on September 24, 2020 and continuous noise measurement data collected from September 24 to October 6, 2020.

#### **ACOUSTIC FUNDAMENTALS AND TERMINOLOGY**

#### Fundamentals of Acoustics

Acoustics is the science of sound. Sound may be thought of as mechanical energy of a vibrating object transmitted by pressure waves through a medium to human (or animal) ears. If the pressure variations occur frequently enough (at least 20 times per second), then they can be heard and are called sound. The number of pressure variations per second is called the frequency of sound and is expressed as cycles per second or Hertz (Hz).

Noise is a subjective reaction to different types of sounds. Noise is typically defined as (airborne) sound that is loud, unpleasant, unexpected or undesired, and may therefore be classified as a more specific group of sounds. Perceptions of sound and noise are highly subjective from person to person.

Measuring sound directly in terms of pressure would require a very large and awkward range of numbers. To avoid this, the decibel scale was devised. The decibel scale uses the hearing threshold (20 micropascals), as a point of reference, defined as 0 dB. Other sound pressures are then compared to this reference pressure, and the logarithm is taken to keep the numbers in a practical range. The decibel scale allows a million-fold increase in pressure to be expressed as 120 dB, and changes in levels (dB) correspond closely to human perception of relative loudness.

The perceived loudness of sounds is dependent upon many factors, including sound pressure level and frequency content. However, within the usual range of environmental noise levels, perception of loudness is relatively predictable, and can be approximated by A-weighted sound levels. There is a strong correlation between A-weighted sound levels (expressed as dBA) and the way the human ear perceives sound. For this reason, the A-weighted sound level has become the standard tool of environmental noise assessment. C-weighted (dBC) noise levels are also commonly used for monitoring noise from music as the C-weighting is more sensitive to low-frequency noise (a.k.a. bass).

The decibel scale is logarithmic, not linear. In other words, two sound levels 10-dB apart differ in acoustic energy by a factor of 10. When the standard logarithmic decibel is A-weighted, an increase of 10-dBA is generally perceived as a doubling in loudness. For example, a 70-dBA sound is half as loud as an 80-dBA sound, and twice as loud as a 60 dBA sound.

Community noise is commonly described in terms of the ambient noise level, which is defined as the all-encompassing noise level associated with a given environment. A common statistical tool is the average, or equivalent, sound level ( $L_{eq}$ ), which corresponds to a steady-state A weighted sound level containing the same total energy as a time varying signal over a given time period (usually one hour). The  $L_{eq}$  is the foundation of the composite noise descriptor,  $L_{dn}$ , and shows very good correlation with community response to noise.

The day/night average level (DNL or  $L_{dn}$ ) is based upon the average noise level over a 24-hour day, with a +10-decibel weighing applied to noise occurring during nighttime (10:00 p.m. to 7:00 a.m.) hours. The nighttime penalty is based upon the assumption that people react to nighttime noise exposures as though they were twice as loud as daytime exposures. Because  $L_{dn}$  represents a 24-hour average, it tends to disguise short-term variations in the noise environment.

**Table 1** lists several examples of the noise levels associated with common situations. **Appendix A** provides a summary of acoustical terms used in this report.

**TABLE 1: TYPICAL NOISE LEVELS** 

Common Outdoor Activities	Noise Level (dBA)	Common Indoor Activities
	-110-	Rock Band
Jet Fly-over at 300 m (1,000 ft.)	100	
Gas Lawn Mower at 1 m (3 ft.)	90	
Dieseł Truck at 15 m (50 ft.), at 80 km/hr. (50 mph)	80	Food Blender at 1 m (3 ft.) Garbage Disposal at 1 m (3 ft.)
Noisy Urban Area, Daytime Gas Lawn Mower, 30 m (100 ft.)	<b>70-</b> -	Vacuurn Cleaner at 3 m (10 ft.)
Commercial Area Heavy Traffic at 90 m (300 ft.)	60	Normal Speech at 1 m (3 ft.)
Quiet Urban Daytime	50	Large Business Office Dishwasher in Next Room
Q <mark>uiet Urban N</mark> ighttime	40	Theater, Large Conference Room (Background)
Quiet Suburban Nighttime	-30	Library
Quiet Rural Nighttime	20	Bedroom at Night, Concert Hall (Background)
	10	Broadcast/Recording Studio
Lowest Threshold of Human Hearing	0	Lowest Threshold of Human Hearing

Source: Caltrans, Technical Noise Supplement, Traffic Noise Analysis Protocol. September, 2013.

#### Effects of Noise on People

The effects of noise on people can be placed in three categories:

Subjective effects of annoyance, nuisance, and dissatisfaction Interference with activities such as speech, sleep, and learning Physiological effects such as hearing loss or sudden startling

Environmental noise typically produces effects in the first two categories. Workers in industrial plants can experience noise in the last category. There is no completely satisfactory way to measure the subjective effects of noise or the corresponding reactions of annoyance and dissatisfaction. A wide variation in individual thresholds of annoyance exists and different tolerances to noise tend to develop based on an individual's past experiences with noise.

Thus, an important way of predicting a human reaction to a new noise environment is the way it compares to the existing environment to which one has adapted: the so-called ambient noise level. In general, the more a new noise exceeds the previously existing ambient noise level, the less acceptable the new noise will be judged by those hearing it.

With regard to increases in A-weighted noise level, the following relationships occur:

Except in carefully controlled laboratory experiments, a change of 1-dBA cannot be perceived;

Outside of the laboratory, a 3-dBA change is considered a just-perceivable difference;

A change in level of at least 5-dBA is required before any noticeable change in human response would be expected; and

A 10-dBA change is subjectively heard as approximately a doubling in loudness and can cause an adverse response.

Stationary point sources of noise – including stationary mobile sources such as idling vehicles – attenuate (lessen) at a rate of approximately 6-dB per doubling of distance from the source, depending on environmental conditions (i.e. atmospheric conditions and either vegetative or manufactured noise barriers, etc.). Widely distributed noises, such as a large industrial facility spread over many acres, or a street with moving vehicles, would typically attenuate at a lower rate.

#### **Applicable Standards**

#### Stanislaus County General Plan

The Stanislaus County General Plan Noise Element establishes acceptable noise level limits for both transportation and non-transportation noise sources. The primary objective of the Noise Element is to prescribe policies that lead to the preservation and enhancement of the quality of life for the residents of Stanislaus County by securing and maintaining an environment free from excessive noise.

For stationary noise sources, such as hulling operations, Stanislaus County regulates the level of noise that may impact adjacent noise-sensitive uses. The County's General noise exposure limits applicable to this operation are summarized in **Table 2**.

**TABLE 2: MAXIMUM ALLOWABLE NOISE EXPOSURE FOR STATIONARY NOISE SOURCES** 

Descriptor	Daytime (7:00 a.m. to 10:00 p.m.)	Nighttime (10:00 p.m. to 7:00 a.m.)
Hourly Leg, dBA	55	45
Maximum Level (L <sub>max</sub> ), dBA	75	65

<sup>&</sup>lt;sup>1</sup> Each of the noise level standards specified in Table 2 shall be reduced by five (5) dBA for pure tone noises, noise consisting primarily of speech or music, or for recurring impulsive noises. The standards in Table 2 should be applied at a residential or other noise-sensitive land use and not on the property of a noise-generating land use. Where measured ambient noise levels exceed the standards, the standards shall be increased to the ambient levels.

Source: Stanislaus County Noise Element of the General Plan

#### Stanislaus County Noise Control Ordinance

The following are relevant sections from the County Noise Control Ordinance:

10.46.050 Exterior noise level standards.

- A. It is unlawful for any person at any location within the unincorporated area of the county to create any noise or to allow the creation of any noise which causes the exterior noise level when measured at any property situated in either the incorporated or unincorporated area of the county to exceed the noise level standards as set forth below:
- 1. Unless otherwise provided herein, the following exterior noise level standards shall apply to all properties within the designated noise zone:

# Table A EXTERIOR NOISE LEVEL STANDARDS

Designated Noise Zone	_	und Level as Measured on a Sound Level Meter (LMAX)
•	7:00 a.m.—9:59 p.m.	10:00 p.m.—6:59 a.m.
Noise Sensitive	45	45
Residential	50	45
Commercial	60	55
Industrial	75	75

2. Exterior noise levels shall not exceed the following cumulative duration allowance standards:

Table B
CUMULATIVE DURATION
ALLOWANCE STANDARDS

Cumulative Duration	Allowance Decibels
Equal to or greater than 30 minutes per hour	Table A plus 0 dB
Equal to or greater than 15 minutes per hour	Table A plus 5 dB
Equal to or greater than 5 minutes per hour	Table A plus 10 dB
Equal to or greater than 1 minute per hour	Table A plus 15 dB
Less than 1 minute per hour	Table A plus 20 dB

- 3. Pure Tone Noise, Speech and Music. The exterior noise level standards set forth in Table A shall be reduced by five dB(A) for pure tone noises, noises consisting primarily of speech or music, or reoccurring impulsive noise.
- 4. In the event the measured ambient noise level exceeds the applicable noise level standard above, the ambient noise level shall become the applicable exterior noise level standard.
  - B. Noise Zones Defined.
- 1. Noise Sensitive. Any public or private school, hospital, church, convalescent home, cemetery, sensitive wildlife habitat, or public library regardless of its location within any land use zoning district.
  - 2. Residential. All parcels located within a residential land use zoning district.
- 3. Commercial. All parcels located within a commercial or highway frontage land use zoning district.
  - 4. Industrial. All parcels located within an industrial land use zoning district.

#### **Noise Standard Summary**

Based on the County General Plan standards, hourly noise limits are 45 dBA  $L_{eq}$  and 65 dBA  $L_{max}$  for nighttime (10:00 p.m. to 7:00 a.m.) hours and 55 dBA  $L_{eq}$  and 75 dBA  $L_{max}$  during daytime (7:00 a.m. to 10:00 p.m.) hours. If the noise source in is tonal or recurring impulsive a penalty would apply, reducing the standards by 5 dBA.

Under the County's noise ordinance, the residential noise standards would be 45 dBA  $L_{50}$  and 65 dBA  $L_{max}$  for nighttime (10:00 p.m. to 7:00 a.m.) hours and 50 dBA  $L_{50}$  and 70 dBA  $L_{max}$  during daytime (7:00 a.m. to 10:00 p.m.) hours, for continuous (more than 30 minutes per hour) noise sources. If the noise source is tonal or repetitive a penalty would also apply, reducing the standards by 5 dBA.

# **Noise Measurements**

On September 24, 2020 Saxelby Acoustics measured noise levels at your residence, at the locations shown on **Figure 1**. In addition to short-term monitoring and observations, the monitor was left to collect unattended noise measurement data through October 6, 2020. **Table 3** summarizes the collected noise measurement data. **Appendix B** provides the complete results of the noise measurement survey.

The sound level meter was programmed to record the maximum, median, and average noise levels during the survey. The maximum value, denoted  $L_{max}$ , represents the highest noise level measured. The average value, denoted  $L_{eq}$ , represents the energy average of all the noise received by the sound level meter microphone during the monitoring period. The median value, denoted  $L_{50}$ , represents the sound level exceeded 50 percent of the time during the monitoring period.

A Larson Davis Laboratories (LDL) Model 831 precision integrating sound level meter was used for the noise level measurement survey. The meter was calibrated before and after use with a B&K Model 4230 acoustical calibrator to ensure the accuracy of the measurements. The equipment used meets all pertinent specifications of the American National Standards Institute for Type 1 sound level meters (ANSI S1.4).




TABLE 3: SUMMARY OF EXISTING BACKGROUND NOISE MEASUREMENT DATA

Site	Location	Date	Lán	Average Daytime Leq	Average Daytime L <sub>50</sub>	Average Daytime L <sub>max</sub>	Average Nighttime L <sub>eq</sub>	Average Nighttime L <sub>50</sub>	Average Nighttime L <sub>max</sub>
	Center of Backyard  – Ambient noise, huller not running	9/24/20 — 9:07 a.m.	N/A	42 dBA	42 dBA	53 dBA	N/A	N/A	N/A
ST-1	Center of Backyard  - Ambient noise and huller auger running	9/24/20 – 9:26 a.m.	N/A	48 dBA	50 dBA	60 dBA	N/A	N/A	N/A
		9/25/20 – 24 hrs.	56 dBA	50 dBA	49 dBA	67 dBA	50 dBA	50 dBA	60 dBA
		9/26/20 – 24 hrs.	57 dBA	53 dBA	50 dBA	69 dBA	50 dBA	50 dBA	60 dBA
	Property Line at Backyard	9/27/20 – 24 hrs.	60 dBA	60 dBA	49 dBA	69 dBA	50 dBA	50 dBA	61 dBA
		9/28/20 – 24 hrs.	56 dBA	52 dBA	49 dBA	70 dBA	50 dBA	50 dBA	60 dBA
		9/29/20 – 24 hrs.	57 dBA	50 dBA	49 dBA	69 dBA	51 dBA	51 dBA	63 dBA
LT-1		9/30/20 – 24 hrs.	65 dBA	67 dBA	50 dBA	72 dBA	51 dBA	50 dBA	59 dBA
		10/1/20 – 24 hrs.	57 dBA	51 dBA	49 dBA	69 dBA	51 dBA	51 dBA	59 dBA
		10/2/20 – 24 hrs.	61 dBA	60 dBA	51 dBA	73 dBA	52 dBA	52 dBA	62 dBA
		10/3/20 – 24 hrs.	60 dBA	59 dBA	50 dBA	78 dBA	51 dBA	51 dBA	61 dBA
		10/4/20 – 24 hrs.	58 dBA	56 dBA	50 dBA	69 dBA	51 dBA	51 dBA	60 dBA
		10/5/20 – 24 hrs.	62 dBA	51 dBA	50 dBA	66 dBA	56 dBA	52 dBA	64 dBA

#### Notes:

- All values shown in dBA
- Daytime hours: 7:00 a.m. to 10:00 p.m.
- Nighttime Hours: 10:00 p.m. to 7:00 a.m.
- Bold indicates a noise level exceeding either the County General Plan or County Noise Control Ordinance Standards.

Source: Saxelby Acoustics, 2020.

As indicated in Table 3, the noise monitoring data indicate that noise levels occasionally exceeded the County's daytime noise standards of 55 dBA Leq (general plan standard), 50 dBA L50 (noise ordinance) and 70 dBA  $L_{max}$  (noise ordinance) and routinely exceed the County's 45 dBA  $L_{eq}$  and 45 dBA  $L_{50}$  nighttime noise standards.

Based on notes provided to us, and our own observations, typical daytime noise included various noise sources not related to Masrock Farms (traffic, dogs barking, planes, etc.). These types of intermittent noise sources are likely to contribute to the exceedance of the County's 55 dBA Leq and 70 dBA Lmax daytime noise standards. However, the L<sub>50</sub> noise ordinance standard is less affected by intermittent noise sources and is most likely driven by continuous noise from the hulling operation. The Table 3 data indicate that daytime noise levels of 49-51 dBA  $L_{50}$  were measured at your property. This correlates closely to the observed level of 50 dBA  $L_{50}$  measured by us at Site ST-1 during operation of the huller auger line.

Based upon our observations, and review of the 24-hour noise data, it appears that the hulling operation typically produces similar nighttime noise levels in the range of 49-53 dBA L<sub>50</sub>. This exceeds the County's nighttime noise standards of 45 dBA Leq (general plan) and 45 dBA L50 (noise ordinance) during most hours of the night.

#### **Ambient Noise Increases**

Based upon the notes you provided to us, the hulling operation was not operating at 8:00 a.m. on the morning of September 27. During this hour, background L₅o values were measured to be 41 dBA L₅o. This is close to the ambient noise reading of 42 dBA  $L_{50}$  measured by us at ST-1 on September 24 at 9:07 a.m. It is likely that nighttime ambient noise without the hulling operation would be even lower than 41-42 dBA L<sub>50</sub>.

When compared to the measured ambient noise level of 41 dBA L<sub>50</sub> (ST-1), it appears that the hulling facility is causing daytime ambient noise to increase by approximately 8-10 dBA and nighttime noise levels to increase by 8-12 dBA.

#### Conclusions

Based upon our observations and noise monitoring, the adjacent hulling operation appears to consistently exceed the County's nighttime noise standards of 45 dBA Leq (general plan) and 45 dBA Leu (noise ordinance) during most hours of the night. The operation appears to be routinely causing noise levels which exceed background ambient noise by up to 10 dBA during daytime hours and up to 12 dBA during nighttime hours.

Sincerely,



Luke Saxelby, INCE Bd. Cert. Principal Consultant

Board Certified, Institute of Noise Control Engineering

Noise Monitoring Results – Masrock Farms Hulling

November 4, 2020

www.SaxNoise.com Page 9 of 9

#### **Appendix A: Acoustical Terminology**

Acoustics

The science of sound.

**Ambient Noise** 

The distinctive acoustical characteristics of a given space consisting of all noise sources audible at that location. In many cases, the term ambient is used to describe an existing or pre-project condition such as the setting in an environmental

noise study.

**ASTC** 

Apparent Sound Transmission Class. Similar to STC but includes sound from flanking paths and correct for room reverberation. A larger number means more attenuation. The scale, like the decibel scale for sound, is logarithmic.

**Attenuation** 

The reduction of an acoustic signal.

A-Weighting

A frequency-response adjustment of a sound level meter that conditions the output signal to approximate human

response.

Decibel or dB

Fundamental unit of sound, A Bell is defined as the logarithm of the ratio of the sound pressure squared over the

reference pressure squared. A Decibel is one-tenth of a Bell.

CNEL

Community Noise Equivalent Level. Defined as the 24-hour average noise level with noise occurring during evening

hours (7 - 10 p.m.) weighted by +5 dBA and nighttime hours weighted by +10 dBA.

DNL

See definition of Ldn

IIC

Impact Insulation Class. An integer-number rating of how well a building floor attenuates impact sounds, such as

footsteps. A larger number means more attenuation. The scale, like the decibel scale for sound, is logarithmic.

Frequency

The measure of the rapidity of alterations of a periodic signal, expressed in cycles per second or hertz (Hz).

Ldn

Day/Night Average Sound Level. Similar to CNEL but with no evening weighting.

Leq

Equivalent or energy-averaged sound level.

Lmax

The highest root-mean-square (RMS) sound level measured over a given period of time.

L(n)

The sound level exceeded a described percentile over a measurement period. For instance, an hourly L50 is the sound

level exceeded 50% of the time during the one-hour period.

Loudness

A subjective term for the sensation of the magnitude of sound.

NIC

Noise Isolation Class. A rating of the noise reduction between two spaces. Similar to STC but includes sound from

flanking paths and no correction for room reverberation.

NNIC

Normalized Noise Isolation Class. Similar to NIC but includes a correction for room reverberation.

Noise

Unwanted sound.

NRC

Noise Reduction Coefficient. NRC is a single-number rating of the sound-absorption of a material equal to the arithmetic mean of the sound-absorption coefficients in the 250, 500, 1000, and 2,000 Hz octave frequency bands rounded to the nearest multiple of 0.05. It is a representation of the amount of sound energy absorbed upon striking a particular surface. An NRC of 0 indicates perfect reflection; an NRC of 1 indicates perfect absorption.

The time it takes reverberant sound to decay by 60 dB once the source has been removed.

RT60 Sabin

The unit of sound absorption. One square foot of material absorbing 100% of incident sound has an absorption of 1

Sabin.

SEL

Sound Exposure Level. SEL is a rating, in decibels, of a discrete event, such as an aircraft flyover or train pass by, that

compresses the total sound energy into a one-second event.

SPC

Speech Privacy Class. SPC is a method of rating speech privacy in buildings. It is designed to measure the degree of speech privacy provided by a closed room, indicating the degree to which conversations occurring within are kept private from listeners outside the room.

STC

Sound Transmission Class. STC is an integer rating of how well a building partition attenuates airborne sound. It is widely used to rate interior partitions, ceilings/floors, doors, windows and exterior wall configurations. The STC rating is typically used to rate the sound transmission of a specific building element when tested in laboratory conditions where flanking paths around the assembly don't exist. A larger number means more attenuation. The scale, like the decibel scale for sound, is logarithmic.

Threshold of Hearing

The lowest sound that can be perceived by the human auditory system, generally considered to be 0 dB for persons with perfect hearing.

Threshold of Pain

Approximately 120 dB above the threshold of hearing.

Impulsive

Sound of short duration, usually less than one second, with an abrupt onset and rapid decay.

Simple Tone

Any sound which can be judged as audible as a single pitch or set of single pitches.





# Appendix B: Continuous and Short-Term Ambient Noise Measurement Results



**Appendix B1: Continuous Noise Monitoring Results** 

		Measured L		evel, dBA		
Date	Time	Leq	L <sub>max</sub>	L <sub>50</sub>	L <sub>SO</sub>	
Thursday, September 24, 2020	11:00	49	81	48	46	
Thursday, September 24, 2020	12:00	49	68	48	47	
Thursday, September 24, 2020	13:00	49	67	48	47	
Thursday, September 24, 2020	14:00	50	69	49	48	
Thursday, September 24, 2020	15:00	51	73	50	48	
Thursday, September 24, 2020	16:00	50	60	50	48	
Thursday, September 24, 2020	17:00	51	78	49	48	
Thursday, September 24, 2020	18:00	49	63	49	47	
Thursday, September 24, 2020	19:00	45	64	44	41	
Thursday, September 24, 2020	20:00	49	59	50	44	
Thursday, September 24, 2020	21:00	51	60	51	50	
Thursday, September 24, 2020	22:00	50	67	50	49	
Thursday, September 24, 2020	23:00	51	58	51	50	
	Statistics	Leq	Lmax	L50	L90	
	Day Average	50	68	49	47	
	Night Average	43	10	8	8	
	Day Low	45	59	44	41	
	Day High	51:	81	51	50	
	NightLow	0	С	0	0	
	Night High	51	67	51	50	
	i Edn	51.4	Da	y %	82	
	C NICI	En.	Mia	+ 0/	10	

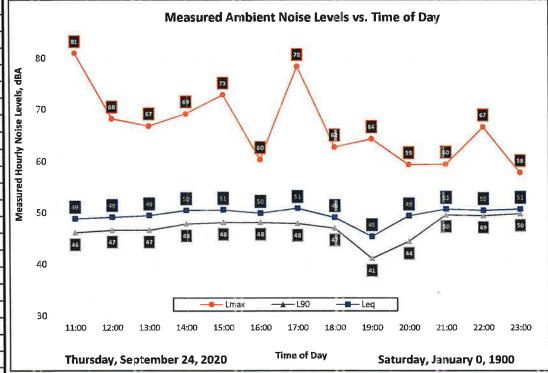
Site: LT-1

Project: Masrock Farms Huller Noise Evaluation

**Location: Masrock Farms** 

Meter: LDL 831-2

Calibrator: CAL200





**Appendix B2: Continuous Noise Monitoring Results** 

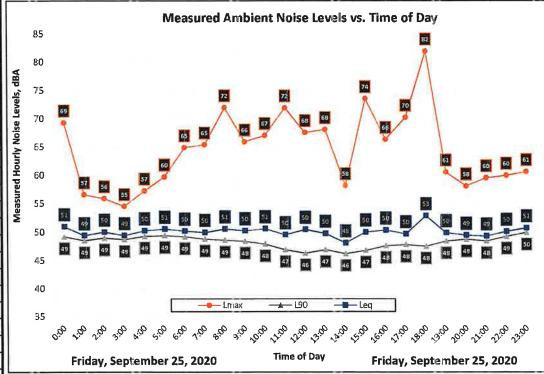
Date			Measured Level, dBA				
		me	Leg	L <sub>max</sub>	L50	L <sub>90</sub>	
Friday, September 25, 2020	0	:00:	51	69	50	49	
Friday, September 25, 2020	1	:00	49	57	49	49	
Friday, September 25, 2020	2	:00	50	56	50	49	
Friday, September 25, 2020	3	:00	49	55	49	49	
Friday, September 25, 2020	4	:00	50	57	50	49	
Friday, September 25, 2020	5	:00	51	60	50	49	
Friday, September 25, 2020	6	:00:	50	65	50	49	
Friday, September 25, 2020	7	:00:	50	65	50	49	
Friday, September 25, 2020	8	:00	51	72	50	49	
Friday, September 25, 2020	9	:00:	50	66	50	48	
Friday, September 25, 2020	10	0:00	51	67	50	48	
Friday, September 25, 2020	1:	1:00	50	72	49	47	
Friday, September 25, 2020	1	2:00	50	68	48	46	
Friday, September 25, 2020	1	3:00	50	68	49	47	
Friday, September 25, 2020	1	4:00	48	58	48	46	
Friday, September 25, 2020	1	5:00	50	74	49	47	
Friday, September 25, 2020	1	6:00	50	66	49	48	
Friday, September 25, 2020	1	7:0D	50	70	49	48	
Friday, September 25, 2020	1	8:00	53	82	48	48	
Friday, September 25, 2020	1	9:00	50	61	50	48	
Friday, September 25, 2020	2	0:00	49	58	49	49	
Friday, September 25, 2020	2	1:00	49	60	49	48	
Friday, September 25, 2020	2	2:00	50	60	50	49	
Friday, September 25, 2020	2	3:00	51	61	51	50	
	Sta	atistics	Leq	Lmax	L50	L90	
	Day A	verage	50	67	49	48	
	Night A	verage	50	60	50	49	
	D	ay Low	48	58	48	46	
	Da	y High	53	82	50	49	
	Nig	ht Low	49	55	49	49	
	Nigl	nt High	51	69	51	50	
		Ldn	56.2	Da	y %	65	
	1 4	CNEL	56	Nig	ht %	35	

Site: LT-1

**Project: Masrock Farms Huller Noise Evaluation** 

**Location: Masrock Farms** 

Meter: LDL 831-2 Calibrator: CAL200





**Appendix B3: Continuous Noise Monitoring Results** 

		Measured a vel, dBA				
Date	Time	Leg	L <sub>max</sub>	L <sub>50</sub>	L <sub>90</sub>	
Saturday, September 26, 2020	0:00	50	59	50	49	
Saturday, September 26, 2020	1:00	50	62	50	49	
Saturday, September 26, 2020	2:00	51	66	51	49	
Saturday, September 26, 2020	3:00	50	55	50	49	
Saturday, September 26, 2020	4:00	49	60	49	48	
Saturday, September 26, 2020	5:00	49	59	49	48	
Saturday, September 26, 2020	6:00	50	63	50	49	
Saturday, September 26, 2020	7:00	50	68	50	49	
Saturday, September 26, 2020	8:00	59	82	50	49	
Saturday, September 26, 2020	9:00	57	81	50	48	
Saturday, September 26, 2020	10:00	52	72	50	48	
Saturday, September 26, 2020	11:00	49	65	49	47	
Saturday, September 26, 2020	12:00	50	70	49	48	
Saturday, September 26, 2020	13:00	53	75	51	48	
Saturday, September 26, 2020	14:00	52	64	51	49	
Saturday, September 26, 2020	15:00	51	64	51	49	
Saturday, September 26, 2020	16:00	52	66	51	50	
Saturday, September 26, 2020	17:00	51	69	50	48	
Saturday, September 26, 2020	18:00	50	65	50	49	
Saturday, September 26, 2020	19:00	50	66	50	49	
Saturday, September 26, 2020	20:00	50	70	50	49	
Saturday, September 26, 2020	21:00	49	56	49	47	
Saturday, September 26, 2020	22:00	49	56	49	48	
Saturday, September 26, 2020	23:00	50	57	50	49	
	Statistics	Leq	Lmax	L50	L90	
	Day Average	53	69	50	48	
Ni	ght Average	50	60	50	49	
	Day Low	49	56	49	47	
	Day High	59	82	51	50	
	Night Low	49	55	49	48	
	Night High	51	66	51	49	
	Ldn	56.6	Da	y %	79	
	CNEL	57	Nig	ht %	21	

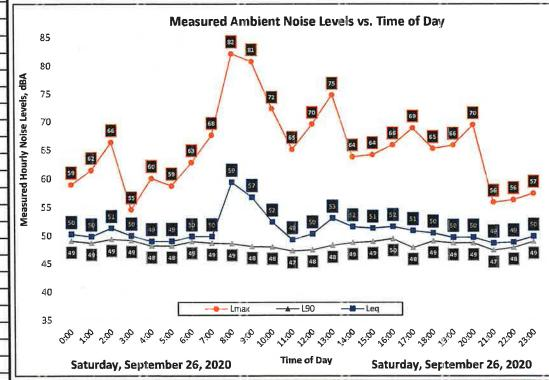
Site: LT-1

**Project: Masrock Farms Huller Noise Evaluation** 

**Location: Masrock Farms** 

Meter: LDL 831-2

Calibrator: CAL200





**Appendix B4: Continuous Noise Monitoring Results** 

		Measured Level, dBA				
Date	Tirue	Lea	L <sub>max</sub>	Lso	L <sub>SO</sub>	
Sunday, September 27, 2020	0:00	51	58	51	50	
Sunday, September 27, 2020	1:00	50	58	50	49	
Sunday, September 27, 2020	2:00	51	74	51	50	
Sunday, September 27, 2020	3:00	51	57	51	49	
Sunday, September 27, 2020	4:00	49	58	49	48	
Sunday, September 27, 2020	5:00	50	63	50	49	
Sunday, September 27, 2020	6:00	50	64	50	49	
Sunday, September 27, 2020	7:00	50	61	50	49	
Sunday, September 27, 2020	8:00	44	65	41	37	
Sunday, September 27, 2020	9:00	50	70	48	39	
Sunday, September 27, 2020	10:00	55	76	44	37	
Sunday, September 27, 2020	11:00	48	71	48	46	
Sunday, September 27, 2020	12:00	47	58	47	46	
Sunday, September 27, 2020	13:00	47	59	46	44	
Sunday, September 27, 2020	14:00	49	59	47	45	
Sunday, September 27, 2020	15:00	65	84	49	47	
Sunday, September 27, 2020	16:00	69	84	60	51	
Sunday, September 27, 2020	17:00	64	85	49	48	
Sunday, September 27, 2020	18:00	50	60	50	48	
Sunday, September 27, 2020	19:00	52	66	52	51	
Sunday, September 27, 2020	20:00	54	64	54	53	
Sunday, September 27, 2020	21:00	52	79	52	51	
Sunday, September 27, 2020	22:00	51	58	51	.51	
Sunday, September 27, 2020	23:00	51	62	51	50	
	Statistics	Leq	Lmax	L50	<b>L</b> 90	
	Day Average	60	69	49	46	
	Night Avgråge	50	61	50	49	
	Day Low	44	58	41	37	
	Day <mark>H</mark> igh	69	85	60	53	
	Night Low	49	57	49	48	
	Night H gh	51	74	<sup>  </sup> 51	51	
	Ļdn	60.2	Da	w %	95	
	ÇNEL	60	Nig	ht %	5	

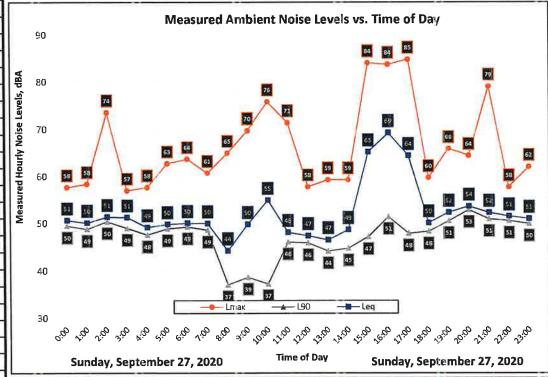
Site: LT-1

**Project: Masrock Farms Huller Noise Evaluation** 

**Location: Masrock Farms** 

Meter: LDL 831-2

Calibrator: CAL200





#### **Appendix B5: Continuous Noise Monitoring Results**

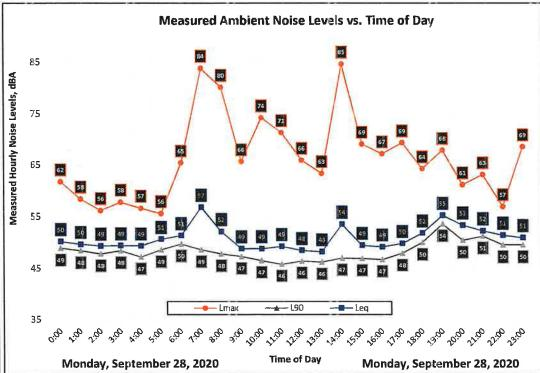
		Measured Level, dBA				
Date	Tirne	Leq	Lmax	L <sub>50</sub>	L <sub>90</sub>	
Monday, September 28, 2020	0:00	50	62	50	49	
Monday, September 28, 2020	1:00	50	58	49	48	
Monday, September 28, 2020	2:00	49	56	49	48	
Monday, September 28, 2020	3:00	49	58	49	48	
Monday, September 28, 2020	4:00	49	57	50	47	
Monday, September 28, 2020	5:00	51	56	51	49	
Monday, September 28, 2020	6:00	51	65	51	50	
Monday, September 28, 2020	7:00	57	84	50	49	
Monday, September 28, 2020	8:00	52	80	49	48	
Monday, September 28, 2020	9:00	49	66	48	47	
Monday, September 28, 2020	10:00	49	74	48	47	
Monday, September 28, 2020	11:00	49	71	47	46	
Monday, September 28, 2020	12:00	48	66	48	46	
Monday, September 28, 2020	13:00	48	63	47	46	
Monday, September 28, 2020	14:00	54	85	48	47	
Monday, September 28, 2020	15:00	49	69	48	47	
Monday, September 28, 2020	16:00	49	67	48	47	
Monday, September 28, 2020	17:00	50	69	49	48	
Monday, September 28, 2020	18:00	52	64	51	50	
Monday, September 28, 2020	19:00	55	68	55	54	
Monday, September 28, 2020	20:00	53	61	52	50	
Monday, September 28, 2020	21:00	52	63	52	51	
Monday, September 28, 2020	22:00	51	57	51	50	
Monday, September 28, 2020	23:00	51	69	51	50	
	Statistics	Leq	Lmax	L50	L90	
	Day Average	52	70	49	48	
Ni.	ght Average	50	60	50	49	
	Day tow	48	61	47	46	
	Day High	57	85	55	54	
	Night Low	49	56	49	47	
	Night High	51;	69	51	50	
	<u></u> ţdn	56.5	Da	y %	74	
	CNEL	57	Nig	ht %	26	

Site: LT-1

Project: Masrock Farms Huller Noise Evaluation

**Location: Masrock Farms** 

Meter: LDL 831-2 Calibrator: CAL200





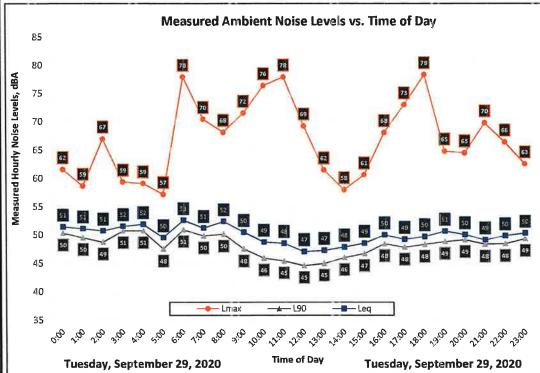
**Appendix B6: Continuous Noise Monitoring Results** 

		Mea	sured	evel, d	BA
Date	Tirus	L <sub>eq</sub>	L <sub>max</sub>	L <sub>50</sub>	L <sub>SO</sub>
Tuesday, September 29, 2020	0:00	51	62	52	50
Tuesday, September 29, 2020	1:00	51	59	51	50
Tuesday, September 29, 2020	2:00	51	67	50	49
Tuesday, September 29, 2020	3:00	52	59	52	51
Tuesday, September 29, 2020	4:00	52	59	52	51
Tuesday, September 29, 2020	5:00	50	57	49	48
Tuesday, September 29, 2020	6:00	53	78	52	51
Tuesday, September 29, 2020	7:00	51	70	51	50
Tuesday, September 29, 2020	8:00	52	68	51	50
Tuesday, September 29, 2020	9:00	50	72	49	48
Tuesday, September 29, 2020	10:00	49	76	47	46
Tuesday, September 29, 2020	11:00	48	78	46	45
Tuesday, September 29, 2020	12:00	47	69	46	45
Tuesday, September 29, 2020	13:00	47	62	47	45
Tuesday, September 29, 2020	14:00	48	58	48	46
Tuesday, September 29, 2020	15:00	49	61	48	47
Tuesday, September 29, 2020	16:00	50	68	49	48
Tuesday, September 29, 2020	17:00	49	73	49	48
Tuesday, September 29, 2020	18:00	50	78	49	48
Tuesday, September 29, 2020	19:00	51	65	50	49
Tuesday, September 29, 2020	20:00	50	65	50	49
Tuesday, September 29, 2020	21:00	49	70	49	48
Tuesday, September 29, 2020	22:00	50	66	49	48
Tuesday, September 29, 2020	23:00	50	63	50	49
	Statistics	Leq	Lmax	L50	L90
	Day Average	50	69	49	47
Ni	ght Average	51	63	51	50
	Day Low	47	58	46	45
	Day High	52	78	51	50
	Night Low	50	57	49	48
	Night High	53	78	52	51
	Ldn	57.0		y Ve	56
	ÇŅEL	57	Nig	6t %	44

Project: Masrock Farms Huller Noise Evaluation

**Location: Masrock Farms** 

Meter: LDL 831-2 Calibrator: CAL200





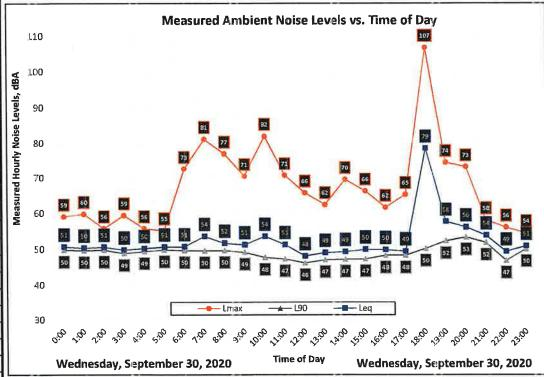
**Appendix B7: Continuous Noise Monitoring Results** 

		Mea	sured	evel, c	IBA
Date	Time	Leq	Lmax	L <sub>50</sub>	L <sub>so</sub>
Wednesday, September 30, 2020	0:00	51	59	51	50
Wednesday, September 30, 2020	1:00	50	60	50	50
Wednesday, September 30, 2020	2:00	51	56	51	50
Wednesday, September 30, 2020	3:00	50	59	50	49
Wednesday, September 30, 2020	4:00	50	56	50	49
Wednesday, September 30, 2020	5:00	51	55	51	50
Wednesday, September 30, 2020	6:00	51	73	50	50
Wednesday, September 30, 2020	7:00	54	81	50	50
Wednesday, September 30, 2020	8:00	52	77	51	50
Wednesday, September 30, 2020	9:00	51	71	50	49
Wednesday, September 30, 2020	10:00	54	82	49	48
Wednesday, September 30, 2020	11:0D	51	71	49	47
Wednesday, September 30, 2020	12:00	48	66	48	46
Wednesday, September 30, 2020	13:00	49	62	48	47
Wednesday, September 30, 2020	14:00	49	70	49	47
Wednesday, September 30, 2020	15:00	50	66	49	47
Wednesday, September 30, 2020	16:00	50	62	49	48
Wednesday, September 30, 2020	17:00	49	65	49	48
Wednesday, September 30, 2020	18:00	79	107	52	50
Wednesday, September 30, 2020	19:00	58	74	54	52
Wednesday, September 30, 2020	20:00	56	73	56	53
Wednesday, September 30, 2020	21:00	54	58	54	52
Wednesday, September 30, 2020	22:00	49	56	49	47
Wednesday, September 30, 2020	23:00	51	54	51	50
	Statistics	Leq	Lmax	L50	L90
D	ay Average	67.	72	50	49
Nig	ht Average	51 '	59	50	49
	Day Low	48	58	48	46
	Day High	79	107	56	53
1 1 1 1 1 1 1 1 1 1 1 1 1 1 1 1 1 1 1 1	Night Low	50	54	49	47
	Night iHigh	51	73	51	50
	Edn	65.4	Da	w %	99
	CNEL	66	Nig	ht %	1

Project: Masrock Farms Huller Noise Evaluation

**Location: Masrock Farms** 

Meter: LDL 831-2 Calibrator: CAL200





**Appendix B8: Continuous Noise Monitoring Results** 

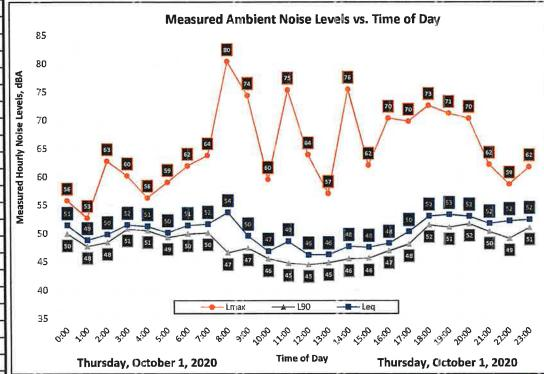
		Mea	sured	evel, c	vel, dBA		
Date	Time	Leq	L <sub>max</sub>	L <sub>SO</sub>	L <sub>SO</sub>		
Thursday, October 1, 2020	0:00	51	56	51	50		
Thursday, October 1, 2020	1:00	49	53	49	48		
Thursday, October 1, 2020	2:00	50	63	50	48		
Thursday, October 1, 2020	3:00	52	60	52	51		
Thursday, October 1, 2020	4:00	51	56	51	51		
Thursday, October 1, 2020	5:00	50	59	50	49		
Thursday, October 1, 2020	6:00	51	62	51	50		
Thursday, October 1, 2020	7:00	52	64	51	50		
Thursday, October 1, 2020	8:00	54	80	50	47		
Thursday, October 1, 2020	9:00	50	74	49	47		
Thursday, October 1, 2020	10:00	47	60	46	46		
Thursday, October 1, 2020	11:00	49	75	46	45		
Thursday, October 1, 2020	12:00	46	64	46	45		
Thursday, October 1, 2020	13:00	46	57	46	45		
Thursday, October 1, 2020	14:00	48	76	47	46		
Thursday, October 1, 2020	15:00	48	62	47	46		
Thursday, October 1, 2020	16:00	48	70	48	47		
Thursday, October 1, 2020	17:00	50	70	50	48		
Thursday, October 1, 2020	18:00	53	73	52	52		
Thursday, October 1, 2020	19:00	53	71	53	51		
Thursday, October 1, 2020	20:00	53	70	53	52		
Thursday, October 1, 2020	21:00	52	62	52	50		
Thursday, October 1, 2020	22:00	52	59	52	49		
Thursday, October 1, 2020	23:00	52	62	52	51		
	Statistics	Leq	Lmax	L50	L90		
	Day Average	51	69	49	48		
Ni	ght Average	51	59	51	50		
	Day Low	46	57	46	45		
	Day High	54	80	53	52		
	Night Low	49	53	49	48		
	Night High	52	63	52	51		
	Ldn	56.9	Da	¥ %	63		
	CNEL	57	Nig	ht%	37		

**Project: Masrock Farms Huller Noise Evaluation** 

**Location: Masrock Farms** 

Calibrator: CAL200

Meter: LDL 831-2





**Appendix B9: Continuous Noise Monitoring Results** 

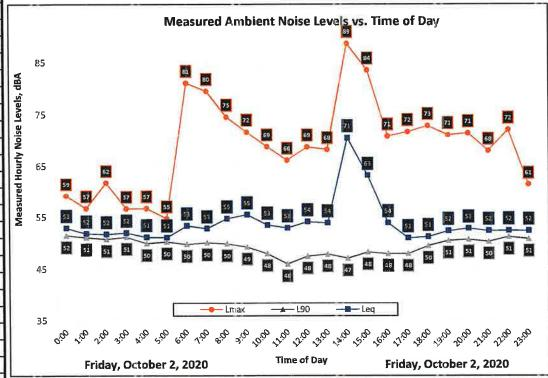
	S La Bu	Mea	sured	.cvel, d	BA
Date	Time	L <sub>eq</sub>	L <sub>max</sub>	L <sub>50</sub>	Lso
Friday, October 2, 2020	0:00	53	59	53	52
Friday, October 2, 2020	1:00	52	57	52	51
Friday, October 2, 2020	2:00	52	62	52	51
Friday, October 2, 2020	3:00	52	57	52	51
Friday, October 2, 2020	4:00	51	57	51	50
Friday, October 2, 2020	5:00	51	55	51	50
Friday, October 2, 2020	6:00	53	81	51	50
Friday, October 2, 2020	7:00	53	80	51	50
Friday, October 2, 2020	8:00	55	75	52	50
Friday, October 2, 2020	9:00	55	72	54	49
Friday, October 2, 2020	10:00	53	69	49	48
Friday, October 2, 2020	11:00	53	66	48	46
Friday, October 2, 2020	12:00	54	69	50	48
Friday, October 2, 2020	13:00	54	68	51	48
Friday, October 2, 2020	14:00	71	89	50	47
Friday, October 2, 2020	15:00	63	84	50	48
Friday, October 2, 2020	16:00	54	71	49	48
Friday, October 2, 2020	17:00	51	72	49	48
Friday, October 2, 2020	18:00	51	73	50	50
Friday, October 2, 2020	19:00	52	71	52	51
Friday, October 2, 2020	20:00	53	71	51	51
Friday, October 2, 2020	21:00	52	68	52	50
Friday, October 2, 2020	22:00	52	72	52	51
Friday, October 2, 2020	23:00	52	61	52	51
	Statistics	Leq	Lmax	L50	L90
	ay Average	60	73	51	49
Nie	ght Avdrage	52	62	52	51
	Day Low	51	66	48	46
	Day High	71	89	54	51
	Night <sub> </sub> Low	51	55	51	50
	Night High	53	81	53	52
	Ldn	60.9	Da	<b>₩</b> %	93
	CNEL	61	Nig	ht %	7

Project: Masrock Farms Huller Noise Evaluation

**Location: Masrock Farms** 

Calibrator: CAL200

Meter: LDL 831-2





**Appendix B10: Continuous Noise Monitoring Results** 

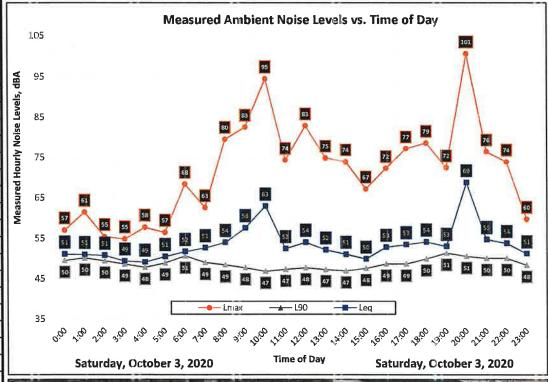
		- I	Mea	sured	.evel, c	IBA .
Date		Tirae	L <sub>eq</sub>	L <sub>max</sub>	L <sub>SO</sub>	Lgo
Saturday, October 3, 2020		0:00	51	57	51	50
Saturday, October 3, 2020		1:00	51	61	51	50
Saturday, October 3, 2020		2:00	51	55	51	50
Saturday, October 3, 2020		3:00	49	55	49	49
Saturday, October 3, 2020		4:00	49	58	49	48
Saturday, October 3, 2020		5:00	51	57	51	49
Saturday, October 3, 2020		6:00	52	68	52	51
Saturday, October 3, 2020		7:00	53	63	52	49
Saturdaý, October 3, 2020		8:00	54	80	50	49
Saturday, October 3, 2020		9:00	58	83	49	48
Saturday, October 3, 2020		10:00	63	95	48	47
Saturday, October 3, 2020		11:00	53	74	49	47
Saturday, October 3, 2020		12:00	54	83	49	48
Saturday, October 3, 2020		13:00	52	75	49	47
Saturday, October 3, 2020		14:00	51	74	49	47
Saturday, October 3, 2020		15:00	50	67	49	48
Saturday, October 3, 2020		16:00	53	72	50	49
Saturday, October 3, 2020		17:00	53	77	50	49
Saturday, October 3, 2020		18:00	54	79	51	50
Saturday, October 3, 2020		19:00	53	72	53	51
Saturday, October 3, 2020		20:00	69	101	53	51
Saturday, October 3, 2020		21:00	55	76	52	50
Saturday, October 3, 2020		22:00	54	74	52	50
Saturday, October 3, 2020		23:00	51	60	50	48
		Statistics	Leq	Lmax	L50	L90
	D	ay Average	59	78	50	49
	Nig	ht Average	51	61	51	49
		Day Low	50	63	48	47
	1	Day High	69	101	53	51
		Night Low	49	55	49	48
		Night High	52	74	52	51
		Ldn	59.6	Da	y %	93
		CNEL	62	Nig	ht %	7

**Project: Masrock Farms Huller Noise Evaluation** 

**Location: Masrock Farms** 

Meter: LDL 831-2

Calibrator: CAL200





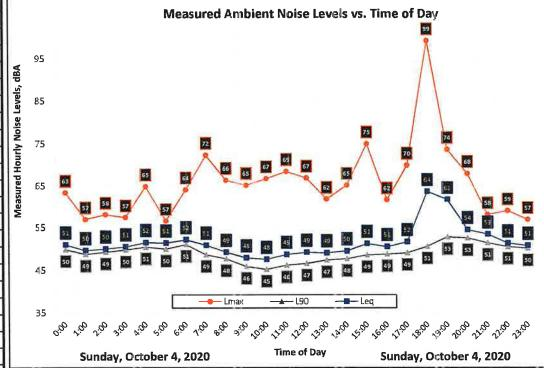
**Appendix B11: Continuous Noise Monitoring Results** 

		Mea	sured	evel, d	BA
Date	Tirne	Leg	L <sub>max</sub>	L <sub>50</sub>	L <sub>SO</sub>
Sunday, Octobe - 4, 2020	0:00	51	63	51	50
Sunday, Octobe - 4, 2020	1:00	50	57	50	49
Sunday, October 4, 2020	2:00	50	58	50	49
Sunday, October 4, 2020	3:00	51	57	51	50
Sunday, October 4, 2020	4:00	52	65	51	51
Sunday, October 4, 2020	5:00	51	57	51	50
Sunday, October 4, 2020	6:00	52	64	52	51
Sunday, October 4, 2020	7:00	51	72	50	49
Sunday, October 4, 2020	8:00	49	66	49	48
Sunday, October 4, 2020	9:00	48	65	47	46
Sunday, October 4, 2020	10:00	48	67	47	45
Sunday, Octobe - 4, 2020	11:00	49	69	48	46
Sunday, October 4, 2020	12:00	49	67	48	47
Sunday, October 4, 2020	13:00	49	62	49	47
Sunday, Octobe - 4, 2020	14:00	50	65	49	48
Sunday, October 4, 2020	15:00	51	75	50	49
Sunday, October 4, 2020	16:00	51	62	50	49
Sunday, October 4, 2020	17:00	52	70	50	49
Sunday, October 4, 2020	18:00	64	99	53	51
Sunday, October 4, 2020	19:00	62	74	54	53
Sunday, October 4, 2020	20:00	54	68	54	53
Sunday, Octobe - 4, 2020	21:00	53	58	53	51
Sunday, October 4, 2020	22:00	51	59	51	51
Sunday, Octobe - 4, 2020	23:00	51	57	51	50
	Statistics	Leq	Lmax	L50	L90
	Day Average	56	69	50	49
	Night Average	51	60	51	50
	Day Low	48	58	47	45
	Day High	64	99	54	53
	Night Low	50	57	50	49
	Night High	52	65	52	51
	Ldn	58.1	Da	X II	84
	CNEL	59	Nig	ht %	16

Project: Masrock Farms Huller Noise Evaluation

Location: Masrock Farms

Meter: LDL 831-2 Calibrator: CAL200





**Appendix B12: Continuous Noise Monitoring Results** 

		Mea	sured	avel, c	IBA
Date	Tirae	Leg	L <sub>max</sub>	L <sub>50</sub>	L <sub>so</sub>
Monday, October 5, 2020	0:00	52	59	52	51
Monday, October 5, 2020	1:00	52	59	52	51
Monday, October 5, 2020	2:00	52	67	52	51
Monday, October 5, 2020	3:00	53	61	53	51
Monday, October 5, 2020	4:00	53	62	53	52
Monday, October 5, 2020	5:00	53	57	53	51
Monday, October 5, 2020	6:00	63	98	51	51
Monday, October 5, 2020	7:00	53	77	51	50
Monday, October 5, 2020	8:00	52	75	50	49
Monday, October 5, 2020	9:00	49	63	49	48
Monday, October 5, 2020	10:00	50	66	49	48
Monday, October 5, 2020	11:00	51	65	50	47
Monday, October 5, 2020	12:00	48	60	47	46
Monday, October 5, 2020	13:00	49	65	49	46
Monday, October 5, 2020	14:00	49	59	49	48
Monday, October 5, 2020	15:00	48	62	48	45
Monday, October 5, 2020	16:00	49	63	49	44
Monday, October 5, 2020	17:00	51	67	50	49
Monday, October 5, 2020	18:00	53	74	52	51
Monday, October 5, 2020	19:00	54	64	54	53
Monday, October 5, 2020	20:00	53	61	52	51
Monday, October 5, 2020	21:00	53	66	53	52
Monday, October 5, 2020	22:00	52	60	52	51
Monday, October 5, 2020	23:00	51	58	51	49
	Statistics	Leq	Lmax	L50	L90
	Day Average	51	66	50	48
И	ight Average	56	64	52	51
	Day Low	48	59	47	44
	Day High	54	77	54	53
	Night Low	51	57	51	49
	Night High	63	98	53	52
	Ldn	61.6		<b>y</b> %	38
	ÇNEL	62	Nig	ht %	62

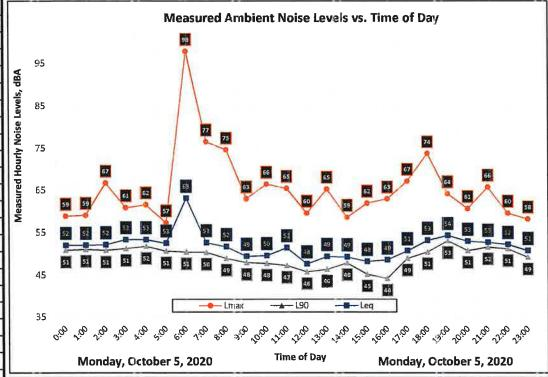
Site: LT-1

Project: Masrock Farms Huller Noise Evaluation

**Location: Masrock Farms** 

Meter: LDL 831-2

Calibrator: CAL200





**Appendix B13: Continuous Noise Monitoring Results** 

		Measured L		Measured Livel, di			BA
Date	Time	Leg	Lmax	L <sub>50</sub>	L <sub>90</sub>		
Tuesday, October 6, 2020	0:00	54	63	54	51		
Tuesday, October 6, 2020	1:00	53	63	53	50		
Tuesday, October 6, 2020	2:00	52	59	51	50		
Tuesday, October 6, 2020	3:00	53	62	52	50		
Tuesday, October 6, 2020	4:00	51	59	50	49		
Tuesday, October 6, 2020	5:00	51	61	51	49		
Tuesday, October 6, 2020	6:00	53	73	51	49		
Tuesday, October 6, 2020	7:00	55	81	53	52		
Tuesday, October 6, 2020	8:00	51	80	50	49		
Tuesday, October 6, 2020	9:00	50	72	48	46		
Tuesday, October 6, 2020	10:00	48	66	47	46		
Tuesday, October 6, 2020	11:00	47	65	47	45		
Tuesday, October 6, 2020	12:00	47	61	47	45		
Tuesday, October 6, 2020	13:00	50	74	49	47		
Tuesday, October 6, 2020	14:00	50	66	49	48		
Tuesday, October 6, 2020	15:00	60	78	51	49		
	Statistics	Leq	Lmax	L50	L90		
	ay Average	53	71	49	47		
Ni	ht Avdrage	49	29	24	23		
	Day Low	47	61	47	45		
15 95 36 7 2 2 2 2	Day High	60	81	53	52		
	Night Low	0	0	0	0		
	Night High	54	73	54	51		
	Ldn	57.7	Da	y %	61		

CNEL

58

Night %

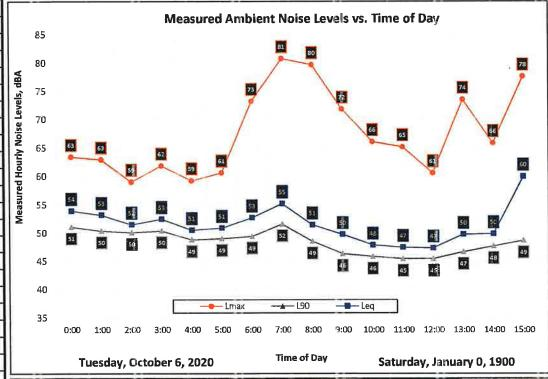
Site: LT-1

Project: Masrock Farms Huller Noise Evaluation

**Location: Masrock Farms** 

Calibrator: CAL200

Meter: LDL 831-2





# **Appendix B14: Short Term Noise Monitoring Results**

Site: ST-1

**Project: Masrock Farms Huller Noise Evaluation** 

Meter: LDL 831-3

Location: Center of Backyard

Calibrator: CAL2.00

and the second second

Coordinates: 37.645364°, -120.828784°

**Start**: 2020-09-24 09:07:12 **Stop**: 2020-09-24 09:17:30

SLM: Model 831 Serial: 1329

# Measurement Results, dBA

**Duration:** 0:10 L<sub>nr</sub>: 42

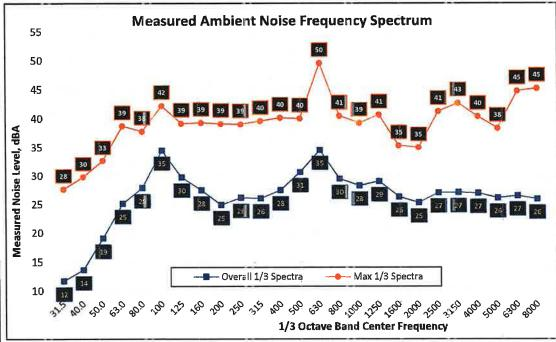
L<sub>max</sub>: 53

L<sub>min</sub>: 36 L<sub>so</sub>: 42

L<sub>90</sub>: 38

### Notes

Primary noise sources are landscaping equipment and trucks at huller. Secondary noise sources are birds and aircraft flyover.





# **Appendix B15: Short Term Noise Monitoring Results**

Site: ST-1

**Project: Masrock Farms Huller Noise Evaluation** 

Meter: LDL 831-3

Location: Center of Backyard

Calibrator: CAL200

Coordinates: 37.645364°, -120.828784°

Start: 2020-09-24 09:26:24 Stop: 2020-09-24 09:32:08

SLM: Model 831 Serial: 1329

### Measurement Results, dBA

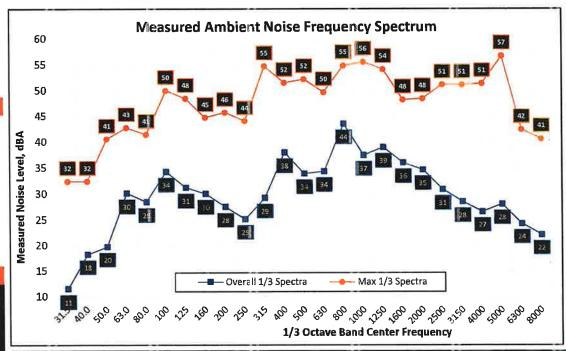
**Duration:** 0:05 48

> 60 40

50 L<sub>50</sub>: 47

### Notes

Primary noise sources are landscaping equipment and trucks at huller. Secondary noisesources are birds and aircraft flyover. Addition of a running auger, creating a pulsing sound.







# Saxelby Acoustics LLC

915 Highland Pointe Dr Ste 250 Roseville, CA 95678 US (916) 760-8821 admin@saxnoise.com www.saxnoise.com

# INVOICE

BILL TO Debbie Whitmore 548 N. Hopper Road Modesto, CA 95350

DATE				RATE	
	Acoustic/Noise/Vibration Consulting	Task 1A- Noise Measurements and Data Collection	1	350.00	350.00
	Acoustic/Noise/Vibration Consulting	Task 1B-Continuous Noise Measurements	1	995.75	995.75
	Acoustic/Noise/Vibration Consulting	Task 2-Report ep ation	1	875.00	875.00
		PAYMENT			2,220.75
		BALANCE DUE			\$0.00

Tom & Karen Weimer 9161 Creekside Lane Modesto, Calif. 95357 February 24, 2025



**Stanislaus County** 

Department of Planning and Community Development

1010 10th Street, Suite 3400

Modesto, Calif. 95354

Re: MASROC FARMS: NOTICE OF INTENT TO ADOPT A CEQA MITIGATED

NEGATIVE DECLARATON


USF PERMIT APPLICATION NO. PLN2019-0075

Attn: Angela Freitas, Director

We contacted you on September 15, 2021 with our concerns about the expansion of an almond hulling operation on North Hopper Road. I have attached a copy of our letter sent at that time. I have also attached a 10/31/21 letter from our neighbors, Doug and Debbie Whitmore. We have not changed our position since those letters were written.

We are opposed to any CEQA Mitigated expansion of the hulling operation and <u>in particular any fumigation</u> of Almonds on the site. My property is adjacent to and downwind from the Huller.

Masroc is already in violation of the existing permit. The activity at the huller has been increasing ever since the property was purchased. There is no reason to allow an increase in this operation. This is an industrial use, not a farm operation. There are 37 homes nearby. Zoning laws and California Environmental Quality Act Laws must be complied with.



Tom & Karen Weimer 9161 Creekside Lane Modesto, Calif 95357

September 15, 2021

Stanislaus County

Planning & Community Development Department

1010 10<sup>th</sup> Street, Suite 3400

Modesto, Calif. 95354

Re: MASROC FARMS: STANISLAUS COUNTY PLANNING PERMIT APPLICATION

2019-0075

Attn: Angela Freitas, Director

We are concerned about the above referenced application to expand an almond hulling operation on Hopper Road. We moved to our home on Creekside Lane about 30 years ago. When we bought our property we were made aware that we had to expect dust, noise, flies etc. from any normal farm operation. A farmer named Duane Modean operated a small huller nearby without a conditional use permit. We were OK with that.

The MASROC permit application we are looking at now describes what we consider to be an industrial processing business. They are not planning to farm, they are planning to process nuts from all over the surrounding area. They want to run 24/7 for six months and 12 hours per day for the remaining 6 months. This has a direct negative impact on our quality of life and property value. There are 37 homes in the adjacent area. MASROC has continued to expand their operation without a permit or CEQA evaluation.

MASROC has more than doubled the amount of trucks. The MID canal bridge is too small for these double trailer trucks. Hopper Road is too narrow and

the intersection of 132 and Hopper is not appropriate for that type of traffic. They have a large loader that runs day and night with a very loud backup alarm. They have an engine driven stacker with open exhaust that runs intermittently. The huller grinds away creating noise and dust 24/7.

We don't think the use for the MASROC property is right for this location and their future activity needs to be limited and harmful effects to neighboring properties need to be mitigated.

Yours Truly,

Thomas R. Weimer

Encl. Aerial photo of 37 homes around huller

Cc: Tim Douglas and Debbie Whitmore

October 31, 2021

Krisitin Anaya, Planner Stanislaus County Planning and Community Development 1010 Tenth Street, Suite 3400 Modesto, CA 95354

SUBJECT: PLN 2019-0075 Masroc Farms Revised Project Description

Dear Ms. Anaya:

We appreciate you giving us an opportunity to preview the revised project description for this planning permit. It is very important to get the project description right so that the public and agencies understands what is being authorized by this use permit and how it compares with the previous nonconforming use.

One of the complicating factors of this permit application is the applicant has made changes to the site and its operation that were not authorized by a land use permit. At our request, County staff provided us copies of all the available land use and building permits for this property several years ago including SAA 1992-03, SAA 2007-83, and SAA 2017-36. SAA 2007-83 contained the following statement:

TYPE OF PROPERTY USE: 5400 SQUARE FOOT STORAGE BUILDING FOR ALMOND HULLING MACHINERY, ALMOND HULLER AND ACCESSORY STRUCTURES ARE LNC. PROPERTY IS AT THEIR 25% ADDITIONAL BUILD LIMIT UNDER STANISLAUS COUNTY CODE SECTION 21.20.080.

Masroc Farms has stated they acquired the property in 2011. In 2017, a land use permit was issued for a ground-mounted solar system on an adjacent parcel. In response to our Public Records Act request, the County also provided us with building permit records that did not include any of the buildings and structures shown on the 2017 site plan that were not depicted in SAA 2007-83. While the site plan for this permit includes additional buildings and structures not shown on SAA 2007-83, the project description for the 2017 permit made no references to those buildings or structures. Therefore, SAA 2007-83 is the last land use permit for the huller operation and clearly states that the facility had reached its 25% expansion threshold pursuant to Section 21.10.050 (Uses requiring Staff Approval), and that approval of a conditional use permit pursuant to Section 21.80 (Nonconforming Uses) was required prior to any additional expansion.

Our overall reaction to the project description is that it appears to be constructed to give the reader the impression that changes the applicant has made since they acquired the huller in 2011- uses, buildings, vehicular traffic, operating hours, and footprint- were, in fact, already authorized in accordance with the County Code (for an example, refer to the Caltrans response to the early consultation project description). It diminishes the scope and extent of the changes between Duane Modean's operation and this proposal, downplaying the potential environmental effects of the project that is being reviewed. Based upon the land use permitting

history for the property and our personal knowledge of Duane Modean's operation, the revised project description fails to accurately describe the legal nonconforming use and does not clearly identify those changes in use that are requested by the applicant. Our comments are made with this background in mind.

### **Historic Use:**

This section does not accurately describe the uses and operating characteristics of the legal nonconforming use operated by Duane Modean. It is unclear who provided the information contained in this section, but several statements made in this section are known to be incorrect, and we have several neighbors that will corroborate these facts.

The facility was operated on a single property. This property was created by two separate land use permits. In 2007, a parcel map was approved (Parcel Map 40-PM-32) dividing the property into two lots. In 2008, the boundaries were modified by Lot Line Adjustment 2008-05. At the time of the lot line adjustment, the remainder parcel was used exclusively for agricultural purposes – the growing of almond trees. It appears the purpose of the lot line adjustment was to distinguish the area of the hulling operation from the agricultural use, although that cannot be confirmed.

Since 1968 (and in 2007) the huller was operated as a family business and only hulled almonds directly from the field. Nuts were not stored on site. Unhulled nuts were directly unloaded into the pit and were processed in a just in time manner. You could not deliver your almonds to him until he had available space and he required the almonds be thoroughly dry before you could deliver them. Incoming product included only unhulled almonds. Outgoing product included nuts in shell, hulls, and hash (to be processed off-site).

Based on conversations we had with Duane Modean, his facility did not produce the level of meat pounds described in this section. As the operation produced nuts in shell and delivered those to the sheller of the customer's choice for further processing, it would be difficult to collect the information necessary to support the estimate provided here of 3 to 3.5 million meat pounds. According to some reports about the amount of hash generated by his operation, the estimated meat pound could be as low at one million meat pounds.

Modean's huller operated from mid-August to mid-October. The huller ran 24 hours a day during this time. Hulls were removed by the end of October. We can remember only one season when hulls continued to be removed through the first week of November. During hull removal, the facility operated during daylight hours only.

Modean processed nuts for himself and for other small orchards. We agree that the primary method of transportation was 30-foot bobtail dump trucks; however, many individual farmers brought their produce by pickup truck with a trailer (also dump style vehicles). No traffic studies were conducted during the time he operated the facility that would support the assertion that 1,000 vehicle trips from the field were generated by his operation.

The number of people employed by Duane Modean was typically two or three employees plus himself. He was the owner, operator, and primary manager of the operation.

In conclusion, we believe the information provided in this section should be supported by evidence, not by hearsay. If it cannot be supported by evidence, this section should include only the information described in SAA 2007-83 which was the last land use approval by the County addressing the operation of the huller.

## **Proposed Expansion:**

The remaining five sections of the draft revised project description portray aspects of the facility and its operation as it exists today with references to a few future facilities. The applicant appears to be presenting the case that only future improvements are subject to this approval. Although the term "expansion" is not clearly defined in County Code, it is clear the County intended SAA 2007-83 to be the final land use approval that would be allowed by staff approval permit and that a conditional use permit would be required for any additional improvements. No conditional use permit was provided in response to our Public Records Act request. Therefore, we believe any improvements related to the operation of the huller, made after this permit was issued, should have been subject to approval of a conditional use permit.

Numerous modifications have been made to the footprint, the processing methods (such as adding shelling), the equipment used, transportation methods, and the duration of operation by Masroc Farms since SAA 2007-83 was issued. These modifications have had serious adverse environmental effects on the surrounding neighborhood including noise, dust, traffic, aesthetics, safety, and health. The current operation has also had negative impacts on the roadway quality on Hopper Road and the intersection at Hopper and Highway 132. To properly analyze these environmental impacts, a complete and thorough description of the site modifications, buildings, internal and external operations, on-site vehicles, equipment, and the activities associated with them, and the business activities conducted by Masroc Farms, is necessary.

Changes made to the operation since 2007, and particularly since Masroc Farms took over its operation in 2011, that we know have created environmental impacts include:

- the construction of a significantly larger stockpile area on the adjacent parcel that has created new sources of noise, dust, and unsightly views as large tractor/trailer vehicles and other on-site loading and unloading vehicles now to circulate in this area;
- the removal of many rows of almond trees on the rear parcel that had formerly acted as visual and dust buffers to residential uses;
- the construction of the existing elevator and auger line across the two parcels that
  extends above the roof of the equipment shed to large hull, shell and maybe hash piles
  located in the stockpile area which creates a new source of noise and dust;
- the construction of a drainage basin;

- the construction of new buildings and the conversion of portions of other buildings to more intense uses such as the office in the building formerly identified as storage;
- an increase in the number of weeks the huller machinery is operated that creates new sources of noise, traffic and dust;
- an expansion of the time the facility operates for 24 hours a day that creates new sources of noise, traffic and dust;
- the expansion of the time the facility operates from three months to year-round that creates new sources of traffic, noise and dust;
- the storage of nuts and shells on site throughout the year creating new sources of traffic and dust;
- the changes in the type of trucks and trailers used to and from the site creating a new source of dust, traffic, and noise and contributing to unsafe traffic conditions;
- the changes in the number, type and use of loaders and elevators to move nuts, shells, hash and other by products around the site creating new sources of noise, dust and traffic;
- the warning and banging sounds generated by machinery and vehicles that creates a new source of noise;
- the changes in processing methods that involve new equipment that create new sources of noise, dust, and traffic;
- the fumigation of almonds in various forms due to storage of nuts, shells, hulls, and hash
  on site that has the potential to create adverse health impacts to adjacent neighbors;
  and
- the burning of hulls on site.

These changes have had significant environmental effects on the surrounding neighborhood and any future changes to these characteristics could create additional adverse impacts that are subject to CEQA review.

The scope of the expansion the applicant is requesting needs to include all changes and improvements to the property, the buildings, and the operation that have been made since the approval of SAA 2007-83, and any anticipated changes in these areas that are likely to occur in the future. The description should represent the maximum level of activity or modifications that would be authorized by the permit to ensure that the full environmental effects of the project are properly evaluated and mitigated. What is unclear about the current description is how operating conditions we witness this year compare to the operating conditions of the last several years when the facility operated. Under Masroc Farms ownership, the huller has operated as long as five months of the year (from the beginning of August to the first week of January). Hulls, shells and hash were stored and removed throughout the entire year. Agricultural services appear to have also been offered from the site. The applicant states the hulling operation will cease at the end of November (roughly two and a half months). We ask the County to make sure this operating period corresponds with the maximum production level of 7.0 million meat pounds and all of the ancillary processes the applicant is requesting.

Aspects of the operation that need to be clearly described and linked to the maximum level of production of 7.0 million meat pounds:

- The types of products that will be processed on site (shelling has been added and the description states no hash will be processed on site);
- The number of months the huller/sheller will be operated;
- The number of hours a day the site will be used for various activities and what those
  activities will include (such as the use of loaders and elevators, and the sounds and
  levels produced by those vehicles);
- A description of the vehicles that will be operated on site, including but not limited to truck, trailers, loaders, and elevators;
- The maximum amount of product to be processed;
- The processing methods and methods of storing and moving products located on site;
- The amount of traffic generated for the maximum level of production;
- The full extent of the site modifications that will be allowed to occur to the site;
- Both the existing and future auger lines, type of equipment used, and the characteristics (such as noise levels and chemical use) associated with that equipment;
- The location of fumigation activities, the maximum quantity of fumigants that would be applied, the method of application, and the safety measures used in case of an accident or incorrect application of fumigants;
- The type of on-site and off-site drive and road materials that will be used to reduce dust and noise;
- The type of visual and dust barriers that will be used to reduce impacts on adjacent properties;
- The conversion of buildings to uses not listed on the site plan for SAA 2007-83; and
- Changes in the duration of hull/nut removal and other activities on the site.

It is important these details be fully articulated to determine if and when the business has expanded beyond these parameters and should apply for a modification to the conditional use permit.

In addition to this more general statement, we have comments on specific aspects of the revised draft project description below:

The table of existing buildings and their uses should be modified to show those approved under the prior staff approval permits, and those existing and future uses subject to the conditional use permit approval.

Terms are unclear and ill-defined. For example, terms like "season," "off-peak season," and "peak season" are used interchangeably throughout the project description. In one paragraph, the applicant defines the peak and off-peak seasons as related to its hours of operation, but then later refers to a "season" which averages 12 to 15 weeks which may or may not be the same as the "off-peak" or "peak" season.

No clear linkage is demonstrated between the level of meat pound production, the amount of traffic generated by the facility, and the length of time the huller machinery operates, and the effect this has on traffic and other effects generated. While the applicant states the huller/sheller will not operate past the end of November, it is unclear if this operating period is associated with the 7.0 million meat pound maximum production level, the average, or the lowest production year. Last year, the huller/sheller was operated from August to November, as stated in this draft. Traffic counts were taken at that time. Was this a high year, a low year, or an average production year? And if it was anything but the high year, what is the level of traffic associated with the highest level of production and how long would the huller machinery need to operate to accommodate that level of production. To evaluate the maximum impact of the project on traffic, noise, and dust, these details are important and necessary to satisfy CEQA. The project description needs to be internally consistent and represent the maximum level of production being requested.

Hulls and shells are to be stored on site the entire year awaiting transportation to a buyer. These materials have been stored in the stockpile area shown in the site plan. When the applicant says the stockpiles only last the length of a season which averages 12 to 15 weeks, we are not exactly sure to what this refers. It does not correlate to either the peak or off-peak season. This statement appears to contradict information provided later in the project description under "Vehicle Trips," which states that outbound truck trips for shells will last until January and hulls throughout the year. Also, there is no description of the activities that occur on site during the period when the huller/sheller machinery ceases to operate and the hulls/shells/hash are being removed.

The applicant states affirmatively that no reprocessing of hash is done on site. This is an important point as hash processing can be done year-round and could potentially involve the year-round operation of the huller machinery. There is a vague reference to the huller machinery not being operated except during the peak season, but this detail is not included in the section describing the peak and off-peak seasons, and there is no description of when and how long the machinery will be tested during the off-peak season.

The description states the off-peak season would be from Monday through Friday <u>or Saturday</u>. Of course, we would prefer they operate only Monday through Friday during the off-peak season, but if the maximum is until Saturday, that needs to be explicit. The activities that occur on the site during the off-season are not described. There appears to be some vague references to services as well as the transportation of hull and shell product to farms, but it is unclear if this facility will be used as the primary hub of agricultural services offered to their customers.

We ask the County staff to carefully check the numbers in the Vehicle Trips section against the counts that have been taken over the past couple of years and to link the traffic counts to the maximum level of production being requested by the applicant. Are the numbers presented in the project description reasonable in terms of the maximum level of production and are they the maximum number of trips that can be expected for the project? For example, it seems a

little odd to us that there are only two employee trips daily from mid-August to November when the applicant states there could be as many as seven (or even a couple more) employees on site. Since the County did not conduct traffic counts during the entire operating season, the accuracy of the information in this section relies on the information provided by the applicant. And these numbers are significantly different than the initial numbers provided by the applicant in the Early Consultation project description. Without accurate information, it would be impossible to evaluate the full traffic impacts of the project.

We have major concerns about traffic, traffic safety, entrained dust, dust from trucks that are not properly covered, and the roadway condition of Hopper Road. The size of the truck/trailer combinations that are used in the Masroc Farms operation create unsafe conditions for other motorized and non-motorized travelers at the intersection with Highway 132, along the entire length of Hopper Road, across the narrow MID canal bridge, and when entering and exiting the facility. Neighbors have witnessed trucks leaving Creekside without stopping for oncoming traffic, blocking oncoming traffic at the bridge, speeding down Hopper Road, and making unsafe and wide turns at the intersection with Highway 132. Trucks of this size and weight will result in the accelerated deterioration of roadway condition and, when operated at high speeds, the trucks sound like thunder as they travel down a very bumpy Hopper Road and over the canal bridge to the site. The section on vehicle trips does not tell us anything about the length and weight of the vehicles described.

The applicant includes a vague statement about where their customer trips are coming from but does not discuss whether the business is planning any expansion of its customers, and if so, how much additional product that would yield and where they might come from.

This section on "Other Services" is quite perplexing. It isn't clear whether the applicant is saying they used to operate agricultural services from this site and have now stopped, or they are still providing these services only to customers? We have seen large equipment moving in and out of the site throughout the year. What is the difference between an "outside" customer and their customers? What services are offered to their customers from this site that are different from the ones they had been providing to outside orchards? What is the traffic related to those services? Where are their customers located and how might a change in their customers' locations affect traffic levels and patterns?

No improvements are shown to address concerns about the visual blight associated with expanding the stockpile area, such as landscaping, or dust reduction measures, such as paving of driveways for heavy trucks, trailers, and bag houses.

One last concern we have is the potential for expansion beyond the scope provided in this project description. The applicant has undertaken major improvements after they were notified of the planning permit requirements, knowing they did not have the proper permits to do so. Under the County's current code, the applicant can request the approval for a 25% expansion of this business through a staff approval application. Such expansions could include additional onsite storage, methods of treating products stored on site, pasteurization of almonds, clearing of

trees, etc. While these types of improvements may or may not increase production levels, these changes can have significant environmental effects that would not have been evaluated under this permit.

Typically, staff approval applications are not circulated to the adjoining neighborhood. Since it is unclear how the County has defined the term expansion, it needs to be made clear that any change in the operation not included in the project description, including changes to the machinery, are subject to review to avoid piecemealing of the project and its environmental effects. Some improvements, such as solar power, enjoy certain rights under State and federal law that would be exempt from such restrictions; however, all other aspects of changes in the operation or site need to be subject to a permit and additional environmental review. For example, a 25% expansion of the stockpile area would create significantly more dust and noise. The addition of equipment or machinery that would allow more product to be processed in the same amount of time could lead to an increase in truck trips, noise, and dust. The addition of more on-site motorized vehicles and the sounds associated with them would create new sources of dust and noise. The replacement or addition of roof-mounted or internal machinery could result in an increase in the noise levels. Any future expansion should be subject to a modification of the conditional use permit, public input, and additional environmental review.

We believe more work needs to be done to rectify these deficiencies in the project description so we all understand what is proposed to ensure the full environmental effects of the project are being analyzed.

Thank you for your consideration of these comments.

Sincerely,

Tim Douglas and Debra Whitmore Tom and Karen Weimer

# SUMMARY OF RESPONSES FOR ENVIRONMENTAL REVIEW REFERRALS

# PROJECT: USE PERMIT APPLICATION NO. PLN2019-0075 - MASROC FARMS

REFERRED TO:				RESPO	ONDED	DED RESPONSE				ATION SURES	CONDITIONS	
	2 WK	30 DAY	PUBLIC HEARING NOTICE	YES	ON	WILL NOT HAVE SIGNIFICANT IMPACT	MAY HAVE SIGNIFICANT IMPACT	NO COMMENT NON CEQA	YES	NO	YES	ON
CA DEPT OF CONSERVATION:												
Land Resources / Mine Reclamation		Х	Х		X							
CA DEPT OF FISH & WILDLIFE	Х	Х	Х		Х							
CA DEPT OF TRANSPORTATION DIST 10	Х	Χ	Х	Х				Х		Х		Х
CA RWQCB CENTRAL VALLEY REGION	Х	Х	Х		Χ							
COOPERATIVE EXTENSION	Х	Х	Х		Χ							
DISPOSAL DIST: TURLOCK SCAVENGER		Х	Х		Χ							
FIRE PROTECTION DIST: STAN CONSOLIDATED	Х	Х	X		Х							
GSA: STAN & TUOLUMNE RIVERS GBGSA		Х	Х		Х							
IRRIGATION DISTRICT: MODESTO	Х	Х	Х	Х				Х		Х	Х	
MOSQUITO DISTRICT: EASTSIDE	Х	Х	Х		Х							
MT VALLEY EMERGENCY MEDICAL	Х	Х	Х		Х							
SAN JOAQUIN VALLEY APCD	Х	Х	Х	Х		Х				Х	Х	
SCHOOL DISTRICT 1: MODESTO CITY SCHOOLS	Х	Х	Х		Х							
SCHOOL DISTRICT 2: EMPIRE UNION	Х	Х	Х		Х							
STAN CO AG COMMISSIONER	Х	Х	Х	Х				Х		Х	Х	
STAN CO BUILDING PERMITS DIVISION	Х	Х	Х		Х							
STAN CO CEO	Х	Х	Х		Х							
STAN CO DER	Х	Х	Х	Х		Х				Х	Х	
STAN CO DER GROUNDWATER		Х	Х		Х							
STAN CO ERC	Х	Х	Х	Х			Х			Х		Х
STAN CO FARM BUREAU	Х	Х	Х		Х							
STAN CO HAZARDOUS MATERIALS	Х	Х	Х	Х		Х				Х	Х	
STAN CO PUBLIC WORKS	Х	Х	Х	Х				Х		Х	Х	
STAN CO SHERIFF	Х	Х	Х		Х							
STAN CO SUPERVISOR DIST 1: B. CONDIT	Х	χ	Х		Х							
STAN COUNTY COUNSEL	Х	χ	Х		Х							
STANISLAUS FIRE PREVENTION BUREAU	Х	Х	Х		Х							
STANISLAUS LAFCO	Х	Х	Х		Х							
INTERESTED PARTIES	Х	Х	Х	Х				Х		Х		Х
SURROUNDING LAND OWNERS		Х	Х	Х				Х		Х		Х
TELEPHONE COMPANY: AT&T	Х	Х	Х		Х							
US FISH & WILDLIFE		Х	Х		Х							
USDA NRCS	Х	Х	Х		Х							

 $I:\ Planning\ Staff\ Reports\ UP\ 2019\ PLN2019-0075-Masroc\ Farms\ Planning\ Commission\ March\ 20,\ 2025\ Staff\ Report\ Exhibit\ I-Summary\ of\ Responses-Environmental\ Review\ Referrals.xls$ 

347 EXHIBIT I

# COUNTY OF STANISLAUS CAMPAIGN CONTRIBUTION DISCLOSURE FORM PLANNING & COMMUNITY DEVELOPMENT DEPARTMENT

Application Number: _	PLN 20	019 -00	75		
Application Title:	MASROC	FARM	\$		
Application Address:	619 N.	HOPPER	ROAD		
Application APN:	009-0	016-024	+ 025		
Was a campaign contrib in making a determinat Commission, Airport L during the 12-month pe any of the applicant's pr	tion regarding the a and Use Commission riod preceding the f	above application (i on, or Building Coo filing of the applicat	e. Stanislaus County le Appeals Board), he ion, by the applicant,	Board of Supervisor ereinafter referred to a	s, Planning s Member,
Yes No No					
If no, please sign and da	ate below.				
If yes, please provide th	e following informa	ation:			
Applicant's Name:					e e
Contributor or Contribu	tor Firm's Name:				_
Contributor or Contribu	tor Firm's Address:	-			
Is the Contributor:  The Applicant The Property C The Subcontrac The Applicant		Yes Yes Yes	No D No D No D		ŝ
Note: Under California by the Applicant and the must be aggregated toge	e Applicant's agent/	lobbyist who is repr	esenting the Applicant	t in this application or	
Identify the Member(s) contributions during the of contribution(s) and d contribution.	12-month period p	receding the filing of	f the application, the	name of the contribute	r, the dates
Name of Member:					P H
Name of Contributor:					
Date(s) of Contribution	n(s):				
Amount(s):					
(Please add an addition subconsultants, and/or a	, ,	-		you, the property of	vner, your
By signing below, I cert any future contributions proposed subcontractors months following the ap	s made to Member(s s or the applicant's a	s) by the applicant, pagent or lobbyist after	property owner, or, if or the date of signing the	applicable, any of the his disclosure form, an	applicant's d within 12
3-13-2	5				
Date			Signature of Appli	cant Agent	
PETRULA	KU CAW	1 1	GEORGE		2ULAK!
Print Firm Name if app	olicable Anyl	octer.	Print Name of App	Heart Hen7	

**EXHIBIT J**