#### DEPARTMENT OF PLANNING AND COMMUNITY DEVELOPMENT



1010 10th Street, Suite 3400, Modesto, CA 95354 Planning Phone: (209) 525-6330 Fax: (209) 525-5911 Building Phone: (209) 525-6557 Fax: (209) 525-7759

\_\_\_\_\_

January 18, 2023

MEMO TO: Stanislaus County Planning Commission

FROM: Department of Planning and Community Development

SUBJECT: STREET NAME APPLICATION NO. PLN2023-0127 - MONTE VISTA

**COLLECTION** 

On December 7, 2023, the Planning Commission continued the subject application to allow it to be presented as a public hearing item.

#### **RECOMMENDATION**

Staff recommends the Planning Commission hold a public hearing and take the actions outlined in the December 7, 2023 Planning Commission Memo.

Attachment 1 – December 7, 2023 Planning Commission Memo

#### DEPARTMENT OF PLANNING AND COMMUNITY DEVELOPMENT



1010 10th Street, Suite 3400, Modesto, CA 95354 Planning Phone: (209) 525-6330 Fax: (209) 525-5911 Building Phone: (209) 525-6557 Fax: (209) 525-7759

\_\_\_\_\_

December 7, 2023

MEMO TO: Stanislaus County Planning Commission

FROM: Department of Planning and Community Development

SUBJECT: STREET NAME APPLICATION NO. PLN2023-0127 - MONTE VISTA

**COLLECTION** 

#### **DISCUSSION**

This is a request to assign names to the road network of an approved 72 lot residential subdivision on 18.6± acres, located at 3531 East Monte Vista Avenue, between North Waring and Lester Roads, in the Community of Denair (see Attachment A - Maps). The subdivision was approved by the Board of Supervisors on August 16, 2022 as General Plan Amendment (GPA), Rezone (REZ), and Vesting Tentative Map (TM) No. PLN2021-0040 - Lazares Companies, a project which amended the Denair Community Plan designation from Estate Residential to Low-Density Residential, amended the zoning designation from Rural Residential (R-A) to Planned Development (P-D), and approved the subdivision. The Board Report for the approved following project can be found at the web address: http://stancounty.com/bos/agenda/2022/20220816/PH02.pdf.

The State of California Streets and Highways Code Section 970.5 authorizes the County Board of Supervisors, or its designated officer, to name or amend the names of streets. On January 21, 1995, the Stanislaus County Board of Supervisors designated the Director of Planning and Community Development as the County Officer to name or change street names; after receiving advice from the Planning Commission sitting as a quorum.

The naming of streets proposed as part of a land subdivision would typically occur during the approval process with the proposed new street names being reflected on the tentative map/parcel map presented to the Planning Commission for consideration. In this case, the approved subdivision included four new road segments with placeholder street names (Streets "A", "B", "C", and "D") reflected on the subdivision map presented to the Planning Commission and approved by the Board of Supervisors.

As reflected in Attachment A-8 - Maps, the developer, LGI Homes LLC, is proposing the following road names for the road network within the subdivision:

- Elder Drive
- Perch Drive
- Dillion Way
- Jake Way

Street Name No. PLN2023-0127 Planning Commission Memo December 7, 2023 Page 2

In accordance with Stanislaus County Subdivision Ordinance Section 20.52.060 - *Street Names*, street names shall not be the same or so similar as to be confused with any other street name in the County. In accordance with standard County practice regarding the naming or changing of a street name, the proposed street names were referred out to Stanislaus Regional 911 (SR 911) to verify the names are not the same or too similar to any other street names in the County. As a courtesy, the County's Department of Public Works was consulted on the street names as well. Both Public Works and SR 911 reviewed this request and no concerns were identified. The proposed names were also not found on the Planning Department's reserved list of street names.

In accordance with the Streets and Highways Code, notice of the December 7, 2023 Planning Commission public hearing was posted at three public places along the project site frontage off East Monte Vista Avenue (see Attachment A-9 – *Maps*). Notice of the public hearing was also provided to surrounding landowners (300-feet in all directions) and published in the Denair Dispatch and Modesto Bee Newspapers. Notices were also sent to the Denair Municipal Advisory Committee, Denair Community Services District, and the Denair Unified School District (see Attachment B – *Distribution List*).

#### **ENVIRONMENTAL REVIEW**

The request to assign street names to an approved road network is not considered a project under the California Environmental Quality Act (CEQA). A Mitigated Negative Declaration was adopted for GPA REZ TM No. PLN2021-0040 – Lazares Companies on August 16, 2022.

### <u>ACTIONS NEEDED BY THE PLANNING COMMISSION AND DECISION OF THE PLANNING DIRECTOR</u>

The Planning Commission is being asked to advise the Planning Director on the naming of four new streets. The Planning Director will use the advice from the Planning Commission to make the final decision to approve or deny the proposed street names.

If no objections to the proposed new street names are voiced by the Planning Commission or members of the public during the public hearing, it is the Planning Director's intent to approve the new street names as proposed.

As the Planning Director is the appointed designee to the Board of Supervisors, an appeal of the decision of the Planning Director regarding the naming of the streets would be to the Board of Supervisors, if filed within 10 days of the hearing that the name change decision is made. The Planning Director's final determination will be provided at the December 7, 2023 public hearing.

#### PROPERTY OWNER AND REPRESENTATIVE INFORMATION

LLC Applicant: LGI California Evan Licht, Homes Property Owner: Evan Licht, LGI Homes California LLC Engineer: Anthony Cannella, NorthStar Engineering Group, Inc.

\*\*\*\*

Street Name No. PLN2023-0127 Planning Commission Memo December 7, 2023 Page 3

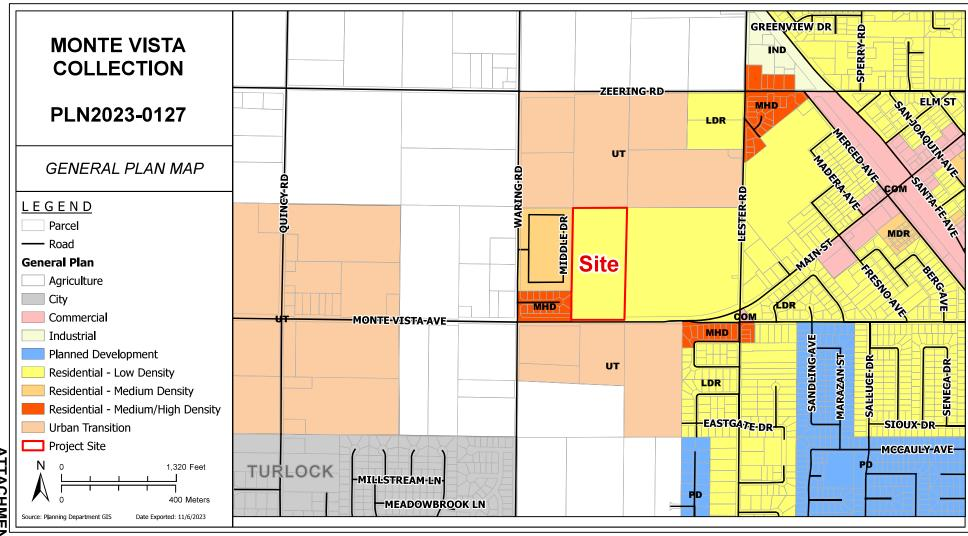
Contact Person: Emily DeAnda, Assistant Planner, (209) 525-6330

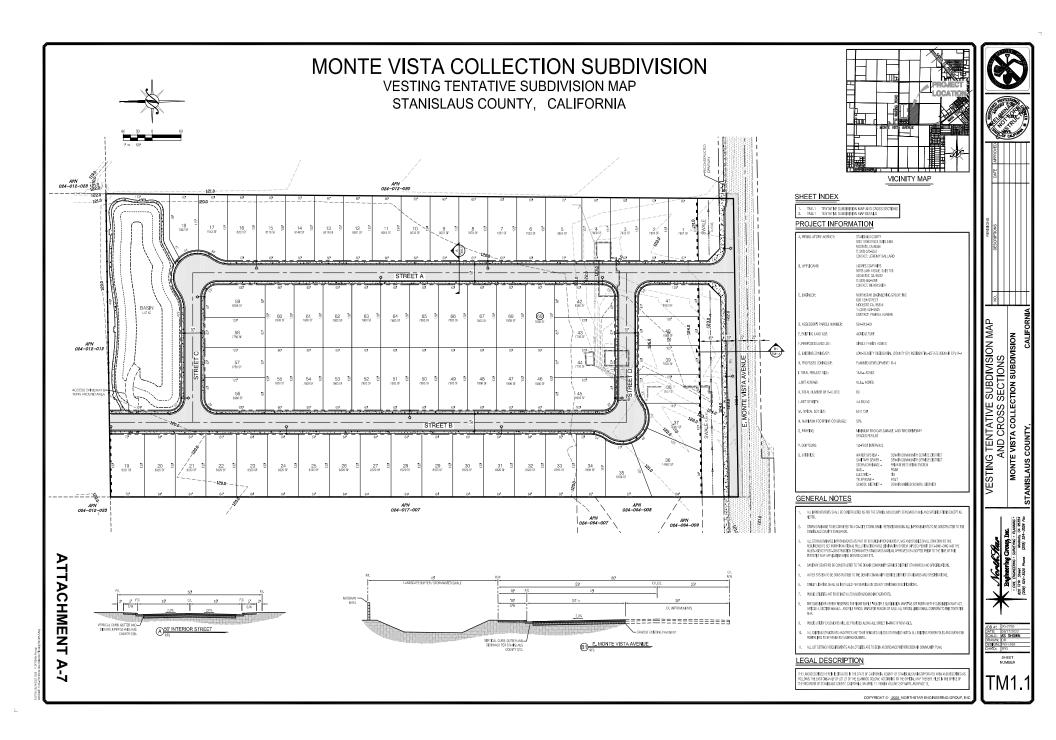
Attachments:

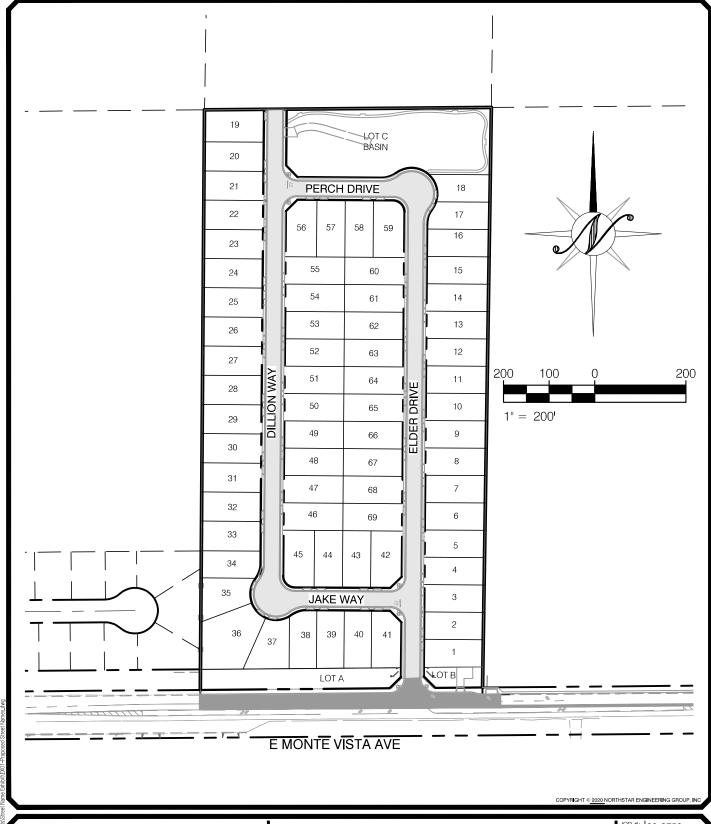
Attachment A – Maps

Attachment B – Distribution List

Attachment C – Levine Act Disclosures









 • CIVIL
 ENGINEERING • SURVEYING • PLANNING •

 620
 12 th
 Street
 Modesto, CA 95354

 (209)
 524–3525
 Phone
 (209)
 524–3526
 Fax

### **PROPOSED STREET NAMES**

### MONTE VISTA COLLECTION SUBDIVISION

STANISLAUS COUNTY,

CALIFORNIA

JOB #:	20-2759			
DATE:	11/17/23			
SCALE:				
ORAWN:	TG			
DES <b>I</b> GN:	TG			
CHK'D:	JΕ			
SHEET				
EX01				

#### STREET NAME APPLICATION NO. PLN2023-0127 - MONTE VISTA COLLECTION

#### Distribution List

Х	SCHOOL DIST: DENAIR UNIFIED	Х	STAN CO PUBLIC WORKS
Х	MUNICIPAL ADVISORY COUNCIL: DENAIR	Х	SURROUNDING LANDOWNERS
Х	STANISLAUS REGIONAL 911		

#### COUNTY OF STANISLAUS CAMPAIGN CONTRIBUTION DISCLOSURE FORM FOR THE PLANNING & COMMUNITY DEVELOPMENT DEPARTMENT

Application Number: Application Title: Application Address: Application APN:  NA  STREET NAMES  3417 E. MONTE VISTA AVE, DENAIR CA. 96316  024.012.009
Was a campaign contribution, regardless of the dollar amount, made to any member of a decision-making body involved in making a determination regarding the above application (i.e. Stanislaus County Board of Supervisors, Planning Commission, Airport Land Use Commission, or Building Code Appeals Board), hereinafter referred to as Member, on or after January 1, 2023, by the applicant, property owner, or, if applicable, any of the applicant's proposed subcontractors or the applicant's agent or lobbyist?  Yes No.
If no, please sign and date below.
If yes, please provide the following information:
Applicant's Name:
Contributor or Contributor Firm's Name:
Contributor or Contributor Firm's Address:
Is the Contributor:  The Applicant The Property Owner The Subcontractor The Applicant's Agent/ Lobbyist  Yes No The Applicant's Agent/ Lobbyist  Yes No
Note: Under California law as implemented by the Fair Political Practices Commission, campaign contributions made by the Applicant and the Applicant's agent/lobbyist who is representing the Applicant in this application or solicitation must be aggregated together to determine the total campaign contribution made by the Applicant.
Identify the Member(s) to whom you, the property owner, your subcontractors, and/or agent/lobbyist made campaign contributions on or after January 1, 2023, the name of the contributor, the dates of contribution(s) and dollar amount of the contribution. Each date must include the exact month, day, and year of the contribution.
Name of Member:
Name of Contributor:
Date(s) of Contribution(s):
Amount(s):
(Please add an additional sheet(s) to identify additional Member(s) to whom you, the property owner, your subconsultants, and/or agent/lobbyist made campaign contributions)
By signing below, I certify that the statements made herein are true and correct. I also agree to disclose to the County any future contributions made to Member(s) by the applicant, property owner, or, if applicable, any of the applicant's proposed subcontractors or the applicant's agent or lobbyist after the date of signing this disclosure form, and within 12 months following the approval, renewal, or extension of the requested license.
Date Signature of Applicant
NORTH STAR ENGINEERING GROUP, INC. ANTHONY CANNELLA, P.E.
Print Firm Name if applicable Print Name of Applicant

### COUNTY OF STANISLAUS CAMPAIGN CONTRIBUTION DISCLOSURE FORM FOR THE PLANNING & COMMUNITY DEVELOPMENT DEPARTMENT

•••	N2U23-U127		
	nte Vista Collection		
	7 E. Monte Vista Ave, Denair	, California 95316	
Application APN: 024	-012-009		
in making a determination Commission, Airport Land or after January 1, 2023, subcontractors or the applic	regarding the above application Use Commission, or Building Co by the applicant, property ow ant's agent or lobbyist?	t, made to any member of a decision-making body invol n (i.e. Stanislaus County Board of Supervisors, Plann ode Appeals Board), hereinafter referred to as Member ner, or, if applicable, any of the applicant's propo	ning , on
If no, please sign and date b	pelow.		
If yes, please provide the fo	llowing information:		
Applicant's Name:			
Contributor or Contributor	Firm's Name:		
Contributor or Contributor	Firm's Address:		
Is the Contributor:  The Applicant The Property Own The Subcontractor The Applicant's A  Note: Under California law	gent/ Lobbyist Yes Yes	No N	ıade
	1 0	epresenting the Applicant in this application or solicitate contribution made by the Applicant.	tion
contributions on or after Jar		our subcontractors, and/or agent/lobbyist made campantributor, the dates of contribution(s) and dollar amoung, and year of the contribution.	
Name of Member:			
Name of Contributor:			
Date(s) of Contribution(s)			
Amount(s):			
	sheet(s) to identify additional t/lobbyist made campaign contrib	Member(s) to whom you, the property owner, youtions)	our/
any future contributions ma proposed subcontractors or	de to Member(s) by the applican the applicant's agent or lobbyist a	tre true and correct. I also agree to disclose to the Cout, property owner, or, if applicable, any of the applicable the date of signing this disclosure form, and within requested license, permit, or entitlement to use.	nt's
11-27-27	>		
Date		Signature of Applicant	
	- California 111	Evan Licht	
Print Firm Name if applica	- California, LLC	Print Name of Applicant	

### STREET NAME APP. NO PLN2023-0127

### MONTE VISTA COLLECTION

Planning Commission January 18, 2024

## Project Description

- Request to assign names to the road network of an approved 72 lot residential subdivision on 18.6± acres, in the Planned Development (P-D) (366) zoning district.
- General Plan Amendment, Rezone, and Vesting Tentative Map No. PLN2021-0040 – Lazares Companies approved by the Board of Supervisors on August 16, 2022
- Continued from December 7, 2023

# MONTE VISTA COLLECTION

PLN2023-0127

AERIAL AREA MAP

LEGEND

County Boundary

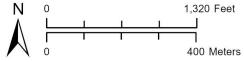
Project Site

Parcel

- Road

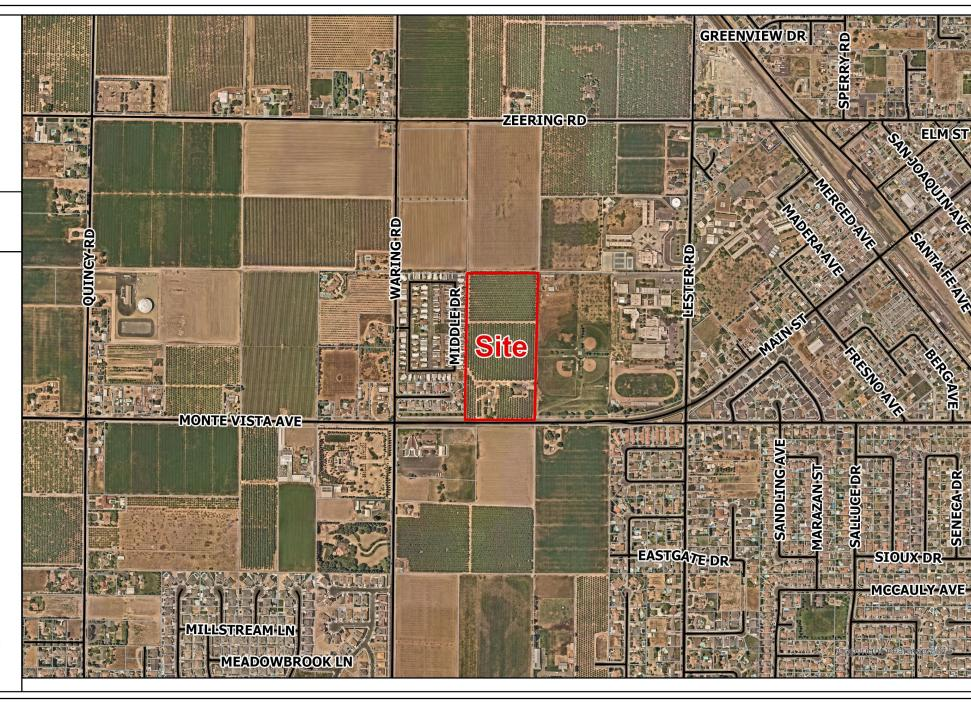
Canal

Rivers



Source: Planning Department GIS

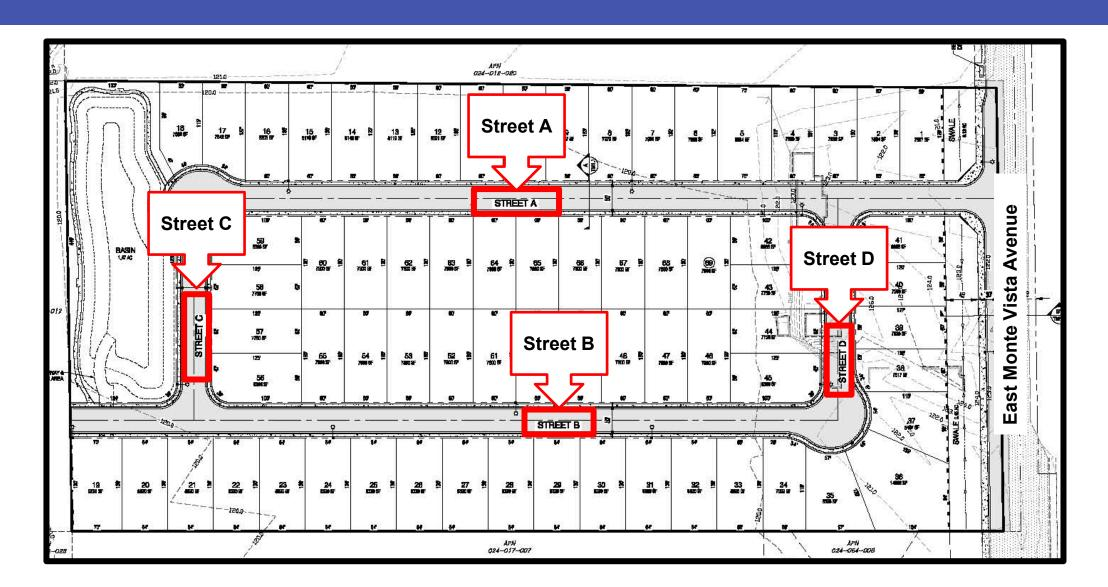
Date Exported: 11/6/2023



## Street Naming Process

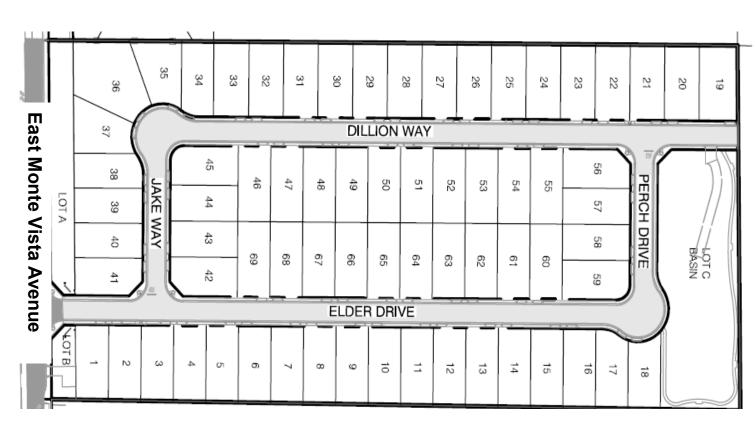
- The State of California authorizes the County Board of Supervisors, or its designated officer, to name or amend the names of streets.
- On January 21, 1995, the Board of Supervisors designated the Planning Director to name or change street names; after receiving advice from the Planning Commission.

# **Approved Tentative Map**



### Proposed Street Names

- Proposed street names:
  - Elder Drive, Perch Drive, Dillion Way and Jake Way.
- Referred to Stanislaus
   Regional 9-1-1 and County
   Department of Public Works.
  - No concerns identified.
- Names not listed on Planning Department's reserved list.



# MONTE VISTA COLLECTION

PLN2023-0127

### Location of Posted Public Notices

LEGEND

County Boundary

Project Site

Parcel

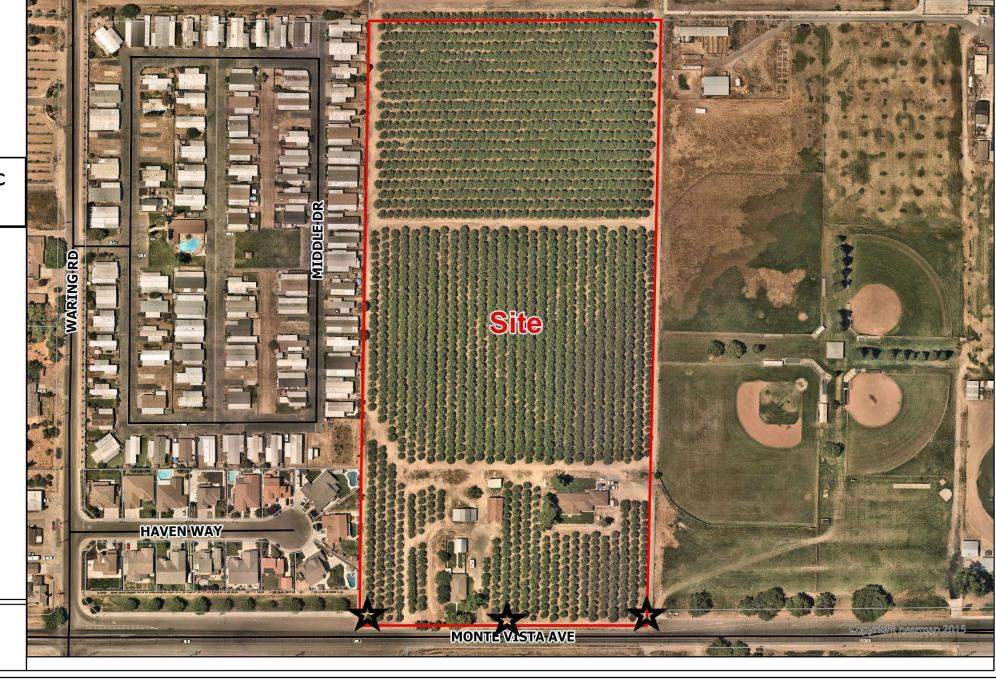
Road

Canal

Rivers



**Posted Notice** 



Source: Planning Department GIS

Date Exported: 11/6/2023

### **Environmental Review**

- Not considered a project under the California Environmental Quality Act (CEQA).
  - No environmental review is necessary for the request.
- A Mitigated Negative Declaration was adopted for GPA REZ TM No. PLN2021-0040 – Lazares Companies on August 16, 2022.

### **Actions and Decisions**

- Advise the Planning Director on the naming of the four new streets.
- The Planning Director will make the final decision to approve or deny the proposed street names.
  - If no objections identified by the Planning Commissioners or public, the intent of the Director is to approve the new street names as proposed.

# Questions

## MONTE VISTA COLLECTION

PLN2023-0127

AERIAL SITE MAP

### LEGEND

County Boundary

Project Site

Parcel

Road

Canal

Rivers

### **Proposed Names:**

- Elder Drive
- Perch Drive
- Dillion Way
- Jake Way



