

January 18, 2023

#### MEMO TO: Stanislaus County Planning Commission

FROM: Department of Planning and Community Development

#### SUBJECT: STREET NAME APPLICATION NO. PLN2023-0103 – HOFFMAN RANCH

On December 7, 2023, the Planning Commission continued the subject application to allow it to be presented as a public hearing item.

#### **RECOMMENDATION**

Staff recommends the Planning Commission hold a public hearing and take the actions outlined in the December 7, 2023 Planning Commission Memo.

Attachment 1 – December 7, 2023 Planning Commission Memo



December 7, 2023

- MEMO TO: Stanislaus County Planning Commission
- FROM: Department of Planning and Community Development

#### SUBJECT: STREET NAME APPLICATION NO. PLN2023-0103 – HOFFMAN RANCH

#### DISCUSSION

This is a request to assign names to the road network of an approved 76 lot residential subdivision on  $15.9\pm$  acres, located on the north side of East Zeering Road, between Riopel and Arnold Roads, in the Community of Denair (see Attachment A – *Maps*). The subdivision was approved by the Stanislaus County Board of Supervisors on June 6, 2023 as Rezone (REZ) and Vesting Tentative Map (TM) No. PLN2021-0101 – Hoffman Ranch, a project which amended the zoning designation from Planned Development (P-D) (288) to a new P-D and approved the subdivision. The Board Report for the approved project can be found at the following web address: https://www.stancounty.com/bos/agenda/2023/20230606/PH01.pdf.

The State of California Streets and Highways Code Section 970.5 authorizes the County Board of Supervisors, or its designated officer, to name or amend the names of streets. On January 21, 1995, the Stanislaus County Board of Supervisors designated the Director of Planning and Community Development as the County Officer to name or change street names; after receiving advice from the Planning Commission sitting as a quorum.

The naming of streets proposed as part of a land subdivision would typically occur during the approval process with the proposed new street names being reflected on the tentative map/parcel map presented to the Planning Commission for consideration. In this case, the approved subdivision included the extension of existing County-maintained Chalmer and Corona Ways, as well as two new road segments and three new courts with placeholder street names (Streets "A" and "B" and Courts "C", "D", and "E") reflected on the subdivision map presented to the Planning Commission and approved by the Board of Supervisors.

As reflected in Attachment A-7 – *Maps*, the developer, Dan Dunkley, is proposing the following road names for the road network within the subdivision:

- Chalmer Way (extension)
- Corona Court
- Corona Way (extension)
- Gertrude Court
- Kilpatrick Court
- Hunter Way
- Nolan Way

Street Name No. PLN2023-0103 Planning Commission Memo December 7, 2023 Page 2

In accordance with Stanislaus County Subdivision Ordinance Section 20.52.060 - Street Names, street names shall not be the same or so similar as to be confused with any other street name in the County. In accordance with standard County practice regarding the naming or changing of a street name, the proposed street names were referred out to Stanislaus Regional 911 (SR 911) to verify the names are not the same or too similar to any other street names in the County. As a courtesy, the County's Department of Public Works was consulted on the street names as well. Both Public Works and SR 911 reviewed this request and no concerns were identified. The proposed names were also not found on the Planning Department's reserved list of street names.

In accordance with the Streets and Highways Code, notice of the December 7, 2023 Planning Commission public hearing was posted at three public places along the project site frontages off Arnold Road, East Zeering Road, and Riopel Avenue (see Attachment A-8 – *Maps*). Notice of the public hearing was also provided to surrounding landowners (300-feet in all directions), and published in both the Denair Dispatch and Modesto Bee Newspapers. Notices were also sent to the Denair Municipal Advisory Committee, Denair Community Services District, and the Denair Unified School District (see Attachment B – *Distribution List*).

#### ENVIRONMENTAL REVIEW

The request to assign street names to an approved road network is not considered a project under the California Environmental Quality Act (CEQA). A Mitigated Negative Declaration was adopted for the REZ and TM No. PLN2021-0101 – Hoffman Ranch on June 6, 2023.

#### ACTIONS NEEDED BY THE PLANNING COMMISSION AND DECISION OF THE PLANNING DIRECTOR

The Planning Commission is being asked to advise the Planning Director on the naming of five new streets. The Planning Director will use the advice from the Planning Commission to make the final decision to approve or deny the proposed street names.

If no objections to the proposed new street names are voiced by the Planning Commission or members of the public during the public hearing, it is the Planning Director's intent to approve the new street names as proposed.

As the Planning Director is the appointed designee to the Board of Supervisors, an appeal of the decision of the Planning Director regarding the naming of the streets would be to the Board of Supervisors, if filed within 10 days of the hearing that the name change decision is made. The Planning Director's final determination will be provided at the December 7, 2023 public hearing.

#### PROPERTY OWNER AND REPRESENTATIVE INFORMATION

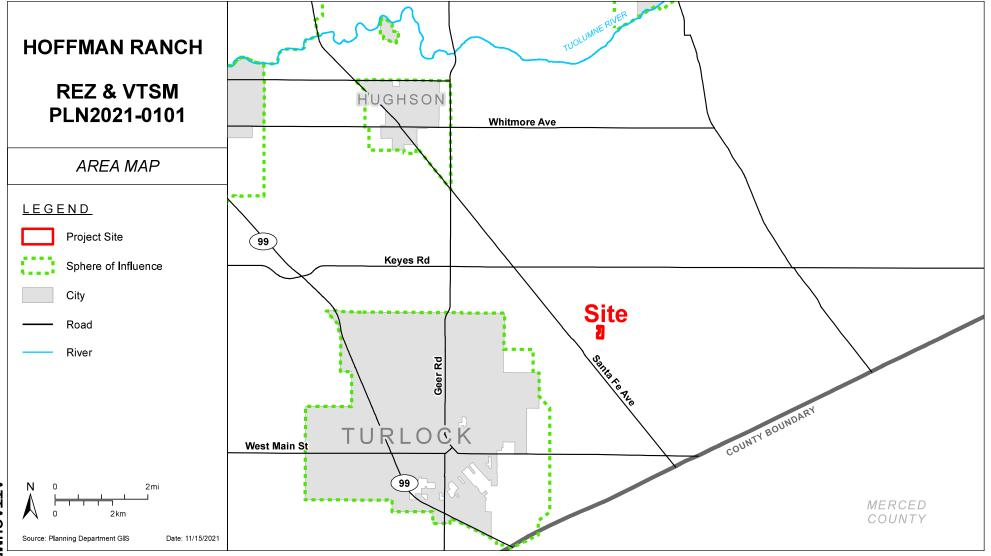
Applicant:	Dan Dunkley
Property Owner:	Arthur W. and Anne L. Dunkley Marital Trust (Arthur W. Dunkley and
	Anne L. Dunkley) and the Rosalyn M. Simon Revocable Trust (Rosalyn
	M. Simon)
Agent:	Mike Persak, Odell Engineering

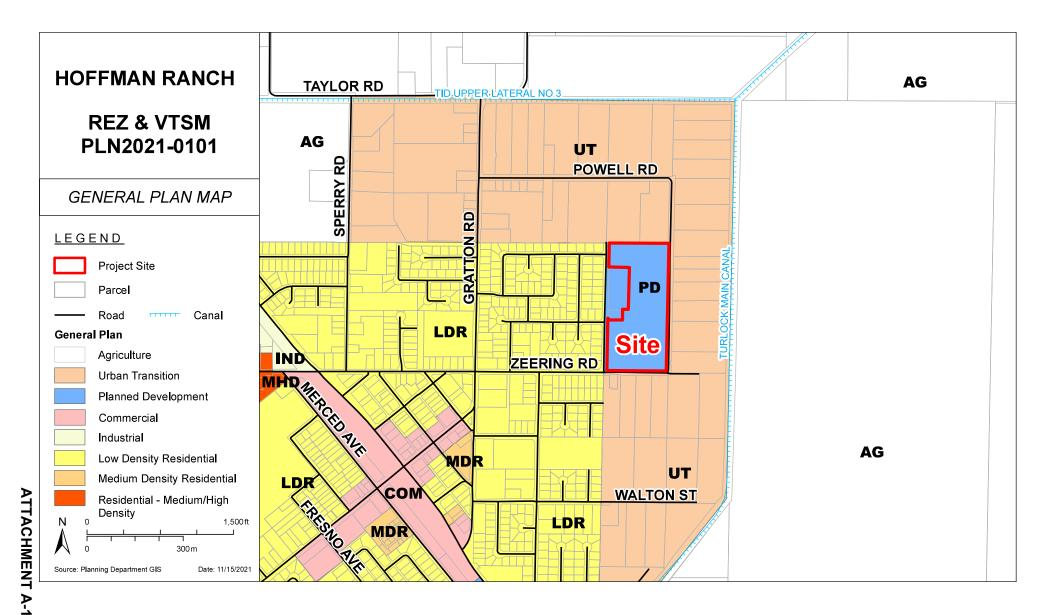
Street Name No. PLN2023-0103 Planning Commission Memo December 7, 2023 Page 3

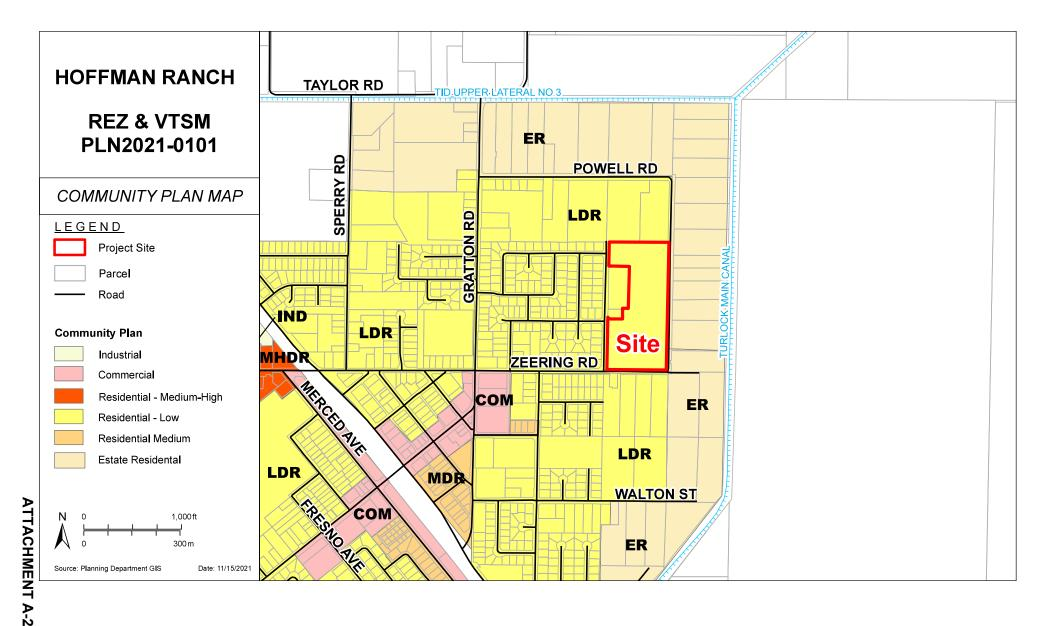
Contact Person: Kristen Anaya, Associate Planner, (209) 525-6330

Attachments:

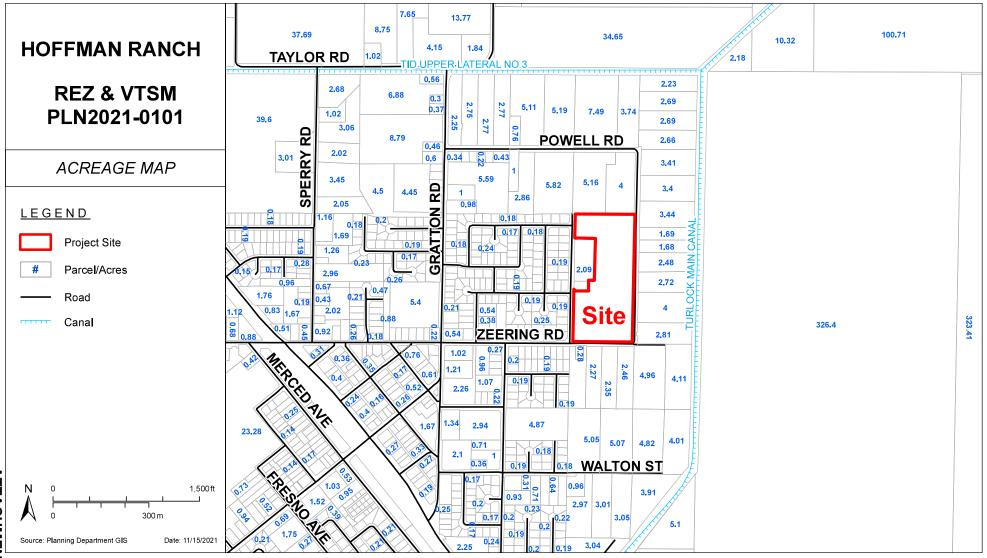
Attachment A –MapsAttachment B –Distribution ListAttachment C –Levine Act Disclosures







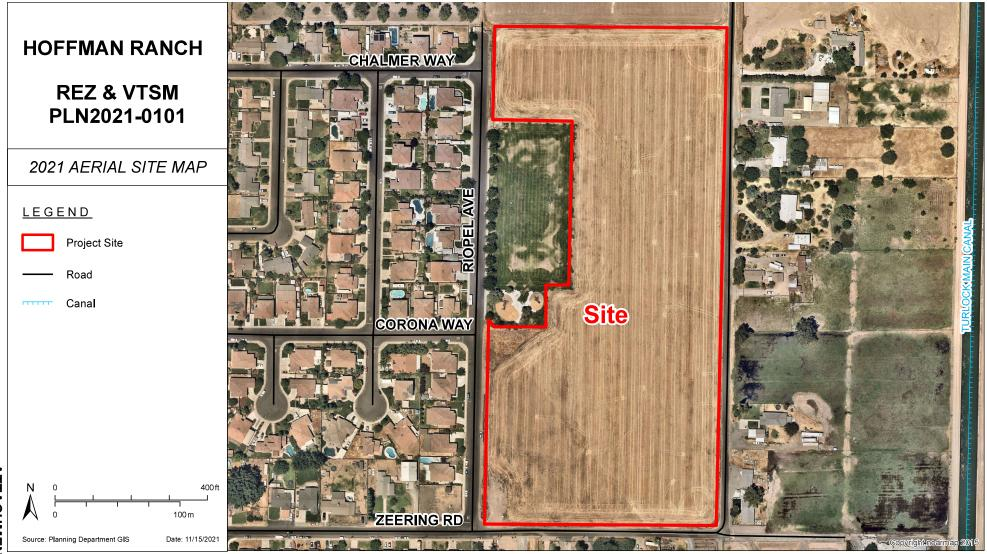


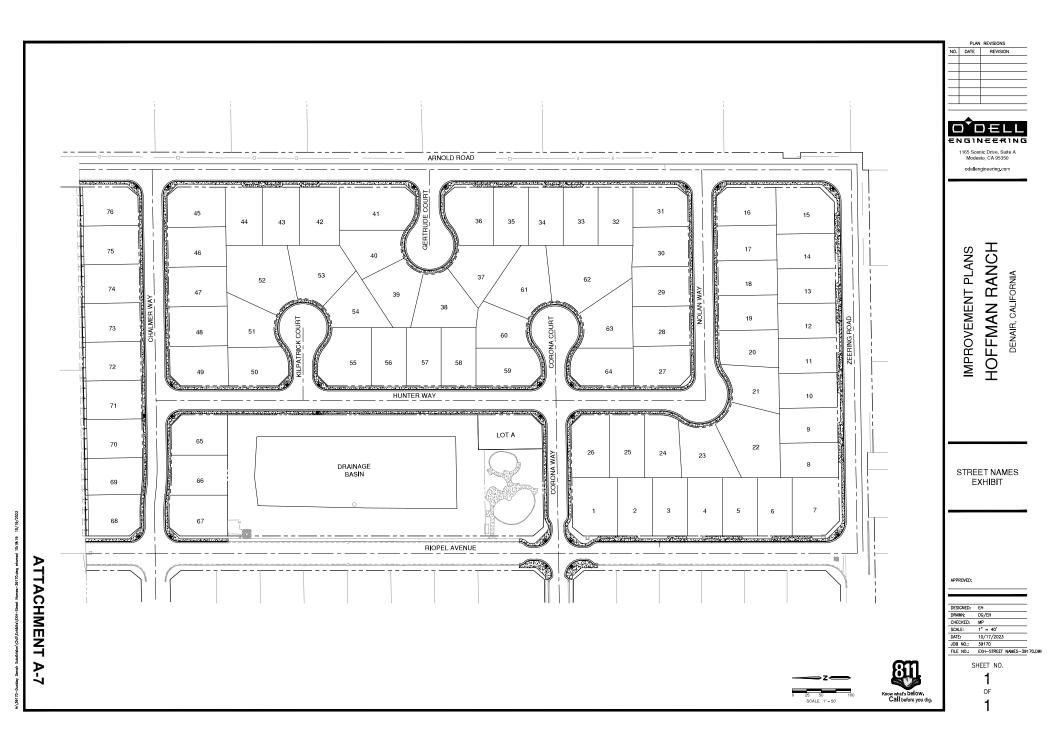


**ATTACHMENT A-4** 



# ATTACHMENT A-5









#### STREET NAME APPLICATION NO. PLN2023-0103 - HOFFMAN RANCH

**Distribution List** 

Х	COMMUNITY SERVICES DIST: DENAIR	
Х	SURROUNDING LAND OWNERS	
Х	SCHOOL DIST 1: DENAIR UNIFIED	
v		

- X | MUNICIPAL ADVISORY COUNCIL: DENAIR

#### COUNTY OF STANISLAUS CAMPAIGN CONTRIBUTION DISCLOSURE FORM FOR THE PLANNING & COMMUNITY DEVELOPMENT DEPARTMENT

Application Number:	PLN2023-0103	
Application Title:	STREET NAME ASSIGNMENT - HOFFMAN RANCH	
Application Address:	4325 ARNOLD ROAD, 4302 RIOPEL AVENUE, DENAIR	
Application APN:	024-022-027	

Was a campaign contribution, regardless of the dollar amount, made to any member of a decision-making body involved in making a determination regarding the above application (i.e. Stanislaus County Board of Supervisors, Planning Commission, Airport Land Use Commission, or Building Code Appeals Board), hereinafter referred to as Member, on or after January 1, 2023, by the applicant, property owner, or, if applicable, any of the applicant's proposed subcontractors or the applicant's agent or lobbyist?

Yes No

If no, please sign and date below.

If yes, please provide the following information:

Applicant's Name:

Contributor or Contributor Firm's Name:

Contributor or Contributor Firm's Address:

Is the Contributor:

The Applicant The Property Owner The Subcontractor The Applicant's Agent/ Lobbyist

Yes	No	
Yes	No	
Yes	No	
Yes	No	

**Note:** Under California law as implemented by the Fair Political Practices Commission, campaign contributions made by the Applicant and the Applicant's agent/lobbyist who is representing the Applicant in this application or solicitation must be aggregated together to determine the total campaign contribution made by the Applicant.

Identify the Member(s) to whom you, the property owner, your subcontractors, and/or agent/lobbyist made campaign contributions on or after January 1, 2023, the name of the contributor, the dates of contribution(s) and dollar amount of the contribution. Each date must include the exact month, day, and year of the contribution.

Name of Member:		
Name of Contributor:		
Date(s) of Contribution(s):		
Amount(s):		

(Please add an additional sheet(s) to identify additional Member(s) to whom you, the property owner, your subconsultants, and/or agent/lobbyist made campaign contributions)

By signing below, I certify that the statements made herein are true and correct. I also agree to disclose to the County any future contributions made to Member(s) by the applicant, property owner, or, if applicable, any of the applicant's proposed subcontractors or the applicant's agent or lobbyist <u>after</u> the date of signing this disclosure form, and within 12 months following the approval, renewal, or extension of the requested license property or entitlement to use.

11/20/2023

Date

Signature of Applicant	
Daniel Dunkley, President	

Redwood Park Properties, Inc. Print Firm Name if applicable

Print Name of Applicant

#### COUNTY OF STANISLAUS CAMPAIGN CONTRIBUTION DISCLOSURE FORM FOR THE PLANNING & COMMUNITY DEVELOPMENT DEPARTMENT

Application Number:	
Application Title:	
Application Address:	
Application APN:	

Was a campaign contribution, regardless of the dollar amount, made to any member of a decision-making body involved in making a determination regarding the above application (i.e. Stanislaus County Board of Supervisors, Planning Commission, Airport Land Use Commission, or Building Code Appeals Board), hereinafter referred to as Member, on or after January 1, 2023, by the applicant, property owner, or, if applicable, any of the applicant's proposed subcontractors or the applicant's agent or lobbyist?

Yes No

If no, please sign and date below.

If yes, please provide the following information:

Applicant's Name:	

Contributor or Contributor Firm's Name:	
-	

Contributor or Contributor Firm's Address:

Is the Contributor:

The Applicant	Yes	No
The Property Owner	Yes	No
The Subcontractor	Yes	No
The Applicant's Agent/ Lobbyist	Yes	_No

**Note:** Under California law as implemented by the Fair Political Practices Commission, campaign contributions made by the Applicant and the Applicant's agent/lobbyist who is representing the Applicant in this application or solicitation must be aggregated together to determine the total campaign contribution made by the Applicant.

Identify the Member(s) to whom you, the property owner, your subcontractors, and/or agent/lobbyist made campaign contributions on or after January 1, 2023, the name of the contributor, the dates of contribution(s) and dollar amount of the contribution. Each date must include the exact month, day, and year of the contribution.

Name of Member:	
Name of Contributor:	
Date(s) of Contribution(s):	
Amount(s):	

(Please add an additional sheet(s) to identify additional Member(s) to whom you, the property owner, your subconsultants, and/or agent/lobbyist made campaign contributions)

By signing below, I certify that the statements made herein are true and correct. I also agree to disclose to the County any future contributions made to Member(s) by the applicant, property owner, or, if applicable, any of the applicant's proposed subcontractors or the applicant's agent or lobbyist <u>after</u> the date of signing this disclosure form, and within 12 months following the approval, renewal, or extension of the requested license, permit, or entitlement to use.

Date

Signature of Applicant

Print Firm Name if applicable

Print Name of Applicant

#### STANISLAUS COUNTY BOARD OF SUPERVISORS, PLANNING COMMISSION, AIRPORT LAND USE COMMISSION, AND BUILDING CODE APPEALS BOARD

### Last updated: March 30, 2023. Updated rosters, available at: https://www.stancounty.com/board/boards-commissions.shtm

#### **Board of Supervisors**

Channee Condit, Chairman, District 5 Mani Grewal, Vice-Chairman, District 4 Buck Condit, District 1 Vito Chiesa, District 2 Terry Withrow, District 3

#### **Planning Commission**

Dale Boucher, District 1 Wayne Pacheco, District 1 Wayne Zipser, District 2 Erika E. Durrer, District 3 Carmen Morad, District 3 & 4 Lars Willerup, District 4 Thomas Maring, District 5 Becky Campo, District 5

#### **Airport Land Use Commission**

Richard Jorgensen, At-Large Dale Boucher, Planning Commission District 1 Wayne Pacheco, Planning Commission District 1 Wayne Zipser, Planning Commission District 2 Erika E. Durrer, Planning Commission District 3 Carmen Morad, Planning Commission District 3 & 4 Lars Willerup, Planning Commission District 4 Thomas Maring, Planning Commission District 5 Becky Campo, Planning Commission District 5

#### **Building Code Appeals Board**

James Shade John H. Utne Robert James Nickerson

### **STREET NAME APP. NO PLN2023-0103**

### HOFFMAN RANCH

Planning Commission January 18, 2024

# **Project Description**

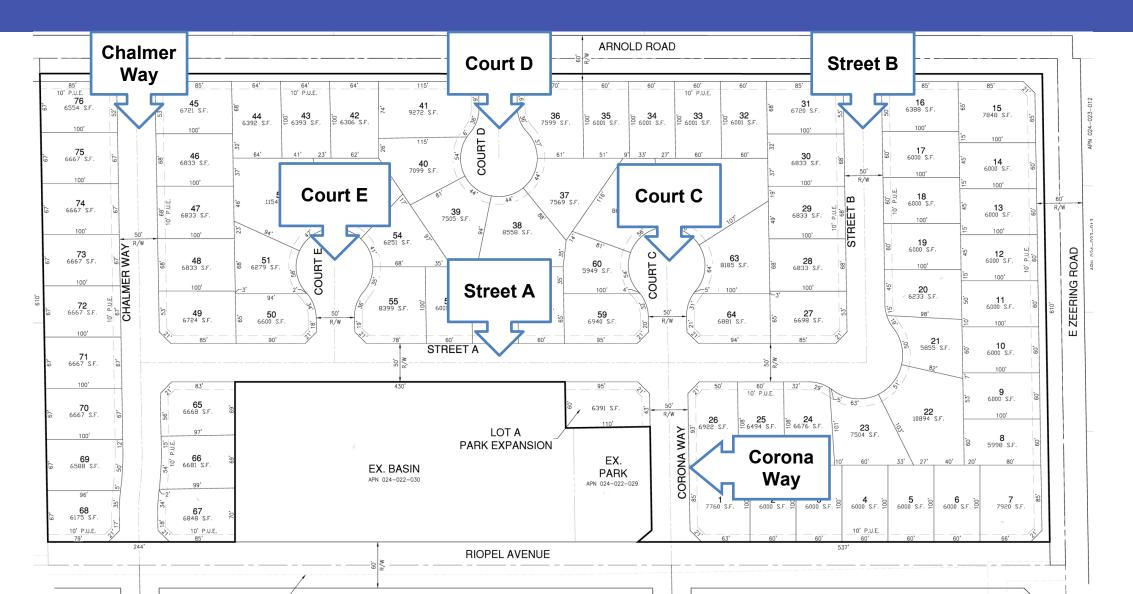
- Request to assign names to the road network of an approved 76 lot residential subdivision on 15.9± acres, in the Planned Development (P-D) (369) zoning district.
- Rezone and Vesting Tentative Map No. PLN2021-0101 Hoffman Ranch approved by the Board of Supervisors on June 6, 2023.
- Continued from December 7, 2023



# Street Naming Process

- The State of California authorizes the County Board of Supervisors, or its designated officer, to name or amend the names of streets.
- On January 21, 1995, the Board of Supervisors designated the Planning Director to name or change street names; after receiving advice from the Planning Commission.

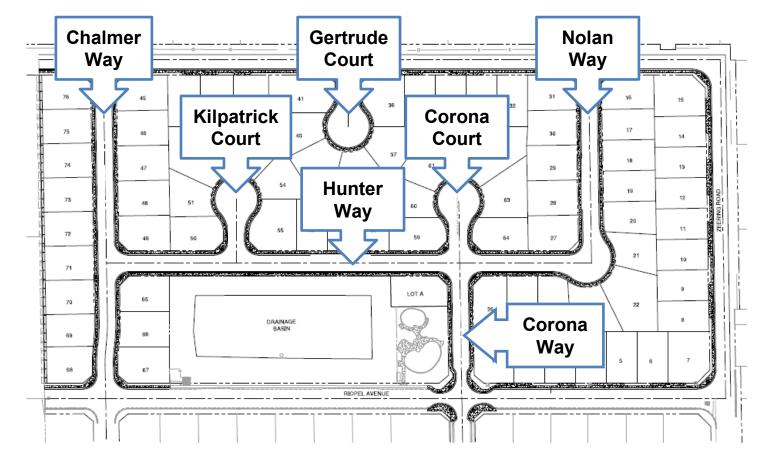
### **Approved Tentative Map**



### **Proposed Street Names**

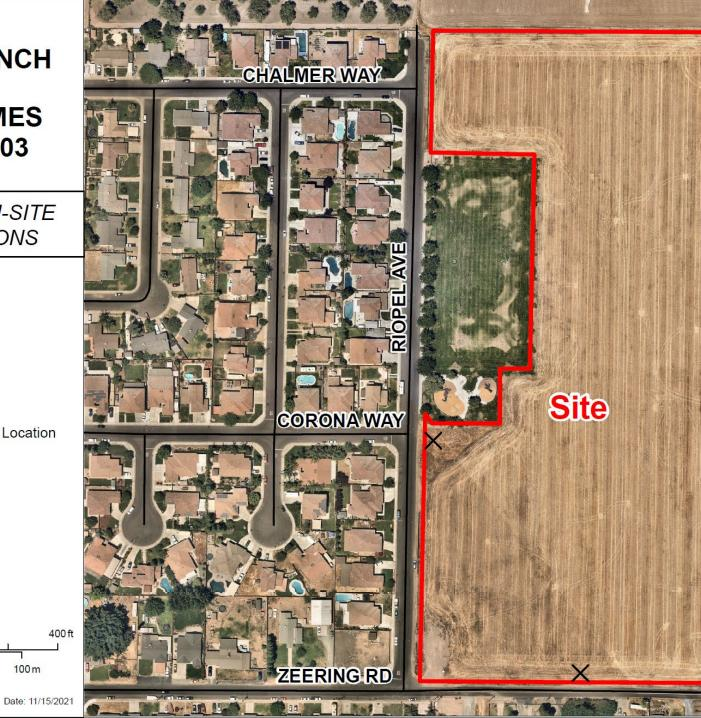
Proposed new street names:

- Corona Court, Gertrude Court, Kilpatrick Court, Hunter Way, Nolan Way
- Referred to Stanislaus Regional 9-1-1 and County Department of Public Works.
  - No concerns identified.
- Names not listed on Planning Department's reserved list.











-Copyright-nearmap 2015

# **Environmental Review**

- Not considered a project under the California Environmental Quality Act (CEQA).
  - No environmental review is necessary for the request.
- A Mitigated Negative Declaration was adopted for REZ & VTM No. PLN2021-0101 – Hoffman Ranch on June 6, 2023.

# Actions and Decisions

- Advise the Planning Director on the naming of the four new streets.
  - The Planning Director will make the final decision to approve or deny the proposed street names.
    - If no objections identified by the Planning Commissioners or public, the intent of the Director is to approve the new street names as proposed.



### **HOFFMAN RANCH**

### STREET NAMES PLN2022-0103

2021 AERIAL SITE MAP

LEGEND



Proposed Names:

- Kilpatrick Court
- Gertrude Court
- Corona Court
- Nolan Way
- Hunter Way

#### Extend Existing Named Roads:

- Chalmer Way
- Corona Way







