

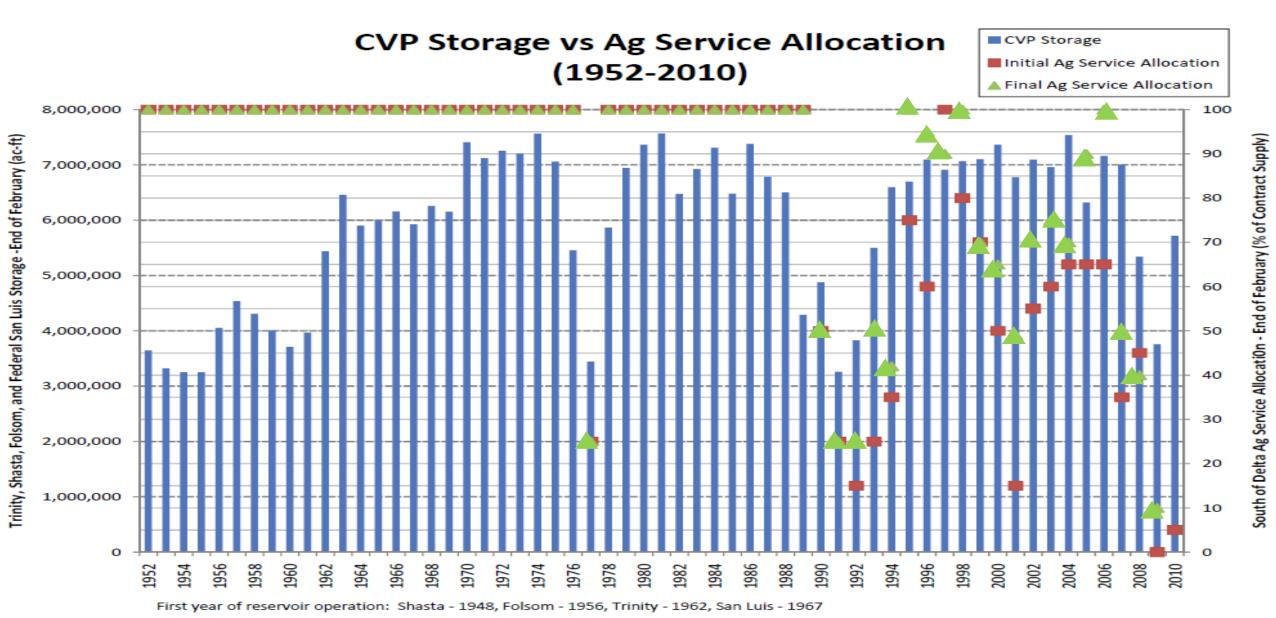
Stanislaus County Water Advisory Committee

Del Puerto Canyon RESERVOIR

Chris White, Central California Irrigation District



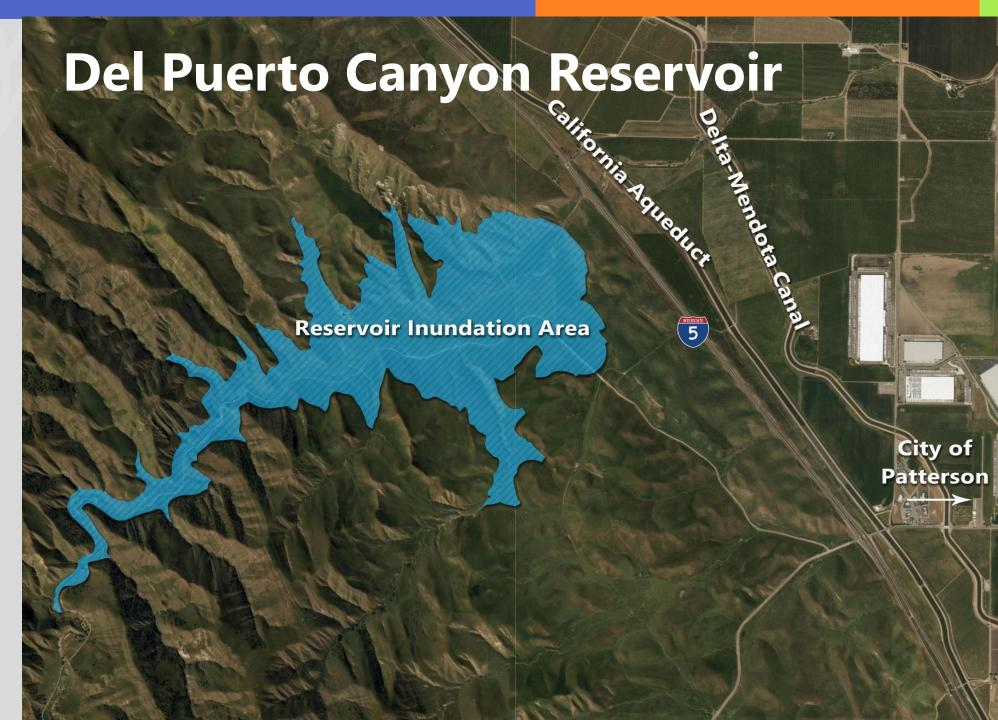
The Decline of Supply Reliability



Why Del Puerto Canyon Reservoir?

Provide Locally-Owned and Controlled South of Delta Water Storage



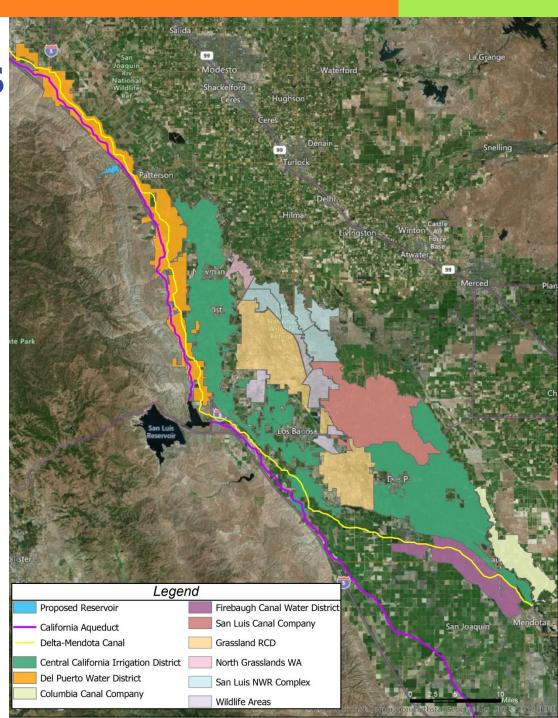




Benefits to Stanislaus & Adjacent Counties

- Water Supply
 - Agriculture
 - Groundwater Management
- Environmental
 - Wildlife Refuges
 - Del Puerto Creek Downstream of I-5
- Recreation
- Regional Economy





Del Puerto Canyon Reservoir

- Up to 85,000 AFY storage
- 55,000 to 60,000 AFY yield
- Approximately 300 CFS of Put/Take capacity
- 200 foot high earth fill dam
- Connection to Delta-Mendota Canal





Our Biggest Challenge - Schedule

 WINN funding opportunity dictates completion of EIS and issuance of Record of Decision before end of 2020

2019 2020 Dam Operations Studies Preliminary Dam Design Pre-Design of Conveyance Facilities Dam "Feasibility Study" Utility/Road Relocation Coordination CEQA/NEPA Compliance Permitting Funding Record of Decision



Other Challenges

- Relocation of Major Utilities
 - Power transmission
 - Gas & petroleum transmission
 - Communications
- Relocation of Del Puerto Canyon Road
- Coordination with Multiple Agencies
 - Local
 - County
 - State
 - Federal



Questions?



