# Stanislaus County Water Advisory Committee

# SGMA Update

March 29, 2017

Sustainable Groundwater Management Act (SGMA)

Effective January 2015

 Provides a framework for sustainable management of groundwater supplies by local agencies  SGMA Implementation
Formation of Groundwater Sustainability Agencies (GSA) by June 30, 2017

GSA coverage must be Basin-wide
One or more (coordination)
No Gaps or Overlaps

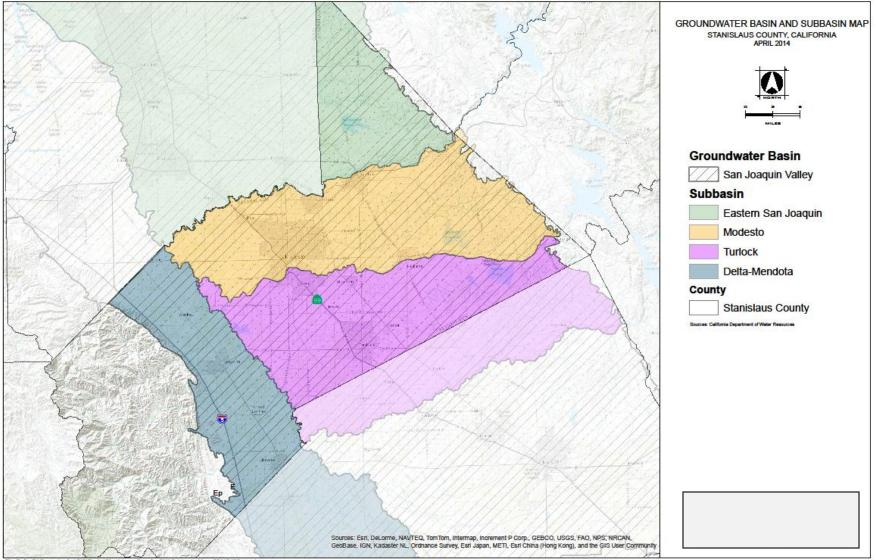
# **GSA Responsibilities**

 GSAs must prepare and implement Groundwater Sustainability Plans (GSPs)

50 Year Planning Horizon with 20 Year Implementation Period

Deadlines: January 31, 2020 January 31, 2022

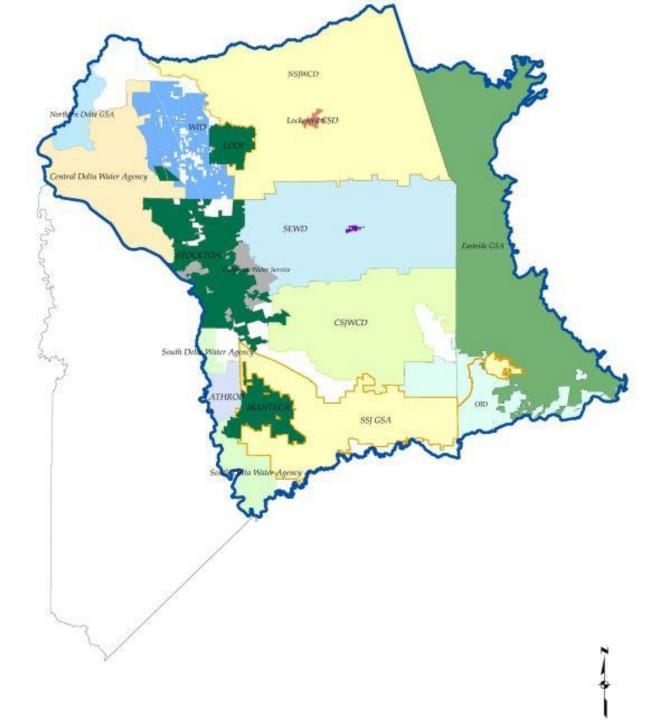


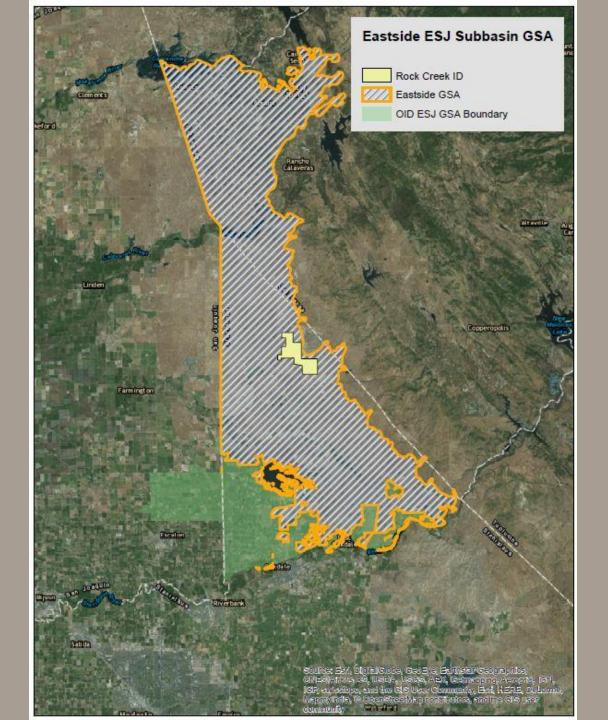


File Path: E:\Groundwater\GIS\Tasks\Stanislaus\_County\_GW Subbasin Map\_20140425\_.mxd

FIGURE

Eastern San Joaquin Groundwater Basin

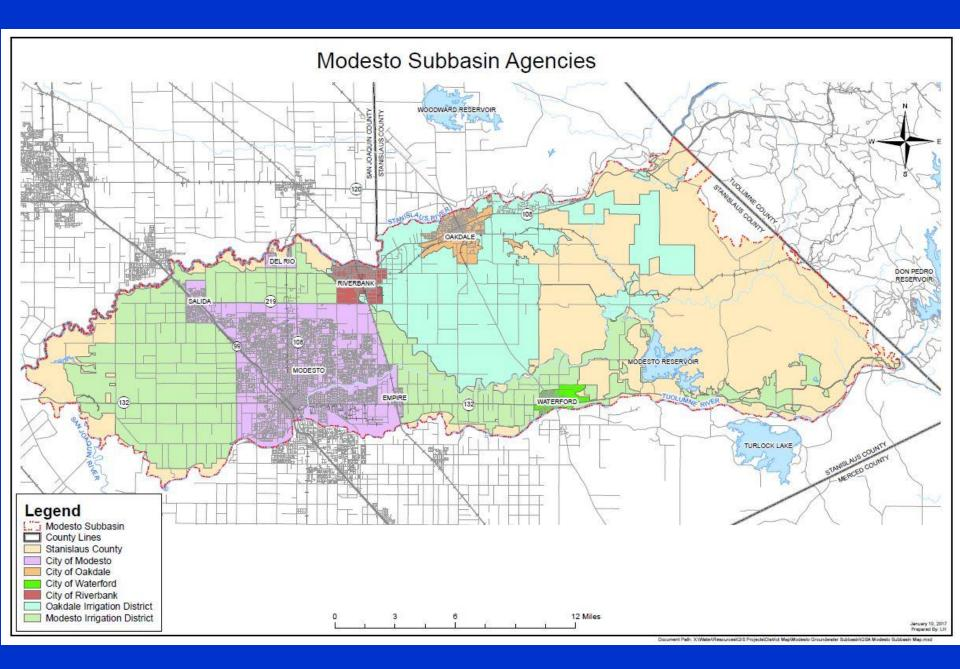




## Eastside San Joaquin GSA

Calaveras County WD Stanislaus County Rock Creek WD

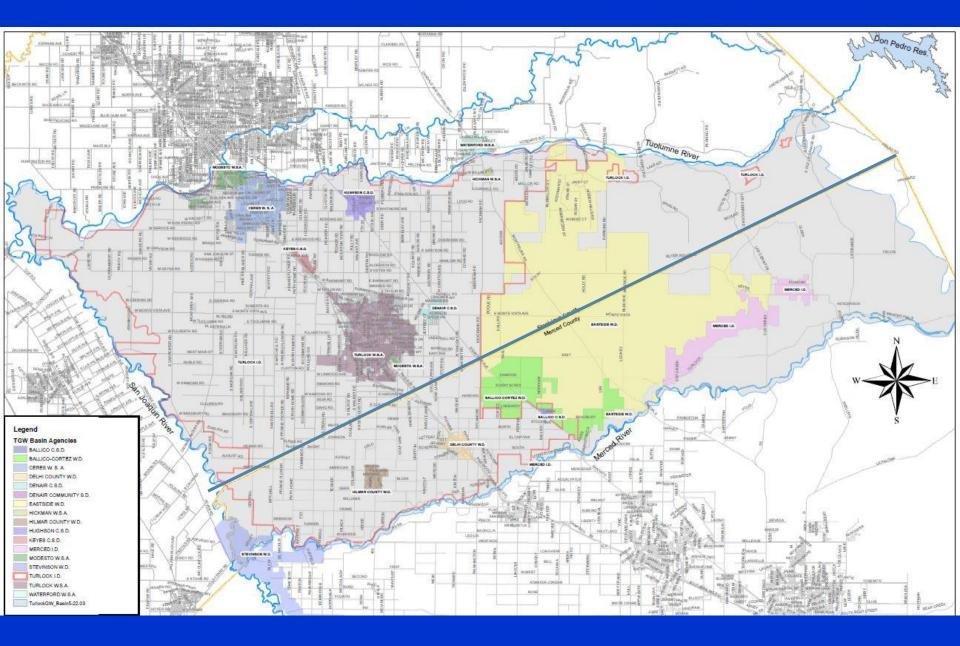
# **Modesto Groundwater Basin**

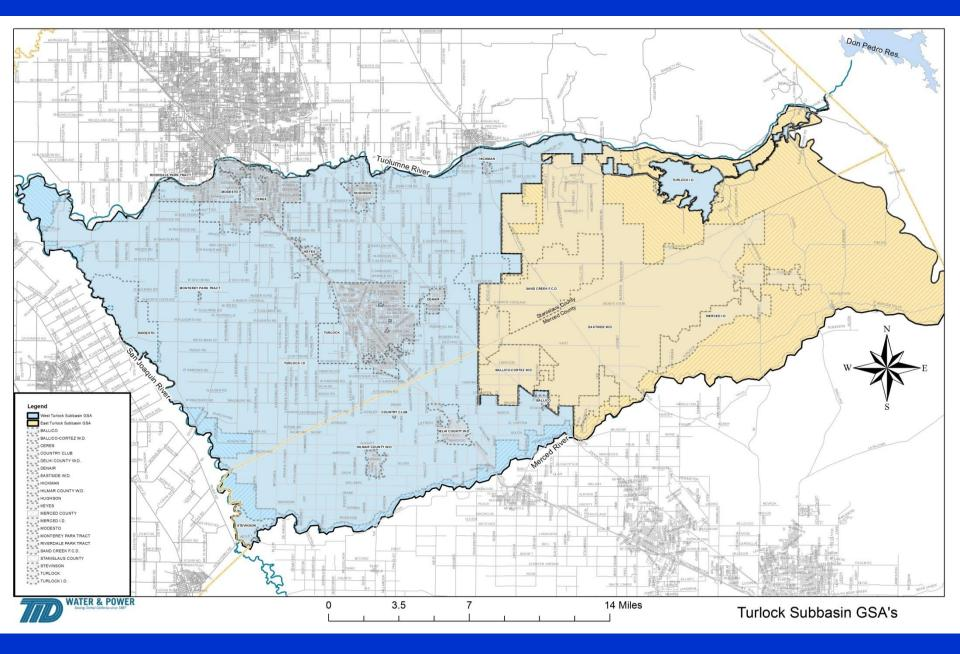


Stanislaus & Tuolumne Rivers Groundwater Basin Association GSA

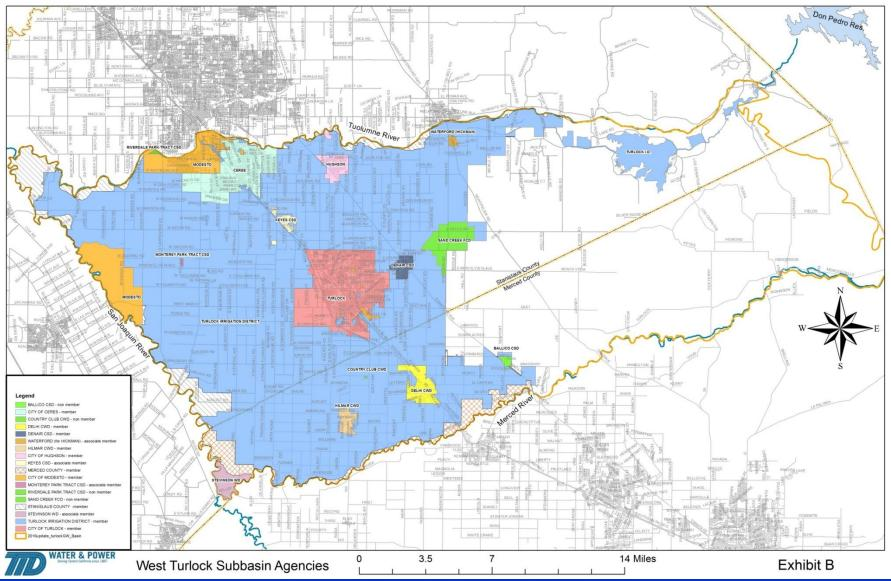
City of Modesto City of Oakdale City of Riverbank City of Waterford Oakdale ID Modesto ID Stanislaus County

# **Turlock Groundwater Basin**





#### West Turlock Subbasin GSA

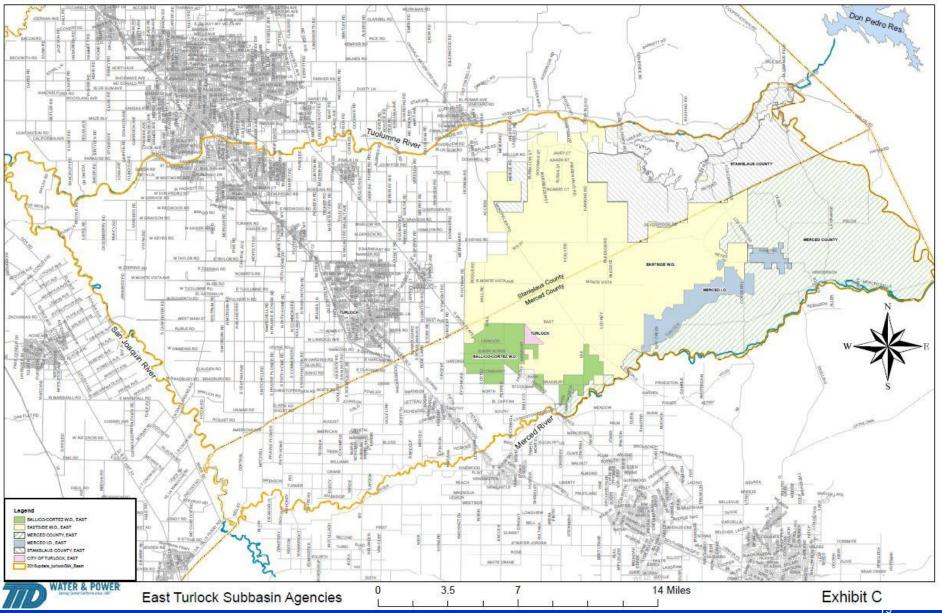


# West Turlock Subbasin GSA

 City of Ceres City of Hughson City of Waterford Keyes CSD Delhi CWD Stevinson WD Stanislaus County

City of Turlock City of Modesto Denair CSD Monterey Park CSD Hilmar CWD **Turlock ID** Merced County

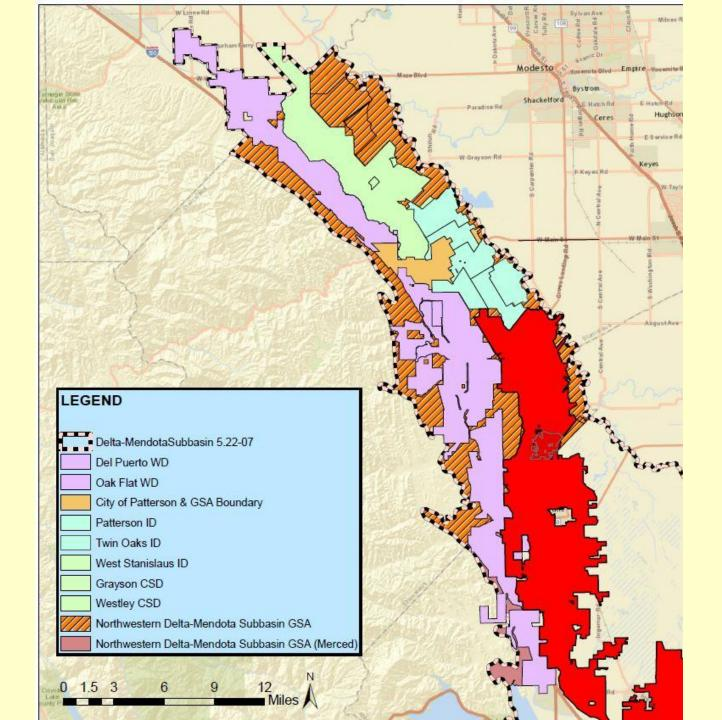
### East Turlock Subbasin GSA



# East Turlock Subbasin GSA

- Eastside WD
- Ballico-Cortez WD
- Merced Irrigation District
- City of Turlock
- Merced County
- Stanislaus County

# Delta-Mendota Groundwater Basin



# Northwestern Delta-Mendota Subbasin GSA

Stanislaus County Merced County

### Stanislaus County "Default" Coverage

"White" areas El Soyo WD Blewett MWC Whitelakes MWC Crows Landing CSD Eastin WD China Island WR Stevinson WD

# QUESTIONS & DISCUSSION