## **Stanislaus County**





# Capital Improvement Plan Fiscal Year 2007-2008

### **FINAL**

**BOARD OF SUPERVISORS** 

Thomas Mayfield, Chairman William O'Brien Jeff Grover Dick Monteith Jim DeMartini

Submitted by Chief Executive Officer Richard W. Robinson



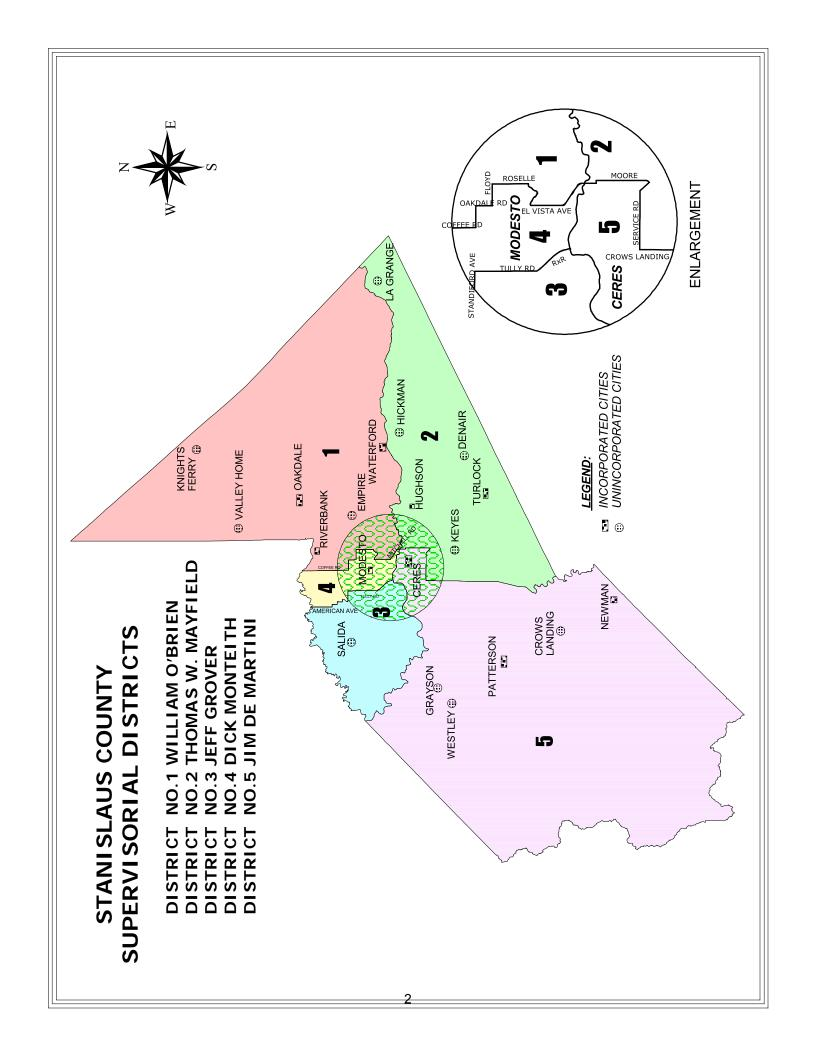
## **Board of Supervisors**





Back row from left to right: Supervisor Dick Monteith, District 4; Supervisor William O'Brien, District 1; and Supervisor Jeff Grover, District 3.

Front row from left to right: Supervisor Jim DeMartini, District 5; and Supervisor Thomas W. Mayfield, District 2.





1010 10<sup>th</sup> Street, Suite 3400, Modesto, CA 95354

Phone: 209.525.6330 Fax: 209.525.5911

#### CHIEF EXECUTIVE OFFICE

1 2008 MAR 26 P 1: 43

March 26, 2008

TO:

Stanislaus County Board of Supervisors

CC:

Richard Robinson, Chief Executive Officer

Patty Hill Thomas, Chief Operating Officer

FROM:

Department of Planning and Community Development

SUBJECT:

**CAPITAL IMPROVEMENT PLAN, FY 2007-2008** 

STANISLAUS COUNTY PLANNING COMMISSION DETERMINATION OF

CONFORMANCE WITH THE GENERAL PLAN

On February 21, 2008, the Stanislaus County Planning Commission considered the consistency of the Stanislaus County Preliminary Capital Improvement Plan for Fiscal Year 2007-2008 with the Stanislaus County General Plan.

#### The Commission:

- 1. Found that the proposed activities, projects, and acquisitions as described in the Capital Improvement Plan under the categories identified as "Approved/Funded", "Pending Implementation", "Future Project Master Planned", and "Future Project-Pending Analysis" are consistent with various goals, policies and implementation measures as defined in the General Plan, and therefore are in conformance with the General Plan as a whole;
- 2. Found that acquisitions of all equipment, easements, properties, or rights-of-way necessary for implementation of the projects identified in the CIP would, by the direct relationship to the projects as described, were also considered to be consistent with the General Plan; and
- 3. Directed staff to forward the analysis report and Commission findings to the Stanislaus County Board of Supervisors.

Pursuant to those directions, attached for your use is a copy of the General Plan Consistency Analysis compiled by the Department of Planning and Community Development dated February 2008.

Please call Kirk Ford at 525-6330 if you have any questions.



#### Stanislaus County Final Capital Improvement Plan Fiscal Year 2007-2008

#### INTRODUCTION AND SUMMARY

#### INTRODUCTION

The County's Final Capital Improvement Plan for Fiscal Year 2007-2008 identifies 304 capital improvement projects over the next twenty (20) years. County department heads and CEO staff have collected and updated relevant information pertaining to the capital improvement needs of the County. Those needs total \$1,468,582,617 in estimated total project costs, with \$1,048,681,995 being the portion of the estimated project costs that would be the responsibility of Stanislaus County. A number of projects include funding from partner agencies other than Stanislaus County.

This document provides a listing of the Final Capital Improvement Plan projects for Fiscal Year 2007-2008, and is presented to the Board of Supervisors for final approval. The preliminary Capital Improvement Plan was presented to the Board of Supervisors for their consideration on December 4, 2007. Pursuant to California Government Code §65401, it was subsequently presented to the Planning Department for evaluation relative to consistency with the County's General Plan in accordance with the California Environmental Quality Act (CEQA). On February 21, 2008, the Planning Department presented the CIP to the Planning Commission for their consideration. The Planning Commission found the County Capital Improvement Plan consistent with the General Plan and recommended approval to the Board of Supervisors.

Based on budgetary issues, space needs, community expectations and general direction from the Board, capital project priorities include:

- Animal Shelter
- ◆ Empire Pool
- Coroner's Facility
- Public Safety Center Master Plan
- ◆ 12<sup>th</sup> Street Building 5<sup>th</sup> Floor Build-Out
- County Roads
- Law Enforcement Area Command Facilities
- Library Strategic Master Plan

Board adoption of a Capital Improvement Plan does not provide approval or funding for individual projects in the CIP. Each defined project requires its own implementation and financing plan, environmental impact findings and subsequent approval by the County Board of Supervisors.

Pursuant to California Government Code §65401, a County's Capital Improvement Program must be submitted to the County Planning Commission for review in order to determine "conformity with the adopted General Plan or part thereof." In Stanislaus County, the Department of Planning and Community Development and County Counsel typically prepare a summary report to the Planning Commission which then will make findings as to the consistency

of the CIP with the various General Plan elements and policies. These findings will then be forwarded to the Board of Supervisors prior to final adoption of the CIP.

#### **Definition of the Capital Improvement Plan**

The Final Capital Improvement Plan (CIP) provides a forecast of capital improvement needs for Stanislaus County over then next twenty (20) years. The Final CIP is a listing of project needs that have been identified generally requiring a one-time investment of public funds for acquisition, replacement or development of new equipment or facilities exceeding one hundred thousand dollars (\$100,000) in value. This final listing of projects is provided to the Board of Supervisors for approval and, based on the Board's direction, provides a guideline for the prioritization and budgeting for project initiatives in accordance with the Board's priorities.

The Board of Supervisors approved the Capital Improvement Plan for Fiscal Year 2006-2007 on June 26, 2007. Since that time, new projects have been requested and some of the projects adopted by the Board of Supervisors have been modified by estimated cost, implementation schedule, funding source and/or a change in priority. Those projects that have been completed have been removed from the list. Also, changing priorities and lack of funding opportunities have resulted in the removal of some previously planned projects.

The Capital Improvement Plan serves multiple purposes and numerous users. Perhaps the single most important purpose is to outline the County's planned capital project needs in priority order. However, the plan also serves:

- As a capital expenditure forecasting tool for the purpose of anticipating long-term major capital costs over the next twenty (20) years;
- As a listing of projects eligible for funding with Public Facilities Fees, or Growth Impact Fees, pursuant to Stanislaus County Code Chapter 23, Section 23.05;
- As a guide for the Board's evaluation of project priorities; and
- As a verification that the long-range planning is consistent with the priorities of the Board of Supervisors.

This Final CIP is a dynamic planning document. Funding and other unique circumstances and opportunities may advance or delay any specific project's implementation. As a result, the projects requested in this plan are reviewed on an on-going basis and their status is updated depending on Board of Supervisors direction and approval. Project information is updated as more accurate information is obtained. Projects that were listed in the last published Final Capital Improvement Plan (for Fiscal Year 2006-2007) have been "carried over" into this project listing and updated. A summary of the requested changes to this plan for this document are provided later in this section of the report.

Inclusion of requested projects in the Final CIP is critical to Stanislaus County's ability to forecast scheduling and funding requirements for future capital projects. However, inclusion of a project in the Final Capital Improvement Plan does not provide specific approval by the Board of Supervisors of a project's priority, plan, schedule, or funding.

#### The Collection and Use of Public Facility Fees

As a result of the significant impacts from new development, the State Legislature passed AB 1600, which set the rules for the imposition and administration of development impact fees. The law, which became effective in January 1989, requires local government to establish a nexus between the amount new development and the facilities required. The County and all nine cities in the County collect Public Facility Fees in order to mitigate the impact from new development. Revenue from public facility fee collection is allocated to those Capital Projects that are needed to accommodate population and employment growth. The requirements for new facilities, equipment, vehicles, and roads are based on population and employment growth projected within Stanislaus County. Public Facility Fees cannot be more than the cost of the public facility needed to mitigate growth impacts and can only be used for intended purposes. The determination of the quantity of the above listed items to serve the forecasted population growth requires the adoption of standards. These standards establish the level of service for existing and future County infrastructure. Standards are stated in terms of space, services and/or use per capita. A per unit of cost is also used to calculate a correct public facility fee amount. New development cannot be held responsible for a higher standard than exists for the current population.

#### **Definition of a Capital Project**

A capital project is a one-time expense attributed to acquisition, remodel, construction, demolition, or improvement of real property. Examples of capital projects may include: new construction of buildings, roads, bridges and infrastructure, land acquisition, renovation or remodeling, and site development costs. Generally, to be included in the CIP, a project will have a cost exceeding \$100,000<sup>1</sup>. Acquisition of vehicles, technology improvements, and equipment expenditures may be included as well. Also included in the Final CIP are requests for significant County contributions to projects of other agencies.

Routine maintenance and other recurring efforts are not capital projects. Painting, patching, pavement repairs, installation of new floorings, lighting, fences, and wiring are considered to be maintenance efforts, unless these tasks are associated with the renovation of a facility for a new use. However, requests for annual funding allocation is included in the CIP for specific deferred maintenance items and recurring, large cost road maintenance programs.

A project's actual implementation date may vary depending on the availability of funding and subsequent Board approval. Stanislaus County frequently applies for grant funding for projects that may otherwise be deferred because of insufficient funding. If a grant (or other funding) becomes available for a specific project application, the project may be accelerated and may be implemented sooner than the adopted schedule in the Final CIP indicates.

#### **Project Categorization**

Projects in the Final Capital Improvement Plan are divided into one of four categories:

A) "Approved/Funded" Projects – Includes those requested projects that have either been approved by the Board or for which funding sources have been budgeted.

<sup>&</sup>lt;sup>1</sup> The dollar threshold for qualifying "capital improvement projects" was increased by State law on January 1, 2003 from \$75,000 to \$100,000. Stanislaus County policy continues to recognize a threshold of \$75,000 to define a capital improvement. To make this Final Capital Improvement Plan listing more useful as a planning tool, several projects under this threshold have been included for informational purposes.

- B) **Projects "Pending Implementation"** Includes those requested projects that were either included in the 2006-2007 Final Capital Improvement Plan or have been discussed with, but not necessarily approved by, the Board of Supervisors and identified as a high priority need. These projects may be pending further review and approval by the Board and/or complete identification of funding.
- C) "Future Project Master Planned" Includes those projects that were adopted within a Board-approved master plan, but for which full funding has not been identified and further specific review of the project has not been completed.
- D) "Future Project Pending Analysis" Includes proposed projects awaiting further Board direction, further business case justification, or identification of potential funding sources.

Generally, those projects which have been specifically reviewed and approved by the Board of Supervisors, and for which funding has been approved, are those projects which are most likely to be implemented within the next one-to-two years. Larger projects, including major roads and building projects, may extend over several years as planning, design, environmental review and construction are completed. Every effort is made to include "whole" projects in this plan; although some projects may require phased implementation.

#### **Upgrading a Project's Prioritization by Category**

Several factors are considered in the recommended categorization of projects (including the Board's priorities). These factors are used to assess the potential for successful completion of the project and the relative importance of the project based on the priorities of the Board of Supervisors. The following questions for each project should be answered:

#### **Appropriation of Funds**

- Has total funding for the project been identified?
- Has funding for the project been reviewed and approved by the Board of Supervisors?
- Are General Funds required for this project?
- ♦ Is this project eligible for full or partial use of Public Facilities Fees (PFF) or "Growth Impact Fee" funding?
- Is this project's funding subject to award of grant or other private funds that have not yet been received?
- Are there specific "funding opportunities" for this project that influence the implementation schedule or cost?

#### **Project Need and Review**

- Is this project identified as part of a more comprehensive needs assessment or master plan that has been approved by the Board of Supervisors?
- Has the Board of Supervisors considered other justification for the need of this project?

- Does this project require environmental review, and has such review been completed?
- Is this project currently underway? Does this project require completion of another project effort; or, conversely, does another project require completion of this effort?

The Final CIP includes the estimated investment cost for development of conceptual projects, but does not address the on-going operational (including staffing) and maintenance cost associated with the project. Resolution of these issues advances a project within the CIP timeline. Inclusion of a project in the Final CIP does not in and of itself constitute final project approval. Each project, or grouping of projects (like road projects), require a specific implementation and financing plan, possible CEQA review, and separate Board of Supervisors' approval. Projects listed in Category D – "Future Project – Pending Analysis", are frequently new requests for which a needs assessment or feasibility study will be conducted or for which financing has not yet been identified. Within each category, requested projects have been grouped by Board of Supervisors' priority goals.

A summary of requested projects included in Fiscal Year 2007-2008 Final Capital Improvement Plan is provided beginning on the next page.

#### **Priorities of the Board of Supervisors**

On April 5, 2005, the Stanislaus County Board of Supervisors adopted new priorities to provide direction for Stanislaus County. Departments were assigned to a specific Board priority and "priority teams" are responsible for the success of each of the priorities. The Board's priorities are reflected in the organization of the County budget and, also, in the Final CIP.

The specific Board priority underlying the need for each project is part of this report. In previous years, the Final CIP identified projects by budget category; i.e., Fiscal/General Services; Human Services; Public Protection and Public Resources. In this document, requested Final CIP projects are cross-referenced by CIP Category (defined in the next section) and by Board priority.

The seven Board of Supervisors' priorities are:

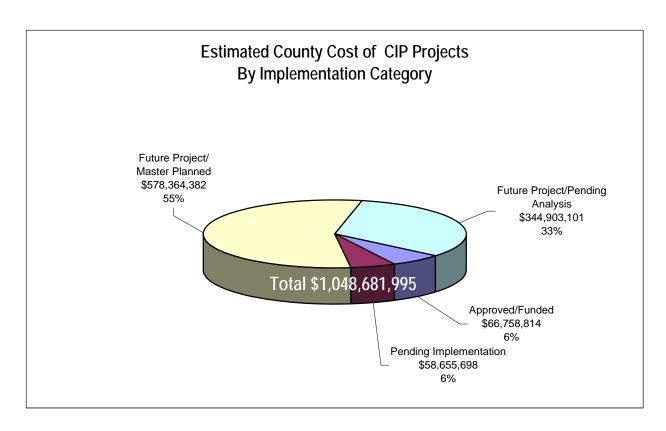
A safe community
A healthy community
A strong local economy
Effective partnerships

A strong agricultural economy/heritage A well-planned infrastructure system Efficient delivery of public services

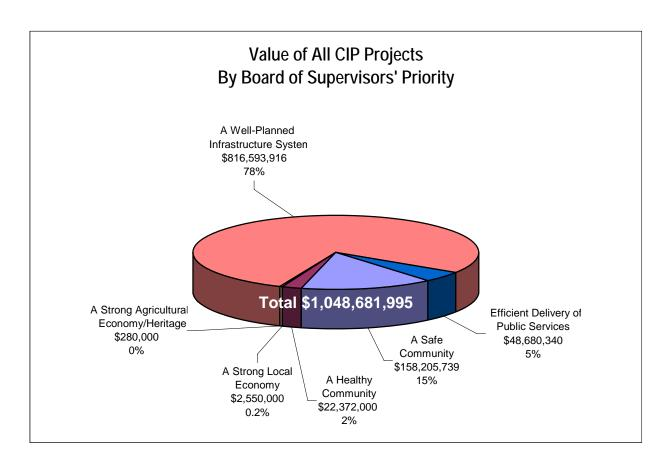
#### Summary of the Requested Final CIP for 2007-2008

The Final CIP compiled in 2007 contains a total of 304 projects. The estimated total capital cost for the 304 projects is approximately \$1.468 billion. The County's cost of this total is \$1.049 million or 71.4%. The Final CIP is presented in four distinct funding categories and also by the seven priority categories adopted by the Board of Supervisors.

Of the total requested projects, 13.2% are within the "Approved/Funded" category. Projects pending implementation represent 24.7% of the total project list. Approximately 42.4% of the total project list is included within a Board of Supervisors' approved master plan. The balance of the project list (19.7%) is future requested projects pending additional analysis.



The list of projects can also be reviewed in terms of the priorities established by the Board of Supervisors. Each project is assigned to a Board priority based on the "lead department." Each County department is assigned to a "priority team" responsible for implementation of the seven Board priorities. Each Capital Improvement Plan project is assigned to a "lead department" that is responsible for implementation of the project. Approximately 78% of the County's project cost and 234 projects are included under the Board priority of "A well-planned infrastructure system." The Board's priority of "A safe community" contains a total of 21 requested Final CIP Projects or 15% of the total County project list cost. The Board's priority of "A healthy community" contains 16 requested Final CIP Projects or 2.13% of the total County project list cost. The remaining 33 projects in the Final CIP are spread among the other Board priorities as follows: "A strong local economy" (5), "A strong agricultural economy/heritage (1), and "Efficient delivery of public services" (27).



It would appear that the requested CIP projects are overwhelmingly geared toward achieving the priority of "A well-planned infrastructure system." In reality, this priority includes all of the Public Works projects and planned expenditures for roads and traffic improvements – a total of \$816,593,916 or 77.87% of the entire Final CIP estimated County cost. Most of these projects, along with Transit projects, are funded by County Road funds, or dedicated State or Federal funds. The remaining funds are split between the remaining Board priorities. No requested projects have been listed under the "Effective partnership" priority. However, many of Stanislaus County's projects also achieve that goal, as noted in the "other stakeholders" section of the detailed project descriptions. Most of the projects in this listing implement multiple Board priorities. For example, the Gallo Center for the Arts project is an extremely creative publicprivate partnership involving community fund raising, a private operator, County land and buildings, shared parking facilities, coordination and cooperation with the downtown Modesto business community, and enhancing the local and regional economy. Other projects such as the 12th Street Office Building and Parking Structure, the Waterford City-County Partnership and many others further achieve these objectives.

	Number of	Est. Total	Est. Total
County Department	Projects	Project Cost	County Cost
Animal Services	1	\$10,000,000	\$4,830,000
Area Agency on Aging	1	200,000	200,000
Behavioral Health and Recovery Services	4	16,500,000	16,500,000
Chief Executive Office/Capital Projects	4	29,300,000	23,900,000
Chief Executive Office/Economic Development	2	1,500,000	600,000
Chief Executive Office/Office of Emergency Services	1	120,000	120,000
Chief Executive Office/Public Information	4	7,021,234	4,005,569
Child Support Services	1	200,000	200,000
Clerk-Recorder	2	13,000,000	10,000,000
Community Services Agency	6	6,258,000	2,337,000
Cooperative Extension	1	280,000	280,000
Environmental Resources/Landfill	12	27,805,000	27,805,000
General Services Agency	2	650,000	650,000
General Services Agency/Building Maintenance	10	10,659,106	10,659,106
Health Services Agency	4	3,135,000	3,135,000
Library	3	1,950,000	1,950,000
Parks and Recreation	20	42,610,000	33,155,000
Planning/Community Development	3	78,300,000	76,300,000
Probation	3	14,183,170	14,183,170
Public Works/Roads and Traffic	183	1,032,089,107	664,998,916
Public Works/Transit	21	21,455,000	15,156,234
Redevelopment Agency	1	4,200,000	0
Sheriff	13	145,617,000	136,167,000
Stanislaus Regional 911	1	50,000	50,000
Strategic Business Technology	1	1,500,000	1,500,000
TOTAL	304	\$1,468,582,617	\$1,048,681,995

#### Summary of Changes from Capital Improvement Plan for Fiscal Year 2006-2007

Several substantial changes were incorporated into the Final Capital Improvement Plan (CIP), for Fiscal Year 2007-2008. Like the previously adopted CIP, projects were classified by the seven priorities established by the Board of Supervisors. This categorization ensures the alignment of the County's long-range capital planning to the vision, goals and priorities established by the Board.

A significant majority (nearly 80%) of the projects contained in the CIP are classified within the Board priority of "A well-planned infrastructure system." These are mostly road improvement and traffic projects previously re-assessed by the Department of Public Works with respect to funding priorities, State and Federal funding availability and the estimated cost and timing. A comprehensive list of road maintenance projects are also included consistent with the Department's new focus. The balance of the projects in "A well-planned infrastructure system" are comprised of transit, parks and recreation, and environmental resources (including the County landfills) projects.

Future projects contained in the CIP include likes of the Empire Sewer, Storm Drain and Sidewalk Improvement Project, the Behavioral Health and Recovery Services New Administrative Office, Healthy Community Center in Turlock, the Waterford Partnership City-County Facility, the Relocation of Services from County Center II, and Public Safety Center Capacity Expansion.

Sixty-three (63) new projects were included in the Final Capital Improvement Plan for Fiscal Year 2007-2008. They include, but are not limited to the:

- Implementation of the Integrated County Justice Information System;
- ◆ Implementation of the Countywide Voice-Over-Internet Protocol System;
- ◆ Design and construction of the Fink Road Landfill Interior Expansion, Ash Cell 4, and Municipal Solid Waste Cell 5;
- ◆ Implementation of the Integrated Public Safety System Computer Assisted Dispatch;
- Construction of the Geer Road Solid Waste Transfer Station;
- ◆ Improvement and/or expansion of law enforcement facilities (Riverbank Joint City-County, high-tech crimes, firearms range, and emergency vehicle operations driving course);
- Improvements to Heron Point at Woodward Reservoir Regional Park;
- ♦ Series of road improvement projects for 2008-2009 and 2009-2010 (County Overlay, Rubberized Chip Seal, Conventional Chip Overlay, Road Resurfacing);
- ◆ Expansion of Clerk-Recorder/Elections Office;
- Improvements to Claribel Road (McHenry Avenue to Oakdale Road and Coffee Road Traffic Signals);
- Implementation of the Morgan Road Operations Yard Facility Master Plan;
- Construction of the North County Transportation Corridor;
- ♦ Improvements to Parklawn Park in the South Modesto area; and
- ♦ Construction of Multi-Modal Transfer Facility and purchase of three 40-foot buses for Stanislaus Regional Transit.

Twenty-two (22) projects have been completed and were removed from the CIP, including, but not limited to the:

- Construction of the Gallo Center for the Arts;
- ◆ Construction of the 12<sup>th</sup> Steet Office Building and Parking Garage;
- Development of the Salida Community Master Plan;
- Sewer Improvements to Robertson Road Sewer Improvements:
- ◆ Construction of Keyes Storm Drain System Phase I:
- Upgrade /Replace of Existing Computer-Aided Dispatch System;
- Installation of Traffic Signals (Geer Road at Hatch Road and State Route 132 and Albers Road);
- Widening of Sperry Avenue from Baldwin Road to Interstate 5; and
- ♦ Remodel of the Paradise Medical Office in West Modesto.

The remaining projects have been modified to reflect new cost estimates, anticipated start and completion dates, funding sources or other details. A number of projects have been started in previous years and are currently underway.

#### Operating Impact of the Capital Improvement Plan

Stanislaus County considers each capital project in terms of its potential impact on the operating budget. Typical areas of impact include additional staffing, one-time costs not budgeted in the capital improvement plan, ongoing operations and maintenance costs and debt service payments. The planning and needs assessment process includes the initial projection of these costs, so that their impact can be part of the County's long range funding modeling process. The capital project budget for each of the County's building projects is typically established in the

County's Capital Projects Fund with all expenditures and funding included in the project budget for the term of the actual building project which may cross one or more fiscal years.

The following capital projects are at varying stages of completion, with some in the initial planning phase only. These projects are projected to have an impact during the current and future fiscal year operational plans.

#### Gallo Center for the Arts

This project was completed in the current fiscal year with the grand opening held in September 2007. The Fiscal Year 2007-2008 budget includes the net debt obligation for this facility of \$1,069,951. While responsibility for costs associated with the operation of the building transferred to the Central Valley Center for the Arts (CVCA), who is leasing the Center. The CVCA has contracted with the County to provide four basic services for the center, including landscaping, maintenance, parking, and telephones, which will be fully funded by the agency. One hundred percent of all operating costs are the sole responsibility of the Central Valley Center for the Arts. The County is reimbursed for these costs, except for the initial 120 days of maintenance, which ends in early 2008 and will be included in the budget in the current fiscal year to reflect the ongoing operational costs.

#### **Build Out of District Attorney Office Space**

The District Attorney moved into the new 12<sup>th</sup> Street Office Building last fiscal year. The current budget includes the operational and debt costs for this new building. At the time the District Attorney occupied the space, all of the offices were not fully built out. The current budget includes \$680,000 in funding to finish the build out of the fifth floor at 12<sup>th</sup> Street. Increased maintenance and utility costs will be planned for as part of the 2008-2009 budget process.

#### **Public Safety Facilities and Additional Jail Beds**

The Public Safety Facilities master plan identified a critical shortage of jail beds and the need to replace the current Coroner's facility among others. Funding for any of the components that would be constructed will need to be identified on a phased project by project basis. This will included projected increased staffing, debt and operational costs. In an attempt to identify funding for these projects, the current budget includes an additional \$3 million in funding for future debt obligation needed for public safety facilities.

#### **Economic Community Development Fund**

This fund which was allocated at \$1.5 million in the current fiscal year would establish a funding mechanism to assist in activities that would enhance infrastructure or services in the unincorporated areas in the County. The Community Development Fund is established to provide funding for one-time projects/programs benefiting the unincorporated area that demonstrates strong local support/commitment and a general public benefit. Priority will be placed on infrastructure improvements, seed and local match funding, and strategic planning for the creation of improvement districts. All grants will place an emphasis on sustainability.

While this Project Fund is not typical of a capital improvement project, it does provide a significant General Fund contribution for one-time projects/programs benefiting the unincorporated areas of the County.

#### **Public Works Department Projects**

The Road and Bridge budget of over \$34 million anticipated the cost of Road's projects for the 2007-2008 Fiscal Year. The current year operating budget reflects the Department's change in budgeting methodology whereby all projects were included in the regular budget process instead of individual budget actions approving each project when ready to proceed. Also included was \$5 million in Proposition 1B funds for additional road improvement projects. The current budget provides funding for approximately \$26 million in road construction projects. Public Works is initiating a resurfacing program with the goal of resurfacing a minimum of 5% of the County's approximately 1,600 miles of roadway on an annual basis.

#### **General Services Building Maintenance Deferred Maintenance Schedule**

The Fiscal Year 2007-2008 budget includes \$500,000 for deferred maintenance projects of County facilities. These projects include improvements to County structures and repaving and improvement of County parking areas. The identified needs far exceed the amount included in the budget at this time, with funding options to continue to be planned for in order to meet the cost of protecting and extending the County's fixed assets into the future.

#### **Stanislaus County Debt Capacity**

There are two primary factors to be considered when acquiring public debt. The first is market rating and access. The second is local budgetary constraints that include economic and financial trends.

Currently, the County has a total direct debt of \$167 million, of which \$63 million is for the Pension Obligation Bond. The County's net debt obligation for Fiscal Year 2007-2008 is \$13.5 million. Off setting revenues equal \$5.7 million leaving a total net debt obligation of \$7.8 million. Based on the current repayment schedule, approximately 68% of debt will be paid off within the next ten (10) years.

The County's annual revenue growth has in large part been from its secured tax base and not from an expansion in its economic base. The County's wealth and income levels are below State and Federal median; however the County's financial ratios exceed the Rating Agencies median and are considered to be very strong. The County has the strongest fund balance and reserves (15.3%) compared to Peers median (8.7%). County AV per capita (\$57,296) is slightly higher than the median (\$55,317) for its peer group. Debt per capita is approximately \$243 which puts it in the moderate range. However, the County's debt service as % of General Fund expenditures is second to the highest among its peer group.

A future borrowing of \$72 million is prudent as a result of the County's strong budget controls and current financial ratios. Also, the County has steadily increased the unreserved General Fund fund balance. There is a significant amount of offsetting revenues (42%) to fund debt service payments. The current repayment schedule will make possible a pay-off of approximately 65% of the County's debt in the next ten (10) years.

An additional debt of \$72 million would result in an annual total debt service of approximately \$5.7 annually. If revenues off sets remain at the same level, as in the existing borrowings, the annual debt payment on the new borrowing would be approximately \$3.3 million annually. This level of borrowing would not jeopardize the County's market rating. The County's level of debt is in the moderate range for counties over 150,000 compared to the S&P Ratio Ranges. The

County has earned a rating upgrade from Standard & Poor's to A+ for its Certificate of Participation 2007 Refunding.

#### **Organization of the Final Capital Improvement Plan**

This Final Capital Improvement Plan is categorized according to each requested project's current implementation status (Approved/Funded; Pending Project Implementation; Future Project/Master Planned; or Future Project/Pending Analysis.) The Final CIP is further sorted by priority of the Board of Supervisors, consistent with the County's budget. Projects are grouped by department within each budget area.

A detailed description of each project is provided in the tabs identifying the Board of Supervisors' priorities. The anticipated implementation date of each project start and completion is provided. The beginning of a capital project is defined as the initial acquisition or pre-architectural planning and design effort. A project may extend over several fiscal years in a major construction effort, or where a project is developed in concurrent phases. Implementation of some projects is contingent upon securing funding sources and, as a result, the timing of some projects may be advanced or delayed accordingly.

A summary of the Final CIP is provided in the Section entitled "CIP Implementation Categories." In this section, the timing of projects by implementation priority is provided including an analysis of the total County cost of projects per year. This analysis is useful in comparing the County's budget and debt capacity.

The detailed project listing in the Board priority sections contain the following information:

CIP Category: Categorization of project priority: Approved/Funded;

Pending Implementation; Future Project/Master Planned;

or Future Project/Pending Analysis.

**Board of Supervisors' Priority:** The adopted Board priority that each project is designed to

achieve or promote.

Lead Department: County department or agency taking the "lead role" in

implementation of the project.

**Budget Category:** Service category of lead department as listed in the current

County Final Budget.

**Project Title:** Brief name of project.

**Project Description:** A brief description of the project.

Project Number: Reference number used to identify projects. The project

reference number begins with the (beginning) fiscal year

CIP list that this project was introduced.

**Total Estimated Cost:** Current value (2007) estimated cost of the entire project,

including planning and conceptual design, land, fees and other professional services, construction, demolition, furnishings and equipment and project management.

"Approved/Funded" projects generally have had a detailed cost estimate analysis completed; however, conceptual costs have been estimated for other future project requests.

**County Estimated Cost:** Current value (2007) estimated net cost of the project for

which Stanislaus County is responsible.

Implementation Date: Calendar year that the project is anticipated to begin and (Project Start – Completion) to be completed (if appropriate.) Project start are

to be completed (if appropriate.) Project start and completion dates are estimated pending the availability of funding, specific project review by the Board of Supervisors and overall department prioritization for

implementation.

**Location:** Projects that are not specifically associated with a single

location are listed as "countywide" - including funding

projects and equipment acquisition.

Other Stakeholders: A list of other departments or agencies in addition to the

lead department that are involved in the project. May

include tenants, users, partners or other interests.

Source Document: A document approved by the Board of Supervisors that

provides justification of the need for, or a master plan

including this project.

**Source of Funds:** Identified source of funding for this requested project.

Budget Approval Status: Indication of the status of the Board of Supervisors'

approval of this project's budget, if any.

Project Status: Brief status of the project development and Board of

Supervisors' actions regarding this project.

Several indices are provided at the back of this document to assist in locating specific project information based on a project's lead department, location, or CIP project number.

#### For Further Information

If you would like further information about the Final Capital Improvement Plan, or any specific project that it contains, please contact:

Patricia Hill Thomas or Tim Fedorchak

Assistant Chief Executive Officer
Chief Executive Office/Capital Projects

1010 10<sup>th</sup> Street, Suite 6800 Modesto, CA 95354

thomasp@co.stanislaus.ca.us

(209) 525-6333

Senior Management Consultant Chief Executive Office/Capital Projects 1010 10<sup>th</sup> Street, Suite 6800

Modesto, CA 95354

tim.fedorchak@stancounty.com

(209) 525-6333

## **Stanislaus County**



**Table of Contents** 



### TABLE OF CONTENTS

BOARD OF SUPERVISORS	1
SUPERVISORIAL DISTRICT MAP	2
DEPARTMENT OF PLANNING AND COMMUNITY DEVELOPMENT MEMO	3
INTRODUCTION AND SUMMARY	
Introduction	
Definition of the Capital Improvement Plan	
The Collection and Use of Public Facility Fees	
Definition of a Capital Project	
Project Categorization	
Upgrading a Project's Prioritization by Category	
Priorities of the Board of Supervisors	8
Summary of the Requested Final CIP for 2007-2008	8
Value of All CIP Projects by Board Priority	10
Summary of Changes from Prior Capital Improvement Plan	
Operating Impact of the Capital Improvement Plan	
Stanislaus County Debt Capacity Organization of the Final Capital Improvement Plan	۱4 ۱۶
Organization of the Final Capital Improvement Fian	10
TABLE OF CONTENTS	17
CID IMPLIFMENTATION CATECODY	
CIP IMPLEMENTATION CATEGORY  Capital Improvement Project Timeline	10
Capital Improvement Project Timeline	
Projects by Implementation CategoryApproved/Funded	20
Pending Implementation	
Future Project/Master Planned	
Future Project/Pending Analysis	
Tuture i Toject/T enumy Analysis	
A SAFE COMMUNITY	
Summary	39
Animal Services	
Chief Executive Office/Emergency Services	41
Chief Executive Office/Public Information	42
Probation	43
Sheriff	
Stanislaus Regional 9-1-1	51
A HEALTHY COMMUNITY	
Summary	53
Area Agency on Aging	
J - J - U U	

Behavioral Health and Recovery Services	55
Child Support Services	
Community Services Agency	
Health Services Agency	
A STRONG LOCAL ECONOMY	
Summary	63
Chief Executive Office—Economic Development	
Library	
·	
A STRONG AGRICULTURAL ECONOMY/HERITAGE Summary	67
Cooperative Extension	
Cooperative Extension	00
A WELL-PLANNED INFRASTRUCTURE SYSTEM	
Summary	69
Environmental Resources/Landfill	
Parks and Recreation	
Planning and Community Development	
Public Works—Roads and Traffic	
Public Works—Transit	
Redevelopment Agency	192
EFFICIENT DELIVERY OF PUBLIC SERVICES	
Summary	
Chief Executive Office/Capital Projects	195
Chief Executive Office/Public Information	
Clerk-Recorder	
General Services Agency	
General Services Agency/Building Maintenance	200
Public Works/Transit	
Strategic Business Technology	208
INDICES	
By Lead Department	209
By Location of Project	218
By CIP Number	
Projects Eligible for Use of Public Facilities Fees	
APPENDICES	
Stanislaus County Facilities Inventory	227
Deferred Maintenance Projects by Priority	247

## **Stanislaus County**



**Capital Improvement Plan Implementation Category** 



#### Stanislaus County Final Capital Improvement Plan Fiscal Year 2007-2008

#### CIP IMPLEMENTATION CATEGORY

The Final Capital Improvement Plan projects listed in this section are sorted by "CIP Category." This list is useful in determining which projects are slated for implementation first, versus those projects for which funding has yet to be fully identified or that the Board of Supervisors has yet to review in detail and approve.

The projects are listed by category:

- Approved/Funded Projects
- Projects Pending Implementation
- Future Project/Master Planned
- Future Project/Pending Analysis

A description of these implementation categories is provided in the Introduction section of this document.

In summary, projects that have been approved and funded by the Board of Supervisors represent 6.40% of the estimated County cost of all Capital Improvement Plan projects.

Implementation Category	Projects	Total Est. Cost	Percent	Est. County Cost	Percent
Approved/Funded Projects	40	\$160,230,910	10.9%	\$66,758,814	6.4%
Projects Pending Implementation	75	\$82,871,510	5.6%	\$58,655,698	5.6%
Future Project/Master Planned	129	\$730,832,197	49.8%	\$578,364,382	55.2%
Future Project/Pending Analysis	60	\$494,648,000	33.7%	\$344,903,101	32.9%
TOTAL	304	\$1,468,582,617	100.0%	\$1,048,681,995	100.0%

Forty of the 304 Final CIP projects are listed in the 'Approved/Funded' category, and 75 projects are considered to be 'Pending Implementation.'

#### **Capital Improvement Project Timeline**

The project categories generally refer to the priority for implementation of the project depending on the status of Board of Supervisors' approval. For example, Approved and Funded projects have generally been reviewed and approved by the Board of Supervisors and full funding for the project has been identified. Projects in the 'Pending Implementation' category are considered to be high priority projects by the Board, but may not yet have full funding identified, or the detail of the project (architectural design, etc.) may not be completed. Generally, project costs of Approved/Funded projects have been analyzed in detail; whereas other, longer-term future projects have only had a conceptual cost estimate conducted.

Those projects in the 'Future Project/Master Planned' and 'Future Project/Pending Analysis' have been identified as a future need, but have not yet been presented in detail to the Board of Supervisors for further consideration. The 'Master Planned' category includes projects for which

a comprehensive master plan was completed and adopted by the Board of Supervisors, but for which a detailed (project specific) plan has yet to be approved by the Board. Those pending further analysis are projects which will be studied further by staff before any recommendation to the Board to implement the project is made.

The entire Final Capital Improvement Plan includes 304 projects having a total estimated County cost of \$1,048,681,995 over the next twenty (20) years. If those projects that were initiated prior to 2007 are excluded, the remaining projects total \$973,081,437 in estimated County cost through 2027. Of those, the 'Approved/Funded' and 'Pending Implementation' projects are the highest priority projects to be funded over the next ten (10) years, as shown in the table below. The table lists the total of County costs for the CIP projects, with the cost loaded in the first year of the project.

Estimated County Cost of Projects at Start Year By CIP Implementation Category

		By Oil Imple	mentation category		
Project Start Year	Approved/ Funded	Pending Implementation	Future Project/ Master Planned	Future Project/ Pending Analysis	TOTAL
2007	\$24,097,765	\$11,094,059	\$133,835,811	\$66,950,000	\$235,977,635
2008	\$21,536,205	\$8,141,412	\$144,329,401	\$169,622,940	\$343,629,958
2009	0	6,393,473	17,948,060	9,800,000	34,141,533
2010	0	2,503,149	23,148,131	38,950,000	64,601,280
2011	0	2,173,701	102,065,664	8,700,000	112,939,365
2012	0	1,909,637	6,475,509	33,075,000	41,460,146
2013	0	2,005,118	5,786,388	5,000,000	12,791,506
2014	0	2,105,374	11,892,608	7,000,000	20,997,982
2015	0	2,210,643	6,851,756	102,000	9,164,399
2016	0	0	12,497,843	0	12,497,843
2017	0	0	7,889,668	460,000	8,349,668
2018	0	0	7,351,734	0	7,351,734
2019	0	0	11,547,042	0	11,547,042
2020	0	0	13,908,860	221,000	14,129,860
2021	0	0	17,512,828	5,000,000	22,512,828
2022	0	0	5,756,861	0	5,756,861
2023	0	0	11,264,797	0	11,264,797
2024	0	0	3,967,000	0	3,967,000
2025	0	0	0	0	0
2026	0	0	0	0	0
2027	0	0	0	0	0
TOTAL	\$45,633,970	\$38,536,566	\$544,029,961	\$344,880,940	\$973,081,437

The 'Approved/Funded' and 'Pending Implementation' projects total an estimated \$84,170,536. Once projects in the two 'Future Project' categories are further evaluated, funding sources for these projects will be assessed and their implementation priority will be reevaluated.

#### **Projects By Implementation Category**

The following pages provide a summary list of the Final Capital Improvement Plan projects by implementation category and by lead department.

Specific information for each project is contained in the subsequent sections, by Board of Supervisors' priority. A reference to the project detail page number is provided in the right column of the following table. Several indices are provided in the back of this document to locate detailed project information by lead department, location or project number.

## **CIP Implementation Category**



Approved/Funded

Approved/Funded projects have generally been reviewed and approved by the Board of Supervisors and full funding for the project has been identified.

Approved/Funded	Total Cost	County Cost	Pg
Chief Executive Office/Economic Development			
2002.347 Crows Landing Air Facility Master Development Plan	\$500,000	\$500,000	64
Total - Chief Executive Office/Economic Development	\$500,000	\$500,000	
Chief Executive Office/Public Information			
2007.003 Integrated Public Safety System Computer Assisted Dispatch	\$3,884,234	\$868,569	42
2007.004 Integrated County Justice Information System ("ICJIS")	\$1,987,000	\$1,987,000	42
Total - Chief Executive Office/Public Information	\$5,871,234	\$2,855,569	
Environmental Resources/Landfill			
2007.023 Fink Road Landfill Perimeter Litter Fence	\$415,000	\$415,000	77
2007.029 Fink Road Landfill Knuckle Boom	\$140,000	\$140,000	76
<sup>2007.031</sup> Fink Road Landfill Municipal Solid Waste Cell 5 Design	\$1,500,000	\$1,500,000	76
Total - Environmental Resources/Landfill	\$2,055,000	\$2,055,000	
Parks and Recreation			
2002.082 Woodward Reservoir Park Improvements	\$5,000,000	\$3,000,000	83
2002.101 Parklawn Park Improvements Phase I	\$290,000	\$290,000	83
<sup>2003.003</sup> Frank Raines Regional Park Water System Improvements	\$850,000	\$850,000	82
2007.026 Heron Point Project	\$1,500,000	\$0	82
Total - Parks and Recreation	\$7,640,000	\$4,140,000	
Planning/Community Development			
2007.062 Keyes Storm Drain Improvements Phase II	\$17,000,000	\$15,000,000	92
Total - Planning/Community Development	\$17,000,000	\$15,000,000	
Probation			
<sup>2002.036</sup> Juvenile Hall Security Electronics & Life Safety Improvements	\$650,000	\$650,000	43
Total - Probation	\$650,000	\$650,000	

Approved/Funded	Total Cost	County Cost	Pg
Public Works/Roads and Traffic			
<sup>2006.012</sup> McHenry Avenue at Stanislaus River Seismic Bridge Repair	\$18,164,594	\$1,816,459	98
2006.017 Road Maintenance Asphalt Paving by Local Forces Program 2007	\$400,000	\$400,000	100
2006.026 Road Maintenance - Grinding Program 2007	\$100,000	\$100,000	100
2006.048 Keyes Improvement Project Phase 2	\$9,000,000	\$9,000,000	96
2006.083 McHenry Avenue at Ladd Road Traffic Signals	\$1,793,254	\$1,793,254	98
2006.084 Geer Road at Santa Fe Avenue Traffic Signals	\$2,247,697	\$2,247,697	94
2006.085 Santa Fe Avenue at Hatch Road Traffic Signals	\$2,247,697	\$2,249,697	101
2006.086 Albers Road at Milnes Road Traffic Signals	\$2,038,871	\$2,038,871	93
2006.087 Geer Road at Service Road Traffic Signals	\$2,038,811	\$2,038,811	94
2006.088 Geer Road at Whitmore Avenue Traffic Signals	\$2,038,811	\$2,038,811	95
2006.090 Las Palmas Avenue at Elm Avenue Traffic Signals	\$1,547,697	\$1,547,697	96
<sup>2006.091</sup> Las Palmas Avenue at Sycamore Avenue Traffic Signals	\$1,547,697	\$1,547,697	97
2006.117 SR 99 at Hammett Road Interchange Project Study Report	\$450,000	\$0	104
2006.119 Pavement Management System Update	\$630,000	\$14,400	99
2006.120 Non-Motorized Mode of Transportation Master Plan 2006	\$150,000	\$10,000	99
2006.121 SR 219 (Kiernan Avenue) Widening Phases 1a & 1b	\$53,580,000	\$2,000,000	102
2006.122 SR 132 (Yosemite Boulevard) Widening Phase 1	\$11,607,000	\$0	102
<sup>2006.158</sup> SR 219 (Kiernan Avenue) at Carver Road Traffic Signals	\$2,629,925	\$2,629,935	103
<sup>2006.159</sup> SR 219 (Kiernan Avenue) at Tully Road Traffic Signals	\$2,629,925	\$2,629,925	103
2006.162 Road Maintenance Resurfacing by Local Forces 2007	\$125,000	\$125,000	101
<sup>2006.195</sup> Hatch Road Widening Phase 1 Turn Lanes	\$2,130,000	\$2,130,000	95
<sup>2006.197</sup> Lester Road at Main Street/Monte Vista Traffic Signals	\$1,547,697	\$1,547,697	97
2006.210 SR 99 at SR 219 (Kiernan Avenue) Project Study Report	\$450,000	\$450,000	104
Total - Public Works/Roads and Traffic	\$119,094,676	\$38,355,951	_
Public Works/Transit			
<sup>2002.265</sup> Purchase of 40-Foot CNG buses 2007-2008	\$700,000	\$700,000	185
2006.232 New Backup CNG Fuel Station Compressor	\$1,000,000	\$1,000,000	185
2007.043 Purchase of Bus Stop Facilities	\$20,000	\$2,294	205
Total - Public Works/Transit	\$1,720,000	\$1,702,294	-
Redevelopment Agency			
2006.133 Shackelford/Robertson Road Sewer Lateral Connection Program*	\$4,200,000	\$0	192
Total - Redevelopment Agency	\$4,200,000	\$0	-

Approved/Funded	Total Cost	County Cost	Pg
Strategic Business Technologies			
2007.021 Voice-Over-IP Implementation	\$1,500,000	\$1,500,000	208
Total - Strategic Business Technologies	\$1,500,000	\$1,500,000	
Total - Approved/Funded (40 projects)	\$160,230,910	\$66,758,814	

## **CIP Implementation Category**



### **Pending Implementation**

Projects in this category are considered to be high priority projects by the Board, but may not yet have full funding identified, or the detail of the project such as the architectural design may not yet be completed.

Pending Implementation	Total Cost	County Cost	Pg
Animal Services			
2002.013 Animal Services Facilities Plan Implementation	\$10,000,000	\$4,830,000	41
Total - Animal Services	\$10,000,000	\$4,830,000	-
Chief Executive Office/Capital Projects			
2006.234 Build-Out of District Attorney Expansion Space at 12th Street	\$550,000	\$550,000	195
Total - Chief Executive Office/Capital Projects	\$550,000	\$550,000	-
Child Support Services			
2002.056 Family Service Facility Master Plan	\$200,000	\$200,000	57
Total - Child Support Services	\$200,000	\$200,000	-
Cooperative Extension			
2002.052 Agricultural Center Perimeter Parking and Road	\$280,000	\$280,000	68
Total - Cooperative Extension	\$280,000	\$280,000	-
Library			
2007.024 Library Master Plan Update	\$150,000	\$150,000	65
Total - Library	\$150,000	\$150,000	-
Parks and Recreation			
2002.084 Frank Raines Off Highway Vehicle Park Fence	\$1,000,000	\$800,000	84
2003.023 Empire Neighborhood Park Community Pool	\$2,745,000	\$2,745,000	84
Total - Parks and Recreation	\$3,745,000	\$3,545,000	

#### **Pending Implementation** Pg **Total Cost** County Cost Public Works/Roads and Traffic 2006.011 Santa Fe Avenue at Tuolumne River Bridge Replacement \$12,646,483 \$12,646,483 137 2006.015 Mitchell Road Bridge at Tuolumne River Approach Slab \$215,000 \$20,160 106 Repair 2006.029 Resurfacing Program: 2003/2004 \$1,578,092 \$157,809 111 2006.030 Resurfacing Program 2004/2005 \$1,578,092 \$1,578,092 111 <sup>2006.031</sup> Resurfacing-Asphalt Overlay 4 (Jennings/Keyes Road) \$1,420,000 \$1,420,000 116 2006.032 Resurfacing-Asphalt Overlay 3 (Walnut, McHenry, \$1,665,000 \$65,000 115 McWilliams Avenues) <sup>2006.033</sup> Resurfacing-Asphalt Overlay 2 (Claribel, 26 Mile and \$1,625,000 \$162,500 115 **Beckwith Roads**) <sup>2006.034</sup> Resurfacing-Asphalt Overlay 1(Crane, Mitchell, Montellier, \$1,625,000 \$162,500 114 **Gratton Roads**) 2006.035 Resurfacing-Asphalt Overlay 5 (Oakdale/Waterford Hwy, \$2,025,000 \$202,500 116 Sonora Rd, Milton Rd) <sup>2006.036</sup> Resurfacing Program: 2005/2006 \$1,577,035 \$157,703 112 2006.037 Resurfacing Program: 2006/2007 \$1,817,681 \$208,488 112 2006.038 Resurfacing Program: 2007/2008 \$1,816,480 \$208,350 113 2006.039 Resurfacing Program: 2008/2009 \$1,816,480 \$208,350 113 <sup>2006.040</sup> Resurfacing Program: 2009/2010 \$1,816,480 \$208,350 114 2006.042 Resurfacing-Chip Seal 3 (River, Keyes and Gates Roads) \$1,578,083 \$157,809 117 2006.043 Resurfacing-Chip Seal 2 (Hickman, Sierra, La Grange, \$1,819,000 \$209,000 117 Valley Home, Rodden Roads) 2006.046 Salida Blvd Corridor -- Phase 1 136 \$1,271,600 \$1,271,600 2006.092 Crows Landing Road at Grayson Road Traffic Signals \$2,038,811 105 \$2,038,811 2006.094 Crows Landing Road at West Main Avenue Traffic Signals 105 \$2,141,697 \$2,141,697 2006.136 Road Maintenance -- Grinding Program 2008 \$105,000 123 \$105,000 2006.137 Road Maintenance -- Grinding Program 2009 \$110,250 123 \$110,250 2006.138 Road Maintenance -- Grinding Program 2010 \$115,762 \$115,762 124 2006.139 Road Maintenance -- Grinding Program 2011 \$121,551 \$121,551 124 2006.140 Road Maintenance -- Grinding Program 2012 \$127,628 \$127,628 125 2006.141 Road Maintenance -- Grinding Program 2013 \$134,010 125 \$134,010 2006.142 Road Maintenance -- Grinding Program 2014 \$140,710 \$140,710 126 2006.143 Road Maintenance -- Grinding Program 2015 \$147,746 \$147,746 126 2006.144 Road Maintenance -- Grinding Program 2016 \$155,133 \$155,133 127 2006.145 Road Maintenance -- Asphalt Paving by Local Forces \$420,000 \$420,000 118 Program 2008 2006.146 Road Maintenance -- Asphalt Paving by Local Forces \$441,000 \$441,000 119 Program 2009 2006.147 Road Maintenance -- Asphalt Paving by Local Forces \$463,050 \$463,050 119 Program 2010 2006.148 Road Maintenance -- Asphalt Paving by Local Forces \$486,202 \$486,202 120 Program 2011

Pending Implementation	Total Cost	County Cost	Pg
<sup>2006.149</sup> Road Maintenance Asphalt Paving by Local Forces Program 2012	\$510,513	\$510,513	120
2006.150 Road Maintenance Asphalt Paving by Local Forces Program 2013	\$536,038	\$536,038	121
2006.151 Road Maintenance Asphalt Paving by Local Forces Program 2014	\$562,840	\$562,840	121
2006.152 Road Maintenance Asphalt Paving by Local Forces Program 2015	\$590,982	\$590,982	122
2006.153 Road Maintenance Asphalt Paving by Local Forces Program 2016	\$620,531	\$620,531	122
2006.175 Road Maintenance Resurfacing by Local Forces 2008	\$131,250	\$131,250	132
2006.176 Road Maintenance Resurfacing by Local Forces 2009	\$137,812	\$137,812	132
2006.177 Road Maintenance Resurfacing by Local Forces 2010	\$144,703	\$144,703	133
2006.178 Road Maintenance Resurfacing by Local Forces 2011	\$151,938	\$151,938	133
2006.179 Road Maintenance Resurfacing by Local Forces 2012	\$159,535	\$159,535	134
2006.180 Road Maintenance Resurfacing by Local Forces 2013	\$167,512	\$167,512	134
2006.181 Road Maintenance Resurfacing by Local Forces 2014	\$175,888	\$175,888	135
2006.182 Road Maintenance Resurfacing by Local Forces 2015	\$184,682	\$184,682	135
2006.183 Road Maintenance Resurfacing by Local Forces 2016	\$193,916	\$193,916	136
2006.184 Resurfacing-Chip Seal Church, Milnes, Milton, Patterson & Rodden Rds	\$1,580,000	\$1,580,000	118
2006.186 Road Maintenance Miscellaneous by Local Forces 2008	\$840,000	\$840,000	127
2006.187 Road Maintenance Miscellaneous by Local Forces 2009	\$882,000	\$882,000	128
2006.188 Road Maintenance Miscellaneous by Local Forces 2010	\$926,100	\$926,100	128
2006.189 Road Maintenance Miscellaneous by Local Forces 2011	\$972,405	\$972,405	129
2006.190 Road Maintenance Miscellaneous by Local Forces 2012	\$1,021,025	\$1,021,025	129
2006.191 Road Maintenance Miscellaneous by Local Forces 2013	\$1,072,077	\$1,072,077	130
2006.192 Road Maintenance Miscellaneous by Local Forces 2014	\$1,125,680	\$1,125,680	130
2006.193 Road Maintenance Miscellaneous by Local Forces 2015	\$1,181,964	\$1,181,964	131
2006.194 Road Maintenance Miscellaneous by Local Forces 2016	\$1,241,063	\$1,241,063	131
2007.050 Purchase of One 3-Axle Dump Vehicle	\$200,000	\$200,000	108
2007.051 Purchase of One 3-Axle Road Tractor	\$115,000	\$115,000	108
2007.052 Purchase of One 3-Axle Dump Vehicle	\$200,000	\$200,000	107
2007.053 Purchase of One Water Truck	\$155,000	\$155,000	110
2007.054 Purchase of One Utility Truck	\$65,000	\$65,000	109
2007.055 Purchase of One 2-Axle Road Tractor	\$90,000	\$90,000	106
2007.056 Purchase of One Suction Truck	\$250,000	\$250,000	109
2007.057 Purchase of One 3-Axle Dump Truck	\$200,000	\$200,000	107
2007.058 Purchase of One Water Truck	\$155,000	\$155,000	110
Total - Public Works/Roads and Traffic	\$61,579,510	\$42,733,698	-

Pending Implementation	Total Cost	County Cost	Pg
Sheriff			
2002.353 Sheriff's Operations Center and Kitchen Emergency Backup Power	\$520,000	\$520,000	45
2006.001 Coroner/Public Administrator Facility	\$5,600,000	\$5,600,000	44
2006.129 Remodel Evidence Room and Lobby at Sheriff's Operations Center	\$247,000	\$247,000	45
Total - Sheriff	\$6,367,000	\$6,367,000	
Total - Pending Implementation (75 projects)	\$82,871,510	\$58,655,698	

## **CIP Implementation Category**



### Future Project/Master Planned

Projects in this category have been identified as a future need, but have not yet been presented in detail to the Board. This category includes projects for which a comprehensive master plan was completed and adopted by the Board, but for which a project specific plan has yet to be approved by the Board.

Future Project/Master Planned	Total Cost	County Cost	Pg
Chief Executive Office/Capital Projects			
2001.016 Waterford Partnership City-County Facility	\$8,000,000	\$2,600,000	195
Total - Chief Executive Office/Capital Projects	\$8,000,000	\$2,600,000	-
Chief Executive Office/Public Information			
2007.001 Electronic Document Management Implementation	\$500,000	\$500,000	197
2007.002 Information Technology Business Continuity	\$650,000	\$650,000	197
Total - Chief Executive Office/Public Information	\$1,150,000	\$1,150,000	_
Environmental Resources/Landfill			
2007.022 Fink Road Landfill on Site Water System	\$750,000	\$750,000	80
<sup>2007.027</sup> Fink Road Landfill Ash Cell 4 Construction	\$4,500,000	\$4,500,000	77
<sup>2007.028</sup> Fink Road Landfill Ash Cell 4 Design	\$1,500,000	\$1,500,000	78
<sup>2007.030</sup> Fink Road Landfill Municipal Solid Waste Cell 5 Construction	\$4,500,000	\$4,500,000	79
2007.059 Fink Road Landfill Interior Expansion Design	\$1,500,000	\$1,500,000	79
2007.060 Fink Road Landfill Interior Expansion Construction	\$4,500,000	\$4,500,000	78
Total - Environmental Resources/Landfill	\$17,250,000	\$17,250,000	_
General Services/Building Maintenance			
2006.216 Building Maintenance Deferred Maintenance Schedule 2008	\$500,000	\$500,000	200
2006.217 Building Maintenance Deferred Maintenance Schedule 2009	\$1,000,000	\$1,000,000	200
2006.218 Building Maintenance Deferred Maintenance Schedule 2010	\$1,030,000	\$1,030,000	201
2006.219 Building Maintenance Deferred Maintenance Schedule 2011	\$1,060,900	\$1,060,900	201
2006.220 Building Maintenance Deferred Maintenance Schedule 2012	\$1,092,727	\$1,092,727	202
2006.221 Building Maintenance Deferred Maintenance Schedule 2013	\$1,125,509	\$1,125,509	202
2006.222 Building Maintenance Deferred Maintenance Schedule 2014	\$1,159,274	\$1,159,274	203
2006.223 Building Maintenance Deferred Maintenance Schedule 2015	\$1,194,052	\$1,194,052	203
2006.224 Building Maintenance Deferred Maintenance Schedule 2016	\$1,229,874	\$1,229,874	204
2007.063 Building Maintenance Deferred Maintenance Schedule 2017	\$1,266,770	\$1,266,770	204
Total - General Services/Building Maintenance	\$10,659,106	\$10,659,106	

Future Project/Master Planned	Total Cost	County Cost	Pg
Parks and Recreation			
2002.079 New Salida Park Development	\$2,700,000	\$1,500,000	90
2002.085 Modesto Reservoir Park Improvements	\$2,000,000	\$2,000,000	88
2002.087 Las Palmas Fishing Access and Riparian Restoration	\$175,000	\$150,000	88
2002.089 Hickman Neighborhood Park Property Acquisition and Development	\$4,000,000	\$350,000	87
2002.093 Shiloh Fishing Access Development	\$350,000	\$350,000	91
2002.095 Burbank Paradise Park Improvements	\$500,000	\$120,000	85
2002.096 Hatch Park Improvements	\$5,000,000	\$5,000,000	86
2002.097 Frank Raines Regional Park Upgrade	\$2,000,000	\$2,000,000	86
2002.099 New South County Regional Park Property Acquisition	\$3,000,000	\$3,000,000	90
2002.100 Mono Park Improvements	\$1,000,000	\$500,000	89
2002.102 Fairview Park Improvements	\$3,000,000	\$3,000,000	85
2002.103 Laird Regional Park Improvements	\$5,000,000	\$5,000,000	87
2003.004 Modesto Reservoir Water Ski Facility	\$500,000	\$500,000	89
Total - Parks and Recreation	\$29,225,000	\$23,470,000	
Planning/Community Development			
2002.049 Empire Sewer, Storm Drain and Sidewalk Improvements	\$9,800,000	\$9,800,000	92
Total - Planning/Community Development	\$9,800,000	\$9,800,000	
Probation			
<sup>2002.039</sup> Juvenile Hall Booking/Intake/Reception Areas Redesign/Renovation	\$877,250	\$877,250	43
2002.040 Juvenile Hall New Commitment Facility	\$12,655,920	\$12,655,920	44
Total - Probation	\$13,533,170	\$13,533,170	

Future Project/Master Planned	Total Cost	County Cost	Pg
Public Works/Roads and Traffic			
2002.326 SR 33 at Crows Landing Road Traffic Signals	\$2,584,368	\$2,584,368	171
2002.344 Santa Fe Avenue at Main Street Traffic Signals	\$1,747,697	\$1,747,697	162
2006.006 Grayson Road at Laird Slough (San Joaquin River) Seismic Bridge Repair	\$250,000	\$25,000	154
2006.007 Shiloh Road at Tuolumne River - Seismic Bridge Repair	\$798,525	\$80,000	165
2006.008 Geer Road at Tuolumne River Bridge Replacement	\$25,446,257	\$2,544,625	151
<sup>2006.009</sup> Crows Landing Road at San Joaquin River - Seismic Bridge Repair	\$19,612,193	\$1,961,219	146
2006.013 Hickman Road at Tuolumne River Bridge Replacement	\$18,164,594	\$1,816,459	155
2006.014 Hills Ferry/River Road (Merced Co.) at San Joaquin River Seismic Bridge Repair	\$17,245,204	\$1,724,520	155
2006.016 Pete Miller Road at Delta Mendota Canal Seismic Bridge Repair	\$2,500,000	\$250,000	159
2006.050 Albers Road Widening Phase 2	\$1,659,023	\$1,659,023	138
2006.051 Crows Landing Road Widening Phase 2	\$1,609,208	\$1,609,208	147
2006.052 West Main Widening Phase 1	\$1,884,719	\$1,884,719	175
2006.053 Albers Road Widening Phase 3	\$2,169,534	\$2,169,534	138
2006.054 Crows Landing Road Widening Phase 3	\$1,609,208	\$1,609,208	147
2006.055 Geer Road Widening Phase 3	\$1,763,023	\$1,763,023	153
2006.056 West Main Widening Phase 2	\$2,352,078	\$2,352,078	175
2006.057 Crows Landing Road Widening Phase 4	\$1,609,208	\$1,609,208	148
2006.058 West Main Widening Phase 3	\$1,784,719	\$1,784,719	176
2006.059 Geer Road Widening Phase 2	\$1,914,977	\$1,914,977	152
2006.060 Crows Landing Road Widening Phase 5	\$1,709,208	\$1,709,208	148
2006.061 Geer Road Widening Phase 1	\$2,142,906	\$2,142,906	152
2006.062 Crows Landing Road Widening Phase 6	\$979,603	\$979,603	149
<sup>2006.063</sup> Golden State Boulevard Widening: Taylor Road to Keyes Road	\$2,132,816	\$2,132,816	153
<sup>2006.064</sup> Keyes Road Widening: Faith Home Road to Highway 99	\$1,542,060	\$1,542,060	156
2006.065 McHenry Avenue Widening Phase 1	\$838,060	\$838,060	157
<sup>2006.066</sup> Faith Home Road Widening: Keyes to Redwood	\$774,428	\$774,728	151
2006.067 Crows Landing Road Widening Phase 7	\$2,428,614	\$2,428,614	149
2006.068 McHenry Avenue Widening Phase 2	\$691,045	\$691,045	157
2006.069 Carpenter Road Widening Phase 1	\$2,310,833	\$2,310,833	141
2006.070 Carpenter Road Widening Phase 2	\$1,757,216	\$1,757,216	142
<sup>2006.071</sup> Carpenter Road Widening Phase 3	\$1,857,216	\$1,857,216	142
<sup>2006.072</sup> Hatch Road Widening Phase 2	\$4,899,656	\$4,899,656	154
2006.073 Santa Fe Avenue Widening Phase 1	\$1,515,188	\$1,515,188	163
2006.074 Santa Fe Avenue Widening Phase 2	\$1,212,150	\$1,212,150	164
2006.075 Santa Fe Avenue Widening Phase 3	\$2,127,339	\$2,127,339	164
2006.076 East Avenue Widening: Daubenberger to Gratton Roads	\$1,103,861	\$1,103,861	150

Future	Project/Master Planned	Total Cost	County Cost	Pg
2006.077	Claus Road Widening: Terminal to Claribel Roads	\$4,653,000	\$4,653,000	143
2006.078	Pelandale and Highway 99: Modify Interchange & Traffic Signals	\$17,600,988	\$0	158
2006.089	Carpenter Road at Beverly Drive and Robertson Road Traffic Signals	\$940,000	\$107,818	139
2006.093	Crows Landing Road at Keyes Road Traffic Signals	\$2,038,811	\$2,038,811	146
2006.097	Carpenter Road at West Main Avenue Traffic Signals	\$1,793,254	\$1,793,254	141
2006.098	SR 99 at Keyes Road Traffic Signals	\$2,147,697	\$1,073,849	174
2006.100	Faith Home Road at Keyes Road Traffic Signals	\$2,038,811	\$2,038,811	150
2006.103	Carpenter Road at Grayson Road Traffic Signals	\$2,038,811	\$2,038,811	140
2006.104	Carpenter Road at Keyes Road Traffic Signals	\$2,038,811	\$2,038,811	140
2006.105	SR 108/120 at Stearns Road Traffic Signals	\$2,047,697	\$1,023,849	167
2006.106	SR 108/120 at Dillwood Road Traffic Signals	\$1,947,697	\$1,847,697	166
2006.107	Carpenter Road at Crows Landing Road Traffic Signals	\$1,747,697	\$1,747,697	139
2006.108	Santa Fe Avenue at Service Road Traffic Signals	\$2,338,811	\$2,338,811	163
2006.109	Santa Fe Avenue at Keyes Road Traffic Signals	\$2,247,697	\$2,247,697	162
2006.110	Santa Fe Avenue at East Avenue Traffic Signals	\$2,047,697	\$2,047,697	161
2006.116	Compressed Natural Gas Maintenance Facilities	\$870,000	\$70,000	143
2006.154	West Main Widening Phase 4	\$2,452,078	\$2,452,078	176
2006.155	SR 99 at Keyes Road Interchange	\$8,528,628	\$8,528,628	173
2006.157	Ladd Road at Carver Road Traffic Signals	\$2,038,811	\$2,038,811	156
2006.160	SR 219 (Kiernan Avenue) at SR 99 Ramp Improvements	\$609,500	\$609,500	170
2006.161	SR 219 (Kiernan Avenue) at SR 99 Structure Improvement	\$50,000,000	\$50,000,000	170
2006.173	SR 219 (Kiernan Avenue) Widening Phase 2	\$107,160,000	3107,160,000	171
2006.174	Albers Road at Dry Creek Bridge Widening	\$12,826,293	\$12,826,293	137
2006.196	Pelandale Avenue at Sisk Road Traffic Signals	\$550,000	\$487,000	158
2006.198	West Main Avenue at Faith Home Road Traffic Signals	\$2,038,811	\$2,038,811	174
2006.203	SR 99 at Hammett Road Interchange	\$39,969,907	\$39,969,907	172
2006.204	SR 120 Widening San Joaquin County to Valley Home Road	\$6,001,333	\$3,000,667	168
2006.205	SR 99 at Hatch Road Overcrossing Improvements	\$24,356,973	\$12,178,487	173
2006.206	SR 99 at Faith Home Road Overcrossing Widening	\$14,852,083	\$9,901,884	172
2006.207	SR 132 (Yosemite Boulevard) Widening Root Road to Geer Road	\$9,059,200	\$4,529,600	169
2006.208	SR 132 (Yosemite Blvd) Widening Geer/Albers Rd to Reinway Ave	\$5,964,000	\$2,982,000	169
2006.209	SR 108 Improvements SR 219 (Kiernan Road) to Crane Road	\$9,375,000	\$4,687,500	165
	SR 108/120 at Atlas Road Traffic Signals	\$1,947,697	\$1,947,697	166
2006.213	SR 108/120 at Orange Blossom Road Traffic Signals	\$2,147,697	\$2,147,697	167
2006.214	SR 132 (Maze Boulevard) at River/Kasson Road Traffic Signals	\$2,047,697	\$1,023,849	168
2007.034		\$1,770,000	\$1,770,000	145
2007.035	County Overlay 2009/2010	\$1,980,000	\$1,980,000	145

Future Project/Master Planned	Total Cost	County Cost	Pg
2007.037 Rubberrized Chip Seal Program 2008/2009	\$1,510,000	\$1,510,000	161
2007.038 Rubberized Chip Seal Program 2009/2010	\$1,340,000	\$1,340,000	160
2007.039 Conventional Chip Overlay Program 2008/2009	\$2,290,000	\$2,290,000	144
2007.040 Conventional Chip Overlay Program 2009/2010	\$2,370,000	\$2,370,000	144
2007.041 RSTP Road Resurfacing Program 2008/2009	\$2,940,000	\$338,000	159
2007.042 RSTP Road Surfacing Program 2009/2010	\$3,890,000	\$3,890,000	160
Total - Public Works/Roads and Traffic	\$505,279,921	\$372,217,106	-
Public Works/Transit			
2002.261 Rebuild of Seven 40-Foot CNG Buses: 2013-2014	\$875,000	\$875,000	188
2002.263 Purchase of Bus Stop Facilities: 2008-2009	\$70,000	\$70,000	187
2002.264 Purchase of Bus Stop Facilities: 2016-2017	\$80,000	\$80,000	187
<sup>2006.225</sup> Purchase of 40 foot CNG Bus 2010-2011	\$400,000	\$400,000	186
<sup>2006.226</sup> Rebuild One 40-Foot CNG Bus: 2017-2018	\$150,000	\$150,000	189
2006.227 Rebuild One 40-Foot CNG Bus: 2020-2021	\$175,000	\$175,000	189
<sup>2006.228</sup> Replace Two 40 Foot CNG Buses: 2016-2017	\$800,000	\$800,000	190
<sup>2006.229</sup> Replace Seven 40-Foot CNG Buses: 2021-2022	\$3,500,000	\$3,500,000	190
<sup>2006.230</sup> Replace Two 40-Foot CNG Buses: 2024-2025	\$900,000	\$900,000	191
2006.231 Purchase of Bus Stop Facilities: 2024-2025	\$85,000	\$85,000	188
2006.233 Install Information Technology in Buses	\$200,000	\$200,000	186
Total - Public Works/Transit	\$7,235,000	\$7,235,000	-
Sheriff			
2006.004 Public Safety Center Capacity Expansion	\$99,000,000	\$99,000,000	47
2007.018 Riverbank Joint City-County Law Enforcement Facility	\$2,400,000	\$2,400,000	47
2007.019 Expansion of Law Enforcement Facilities	\$16,300,000	\$16,300,000	46
2007.020 High-Tech Crimes Facility	\$11,000,000	\$2,750,000	46
Total - Sheriff	\$128,700,000	\$120,450,000	-
Total - Future Project/Master Planned (129 projects)	\$730,832,197	\$578,364,382	

## **CIP Implementation Category**



### **Future Project/Pending Analysis**

Projects in this category have been identified as a future need, but have not yet been presented in detail to the Board. This category includes projects that will be studied further by staff before any recommendation to the Board to implement the project is made.

Future Project/Pending Analysis	Total Cost	County Cost	Pg
Area Agency on Aging			
2003.017 Mancini Hall Addition	\$200,000	\$200,000	55
Total - Area Agency on Aging	\$200,000	\$200,000	
Behavioral Health & Recovery Services			
2002.017 Stanislaus Recovery Center Kitchen	\$750,000	\$750,000	57
2002.018 Behavioral Health and Recovery Services New Administrative Office	\$13,250,000	\$13,250,000	55
<ul><li>2002.023 Behavioral Health and Recovery Services</li><li>Warehouse/Offices</li></ul>	\$500,000	\$500,000	56
2002.024 Old Hospital Building Demolition at Stanislaus Recovery Center	\$2,000,000	\$2,000,000	56
Total - Behavioral Health & Recovery Services	\$16,500,000	\$16,500,000	
Chief Executive Office/Capital Projects			
2006.005 Relocation of Services From County Center II	\$20,000,000	\$20,000,000	196
2006.126 Underground Utilities at 12th Street Office/Parking Garage	\$750,000	\$750,000	196
Total - Chief Executive Office/Capital Projects	\$20,750,000	\$20,750,000	
Chief Executive Office/Economic Development			
2002.350 Crows Landing Air Facility Runway Improvements	\$1,000,000	\$100,000	64
Total - Chief Executive Office/Economic Development	\$1,000,000	\$100,000	-
Chief Executive Office/Emergency Services			
2002.027 Emergency Operations Ctr Mgmt System/Internet Based Management	\$120,000	\$120,000	41
Total - Chief Executive Office/Emergency Services	\$120,000	\$120,000	
Clerk-Recorder			
2002.108 Elections Warehouse/Office Improvements	\$1,000,000	\$1,000,000	198
2007.005 Clerk-Recorder/Elections Office Expansion	\$12,000,000	\$9,000,000	198
Total - Clerk-Recorder	\$13,000,000	\$10,000,000	

Future Project/Pending Analysis	Total Cost	County Cost	Pg
Community Services Agency			
2002.054 Westside Community Service Facility	\$680,000	\$102,000	60
2002.057 Family Services Facility Security Upgrades	\$300,000	\$300,000	59
2002.058 Oakdale/Riverbank Community Services Facility	\$198,000	\$30,000	60
2006.131 Healthy Community Service Center, Turlock	\$3,750,000	\$575,000	59
2007.006 Community Services Document Imaging System	\$600,000	\$600,000	58
2007.007 Community Services C-IV Technology	\$730,000	\$730,000	58
Total - Community Services Agency	\$6,258,000	\$2,337,000	_
Environmental Resources/Landfill			
<sup>2006.156</sup> Fink Road Landfill Recycling Center	\$5,750,000	\$5,750,000	80
<sup>2006.199</sup> Fink Road Landfill Biomass Facility	\$250,000	\$250,000	81
2007.025 Geer Road Transfer Station	\$2,500,000	\$2,500,000	81
Total - Environmental Resources/Landfill	\$8,500,000	\$8,500,000	_
General Services Agency			
2007.008 Centralize General Service Agency Office Locations	\$400,000	\$400,000	199
2007.010 Additional County Storage Facilities	\$250,000	\$250,000	199
Total - General Services Agency	\$650,000	\$650,000	_
Health Services Agency			
2003.005 Public Health Laboratory Negative Pressure/Bio-Safety Room	\$35,000	\$35,000	62
2007.011 Electronic Medical Records	\$2,000,000	\$2,000,000	61
2007.012 Relocation of Central Scheduling Unit	\$100,000	\$100,000	62
2007.013 Chiller Absorber Replacement at 830 Scenic Drive	\$1,000,000	\$1,000,000	61
Total - Health Services Agency	\$3,135,000	\$3,135,000	_
Library			
2006.003 Replace Entrance Canopy at Salida Regional Library	\$1,000,000	\$1,000,000	65
2007.014 Salida Regional Library - Phase III Improvements	\$800,000	\$800,000	66
Total - Library	\$1,800,000	\$1,800,000	_
Parks and Recreation			
2007.061 Parklawn Park Improvements Phase II	\$2,000,000	\$2,000,000	91
Total - Parks and Recreation	\$2,000,000	\$2,000,000	-

Future Project/Pending Analysis Total Cost Co			Pg
Planning/Community Development			
2002.044 West Modesto Sewer, Storm Drain, Sidewalk Infrastructure	e \$51,500,000	\$51,500,000	93
Total - Planning/Community Development	\$51,500,000	\$51,500,000	_
Public Works/Roads and Traffic			
2002.284 Interstate 5 at Sperry Road Interchange	\$27,000,000	\$27,000,000	178
2006.010 La Grange Road at Tuolumne River Bridge Bearing Pad Repair	\$215,000	\$22,161	178
2006.113 Orestimba Creek Flood Control	\$38,000,000	\$3,750,000	180
2006.164 Road System Maintenance Program 2008	\$8,700,000	\$8,700,000	180
2006.165 Road System Maintenance Program 2009	\$8,700,000	\$8,700,000	181
2006.166 Road System Maintenance Program 2010	\$8,700,000	\$8,700,000	181
2006.167 Road System Maintenance Program 2011	\$8,700,000	\$8,700,000	182
2006.168 Road System Maintenance Program 2012	\$8,700,000	\$8,700,000	182
2006.169 Road System Maintenance Program 2013	\$5,500,000	\$5,500,000	183
2006.170 Road System Maintenance Program 2014	\$5,000,000	\$5,000,000	183
2006.171 Road System Maintenance Program 2015	\$3,500,000	\$3,500,000	184
2006.172 Road System Maintenance Program 2016	\$3,500,000	\$3,500,000	184
<ul><li>2007.033 Claribel Road Widening (McHenry Avenue to Oakdale Road)</li></ul>	\$5,920,000	\$5,920,000	177
2007.036 Morgan Road Operations Yard Facility Master Plan	\$12,000,000	\$12,000,000	179
2007.049 North County Transportation Corridor	\$200,000,000	100,000,000	179
2007.064 Claribel Road at Coffee Road Traffic Signals	\$2,000,000	\$2,000,000	177
Total - Public Works/Roads and Traffic	\$346,135,000	\$211,692,161	_
Public Works/Transit			
2002.260 Purchase of 40-Foot CNG Buses: 2008-2009	\$400,000	\$400,000	192
2002.272 New Bus Passenger Transfer Facility #2	\$5,000,000	\$5,000,000	191
2007.044 Patterson Transfer Facility	\$200,000	\$22,940	206
2007.045 Turlock Transfer Facility	\$1,000,000	\$115,000	207
2007.046 Multi-Modal Transfer Facility	\$4,000,000	\$460,000	205
2007.047 Purchase of Three 40-Foot Buses	\$1,500,000	\$175,000	206
2007.048 Rebuild Two CNG Buses	\$400,000	\$46,000	207
Total - Public Works/Transit	\$12,500,000	\$6,218,940	=

Future Project/Pending Analysis	Total Cost	County Cost	Pg
Sheriff			
2002.352 Honor Farm Facility Emergency Backup Power	\$100,000	\$100,000	49
2002.356 Patterson Joint City-County Law Enforcement Facility	\$2,400,000	\$1,200,000	50
2007.015 Inmate Programs Training and Education Facility	\$250,000	\$250,000	49
<sup>2007.016</sup> Firearms Range and Facility	\$2,500,000	\$2,500,000	48
<sup>2007.017</sup> Emergency Vehicle Operations Driving Course	\$5,000,000	\$5,000,000	48
2007.032 Sheriff's Operations Center Information Technology Room Upgrades	\$300,000	\$300,000	50
Total - Sheriff	\$10,550,000	\$9,350,000	
Stanislaus Regional 911			
2002.026 Video Conferencing/Web Casting	\$50,000	\$50,000	51
Total - Stanislaus Regional 911	\$50,000	\$50,000	
Total - Future Project/Pending Analysis (60 projects)	\$494,648,000	\$344,903,101	

# **Stanislaus County**





## A safe community

### **COUNTY DEPARTMENTS**

Animal Services
CEO-OES/Fire Warden
District Attorney
Probation
Public Defender
Sheriff



#### A SAFE COMMUNITY

#### Introduction

Protecting the safety of the residents of Stanislaus County continues to be the top priority of the Board of Supervisors. The impact of gangs and drugs on our community directly contributes to the decline of the physical, economic and social health of the County. Reducing these impacts allows residents to live and participate in our local communities in a safe environment. A community that focuses resources on prevention and intervention should have less need for enforcement. The criminal justice system is comprised of a network of County departments focused on a coordinated effort to balance funding and operations between public safety agencies to foster a system-wide approach to protecting the public and streamlining operations between agencies.

Local and regional disaster preparedness is critical to the County's ability to respond to and recover from natural and man-made disasters. Recent events have illustrated communities must have a strong emergency management team and plans to sustain the region during disasters. An incident management team provides the needed coordination and oversight for emergency response. Effective emergency communication and information sharing among agencies is a critical component in disaster preparation.

The Animal Services Department protects the community by offering animals for adoption, providing housing and medical care for stray animals rescued in the community, and teaching the public about humane treatment of animals. The Office of Emergency Services/Fire Warden is responsible for developing and maintaining plans for responding to local emergencies including natural disasters, Homeland Security, and biological events. The District Attorney's Office primary goal is to seek justice through vigorous prosecution of criminals and victim advocacy. The Probation Department provides intensive supervision to probationers and juvenile offenders who are placed in the community and provides a safe, secure custodial facility for juvenile offenders. The Public Defender's Office provides vigorous and effective legal representation of indigent persons accused of crimes, involved in dependency matters, accused of criminal contempt, or are facing involuntary mental health commitment. The Sheriff's Department is the primary law enforcement agency for the unincorporated areas of the County and its' contract cities. The Sheriff's Department also provides housing for incarcerated adults and security for the Courts.

The following section lists those Capital Improvement Plan projects that support the Board of Supervisors' priority of "A safe community" based on the lead department assigned to each project. A summary of the projects by department is followed by a detailed listing of the individual project information, provided in implementation category order.

Specific information for any project may be located by referencing the indices provided in the back of this document.

Pictures from top to bottom: 12<sup>th</sup> Street Office Building, Animal Services Shelter, Juvenile Hall, and Public Safety Center.



## A safe community

			<u>Estimated</u>	d Project Cost
		Nbr. Projects	Total Cost	County Cost
Animal Se	rvices			
Pending Im	plementation			
2002.013	Animal Services Facilities Plan Implementation		\$10,000,000	\$4,830,000
Total - Aı	nimal Services	1	\$10,000,000	\$4,830,000
Chief Exec	utive Office/Emergency Services			
Future Proj	ect/Pending Analysis			
2002.027	Emergency Operations Ctr Mgmt System/Internet Management	Based	\$120,000	\$120,000
Total - Cl	nief Executive Office/Emergency Services	1	\$120,000	\$120,000
Chief Exec	utive Office/Public Information			
Approved/F	unded			
2007.003	Integrated Public Safety System Computer Assis	sted Dispatch	\$3,884,234	\$868,569
2007.004	Integrated County Justice Information System ("IC	JIS")	\$1,987,000	\$1,987,000
Total - Cl	nief Executive Office/Public Information	2	\$5,871,234	\$2,855,569
<b>Probation</b>				
Approved/F	unded			
2002.036	Juvenile Hall Security Electronics & Life Safety Imp	provements	\$650,000	\$650,000
Future Proj	ect/Master Planned			
2002.039	Juvenile Hall Booking/Intake/Reception Areas Redesign/Renovation		\$877,250	\$877,250
2002.040	Juvenile Hall New Commitment Facility		\$12,655,920	\$12,655,920
Total - Pr	obation	3	\$14,183,170	\$14,183,170
<u>Sheriff</u>				
Pending Im	plementation			
2002.353	Sheriff's Operations Center and Kitchen Emergence Power	cy Backup	\$520,000	\$520,000
2006.001	Coroner/Public Administrator Facility		\$5,600,000	\$5,600,000
2006.129	Remodel Evidence Room and Lobby at Sheriff's O Center	perations	\$247,000	\$247,000

Future Proj	ect/Master Planned			
2006.004	Public Safety Center Capacity Expansion		\$99,000,000	\$99,000,000
2007.018	Riverbank Joint City-County Law Enforcement Facility		\$2,400,000	\$2,400,000
2007.019	Expansion of Law Enforcement Facilities		\$16,300,000	\$16,300,000
2007.020	High-Tech Crimes Facility		\$11,000,000	\$2,750,000
Future Proj	ect/Pending Analysis			
2002.352	Honor Farm Facility Emergency Backup Power		\$100,000	\$100,000
2002.356	Patterson Joint City-County Law Enforcement Facility		\$2,400,000	\$1,200,000
2007.015	Inmate Programs Training and Education Facility		\$250,000	\$250,000
2007.016	Firearms Range and Facility		\$2,500,000	\$2,500,000
2007.017	Emergency Vehicle Operations Driving Course		\$5,000,000	\$5,000,000
2007.032	Sheriff's Operations Center Information Technology Roo Upgrades	m	\$300,000	\$300,000
Total - Sł	neriff	13	\$145,617,000	\$136,167,000
<u>Stanislaus</u>	Regional 911			
Future Proj	ect/Pending Analysis			
2002.026	Video Conferencing/Web Casting		\$50,000	\$50,000
Total - St	anislaus Regional 911	1	\$50,000	\$50,000
TOTAL - A s	safe community Priority	21	\$175,841,404	\$158,205,739

Fiscal Year 2007-2008



Project Nbr.

2002.013

#### Animal Services Facilities Plan Implementation

Board Priority: A safe community

CIP Category: Pending Implementation Location: Modesto

Lead Department: Animal Services

Complete Animal Services facilities design and constructability study for action by the County and contract cities. Project will include cost estimates for each phase of project as well as project total.

Start/Completion Year: 2007 - 2010 Reference Plan: Animal Services Needs Assessment, 2007
Other Stakeholders:

Total Project Cost (est.): \$10,000,000 If Checked below:

County Cost of Project: \$4,830,000 Board of Supervisors has approved funding of this project.

Source of Funds: County General Fund; Public Facilities Fees; Contract Cities

x" indicates that the County cost of this project may be eligible for partially funding using of Public Facilities Fees.
 Project titles indicated with an asterisk (\*) are a request for a County funding contribution to a joint public project effort.
 Budget Approval Status: This request will be studied to determine its funding sources prior to proceeding.

Project Approval Status: This is a new request which will be studied to determine its need and feasibility prior to

proceeding.

Project Status:: Current in the planning phase.

### Emergency Operations Ctr Mgmt System/Internet Based Management 2002.027

Board Priority: A safe community

CIP Category: Future Project/Pending Analysis Location: Countywide

Lead Department: Chief Executive Office/Emergency Services

This project will enable policy level and emergency managers to share real-time information to authorized users anywhere in the County or via the internet. Includes data management systems, GIS/GPS, and video conferencing.

g.

Start/Completion Year: 2007 - 2012 Reference Plan:

Other Stakeholders:

Total Project Cost (est.): \$120,000 If Checked below:

Full Funding has been identified for this project.

County Cost of Project: \$120,000 Board of Supervisors has approved funding of this project.

Source of Funds: TBD

Budget Approval Status: This request will be studied to determine its funding sources prior to proceeding.

Project Approval Status: This is a new request which will be studied to determine its need and feasibility prior to

proceeding.

<sup>&</sup>quot;x" indicates that the County cost of this project may be eligible for partially funding using of Public Facilities Fees.

<sup>\*</sup> Project titles indicated with an asterisk (\*) are a request for a County funding contribution to a joint public project effort.

Fiscal Year 2007-2008



Project Nbr.

#### Integrated County Justice Information System ("ICJIS")

2007.004

**Board Priority:** A safe community

CIP Category: Approved/Funded Location: Countywide

Chief Executive Office/Public Information Lead Department:

ICJIS is a development effort to provide a suite of applications serving the Stanislaus County Probation Department, Sheriff's Office, District Attorney's Office and Public Defender's Office, as an integrated records management system.

2002 - 2008 Reference Plan: Start/Completion Year:

Other Stakeholders: Sheriff; District Attorney; Probation; Public Defender; Superior Court of

California-Stanislaus County

If Checked below: Total Project Cost (est.): \$1.987.000

x Full Funding has been identified for this project.

County Cost of Project: \$1,987,000 **x** Board of Supervisors has approved funding of this project.

Source of Funds: County General Funds

Project Approval Status: Project plan has been reviewed and approved by the Board of Supervisors.

Project Status:: Project plan has been reviewed and approved by the Board of Supervisors.

#### Integrated Public Safety System -- Computer Assisted Dispatch

2007.003

**Board Priority:** A safe community CIP Category: Approved/Funded

Location: Countywide

Chief Executive Office/Public Information Lead Department:

Provide a modern, mobile and highly-reliable 911 Emergency Dispatch system for Stanislaus County and the constituent agencies of the Stanislaus Regional 911 Joint Powers Authority.

Reference Plan: Start/Completion Year: 2007 - 2009

Other Stakeholders: SR 911; Sheriff; County Fire Authority; Modesto Police; Modesto Fire

If Checked below: Total Project Cost (est.): \$3,884,234

x Full Funding has been identified for this project. County Cost of Project:

\$868,569 **x** Board of Supervisors has approved funding of this project.

County General Funds; SR 911 JPA; City of Modesto; County Fire Authority; Source of Funds:

Homeland Security; Byrne Justice Institute

"x" indicates that the County cost of this project may be eligible for partially funding using of Public Facilities Fees.

\* Project titles indicated with an asterisk (\*) are a request for a County funding contribution to a joint public project effort.

Budget Approval Status: Project budget has been reviewed and approved by the Board of Supervisors.

Project Approval Status: Project plan has been reviewed and approved by the Board of Supervisors.

Project Status:: Project plan has been reviewed and approved by the Board of Supervisors.

<sup>&</sup>quot;x" indicates that the County cost of this project may be eligible for partially funding using of Public Facilities Fees.

<sup>\*</sup> Project titles indicated with an asterisk (\*) are a request for a County funding contribution to a joint public project effort. Budget Approval Status: Project budget has been reviewed and approved by the Board of Supervisors.

Fiscal Year 2007-2008



Project Nbr.

#### **Juvenile Hall Security Electronics & Life Safety Improvements**

2002.036

**Board Priority:** A safe community

CIP Category: Approved/Funded Location: Modesto

**Probation** Lead Department:

Upgrade two housing units at Juvenile Hall, including mechanical systems, locks, lighting. Improvements are needed to provide a long-term secure and safe environment for staff and juveniles. Will include door replacement project at additional cost.

Start/Completion Year: 2007 - 2009

Other Stakeholders:

Reference Plan: Juvenile Justice Master Plan, 1996

If Checked below: Total Project Cost (est.): \$650,000

x Full Funding has been identified for this project.

County Cost of Project: \$650,000 **x** Board of Supervisors has approved funding of this project.

Source of Funds: County General Funds.

Project Approval Status: Project concept has been reviewed and approved by the Board of Supervisors.

Project Status:: Current in the planning phase.

#### Juvenile Hall Booking/Intake/Reception Areas Redesign/Renovation 2002.039

**Board Priority:** A safe community

CIP Category: Future Project/Master Planned Location: Modesto

Lead Department: **Probation** 

Redesign the booking area, intake and reception to improve functionality by relocation of workstations, new transaction counters, improved lighting and mechanical systems, emergency lighting, intercom console. Will enhance safety, security and privacy.

Reference Plan: Juvenile Justice Master Plan, 1996 Start/Completion Year: 2008 - 2012

Other Stakeholders:

If Checked below: Total Project Cost (est.): \$877,250

Full Funding has been identified for this project.

County Cost of Project: \$877,250 Board of Supervisors has approved funding of this project.

Department operating budget; State Board of Corrections; State/Federal Source of Funds:

Grants; Inter-Department funds; Public Facilities Fees

x "x" indicates that the County cost of this project may be eligible for partially funding using of Public Facilities Fees. \* Project titles indicated with an asterisk (\*) are a request for a County funding contribution to a joint public project effort.

Budget Approval Status: This request will be studied to determine its funding sources prior to proceeding.

Project Approval Status: This is a new request which will be studied to determine its need and feasibility prior to

proceeding.

Project Status:: This is a specific project implementation plan to a previously Board-approved master

plan. Board review of the specific plan, budget and funding is required prior to

proceeding.

<sup>&</sup>quot;x" indicates that the County cost of this project may be eligible for partially funding using of Public Facilities Fees.

<sup>\*</sup> Project titles indicated with an asterisk (\*) are a request for a County funding contribution to a joint public project effort. Budget Approval Status: Project budget has been reviewed and approved by the Board of Supervisors.

Fiscal Year 2007-2008



Project Nbr. 2002.040

#### **Juvenile Hall New Commitment Facility**

**Board Priority:** A safe community

CIP Category: Future Project/Master Planned Location: Modesto

Lead Department: **Probation** 

Design and construct a 60-bed Commitment Facility that provides a 9-month program for long-term

commitments of the Juvenile Court.

Start/Completion Year:

2008 - 2013

Reference Plan: Juvenile Justice Master Plan, 1996

Other Stakeholders:

Total Project Cost (est.):

If Checked below: \$12,655,920

Full Funding has been identified for this project.

County Cost of Project: \$12,655,920 Board of Supervisors has approved funding of this project.

Source of Funds: Department operating budget; State Board of Corrections; State/Federal

Grants: Inter-Department funds: Public Facilities Fees

x "x" indicates that the County cost of this project may be eligible for partially funding using of Public Facilities Fees. \* Project titles indicated with an asterisk (\*) are a request for a County funding contribution to a joint public project effort. Budget Approval Status:

This request will be studied to determine its funding sources prior to proceeding.

Project Approval Status: This is a new request which will be studied to determine its need and feasibility prior to

proceeding.

Project Status:: This is a specific project implementation plan to a previously Board-approved master

plan. Board review of the specific plan, budget and funding is required prior to

proceeding.

#### Coroner/Public Administrator Facility

2006.001

**Board Priority:** A safe community

CIP Category: Pending Implementation Location: Modesto

Lead Department: **Sheriff** 

Design and construct a new facility for the Coroner and Public Administrator on existing County property at the Public Safety Center.

Reference Plan: Public Safety Center Master Plan Start/Completion Year: 2008 - 2010

Law enforcement agencies in an eight county region. Other Stakeholders:

If Checked below: Total Project Cost (est.): \$5,600,000

Full Funding has been identified for this project.

County Cost of Project: \$5,600,000 Board of Supervisors has approved funding of this project.

Public Facilities Fees; other public agency partners Source of Funds:

x "x" indicates that the County cost of this project may be eligible for partially funding using of Public Facilities Fees.

\* Project titles indicated with an asterisk (\*) are a request for a County funding contribution to a joint public project effort.

Budget Approval Status: This request will be studied to determine its funding sources prior to proceeding.

This is a new request which will be studied to determine its need and feasibility prior to Project Approval Status:

proceeding.

Fiscal Year 2007-2008



Project Nbr.

#### Remodel Evidence Room and Lobby at Sheriff's Operations Center

2006.129

Board Priority: A safe community

CIP Category: Pending Implementation Location: Modesto

Lead Department: Sheriff

Construct a larger room for secure storage of evidence by the Sheriff's department, and associated

modifications to the Sheriff's Operations Center lobby as necessary.

Start/Completion Year: 2008 - 2009 Reference Plan: Public Safety Center Master Plan, 2007

Other Stakeholders: Contract law enforcement cities

Total Project Cost (est.): \$247,000 If Checked below:

Full Funding has been identified for this project.

County Cost of Project: \$247,000 Board of Supervisors has approved funding of this project.

Source of Funds: Public Facilities Fees; Contract Cities Agreements (\$100,000)

x" indicates that the County cost of this project may be eligible for partially funding using of Public Facilities Fees.
 Project titles indicated with an asterisk (\*) are a request for a County funding contribution to a joint public project effort.
 Budget Approval Status: This request will be studied to determine its funding sources prior to proceeding.

Project Approval Status: This is a new request to be considered by the Board of Supervisors.

Project Status:: Current in the planning phase.

#### Sheriff's Operations Center and Kitchen Emergency Backup Power 2002,353

Board Priority: A safe community

CIP Category: Pending Implementation Location: Ceres

Lead Department: Sheriff

Develop emergency power backup capability at the Sheriff's Operations Center and Kitchen facilities.

Start/Completion Year: 2007 - 2009 Reference Plan:

Other Stakeholders:

Total Project Cost (est.): \$520,000 If Checked below:

Full Funding has been identified for this project.

County Cost of Project: \$520,000 Board of Supervisors has approved funding of this project.

Source of Funds: Sheriff budget proposed FY 2007-2008

Budget Approval Status: This is a new request to be considered by the Board of Supervisors.

Project Approval Status: This is a new request which will be studied to determine its need and feasibility prior to

proceeding.

<sup>&</sup>quot;x" indicates that the County cost of this project may be eligible for partially funding using of Public Facilities Fees.

<sup>\*</sup> Project titles indicated with an asterisk (\*) are a request for a County funding contribution to a joint public project effort.

Fiscal Year 2007-2008



Project Nbr. **2007.019** 

#### **Expansion of Law Enforcement Facilities**

Board Priority: A safe community

CIP Category: Future Project/Master Planned Location: Ceres

Lead Department: Sheriff

Design and develop additional space at either the Sheriff's Operations Center or regionally to accommodate growth. Project will cost between \$5.3 million and \$16.3 million depending on the level of de-centralization to Waterford, Riverbank and Patterson.

Start/Completion Year: 2007 - 2010 Reference Plan:

Other Stakeholders: Patterson, Riverbank and Waterford contract law enforcement cities.

Total Project Cost (est.): \$16,300,000 If Checked below:

Full Funding has been identified for this project.

County Cost of Project: \$16,300,000 Board of Supervisors has approved funding of this project.

Source of Funds: County General Funds

x "x" indicates that the County cost of this project may be eligible for partially funding using of Public Facilities Fees.

\* Project titles indicated with an asterisk (\*) are a request for a County funding contribution to a joint public project effort.

Budget Approval Status: This is a new request to be considered by the Board of Supervisors.

Project Approval Status: This is a new request to be considered by the Board of Supervisors.

Project Status:: Current in the planning phase.

#### **High-Tech Crimes Facility**

2007.020

Board Priority: A safe community

CIP Category: Future Project/Master Planned Location: Ceres

Lead Department: Sheriff

Design and develop long term facility needs for the High Tech Crimes Task Force.

Start/Completion Year: 2007 - 2010 Reference Plan: Other Stakeholders: Multiple law enforcement agencies

Total Project Cost (est.): \$11,000,000 If Checked below:

Full Funding has been identified for this project.

County Cost of Project: \$2,750,000 Board of Supervisors has approved funding of this project.

Source of Funds: County General Funds; other participant agencies

**x** "x" indicates that the County cost of this project may be eligible for partially funding using of Public Facilities Fees.

\* Project titles indicated with an asterisk (\*) are a request for a County funding contribution to a joint public project effort. Budget Approval Status: This request will be studied to determine its funding sources prior to proceeding.

Project Approval Status: This is a new request to be considered by the Board of Supervisors.

Fiscal Year 2007-2008



Project Nbr. **2006.004** 

#### **Public Safety Center Capacity Expansion**

Board Priority: A safe community

CIP Category: Future Project/Master Planned Location: Modesto

Lead Department: Sheriff

Expand the capacity of the County Jail at the Public Safety Center by designing and constructing new housing units or "pods." Overall project size is contingent upon completion of the Public Safety Center Master Plan Update study.

Start/Completion Year: 20

2008 - 2020

Reference Plan: Public Safety Center Master Plan, 2007

Other Stakeholders:

Total Project Cost (est.): \$99,000,000 If Checked below:

Full Funding has been identified for this project.

County Cost of Project: \$99,000,000 Board of Supervisors has approved funding of this project.

Source of Funds: Public Facilities Fees \$31,000,000;

x "x" indicates that the County cost of this project may be eligible for partially funding using of Public Facilities Fees.

\* Project titles indicated with an asterisk (\*) are a request for a County funding contribution to a joint public project effort.

Budget Approval Status: This is a new request to be considered by the Board of Supervisors.

Project Approval Status: This is a new request to be considered by the Board of Supervisors.

Project Status:: Current in the planning phase.

#### **Riverbank Joint City-County Law Enforcement Facility**

2007.018

Board Priority: A safe community

CIP Category: Future Project/Master Planned Location: Riverbank

Lead Department: Sheriff

Design and develop a new joint law enforcement facility in partnership with the City of Riverbank. This project implements a portion of the law enforcement expansion program (Project Number 2007.019) if de-centralization option is selected.

Start/Completion Year: 2008 - 2010 Reference Plan:

Other Stakeholders: City of Riverbank

Total Project Cost (est.): \$2,400,000 If Checked below:

Full Funding has been identified for this project.

County Cost of Project: \$2,400,000 Board of Supervisors has approved funding of this project.

Source of Funds: City of Riverbank law enforcement contract (\$1,200,000)

x "x" indicates that the County cost of this project may be eligible for partially funding using of Public Facilities Fees.

\* Project titles indicated with an asterisk (\*) are a request for a County funding contribution to a joint public project effort. Budget Approval Status: This request will be studied to determine its funding sources prior to proceeding.

Project Approval Status: This is a new request to be considered by the Board of Supervisors.

Fiscal Year 2007-2008



Project Nbr.

#### **Emergency Vehicle Operations Driving Course**

2007.017

Board Priority: A safe community

CIP Category: Future Project/Pending Analysis Location: Countywide

Lead Department: Sheriff

Design and construct an Emergency Vehicle Operations Center (EVOC) Driving Course. This facility will replace current driving training facilities pending commercial development.

Start/Completion Year: 2010 - 2012 Reference Plan:
Other Stakeholders: Academy recruites, law enforcement agencies in an eight county region

Total Project Cost (est.): \$5,000,000 Full Funding has been identified for this project.

County Cost of Project: \$5,000,000 Board of Supervisors has approved funding of this project.

Source of Funds: County General Funds

x "x" indicates that the County cost of this project may be eligible for partially funding using of Public Facilities Fees.

\* Project titles indicated with an asterisk (\*) are a request for a County funding contribution to a joint public project effort.

Budget Approval Status: This request will be studied to determine its funding sources prior to proceeding.

Project Approval Status: This is a new request to be considered by the Board of Supervisors.

Project Status:: Current in the planning phase.

#### **Firearms Range and Facility**

2007.016

Board Priority: A safe community

CIP Category: Future Project/Pending Analysis Location: Countywide

Lead Department: Sheriff

Design and develop a firearms range and facility to train and educate academy and law enforcement officers.

011100101

Start/Completion Year: 2010 - 2012 Reference Plan:

Other Stakeholders:

Total Project Cost (est.): \$2,500,000 If Checked below:

Full Funding has been identified for this project.

County Cost of Project: \$2,500,000 Board of Supervisors has approved funding of this project.

Source of Funds: County General Funds

**x** "x" indicates that the County cost of this project may be eligible for partially funding using of Public Facilities Fees.

\* Project titles indicated with an asterisk (\*) are a request for a County funding contribution to a joint public project effort.

Budget Approval Status: This request will be studied to determine its funding sources prior to proceeding.

Project Approval Status: This is a new request to be considered by the Board of Supervisors.

Fiscal Year 2007-2008



Project Nbr.

### **Honor Farm Facility Emergency Backup Power**

2002.352

Board Priority: A safe community

CIP Category: Future Project/Pending Analysis Location: Grayson

Lead Department: Sheriff

Develop emergency power backup capability at the Honor Farm. Required to supply continuous power to operate the sewage treatment system on-site.

Start/Completion Year: 2007 - 2009
Reference Plan:

Other Stakeholders:

Total Project Cost (est.): \$100,000
County Cost of Project: \$100,000
Source of Funds: County General Funds

Project Approval Status: This is a new request which will be studied to determine its need and feasibility prior to

proceeding.

Project Status:: Current in the planning phase.

#### **Inmate Programs Training and Education Facility**

2007.015

Board Priority: A safe community

CIP Category: Future Project/Pending Analysis Location: Ceres

Lead Department: Sheriff

Design and construct a training and education facility for inmate programs.

Start/Completion Year: 2007 - 2008 Reference Plan:

Other Stakeholders: Local businesses and governmental agencies

Total Project Cost (est.): \$250,000 If Checked below:

χ Full Funding has been identified for this project.

County Cost of Project: \$250,000 Board of Supervisors has approved funding of this project.

Source of Funds: Inmate Welfare Fund balance.

Project Approval Status: This is a new request to be considered by the Board of Supervisors.

<sup>&</sup>quot;x" indicates that the County cost of this project may be eligible for partially funding using of Public Facilities Fees.

<sup>\*</sup> Project titles indicated with an asterisk (\*) are a request for a County funding contribution to a joint public project effort. Budget Approval Status: This request will be studied to determine its funding sources prior to proceeding.

<sup>&</sup>quot;x" indicates that the County cost of this project may be eligible for partially funding using of Public Facilities Fees.

<sup>\*</sup> Project titles indicated with an asterisk (\*) are a request for a County funding contribution to a joint public project effort.

Budget Approval Status: This request will be studied to determine its funding sources prior to proceeding.

Fiscal Year 2007-2008



Project Nbr.

#### Patterson Joint City-County Law Enforcement Facility

2002.356

Board Priority: A safe community

CIP Category: Future Project/Pending Analysis Location: Patterson

Lead Department: Sheriff

Design and develop a new joint law enforcement facility in partnership with the City of Patterson. This project implements a portion of Law Enforcement expansion facilities (Project 2007.019) if decentralization option is selected.

Start/Completion Year: 2007 - 2010 Reference Plan:

Other Stakeholders: City of Patterson Police

Total Project Cost (est.): \$2,400,000 If Checked below:

Full Funding has been identified for this project.

County Cost of Project: \$1,200,000 Board of Supervisors has approved funding of this project.

Source of Funds: City of Patterson \$550,000; County General Funds \$550,000.

x" indicates that the County cost of this project may be eligible for partially funding using of Public Facilities Fees.
 Project titles indicated with an asterisk (\*) are a request for a County funding contribution to a joint public project effort.
 Budget Approval Status: This request will be studied to determine its funding sources prior to proceeding.

Project Approval Status: This is a new request which will be studied to determine its need and feasibility prior to

proceeding.

Project Status:: Current in the planning phase.

#### Sheriff's Operations Center Information Technology Room Upgrades 2007,032

Board Priority: A safe community

CIP Category: Future Project/Pending Analysis Location: Modesto

Lead Department: Sheriff

This project will upgrade the existing service room at the main Sheriff's Department building through installation of a gas-based fire suppression system, ad dedicated HVAC system and a UPS with capacity to protect server operations in power outages.

Start/Completion Year: 2008 - 2010 Reference Plan:

Other Stakeholders:

Total Project Cost (est.): \$300,000 If Checked below:

Full Funding has been identified for this project.

County Cost of Project: \$300,000 Board of Supervisors has approved funding of this project.

Source of Funds:

Project Approval Status: This is a new request to be considered by the Board of Supervisors.

<sup>&</sup>quot;x" indicates that the County cost of this project may be eligible for partially funding using of Public Facilities Fees.

<sup>\*</sup> Project titles indicated with an asterisk (\*) are a request for a County funding contribution to a joint public project effort.

Budget Approval Status: This request will be studied to determine its funding sources prior to proceeding.

Fiscal Year 2007-2008



Project Nbr. **2002.026** 

#### **Video Conferencing/Web Casting**

Board Priority: A safe community

CIP Category: Future Project/Pending Analysis Location: Modesto

Lead Department: Stanislaus Regional 911

Provides a system that would connect the Emergency Operations Center with Tenth Street Place.

Start/Completion Year: 2007 - 2012 Reference Plan:

Other Stakeholders:

Total Project Cost (est.): \$50,000 | If Checked below:

Full Funding has been identified for this project.

Source of Funds: TBD

"x" indicates that the County cost of this project may be eligible for partially funding using of Public Facilities Fees.

\* Project titles indicated with an asterisk (\*) are a request for a County funding contribution to a joint public project effort.

Budget Approval Status: This request will be studied to determine its funding sources prior to proceeding.

Project Approval Status: This is a new request which will be studied to determine its need and feasibility prior to

proceeding.

# **Stanislaus County**





## A healthy community

#### **COUNTY DEPARTMENTS**

Area Agency on Aging/Veteran Services
Behavioral Health & Recovery Services
Child Support Services
Community Services Agency
Health Services Agency



#### A HEALTHY COMMUNITY

#### Introduction

A healthy community is vital to the quality of life for our residents. The primary focus on protecting and promoting the physical safety of our residents includes preventing disease, disability and death. Protecting emotional safety focuses on the social problems that include homelessness, incarceration, and fragmented families with financial and emotional needs. An emphasis on prevention helps to improve the quality of life for those served. Resources dedicated to prevention allow a broader population to be served than the resources required for direct service. Audits and external oversight of State and Federal mandated programs demonstrates that County agencies are effectively administering these services.

The Area Agency on Aging plans and coordinates senior services to promote independence and self-sufficiency. Veterans' Services provides assistance and advocacy to the men and women who served in the Armed Forces of America, their dependents and survivors. Behavioral Health and Recovery Services provides outpatient and residential behavioral health services to promote emotional health and recovery. The Department of Child Support Services enforces child support orders and establishes and enforces paternity orders. The Children and Families Commission funds education, health and child care programs that promote early childhood development, from prenatal through age five. The Community Services Agency operates social welfare programs including protective services for children and adults, temporary financial assistance to the needy, emergency food assistance, foster care and adoptions. The Health Services Agency is responsible for health care services to those eligible through a clinic system providing primary care, specialty care and ancillary services such as radiology, pharmacy and rehabilitation. The Public Health Division of the Health Services Agency is responsible for assessing, measuring, reporting and monitoring the health status of the community.

The following section lists those Capital Improvement Plan projects that support the Board of Supervisors' priority of "A healthy community" based on the lead department assigned to each project. A summary of the projects by department is followed by a detailed listing of the individual project information, provided in implementation category order.

Specific information for any project may be located by referencing the indices provided in the back of this document.

Pictures from top to bottom: Family Practice Center, Turlock Medical Office, Public Health Clinic and Laboratory.



## A healthy community

			Estimate	d Project Cost
	N	or. Projects	Total Cost	County Cost
Area Agen	cy on Aging			
Future Proj	ect/Pending Analysis			
2003.017	Mancini Hall Addition		\$200,000	\$200,000
Total - A	rea Agency on Aging	1	\$200,000	\$200,000
<u>Behaviora</u>	I Health & Recovery Services			
Future Proj	ect/Pending Analysis			
2002.017	Stanislaus Recovery Center Kitchen		\$750,000	\$750,000
2002.018	Behavioral Health and Recovery Services New Adm Office	inistrative	\$13,250,000	\$13,250,000
2002.023	Behavioral Health and Recovery Services Warehous	se/Offices	\$500,000	\$500,000
2002.024	Old Hospital Building Demolition at Stanislaus Reco		\$2,000,000	\$2,000,000
Total - Bo	ehavioral Health & Recovery Services	4	\$16,500,000	\$16,500,000
Child Supp	port Services			
Pending Im	plementation			
2002.056	Family Service Facility Master Plan		\$200,000	\$200,000
Total - C	hild Support Services	1	\$200,000	\$200,000
Communit	y Services Agency			
Future Proj	ect/Pending Analysis			
2002.054	Westside Community Service Facility		\$680,000	\$102,000
2002.057	Family Services Facility Security Upgrades		\$300,000	\$300,000
2002.058	Oakdale/Riverbank Community Services Facility		\$198,000	\$30,000
2006.131	Healthy Community Service Center, Turlock		\$3,750,000	\$575,000
2007.006	Community Services Document Imaging System		\$600,000	\$600,000
2007.007	Community Services C-IV Technology		\$730,000	\$730,000
Total - Co	ommunity Services Agency	6	\$6,258,000	\$2,337,000
Health Ser	vices Agency			
Future Proj	ect/Pending Analysis			
2003.005	Public Health Laboratory Negative Pressure/Bio-Saf	ety Room	\$35,000	\$35,000
2007.011	Electronic Medical Records		\$2,000,000	\$2,000,000
2007.012	Relocation of Central Scheduling Unit		\$100,000	\$100,000

2007.013 Chiller Absorber Replacement at 830 Scenic Drive		\$1,000,000	\$1,000,000
Total - Health Services Agency	4	\$3,135,000	\$3,135,000
TOTAL - A healthy community Priority	16	\$26,293,000	\$22,372,000

Fiscal Year 2007-2008



Project Nbr. **2003.017** 

#### **Mancini Hall Addition**

Board Priority: A healthy community

CIP Category: Future Project/Pending Analysis Location: Modesto

Lead Department: Area Agency on Aging

Addition of 2,000 square feet to Mancini Hall to relocate storage and to improve functionality of

program space within the existing building.

Start/Completion Year: 2009 - 2012 Reference Plan:

Other Stakeholders: Modesto Band

Total Project Cost (est.): \$200,000 If Checked below:

Full Funding has been identified for this project.

County Cost of Project: \$200,000 Board of Supervisors has approved funding of this project.

Source of Funds: To Be Determined

**x** "x" indicates that the County cost of this project may be eligible for partially funding using of Public Facilities Fees.

\* Project titles indicated with an asterisk (\*) are a request for a County funding contribution to a joint public project effort. Budget Approval Status: This request will be studied to determine its funding sources prior to proceeding.

Project Approval Status: This is a new request to be considered by the Board of Supervisors.

Project Status:: Current in the planning phase.

#### Behavioral Health and Recovery Services New Administrative Office 2002.018

Board Priority: A healthy community

CIP Category: Future Project/Pending Analysis Location: Ceres

Lead Department: Behavioral Health & Recovery Services

Replace the Administrative and Clerical Services space at 800 Scenic Drive if County Center II is

sold or demolished.

Start/Completion Year: 2008 - 2012 Reference Plan: Health Services Agency Draft Facilities Master Pl

Other Stakeholders:

Total Project Cost (est.): \$13,250,000 If Checked below:

Full Funding has been identified for this project.

County Cost of Project: \$13,250,000 Board of Supervisors has approved funding of this project.

Source of Funds: Public Facilities Fees; TBD

**x** "x" indicates that the County cost of this project may be eligible for partially funding using of Public Facilities Fees.

\* Project titles indicated with an asterisk (\*) are a request for a County funding contribution to a joint public project effort.

Budget Approval Status: This request will be studied to determine its funding sources prior to proceeding.

Project Approval Status: This is a new request which will be studied to determine its need and feasibility prior to

proceeding.

Project Status:: Conceptual plan included in a broader master planning effort pending approval by Board.

Fiscal Year 2007-2008



Project Nbr.

#### Behavioral Health and Recovery Services Warehouse/Offices

2002.023

Board Priority: A healthy community

CIP Category: Future Project/Pending Analysis Location: Modesto

Lead Department: Behavioral Health & Recovery Services

Construction of a new facility for shipping, receiving, warehousing and related offices. This project is required to be completed prior to the sale or demolition of the existing warehouse facilities at the Stanislaus Recovery Center.

Start/Completion Year: 2008 - 2012 Reference Plan:

Other Stakeholders:

Total Project Cost (est.): \$500,000 If Checked below:
Full Funding has been identified for this project.

County Cost of Project: \$500,000 Board of Supervisors has approved funding of this project.

Source of Funds: Public Facilities Fees; TBD

x" indicates that the County cost of this project may be eligible for partially funding using of Public Facilities Fees.
 Project titles indicated with an asterisk (\*) are a request for a County funding contribution to a joint public project effort.
 Budget Approval Status: This request will be studied to determine its funding sources prior to proceeding.

Project Approval Status: This is a new request which will be studied to determine its need and feasibility prior to

proceeding.

Project Status:: Current in the planning phase.

#### Old Hospital Building Demolition at Stanislaus Recovery Center 2002.024

Board Priority: A healthy community

CIP Category: Future Project/Pending Analysis Location: Ceres

Lead Department: Behavioral Health & Recovery Services

Conduct survey and abatement of hazardous materials, then demolish the existing former hospital at the Stanislaus Recovery Center site.

Start/Completion Year: 2008 - 2012 Reference Plan:

Other Stakeholders:

Total Project Cost (est.): \$2,000,000 If Checked below:

Full Funding has been identified for this project.

County Cost of Project: \$2,000,000 Board of Supervisors has approved funding of this project.

Source of Funds: TBD

Project Approval Status: This is a new request which will be studied to determine its need and feasibility prior to

proceeding.

\_\_ "x" indicates that the County cost of this project may be eligible for partially funding using of Public Facilities Fees.

<sup>\*</sup> Project titles indicated with an asterisk (\*) are a request for a County funding contribution to a joint public project effort. Budget Approval Status: This request will be studied to determine its funding sources prior to proceeding.

Fiscal Year 2007-2008



Project Nbr. **2002.017** 

2002.056

#### **Stanislaus Recovery Center Kitchen**

Board Priority: A healthy community

CIP Category: Future Project/Pending Analysis Location: Ceres

Lead Department: Behavioral Health & Recovery Services

Build a kitchen to serve the Stanislaus Recovery Center. Necessary to handle food and to clean

utensils at Stanislaus Recovery Center.

Start/Completion Year: 2008 - 2010 Reference Plan:

Other Stakeholders:

Total Project Cost (est.): \$750,000 If Checked below:

Full Funding has been identified for this project.

County Cost of Project: \$750,000 Board of Supervisors has approved funding of this project.

Source of Funds: Public Facilities Fees; TBD

x "x" indicates that the County cost of this project may be eligible for partially funding using of Public Facilities Fees.

\* Project titles indicated with an asterisk (\*) are a request for a County funding contribution to a joint public project effort.

Budget Approval Status: This request will be studied to determine its funding sources prior to proceeding.

Project Approval Status: This is a new request which will be studied to determine its need and feasibility prior to

proceeding.

Project Status:: Current in the planning phase.

### **Family Service Facility Master Plan**

Board Priority: A healthy community

CIP Category: Pending Implementation Location: Ceres

Lead Department: Child Support Services

Reconfigure or expand existing facility on Hackett Road, or lease additional facility, to increase space available to Community Services Agency, Department of Child Support Services, Alliance WorkNet, and WIC.

Start/Completion Year: 2008 - 2010 Reference Plan:

Other Stakeholders: Community Services Agency, Alliance WorkNet, Health Services Agency-

WIC Program

Total Project Cost (est.): \$200,000 If Checked below:

Full Funding has been identified for this project.

County Cost of Project: \$200,000 Board of Supervisors has approved funding of this project.

Source of Funds: To be determined

"x" indicates that the County cost of this project may be eligible for partially funding using of Public Facilities Fees.

\* Project titles indicated with an asterisk (\*) are a request for a County funding contribution to a joint public project effort.

Budget Approval Status: This request will be studied to determine its funding sources prior to proceeding.

Project Approval Status: This is a new request which will be studied to determine its need and feasibility prior to

proceeding.

Fiscal Year 2007-2008



Project Nbr. **2007.007** 

### **Community Services C-IV Technology**

Board Priority: A healthy community

CIP Category: Future Project/Pending Analysis Location: Countywide

Lead Department: Community Services Agency

Replace or upgrade computer equipment that has exhausted its useful life for over 600 machines, subject to the current APD process with regular County/State/Federal funding rations. Maintenance on the current machines will expire in Fiscal Year 2007-08.

on the carront mach	noo mii oxpiro ii i loodi 10	a. 2007 00.	
Start/Completion Year Other Stakeholders:	ar: 2008 - 2010	Reference Plan:	
Total Project Cost (ex County Cost of Proje Source of Funds:	,	If Checked below:  Full Funding has been identified for this project.  Board of Supervisors has approved funding of this project.	
<del></del>		eligible for partially funding using of Public Facilities Fees.	
Budget Approval Status:	This request will be studied	to determine its funding sources prior to proceeding.	
Project Approval Status:	This is a new request to be considered by the Board of Supervisors.		
Project Status::	Current in the planning phas	se.	

#### **Community Services Document Imaging System**

2007.006

Board Priority: A healthy community

Project Status::

CIP Category: Future Project/Pending Analysis Location: Countywide

Current in the planning phase.

Lead Department: Community Services Agency

Acquire hardware and software to digitally image all important paper documents, exclusive of C-IV documents, and reduce the storage and handling necessary to maintain paper copies.

Start/Completion Year: Other Stakeholders:	2008 - 2010	Reference Plan:		
Total Project Cost (est.): County Cost of Project: Source of Funds:	\$600,000 \$600,000	If Checked below:  Full Funding has been identified for this project.  Board of Supervisors has approved funding of this project.		
"x" indicates that the County cost of this project may be eligible for partially funding using of Public Facilities Fees.				
* Project titles indicated with an asterisk (*) are a request for a County funding contribution to a joint public project effort.				
Budget Approval Status: This request will be studied to determine its funding sources prior to proceeding.				
Project Approval Status: This	is a new request to be o	considered by the Board of Supervisors.		

Fiscal Year 2007-2008



Project Nbr.

#### Family Services Facility Security Upgrades

2002.057

Board Priority: A healthy community

CIP Category: Future Project/Pending Analysis Location: Ceres

Lead Department: Community Services Agency

Provide security improvements to the Community Services Agency, Child Support Services, Alliance WorkNet and WIC at the Hackett Road site. Improvements may include upgrade/expansion of access, camera systems, parking security and others.

Start/Completion Year: 2007 - 2012 Reference Plan:

Other Stakeholders: Department of Child Support Services, Alliance WorkNet and WIC

Total Project Cost (est.): \$300,000 If Checked below:

Full Funding has been identified for this project.

County Cost of Project: \$300,000 Board of Supervisors has approved funding of this project.

Source of Funds: TBD

"x" indicates that the County cost of this project may be eligible for partially funding using of Public Facilities Fees.

\* Project titles indicated with an asterisk (\*) are a request for a County funding contribution to a joint public project effort. Budget Approval Status: This request will be studied to determine its funding sources prior to proceeding.

Project Approval Status: This is a new request which will be studied to determine its need and feasibility prior to

proceeding.

Project Status:: Current in the planning phase.

### **Healthy Community Service Center, Turlock**

2006.131

Board Priority: A healthy community

CIP Category: Future Project/Pending Analysis Location: Turlock

Lead Department: Community Services Agency

Development of a 30,000 sq. ft. CSA outstation to serve customers in the south County area.

Start/Completion Year: 2012 - 2014 Reference Plan: Other Stakeholders: Healthy Community Partners

Total Project Cost (est.): \$3,750,000 If Checked below:

Full Funding has been identified for this project.

County Cost of Project: \$575,000 Board of Supervisors has approved funding of this project.

Source of Funds: To be determined

Project Approval Status: This is a new request to be considered by the Board of Supervisors.

<sup>&</sup>quot;x" indicates that the County cost of this project may be eligible for partially funding using of Public Facilities Fees.

<sup>\*</sup> Project titles indicated with an asterisk (\*) are a request for a County funding contribution to a joint public project effort.

Budget Approval Status: This request will be studied to determine its funding sources prior to proceeding.

Fiscal Year 2007-2008



Project Nbr.

#### Oakdale/Riverbank Community Services Facility

2002.058

Board Priority: A healthy community

CIP Category: Future Project/Pending Analysis Location: Riverbank

Lead Department: Community Services Agency

Partner to create a 13,000 sq. ft. Community Services Agency Customer Service office to serve the

Oakdale and Riverbank areas.

Start/Completion Year: 2007 - 2009 Reference Plan:

Other Stakeholders:

Total Project Cost (est.): \$198,000 If Checked below:

County Cost of Project: \$30,000 Board of Supervisors has approved funding of this project.

Source of Funds:

"x" indicates that the County cost of this project may be eligible for partially funding using of Public Facilities Fees.

\* Project titles indicated with an asterisk (\*) are a request for a County funding contribution to a joint public project effort. Budget Approval Status: This request will be studied to determine its funding sources prior to proceeding.

Project Approval Status: This is a new request which will be studied to determine its need and feasibility prior to

proceeding.

Project Status:: Current in the planning phase.

#### **Westside Community Service Facility**

2002.054

Board Priority: A healthy community

CIP Category: Future Project/Pending Analysis Location: Patterson

Lead Department: Community Services Agency

Lease of a 15,000 square foot Community Services Agency customer service office to serve the

Newman, Patterson, Westley area.

Start/Completion Year: 2015 - 2020 Reference Plan:

Other Stakeholders: Cities of Patterson, Westley and Newman; Healthy Community Partners

Total Project Cost (est.): \$680,000 If Checked below:

Full Funding has been identified for this project.

County Cost of Project: \$102,000 Board of Supervisors has approved funding of this project.

Source of Funds: State reimbursement of 85% consts; 15% TBD

"x" indicates that the County cost of this project may be eligible for partially funding using of Public Facilities Fees.

\* Project titles indicated with an asterisk (\*) are a request for a County funding contribution to a joint public project effort.

Budget Approval Status: This request will be studied to determine its funding sources prior to proceeding.

Project Approval Status: This is a new request which will be studied to determine its need and feasibility prior to

proceeding.

Fiscal Year 2007-2008



Project Nbr.

2007.013

#### Chiller Absorber Replacement at 830 Scenic Drive

Board Priority: A healthy community

CIP Category: Future Project/Pending Analysis Location: Modesto

Lead Department: Health Services Agency

Replace the absorber unit at the chiller at 830 Scenic Drive.

Start/Completion Year Other Stakeholders:	ar: 2008 - 2008	Reference Plan:		
Total Project Cost (e County Cost of Proje Source of Funds:	,	If Checked below:  Full Funding has been identified for this project.  Board of Supervisors has approved funding of this project.		
"x" indicates that the County cost of this project may be eligible for partially funding using of Public Facilities Fees.  * Project titles indicated with an asterisk (*) are a request for a County funding contribution to a joint public project effort.  Budget Approval Status: This request will be studied to determine its funding sources prior to proceeding.				
Project Approval Status:	This is a new request to be considered by the Board of Supervisors.			
Project Status::	Current in the planning phas	se.		

#### **Electronic Medical Records**

2007.011

Board Priority: A healthy community

CIP Category: Future Project/Pending Analysis Location: Countywide

Lead Department: Health Services Agency

Purchase of an Electronic Medical Records system and the associated equipment.

Start/Completion Year:
Other Stakeholders:

Residency Program; University of California at Davis; patients

Total Project Cost (est.):

County Cost of Project:

Source of Funds:

Seference Plan:
Reference Plan:
Reference Plan:
Residency Program; University of California at Davis; patients

### Checked below:
Full Funding has been identified for this project.
Board of Supervisors has approved funding of this project.

Project Approval Status: This is a new request to be considered by the Board of Supervisors.

<sup>&</sup>quot;x" indicates that the County cost of this project may be eligible for partially funding using of Public Facilities Fees.

<sup>\*</sup> Project titles indicated with an asterisk (\*) are a request for a County funding contribution to a joint public project effort.

Budget Approval Status: This request will be studied to determine its funding sources prior to proceeding.

Fiscal Year 2007-2008



Project Nbr.

#### Public Health Laboratory Negative Pressure/Bio-Safety Room

2003.005

Board Priority: A healthy community

CIP Category: Future Project/Pending Analysis Location: Modesto

Lead Department: Health Services Agency

Construct an isolated, negative pressure, bio-safety room within the Public Health Laboratory of approximately 150 square feet. Project will enhance employee and public safety.

Reference Plan: Start/Completion Year: 2009 - 2010 Other Stakeholders: If Checked below: Total Project Cost (est.): \$35,000 Full Funding has been identified for this project. \$35,000 County Cost of Project: Board of Supervisors has approved funding of this project. Source of Funds: To be determined "x" indicates that the County cost of this project may be eligible for partially funding using of Public Facilities Fees. \* Project titles indicated with an asterisk (\*) are a request for a County funding contribution to a joint public project effort. Budget Approval Status: This request will be studied to determine its funding sources prior to proceeding. Project Approval Status: This is a new request which will be studied to determine its need and feasibility prior to proceeding. Project Status:: Current in the planning phase.

### **Relocation of Central Scheduling Unit**

2007.012

Board Priority: A healthy community

CIP Category: Future Project/Pending Analysis Location: Modesto

Lead Department: Health Services Agency

Relocate Central Scheduling Unit from its existing space at 1030 Scenic Drive into 830 Scenic Drive at space vacated by Radiology. This move will provide backup power generation to maintain operations during power outages.

Start/Completion Year: 2007 - 2007 Reference Plan:

Other Stakeholders:

Total Project Cost (est.): \$100,000 If Checked below:

Full Funding has been identified for this project.

County Cost of Project: \$100,000 Board of Supervisors has approved funding of this project.

Source of Funds:

Project Approval Status: This is a new request to be considered by the Board of Supervisors.

<sup>&</sup>quot;x" indicates that the County cost of this project may be eligible for partially funding using of Public Facilities Fees.

<sup>\*</sup> Project titles indicated with an asterisk (\*) are a request for a County funding contribution to a joint public project effort.

Budget Approval Status: This request will be studied to determine its funding sources prior to proceeding.

# **Stanislaus County**





A strong local economy

## **COUNTY DEPARTMENTS**

Alliance WorkNet CEO-Economic Development Library



#### A STRONG LOCAL ECONOMY

#### Introduction

An important role that County government can play in creating a strong local economy is to promote, protect, and sustain our agricultural economies while providing for broader, more diversified economic opportunities that will strengthen our local economy and provide for a better, more stable, quality of life for our residents. Helping to facilitate the creation of jobs for the people of Stanislaus County is imperative for the community to prosper and grow. Finding ways to highlight our community's rich agricultural traditions as a positive tourism location and facilitating regional approaches to tourism will bring new revenue to our county. Ensuring that all people have the knowledge and ability to access the internet and providing a solid Information Technology (I.T.) infrastructure, to support E-government are vital aspects to preparing our workforce and improving the attractiveness of Stanislaus County as a place to locate new business.

The Chief Executive Office – Economic Development Budget Unit works proactively with cities, developers, businesses and the community to support the Board's priority of a Strong Local Economy by promoting Stanislaus County as an excellent place to live, do business and visit. The unit also facilitates technology initiatives that promote community access, training, and workforce development. The Alliance WorkNet provides a wide range of employment and training services to the community through a variety of programs funded under the Workforce Investment Act (WIA). To assist area employers, the Alliance WorkNet has Business Services Representatives who visit area businesses in the effort to help them with their employment needs as well as retention, expansion, business counseling, and other services. The Stanislaus County Library provides educational and recreational opportunities to the community. The community has access to reference and reader's advisory help, weekly story times at all branches and children's programs throughout the year. Online databases and reference services are available at any time from any Internet link.

The following section lists those Capital Improvement Plan projects that support the Board of Supervisors' priority of "A strong local economy" based on the lead department assigned to each project. A summary of the projects by department is followed by a detailed listing of the individual project information, provided in implementation category order.

Specific information for any project may be located by referencing the indices provided in the back of this document.

Pictures from top to bottom: Modesto Main Library, MTC Distributing, Crows Landing Air Facility, and Nick W. Blom Salida Regional Library.



# A strong local economy

			Estimated	Project Cost
	N	lbr. Projects	Total Cost	County Cost
Chief Exec	utive Office/Economic Development			
Approved/F	unded			
2002.347	Crows Landing Air Facility Master Development Pla	ın	\$500,000	\$500,000
Future Proje	ect/Pending Analysis			
2002.350	Crows Landing Air Facility Runway Improvements		\$1,000,000	\$100,000
Total - Chief Executive Office/Economic Development		t 2	\$1,500,000	\$600,000
<u>Library</u>				
Pending Im	plementation			
2007.024	Library Master Plan Update		\$150,000	\$150,000
Future Proje	ect/Pending Analysis			
2006.003	Replace Entrance Canopy at Salida Regional Libra	ry	\$1,000,000	\$1,000,000
2007.014	Salida Regional Library - Phase III Improvements		\$800,000	\$800,000
Total - Li	brary	3	\$1,950,000	\$1,950,000
TOTAL - A strong local economy Priority		5	\$3,450,000	\$2,550,000

Fiscal Year 2007-2008

Source of Funds:



Project Nbr.

### Crows Landing Air Facility Master Development Plan

2002.347

Board Priority: A strong local economy

CIP Category: Approved/Funded Location: Crows Landing

Lead Department: Chief Executive Office/Economic Development

The Crows Landing Air Facility is an economic development asset to the county, located adjacent to the I-5 corridor. County staff are currently working with a multi-disciplinary team and development community toward the redevelopment of this location.

Start/Completion Year: 2006 - 2009 Reference Plan:

Other Stakeholders: County Planning, Redevelopment, Public Works, Environmental

Resources, County Counsel

Total Project Cost (est.): \$500,000 If Checked below:

**x** Full Funding has been identified for this project.

County Cost of Project: \$500,000  $\boxed{\mathbf{x}}$  Board of Supervisors has approved funding of this project.

Agricultural Outlease of Crows Landing Air Facility properties (1,112 ac.)

"x" indicates that the County cost of this project may be eligible for partially funding using of Public Facilities Fees.

\* Project titles indicated with an asterisk (\*) are a request for a County funding contribution to a joint public project effort.

Budget Approval Status: Project budget has been reviewed and approved by the Board of Supervisors.

Project Approval Status: Project concept has been reviewed and approved by the Board of Supervisors.

Project Status:: Project plan currently being developed and pending approval by Board.

#### **Crows Landing Air Facility Runway Improvements**

2002.350

Board Priority: A strong local economy

CIP Category: Future Project/Pending Analysis Location: Crows Landing

Lead Department: Chief Executive Office/Economic Development

The Board of Supervisors is studying the possibility and viability of an inland port - short haul rail element as intermodal component to this industrial and business park development location, retaining the shorter aviation runway.

Start/Completion Year: 2010 - 2012 Reference Plan:

Other Stakeholders: Public Works, Planning, Redevelopment

Total Project Cost (est.): \$1,000,000 If Checked below:

County Cost of Project: \$100,000 Full Funding has been identified for this project.

Board of Supervisors has approved funding of this pro

County Cost of Project: \$100,000 Board of Supervisors has approved funding of this project.

Source of Funds: Potential CalTrans Aviation Grant (\$900,000); Agricultural property outlease

(1,112 ac.)(\$100,000)

"x" indicates that the County cost of this project may be eligible for partially funding using of Public Facilities Fees.

\* Project titles indicated with an asterisk (\*) are a request for a County funding contribution to a joint public project effort.

Budget Approval Status: This request will be studied to determine its funding sources prior to proceeding.

Project Approval Status: This is a new request which will be studied to determine its need and feasibility prior to

proceeding.

Project Status:: Project plan currently being developed and pending approval by Board.

Fiscal Year 2007-2008



Project Nbr. **2007.024** 

#### **Library Master Plan Update**

Board Priority: A strong local economy

CIP Category: Pending Implementation Location: Countywide

Lead Department: Library

Review the needs of the County Library system and update the Library Facilities Master Plan last approved by the Board of Supervisors in 2001.

Reference Plan: Start/Completion Year: 2007 - 2009 Other Stakeholders: If Checked below: Total Project Cost (est.): \$150,000 Full Funding has been identified for this project. County Cost of Project: \$150,000 Board of Supervisors has approved funding of this project. Source of Funds: **Budgeted Library funds** "x" indicates that the County cost of this project may be eligible for partially funding using of Public Facilities Fees. \* Project titles indicated with an asterisk (\*) are a request for a County funding contribution to a joint public project effort. Budget Approval Status: This request will be studied to determine its funding sources prior to proceeding. Project Approval Status: This is a new request to be considered by the Board of Supervisors.

#### Replace Entrance Canopy at Salida Regional Library

2006.003

Board Priority: A strong local economy

CIP Category: Future Project/Pending Analysis Location: Salida

Current in the planning phase.

Lead Department: Library

Project Status::

Replace the outdoor patio canopy at the entrance of the Nick W. Blom Salida Regional Library. The existing structure is deteriorating after 30+ years of exposure and will require replacement.

Start/Completion Year: 2007 - 2008 Reference Plan: County Library Facilities Master Plan, 2001

Other Stakeholders: Library

Total Project Cost (est.): \$1,000,000 If Checked below:

Full Funding has been identified for this project.

County Cost of Project: \$1,000,000 Board of Supervisors has approved funding of this project.

Source of Funds: To be determined

"x" indicates that the County cost of this project may be eligible for partially funding using of Public Facilities Fees.

\* Project titles indicated with an asterisk (\*) are a request for a County funding contribution to a joint public project effort.

Budget Approval Status: This is a new request to be considered by the Board of Supervisors.

Project Approval Status: This is a new request to be considered by the Board of Supervisors.

Project Status:: Project plan currently being developed and pending approval by Board.

Fiscal Year 2007-2008



Project Nbr. **2007.014** 

### Salida Regional Library - Phase III Improvements

Board Priority: A strong local economy

CIP Category: Future Project/Pending Analysis Location: Salida

Lead Department: Library

Design and remodel exterior woodwork, interior staff restrooms, lobby and expansion space for

offices uses, parking lot repair.

Start/Completion Year: 2007 - 2009 Reference Plan: County Library Facilities Master Plan, 2001

Other Stakeholders:

Total Project Cost (est.): \$800,000 If Checked below:

X Full Funding has been identified for this project.

County Cost of Project: \$800,000 Board of Supervisors has approved funding of this project.

Source of Funds: Sale of ROW to Caltrans; balance of COPs 2004B

"x" indicates that the County cost of this project may be eligible for partially funding using of Public Facilities Fees.

Project Approval Status: This is a new request to be considered by the Board of Supervisors.

<sup>\*</sup> Project titles indicated with an asterisk (\*) are a request for a County funding contribution to a joint public project effort.


Budget Approval Status: This request will be studied to determine its funding sources prior to proceeding.

# **Stanislaus County**





A strong agricultural economy/heritage



## **COUNTY DEPARTMENTS**

Agricultural Commissioner Cooperative Extension



#### A STRONG AGRICULTURAL ECONOMY/HERITAGE

#### Introduction

Recognizing the vital role that agriculture plays in our community, the Stanislaus County Board of Supervisors adopted a new priority to support our county's strong agriculture economy and heritage. Agriculture is the County's number one industry generating close to \$2 billion a year in agriculture income. Farmland conversion, air pollution, soil salinity and drainage, and agricultural water supply and water quality are major issues to be addressed if Stanislaus County is to remain an important and vital agriculture area. Equally important is the preservation of our unique agriculture heritage.

The Agricultural Commissioner's Office supports and protects the well being of agriculture and the community through the oversight of pesticide application, storage of agricultural products, certification of exports, prevention of the entry and spread of harmful insects, weeds, and plant diseases and the certification of agricultural product quality. The University of California Cooperative Extension conducts research and educational programs tailored to the needs of Stanislaus County, and provides oversight of 4H youth development programs. These programs are critical to preserving and protecting agriculture in our community and supporting the growth of our agriculture industry of tomorrow.

The following section lists those Capital Improvement Plan projects that support the Board of Supervisors' priority of "A strong agricultural economy/heritage" based on the lead department assigned to each project. A summary of the projects by department is followed by a detailed listing of the individual project information, provided in implementation category order.

Specific information for any project may be located by referencing the indices provided in the back of this document.

Pictures from top to bottom: Stanislaus County Agricultural Center, Ag Center Parking Lot and Road with Test Vineyard, Ag Center/Stanislaus Building, and an Ag Inspector.



# A strong agricultural economy/heritage

		Estimated	Project Cost
	Nbr. Projects	Total Cost	County Cost
Cooperative Extension			
Pending Implementation			
2002.052 Agricultural Center Perimeter Parking and Road		\$280,000	\$280,000
Total - Cooperative Extension	1	\$280,000	\$280,000
TOTAL - A strong agricultural economy/heritage Priority		\$280,000	\$280,000

Fiscal Year 2007-2008



Project Nbr. **2002.052** 

Agricultural Center Perimeter Parking and Road

Board Priority: A strong agricultural economy/heritage

CIP Category: Pending Implementation Location: Ceres

Lead Department: Cooperative Extension

Engineering and development of additional surface parking and a perimeter roadway at the

Agricultural Center

Start/Completion Year: 2005 - 2007 Reference Plan: Agricultural Center Plan

Other Stakeholders: Agricultural Commissioner; Environmental Resources; USDA; Cal Food

& Agriculture

Total Project Cost (est.): \$280,000 If Checked below:

Full Funding has been identified for this project.

County Cost of Project: \$280,000 Board of Supervisors has approved funding of this project.

Source of Funds: County General Funds; Public Facilities Fees

**x** "x" indicates that the County cost of this project may be eligible for partially funding using of Public Facilities Fees.

\* Project titles indicated with an asterisk (\*) are a request for a County funding contribution to a joint public project effort.

Budget Approval Status: This is a new request to be considered by the Board of Supervisors.

Project Approval Status: Project concept has been reviewed and approved by the Board of Supervisors.

# **Stanislaus County**





# A well-planned infrastructure system

### **COUNTY DEPARTMENTS**

Environmental Resources/Parks
Planning and Community Development
Public Works



#### A WELL-PLANNED INFRASTRUCTURE SYSTEM

#### Introduction

A well-planned infrastructure is essential to the quality of life for the residents of Stanislaus County and to the maintenance and expansion of a robust economy. A clean water source is imperative for sustaining our agricultural and industrial economies, as well as the natural environment. Improving water quality and availability and promoting effective liquid and solid waste disposal will improve not only the quality of life for our residents, but also protect our natural resources. Developing a regional approach to transportation circulation will help improve residents' ability to navigate through the community, and support the movement of goods and services.

The Department of Environmental Resources strives to improve the quality of life for our community through education, investigation and inspection services in Hazardous Materials, Solid Waste Management, Code Enforcement, Environmental Health and Milk and Dairy. The Parks and Recreation Department acquires, develops and maintains recreation areas serving every segment of society, including the disabled and the economically disadvantaged in ways that will provide the best possible experience for people to enjoy the outdoors at the most reasonable costs. The Planning and Community Development Department provides information and assistance to the general public on land use issues and implements and finances redevelopment projects in blighted areas of the County. The Public Works Department provides building permit services, regional transportation planning, construction and management of roads and bridges, landfill services and incineration of municipal solid waste, and operation of inter-city transit services.

The following section lists those Capital Improvement Plan projects that support the Board of Supervisors' priority of "A well-planned infrastructure system" based on the lead department assigned to each project. A summary of the projects by department is followed by a detailed listing of the individual project information, provided in implementation category order.

Specific information for any project may be located by referencing the indices provided in the back of this document.

Pictures from top to bottom: Ladd and Carver Road Widening, Frank Raines Park Fence, Paving and Stripping Road and the Robertson Road Sewer Line Installation.



# A well-planned infrastructure system

		<u>Estimated</u>	<b>Estimated Project Cost</b>	
	Nbr. Projects	Total Cost	County Cost	
Environme	ental Resources/Landfill			
Approved/F	unded			
2007.023	Fink Road Landfill Perimeter Litter Fence	\$415,000	\$415,000	
2007.029	Fink Road Landfill Knuckle Boom	\$140,000	\$140,000	
2007.031	Fink Road Landfill Municipal Solid Waste Cell 5 Design	\$1,500,000	\$1,500,000	
Future Proj	ect/Master Planned			
2007.022	Fink Road Landfill on Site Water System	\$750,000	\$750,000	
2007.027	Fink Road Landfill Ash Cell 4 Construction	\$4,500,000	\$4,500,000	
2007.028	Fink Road Landfill Ash Cell 4 Design	\$1,500,000	\$1,500,000	
2007.030	Fink Road Landfill Municipal Solid Waste Cell 5 Construction	\$4,500,000	\$4,500,000	
2007.059	Fink Road Landfill Interior Expansion Design	\$1,500,000	\$1,500,000	
2007.060	Fink Road Landfill Interior Expansion Construction	\$4,500,000	\$4,500,000	
Future Proj	ect/Pending Analysis			
2006.156	Fink Road Landfill Recycling Center	\$5,750,000	\$5,750,000	
2006.199	Fink Road Landfill Biomass Facility	\$250,000	\$250,000	
2007.025	Geer Road Transfer Station	\$2,500,000	\$2,500,000	
Total - Eı	nvironmental Resources/Landfill 12	\$27,805,000	\$27,805,000	
Parks and	Recreation			
Approved/F	unded			
2002.082	Woodward Reservoir Park Improvements	\$5,000,000	\$3,000,000	
2002.101	Parklawn Park Improvements Phase I	\$290,000	\$290,000	
2003.003	Frank Raines Regional Park Water System Improvements	\$850,000	\$850,000	
2007.026	Heron Point Project	\$1,500,000	\$0	
Pending Im	plementation			
2002.084	Frank Raines Off Highway Vehicle Park Fence	\$1,000,000	\$800,000	
2003.023	Empire Neighborhood Park Community Pool	\$2,745,000	\$2,745,000	
Future Proj	ect/Master Planned			
2002.079	New Salida Park Development	\$2,700,000	\$1,500,000	
2002.085	Modesto Reservoir Park Improvements	\$2,000,000	\$2,000,000	
2002.087	Las Palmas Fishing Access and Riparian Restoration	\$175,000	\$150,000	
2002.089	Hickman Neighborhood Park Property Acquisition and Development	\$4,000,000	\$350,000	

2002.093   Shiloh Fishing Access Development   \$350,000   \$350,000   2002.095   Burbank Paradise Park Improvements   \$500,000   \$120,000   2002.096   Hatch Park Improvements   \$5,000,000   \$2,000,000   2002.097   Frank Raines Regional Park Upgrade   \$2,000,000   \$3,000,000   2002.099   New South County Regional Park Property Acquisition   \$3,000,000   \$3,000,000   2002.102   Fairview Park Improvements   \$1,000,000   \$500,000   2002.102   Fairview Park Improvements   \$3,000,000   \$5,000,000   2003.004   Modesto Reservoir Water Ski Facility   \$500,000   \$5,000,000   \$5,000,000   \$0					
2002.096         Hatch Park Improvements         \$5,000,000         \$5,000,000           2002.097         Frank Raines Regional Park Upgrade         \$2,000,000         \$2,000,000           2002.1099         New South County Regional Park Property Acquisition         \$3,000,000         \$3,000,000           2002.100         Mono Park Improvements         \$1,000,000         \$5,000,000           2002.103         Laird Regional Park Improvements         \$5,000,000         \$5,000,000           2003.004         Modesto Reservoir Water Ski Facility         \$500,000         \$5,000,000           Future Project/Pending Analysis           2007.061         Parklawn Park Improvements Phase II         \$2,000,000         \$2,000,000           Planning/Community Development           Approved/Fuded           2007.062         Keyes Storm Drain Improvements Phase II         \$17,000,000         \$15,000,000           Future Project/Pending Analysis           2002.049         Empire Sewer, Storm Drain and Sidewalk Improvements         \$9,800,000         \$6,800,000           Future Project/Pending Analysis           2002.044         West Modesto Sewer, Storm Drain, Sidewalk Infrastructure         \$51,500,000         \$6,300,000           Total - Planning/Community Development	2002.093	Shiloh Fishing Access Development	\$350,000	\$350,000	
2002.097   Frank Raines Regional Park Upgrade   \$2,000,000   \$2,000,000   2002.099   New South County Regional Park Property Acquisition   \$3,000,000   \$3,000,000   2002.102   Fairview Park Improvements   \$1,000,000   \$5,000,000   2002.103   Laird Regional Park Improvements   \$5,000,000   \$5,000,000   2003.004   Modesto Reservoir Water Ski Facility   \$500,000	2002.095	Burbank Paradise Park Improvements	\$500,000	\$120,000	
2002.099   New South County Regional Park Property Acquisition   \$3,000,000   \$3,000,000   2002.100   Mono Park Improvements   \$1,000,000   \$500,000   2002.102   Eairview Park Improvements   \$5,000,000   \$500,000   2002.103   Laird Regional Park Improvements   \$5,000,000   \$500,000   2003.004   Modesto Reservoir Water Ski Facility   \$500,000   \$500,000   \$500,000   \$2,000,000	2002.096	Hatch Park Improvements	\$5,000,000	\$5,000,000	
2002.100   Mono Park Improvements   \$1,000,000   \$500,000   2002.102   Fairview Park Improvements   \$3,000,000   \$3,000,000   2002.103   Laird Regional Park Improvements   \$5,000,000   \$5,000,000   \$5,000,000   \$5,000,000   \$5,000,000   \$6,000,000	2002.097	Frank Raines Regional Park Upgrade	\$2,000,000	\$2,000,000	
2002.102	2002.099	New South County Regional Park Property Acquisition	\$3,000,000	\$3,000,000	
2002.103	2002.100	Mono Park Improvements	\$1,000,000	\$500,000	
2003.004         Modesto Reservoir Water Ski Facility         \$500,000         \$500,000           Future Project/Pending Analysis           2007.061         Parklawn Park Improvements Phase II         \$2,000,000         \$2,000,000           Total - Parks and Recreation         20         \$42,610,000         \$33,155,000           Planning/Community Development           Approved/Funded           2007.062         Keyes Storm Drain Improvements Phase II         \$17,000,000         \$15,000,000           Future Project/Master Planned           2002.049         Empire Sewer, Storm Drain and Sidewalk Improvements         \$9,800,000         \$9,800,000           Future Project/Pending Analysis           2002.044         West Modesto Sewer, Storm Drain, Sidewalk Infrastructure         \$51,500,000         \$51,500,000           Total - Planning/Community Development         3         \$76,300,000         \$76,300,000           Public Works/Roads and Traffic           Approved/Funded           2006.012         McHenry Avenue at Stanislaus River Seismic Bridge Repair         \$18,164,594         \$1,816,459           2006.026         Road Maintenance Asphalt Paving by Local Forces Program         \$400,000         \$400,000	2002.102	Fairview Park Improvements	\$3,000,000	\$3,000,000	
Future Project/Pending Analysis           2007.061         Parklawn Park Improvements Phase II         \$2,000,000         \$2,000,000           Total - Parks and Recreation         20         \$42,610,000         \$33,155,000           Planning/Community Development           2007.062         Keyes Storm Drain Improvements Phase II         \$17,000,000         \$15,000,000           Future Project/Master Planned           2002.049         Empire Sewer, Storm Drain and Sidewalk Improvements         \$9,800,000         \$9,800,000           Future Project/Pending Analysis           2002.044         West Modesto Sewer, Storm Drain, Sidewalk Infrastructure         \$51,500,000         \$51,500,000           Total - Planning/Community Development         3         \$78,300,000         \$76,300,000           Public Works/Roads and Traffic           Approved/Funded           2006.012         McHenry Avenue at Stanislaus River Seismic Bridge Repair         \$18,164,594         \$1,816,459           2006.012         McHenry Avenue at Stanislaus River Seismic Bridge Repair         \$180,000         \$400,000           2006.026         Road Maintenance Grinding Program 2007         \$100,000         \$9,000,000           2006.036         Keyes Improvement Project Phase 2	2002.103	Laird Regional Park Improvements	\$5,000,000	\$5,000,000	
2007.061         Parklawn Park Improvements Phase II         \$2,000,000         \$2,000,000           Total - Parks and Recreation         20         \$42,610,000         \$33,155,000           Planning/Community Development           Approved/F-unded           2007.062         Keyes Storm Drain Improvements Phase II         \$17,000,000         \$15,000,000           Future Project/Master Planned           2002.049         Empire Sewer, Storm Drain and Sidewalk Improvements         \$9,800,000         \$9,800,000           Future Project/Pending Analysis           2002.044         West Modesto Sewer, Storm Drain, Sidewalk Infrastructure         \$51,500,000         \$51,500,000           Total - Planning/Community Development         3         \$78,300,000         \$76,300,000           Public Works/Roads and Traffic           Approved/Funded           2006.012         McHenry Avenue at Stanislaus River Seismic Bridge Repair         \$18,164,594         \$1,816,459           2006.012         McHenry Avenue at Stanislaus River Seismic Bridge Repair         \$400,000         \$400,000           2006.026         Road Maintenance Asphalt Paving by Local Forces Program         \$400,000         \$100,000           2006.026         Road Maintenance - Gr	2003.004	Modesto Reservoir Water Ski Facility	\$500,000	\$500,000	
Total - Parks and Recreation         20         \$42,610,000         \$33,155,000           Planning/Community Development           2007.062         Keyes Storm Drain Improvements Phase II         \$17,000,000         \$15,000,000           Future Project/Master Planned           2002.049         Empire Sewer, Storm Drain and Sidewalk Improvements         \$9,800,000         \$9,800,000           Future Project/Pending Analysis           2002.044         West Modesto Sewer, Storm Drain, Sidewalk Infrastructure         \$51,500,000         \$51,500,000           Total - Planning/Community Development         3         \$78,300,000         \$51,500,000           Public Works/Roads and Traffic           Approved/Funded           2006.012         McHenry Avenue at Stanislaus River Seismic Bridge Repair         \$18,164,594         \$1,816,459           2006.017         Road Maintenance Asphalt Paving by Local Forces Program         \$400,000         \$400,000           2006.026         Road Maintenance - Grinding Program 2007         \$100,000         \$9,000,000           2006.038         McHenry Avenue at Ladd Road Traffic Signals         \$1,793,254         \$1,793,254           2006.088         Geer Road at Santa Fe Avenue Traffic Signals         \$2,247,697         \$2,247,697	Future Proj	ect/Pending Analysis			
Planning/Community Development           Approved/Funded         2007.062         Keyes Storm Drain Improvements Phase II         \$17,000,000         \$15,000,000           Future Project/Master Planned         2002.049         Empire Sewer, Storm Drain and Sidewalk Improvements         \$9,800,000         \$9,800,000           Future Project/Pending Analysis           2002.044         West Modesto Sewer, Storm Drain, Sidewalk Infrastructure         \$51,500,000         \$51,500,000           Total - Planning/Community Development         3         \$78,300,000           Public Works/Roads and Traffic           Approved/Funded           2006.012         McHenry Avenue at Stanislaus River Seismic Bridge Repair         \$18,164,594         \$1,816,459           2006.017         Road Maintenance Asphalt Paving by Local Forces Program 2007         \$100,000         \$400,000           2006.026         Road Maintenance - Grinding Program 2007         \$100,000         \$9,000,000           2006.038         Keyes Improvement Project Phase 2         \$9,000,000         \$9,000,000           2006.081         Geer Road at Santa Fe Avenue Traffic Signals         \$1,793,254         \$1,793,254           2006.085         Santa Fe Avenue at Hatch Road Traffic Signals         \$2,247,697         \$2,249,697	2007.061	Parklawn Park Improvements Phase II	\$2,000,000	\$2,000,000	
Approved/Funded         2007.062         Keyes Storm Drain Improvements Phase II         \$17,000,000         \$15,000,000           Future Project/Master Planned         2002.049         Empire Sewer, Storm Drain and Sidewalk Improvements         \$9,800,000         \$9,800,000           Future Project/Pending Analysis         2002.044         West Modesto Sewer, Storm Drain, Sidewalk Infrastructure         \$51,500,000         \$51,500,000           Total - Planning/Community Development         3         \$78,300,000         \$76,300,000           Public Works/Roads and Traffic         Approved/Funded           2006.012         McHenry Avenue at Stanislaus River Seismic Bridge Repair         \$18,164,594         \$1,816,459           2006.017         Road Maintenance Asphalt Paving by Local Forces Program 2007         \$400,000         \$400,000           2006.026         Road Maintenance - Grinding Program 2007         \$100,000         \$9,000,000           2006.038         McHenry Avenue at Ladd Road Traffic Signals         \$1,793,254         \$1,793,254           2006.080         Geer Road at Santa Fe Avenue Traffic Signals         \$2,247,697         \$2,249,697           2006.085         Santa Fe Avenue at Hatch Road Traffic Signals         \$2,038,871         \$2,038,871           2006.087         Geer Road at Signal Traffic Signals         \$2,038,871         \$2,038,871 <td>Total - Pa</td> <td>arks and Recreation 20</td> <td>\$42,610,000</td> <td>\$33,155,000</td>	Total - Pa	arks and Recreation 20	\$42,610,000	\$33,155,000	
Future Project/Master Planned         \$15,000,000         \$15,000,000         \$15,000,000         \$15,000,000         \$15,000,000         \$15,000,000         \$9,800,000         \$9,800,000         \$9,800,000         \$9,800,000         \$9,800,000         \$9,800,000         \$9,800,000         \$9,800,000         \$9,800,000         \$15,500,000         \$51,500,000 <th colsp<="" td=""><td>Planning/0</td><td>Community Development</td><td></td><td></td></th>	<td>Planning/0</td> <td>Community Development</td> <td></td> <td></td>	Planning/0	Community Development		
Future Project/Master Planned           2002.049         Empire Sewer, Storm Drain and Sidewalk Improvements         \$9,800,000         \$9,800,000           Future Project/Pending Analysis           2002.044         West Modesto Sewer, Storm Drain, Sidewalk Infrastructure         \$51,500,000         \$51,500,000           Total - Planning/Community Development         3         \$78,300,000         \$76,300,000           Public Works/Roads and Traffic           Approved/Funded           2006.012         McHenry Avenue at Stanislaus River Seismic Bridge Repair         \$18,164,594         \$1,816,459           2006.017         Road Maintenance Asphalt Paving by Local Forces Program 2007         \$400,000         \$400,000           2006.026         Road Maintenance Grinding Program 2007         \$100,000         \$100,000           2006.048         Keyes Improvement Project Phase 2         \$9,000,000         \$9,000,000           2006.081         McHenry Avenue at Ladd Road Traffic Signals         \$1,793,254         \$1,793,254           2006.082         Geer Road at Santa Fe Avenue Traffic Signals         \$2,247,697         \$2,247,697           2006.085         Santa Fe Avenue at Hatch Road Traffic Signals         \$2,038,871         \$2,038,871           2006.086         Geer Road at Servi	Approved/F	unded			
Future Project/Pending Analysis         \$9,800,000         \$9,800,000           2002.044         West Modesto Sewer, Storm Drain, Sidewalk Infrastructure         \$51,500,000         \$51,500,000           Total - Planning/Community Development         3         \$78,300,000         \$76,300,000           Public Works/Roads and Traffic           Approved/Funded           2006.012         McHenry Avenue at Stanislaus River Seismic Bridge Repair         \$18,164,594         \$1,816,459           2006.017         Road Maintenance Asphalt Paving by Local Forces Program 2007         \$400,000         \$400,000           2006.026         Road Maintenance - Grinding Program 2007         \$100,000         \$100,000           2006.081         Keyes Improvement Project Phase 2         \$9,000,000         \$9,000,000           2006.083         McHenry Avenue at Ladd Road Traffic Signals         \$1,793,254         \$1,793,254           2006.084         Geer Road at Santa Fe Avenue Traffic Signals         \$2,247,697         \$2,247,697           2006.085         Santa Fe Avenue at Hatch Road Traffic Signals         \$2,038,871         \$2,038,871           2006.087         Geer Road at Service Road Traffic Signals         \$2,038,811         \$2,038,811           2006.098         Geer Road at Whitmore Avenue Traffic Signals         \$1,547,697 <t< td=""><td>2007.062</td><td>Keyes Storm Drain Improvements Phase II</td><td>\$17,000,000</td><td>\$15,000,000</td></t<>	2007.062	Keyes Storm Drain Improvements Phase II	\$17,000,000	\$15,000,000	
Puture Project/Pending Analysis   2002.044   West Modesto Sewer, Storm Drain, Sidewalk Infrastructure   \$51,500,000   \$51,500,000     Total - Planning/Community Development   3   \$78,300,000   \$76,300,000     Public Works/Roads and Traffic	Future Proj	ect/Master Planned			
2002.044         West Modesto Sewer, Storm Drain, Sidewalk Infrastructure         \$51,500,000         \$51,500,000           Total - Planning/Community Development         3         \$78,300,000         \$76,300,000           Public Works/Roads and Traffic           Approved/Funded           2006.012         McHenry Avenue at Stanislaus River Seismic Bridge Repair         \$18,164,594         \$1,816,459           2006.021         Road Maintenance Asphalt Paving by Local Forces Program 2007         \$400,000         \$400,000           2006.026         Road Maintenance - Grinding Program 2007         \$100,000         \$9,000,000           2006.084         Keyes Improvement Project Phase 2         \$9,000,000         \$9,000,000           2006.085         McHenry Avenue at Ladd Road Traffic Signals         \$1,793,254         \$1,793,254           2006.085         Geer Road at Santa Fe Avenue Traffic Signals         \$2,247,697         \$2,249,697           2006.086         Albers Road at Milnes Road Traffic Signals         \$2,038,871         \$2,038,871           2006.087         Geer Road at Service Road Traffic Signals         \$2,038,811         \$2,038,811           2006.088         Geer Road at Whitmore Avenue Traffic Signals         \$1,547,697         \$1,547,697           2006.090         Las Palmas Avenue at Elm Avenue Traff	2002.049	Empire Sewer, Storm Drain and Sidewalk Improvements	\$9,800,000	\$9,800,000	
Total - Planning/Community Development         3         \$78,300,000         \$76,300,000           Public Works/Roads and Traffic         Approved/Funded           2006.012         McHenry Avenue at Stanislaus River Seismic Bridge Repair         \$18,164,594         \$1,816,459           2006.017         Road Maintenance Asphalt Paving by Local Forces Program 2007         \$400,000         \$400,000           2006.026         Road Maintenance - Grinding Program 2007         \$100,000         \$100,000           2006.048         Keyes Improvement Project Phase 2         \$9,000,000         \$9,000,000           2006.083         McHenry Avenue at Ladd Road Traffic Signals         \$1,793,254         \$1,793,254           2006.084         Geer Road at Santa Fe Avenue Traffic Signals         \$2,247,697         \$2,247,697           2006.085         Santa Fe Avenue at Hatch Road Traffic Signals         \$2,038,871         \$2,038,871           2006.086         Albers Road at Milnes Road Traffic Signals         \$2,038,811         \$2,038,811           2006.087         Geer Road at Service Road Traffic Signals         \$2,038,811         \$2,038,811           2006.090         Las Palmas Avenue at Elm Avenue Traffic Signals         \$1,547,697         \$1,547,697           2006.091         Las Palmas Avenue at Sycamore Avenue Traffic Signals         \$1,547,697	Future Proj	ect/Pending Analysis			
Public Works/Roads and Traffic           Approved/Funded           2006.012         McHenry Avenue at Stanislaus River Seismic Bridge Repair         \$18,164,594         \$1,816,459           2006.017         Road Maintenance Asphalt Paving by Local Forces Program 2007         \$400,000         \$400,000           2006.026         Road Maintenance - Grinding Program 2007         \$100,000         \$100,000           2006.048         Keyes Improvement Project Phase 2         \$9,000,000         \$9,000,000           2006.083         McHenry Avenue at Ladd Road Traffic Signals         \$1,793,254         \$1,793,254           2006.084         Geer Road at Santa Fe Avenue Traffic Signals         \$2,247,697         \$2,247,697           2006.085         Santa Fe Avenue at Hatch Road Traffic Signals         \$2,247,697         \$2,249,697           2006.086         Albers Road at Milnes Road Traffic Signals         \$2,038,871         \$2,038,871           2006.087         Geer Road at Service Road Traffic Signals         \$2,038,811         \$2,038,811           2006.098         Geer Road at Whitmore Avenue Traffic Signals         \$1,547,697         \$1,547,697           2006.091         Las Palmas Avenue at Elm Avenue Traffic Signals         \$1,547,697         \$1,547,697           2006.117         SR 99 at Hammett Road Interchange Project Study Rep	2002.044	West Modesto Sewer, Storm Drain, Sidewalk Infrastructure	\$51,500,000	\$51,500,000	
Approved/Funded           2006.012         McHenry Avenue at Stanislaus River Seismic Bridge Repair         \$18,164,594         \$1,816,459           2006.017         Road Maintenance Asphalt Paving by Local Forces Program 2007         \$400,000         \$400,000           2006.026         Road Maintenance Grinding Program 2007         \$100,000         \$100,000           2006.048         Keyes Improvement Project Phase 2         \$9,000,000         \$9,000,000           2006.083         McHenry Avenue at Ladd Road Traffic Signals         \$1,793,254         \$1,793,254           2006.084         Geer Road at Santa Fe Avenue Traffic Signals         \$2,247,697         \$2,247,697           2006.085         Santa Fe Avenue at Hatch Road Traffic Signals         \$2,247,697         \$2,249,697           2006.086         Albers Road at Milnes Road Traffic Signals         \$2,038,871         \$2,038,871           2006.087         Geer Road at Service Road Traffic Signals         \$2,038,811         \$2,038,811           2006.098         Geer Road at Whitmore Avenue Traffic Signals         \$1,547,697         \$1,547,697           2006.099         Las Palmas Avenue at Elm Avenue Traffic Signals         \$1,547,697         \$1,547,697           2006.117         SR 99 at Hammett Road Interchange Project Study Report         \$450,000         \$0	Total - Pl	anning/Community Development 3	\$78,300,000	\$76,300,000	
2006.012       McHenry Avenue at Stanislaus River Seismic Bridge Repair       \$18,164,594       \$1,816,459         2006.017       Road Maintenance Asphalt Paving by Local Forces Program 2007       \$400,000       \$400,000         2006.026       Road Maintenance - Grinding Program 2007       \$100,000       \$100,000         2006.048       Keyes Improvement Project Phase 2       \$9,000,000       \$9,000,000         2006.083       McHenry Avenue at Ladd Road Traffic Signals       \$1,793,254       \$1,793,254         2006.084       Geer Road at Santa Fe Avenue Traffic Signals       \$2,247,697       \$2,247,697         2006.085       Santa Fe Avenue at Hatch Road Traffic Signals       \$2,247,697       \$2,249,697         2006.086       Albers Road at Milnes Road Traffic Signals       \$2,038,871       \$2,038,871         2006.087       Geer Road at Service Road Traffic Signals       \$2,038,811       \$2,038,811         2006.088       Geer Road at Whitmore Avenue Traffic Signals       \$2,038,811       \$2,038,811         2006.090       Las Palmas Avenue at Elm Avenue Traffic Signals       \$1,547,697       \$1,547,697         2006.117       SR 99 at Hammett Road Interchange Project Study Report       \$450,000       \$0         2006.119       Pavement Management System Update       \$630,000       \$14,400         2006.1	Public Wo	rks/Roads and Traffic			
2006.017       Road Maintenance Asphalt Paving by Local Forces Program 2007       \$400,000       \$400,000         2006.026       Road Maintenance - Grinding Program 2007       \$100,000       \$100,000         2006.048       Keyes Improvement Project Phase 2       \$9,000,000       \$9,000,000         2006.083       McHenry Avenue at Ladd Road Traffic Signals       \$1,793,254       \$1,793,254         2006.084       Geer Road at Santa Fe Avenue Traffic Signals       \$2,247,697       \$2,247,697         2006.085       Santa Fe Avenue at Hatch Road Traffic Signals       \$2,247,697       \$2,249,697         2006.086       Albers Road at Milnes Road Traffic Signals       \$2,038,871       \$2,038,871         2006.087       Geer Road at Service Road Traffic Signals       \$2,038,811       \$2,038,811         2006.088       Geer Road at Whitmore Avenue Traffic Signals       \$2,038,811       \$2,038,811         2006.090       Las Palmas Avenue at Elm Avenue Traffic Signals       \$1,547,697       \$1,547,697         2006.117       SR 99 at Hammett Road Interchange Project Study Report       \$450,000       \$0         2006.119       Pavement Management System Update       \$630,000       \$14,400         2006.120       Non-Motorized Mode of Transportation Master Plan 2006       \$150,000       \$10,000         2006.121 <td>Approved/F</td> <td>unded</td> <td></td> <td></td>	Approved/F	unded			
2007         2006.026       Road Maintenance - Grinding Program 2007       \$100,000         2006.048       Keyes Improvement Project Phase 2       \$9,000,000         2006.083       McHenry Avenue at Ladd Road Traffic Signals       \$1,793,254         2006.084       Geer Road at Santa Fe Avenue Traffic Signals       \$2,247,697         2006.085       Santa Fe Avenue at Hatch Road Traffic Signals       \$2,247,697         2006.086       Albers Road at Milnes Road Traffic Signals       \$2,038,871         2006.087       Geer Road at Service Road Traffic Signals       \$2,038,811         2006.088       Geer Road at Whitmore Avenue Traffic Signals       \$2,038,811         2006.090       Las Palmas Avenue at Elm Avenue Traffic Signals       \$1,547,697         2006.091       Las Palmas Avenue at Sycamore Avenue Traffic Signals       \$1,547,697         2006.117       SR 99 at Hammett Road Interchange Project Study Report       \$450,000         2006.119       Pavement Management System Update       \$630,000       \$14,400         2006.120       Non-Motorized Mode of Transportation Master Plan 2006       \$150,000       \$2,000,000         2006.121       SR 219 (Kiernan Avenue) Widening Phases 1a & 1b       \$53,580,000       \$2,000,000	2006.012	McHenry Avenue at Stanislaus River Seismic Bridge Repair	\$18,164,594	\$1,816,459	
2006.048       Keyes Improvement Project Phase 2       \$9,000,000       \$9,000,000         2006.083       McHenry Avenue at Ladd Road Traffic Signals       \$1,793,254       \$1,793,254         2006.084       Geer Road at Santa Fe Avenue Traffic Signals       \$2,247,697       \$2,247,697         2006.085       Santa Fe Avenue at Hatch Road Traffic Signals       \$2,247,697       \$2,249,697         2006.086       Albers Road at Milnes Road Traffic Signals       \$2,038,871       \$2,038,871         2006.087       Geer Road at Service Road Traffic Signals       \$2,038,811       \$2,038,811         2006.088       Geer Road at Whitmore Avenue Traffic Signals       \$2,038,811       \$2,038,811         2006.090       Las Palmas Avenue at Elm Avenue Traffic Signals       \$1,547,697       \$1,547,697         2006.091       Las Palmas Avenue at Sycamore Avenue Traffic Signals       \$1,547,697       \$1,547,697         2006.117       SR 99 at Hammett Road Interchange Project Study Report       \$450,000       \$0         2006.119       Pavement Management System Update       \$630,000       \$14,400         2006.120       Non-Motorized Mode of Transportation Master Plan 2006       \$150,000       \$2,000,000         2006.121       SR 219 (Kiernan Avenue) Widening Phases 1a & 1b       \$53,580,000       \$2,000,000	2006.017		\$400,000	\$400,000	
2006.083       McHenry Avenue at Ladd Road Traffic Signals       \$1,793,254       \$1,793,254         2006.084       Geer Road at Santa Fe Avenue Traffic Signals       \$2,247,697       \$2,247,697         2006.085       Santa Fe Avenue at Hatch Road Traffic Signals       \$2,247,697       \$2,249,697         2006.086       Albers Road at Milnes Road Traffic Signals       \$2,038,871       \$2,038,871         2006.087       Geer Road at Service Road Traffic Signals       \$2,038,811       \$2,038,811         2006.088       Geer Road at Whitmore Avenue Traffic Signals       \$2,038,811       \$2,038,811         2006.090       Las Palmas Avenue at Elm Avenue Traffic Signals       \$1,547,697       \$1,547,697         2006.091       Las Palmas Avenue at Sycamore Avenue Traffic Signals       \$1,547,697       \$1,547,697         2006.117       SR 99 at Hammett Road Interchange Project Study Report       \$450,000       \$0         2006.119       Pavement Management System Update       \$630,000       \$14,400         2006.120       Non-Motorized Mode of Transportation Master Plan 2006       \$150,000       \$10,000         2006.121       SR 219 (Kiernan Avenue) Widening Phases 1a & 1b       \$53,580,000       \$2,000,000	2006.026	Road Maintenance - Grinding Program 2007	\$100,000	\$100,000	
2006.084       Geer Road at Santa Fe Avenue Traffic Signals       \$2,247,697       \$2,247,697         2006.085       Santa Fe Avenue at Hatch Road Traffic Signals       \$2,247,697       \$2,249,697         2006.086       Albers Road at Milnes Road Traffic Signals       \$2,038,871       \$2,038,871         2006.087       Geer Road at Service Road Traffic Signals       \$2,038,811       \$2,038,811         2006.088       Geer Road at Whitmore Avenue Traffic Signals       \$2,038,811       \$2,038,811         2006.090       Las Palmas Avenue at Elm Avenue Traffic Signals       \$1,547,697       \$1,547,697         2006.091       Las Palmas Avenue at Sycamore Avenue Traffic Signals       \$1,547,697       \$1,547,697         2006.117       SR 99 at Hammett Road Interchange Project Study Report       \$450,000       \$0         2006.120       Non-Motorized Mode of Transportation Master Plan 2006       \$150,000       \$10,000         2006.121       SR 219 (Kiernan Avenue) Widening Phases 1a & 1b       \$53,580,000       \$2,000,000	2006.048	Keyes Improvement Project Phase 2	\$9,000,000	\$9,000,000	
2006.085       Santa Fe Avenue at Hatch Road Traffic Signals       \$2,247,697       \$2,249,697         2006.086       Albers Road at Milnes Road Traffic Signals       \$2,038,871       \$2,038,871         2006.087       Geer Road at Service Road Traffic Signals       \$2,038,811       \$2,038,811         2006.088       Geer Road at Whitmore Avenue Traffic Signals       \$2,038,811       \$2,038,811         2006.090       Las Palmas Avenue at Elm Avenue Traffic Signals       \$1,547,697       \$1,547,697         2006.091       Las Palmas Avenue at Sycamore Avenue Traffic Signals       \$1,547,697       \$1,547,697         2006.117       SR 99 at Hammett Road Interchange Project Study Report       \$450,000       \$0         2006.119       Pavement Management System Update       \$630,000       \$14,400         2006.120       Non-Motorized Mode of Transportation Master Plan 2006       \$150,000       \$10,000         2006.121       SR 219 (Kiernan Avenue) Widening Phases 1a & 1b       \$53,580,000       \$2,000,000	2006.083	McHenry Avenue at Ladd Road Traffic Signals	\$1,793,254	\$1,793,254	
2006.086       Albers Road at Milnes Road Traffic Signals       \$2,038,871       \$2,038,871         2006.087       Geer Road at Service Road Traffic Signals       \$2,038,811       \$2,038,811         2006.088       Geer Road at Whitmore Avenue Traffic Signals       \$2,038,811       \$2,038,811         2006.090       Las Palmas Avenue at Elm Avenue Traffic Signals       \$1,547,697       \$1,547,697         2006.091       Las Palmas Avenue at Sycamore Avenue Traffic Signals       \$1,547,697       \$1,547,697         2006.117       SR 99 at Hammett Road Interchange Project Study Report       \$450,000       \$0         2006.119       Pavement Management System Update       \$630,000       \$14,400         2006.120       Non-Motorized Mode of Transportation Master Plan 2006       \$150,000       \$10,000         2006.121       SR 219 (Kiernan Avenue) Widening Phases 1a & 1b       \$53,580,000       \$2,000,000	2006.084	Geer Road at Santa Fe Avenue Traffic Signals	\$2,247,697	\$2,247,697	
2006.087       Geer Road at Service Road Traffic Signals       \$2,038,811       \$2,038,811         2006.088       Geer Road at Whitmore Avenue Traffic Signals       \$2,038,811       \$2,038,811         2006.090       Las Palmas Avenue at Elm Avenue Traffic Signals       \$1,547,697       \$1,547,697         2006.091       Las Palmas Avenue at Sycamore Avenue Traffic Signals       \$1,547,697       \$1,547,697         2006.117       SR 99 at Hammett Road Interchange Project Study Report       \$450,000       \$0         2006.119       Pavement Management System Update       \$630,000       \$14,400         2006.120       Non-Motorized Mode of Transportation Master Plan 2006       \$150,000       \$10,000         2006.121       SR 219 (Kiernan Avenue)       Widening Phases 1a & 1b       \$53,580,000       \$2,000,000		out read at carrier of traine eighale			
2006.088       Geer Road at Whitmore Avenue Traffic Signals       \$2,038,811       \$2,038,811         2006.090       Las Palmas Avenue at Elm Avenue Traffic Signals       \$1,547,697       \$1,547,697         2006.091       Las Palmas Avenue at Sycamore Avenue Traffic Signals       \$1,547,697       \$1,547,697         2006.117       SR 99 at Hammett Road Interchange Project Study Report       \$450,000       \$0         2006.119       Pavement Management System Update       \$630,000       \$14,400         2006.120       Non-Motorized Mode of Transportation Master Plan 2006       \$150,000       \$10,000         2006.121       SR 219 (Kiernan Avenue)       Widening Phases 1a & 1b       \$53,580,000       \$2,000,000	2006.085		\$2,247,697	\$2,249,697	
2006.090       Las Palmas Avenue at Elm Avenue Traffic Signals       \$1,547,697       \$1,547,697         2006.091       Las Palmas Avenue at Sycamore Avenue Traffic Signals       \$1,547,697       \$1,547,697         2006.117       SR 99 at Hammett Road Interchange Project Study Report       \$450,000       \$0         2006.119       Pavement Management System Update       \$630,000       \$14,400         2006.120       Non-Motorized Mode of Transportation Master Plan 2006       \$150,000       \$10,000         2006.121       SR 219 (Kiernan Avenue)       Widening Phases 1a & 1b       \$53,580,000       \$2,000,000		Santa Fe Avenue at Hatch Road Traffic Signals			
2006.091       Las Palmas Avenue at Sycamore Avenue Traffic Signals       \$1,547,697       \$1,547,697         2006.117       SR 99 at Hammett Road Interchange Project Study Report       \$450,000       \$0         2006.119       Pavement Management System Update       \$630,000       \$14,400         2006.120       Non-Motorized Mode of Transportation Master Plan 2006       \$150,000       \$10,000         2006.121       SR 219 (Kiernan Avenue)       Widening Phases 1a & 1b       \$53,580,000       \$2,000,000	2006.086	Santa Fe Avenue at Hatch Road Traffic Signals Albers Road at Milnes Road Traffic Signals	\$2,038,871	\$2,038,871	
2006.117       SR 99 at Hammett Road Interchange Project Study Report       \$450,000       \$0         2006.119       Pavement Management System Update       \$630,000       \$14,400         2006.120       Non-Motorized Mode of Transportation Master Plan 2006       \$150,000       \$10,000         2006.121       SR 219 (Kiernan Avenue)       Widening Phases 1a & 1b       \$53,580,000       \$2,000,000	2006.086 2006.087	Santa Fe Avenue at Hatch Road Traffic Signals Albers Road at Milnes Road Traffic Signals Geer Road at Service Road Traffic Signals	\$2,038,871 \$2,038,811	\$2,038,871 \$2,038,811	
2006.119       Pavement Management System Update       \$630,000       \$14,400         2006.120       Non-Motorized Mode of Transportation Master Plan 2006       \$150,000       \$10,000         2006.121       SR 219 (Kiernan Avenue) Widening Phases 1a & 1b       \$53,580,000       \$2,000,000	2006.086 2006.087 2006.088	Santa Fe Avenue at Hatch Road Traffic Signals Albers Road at Milnes Road Traffic Signals Geer Road at Service Road Traffic Signals Geer Road at Whitmore Avenue Traffic Signals	\$2,038,871 \$2,038,811 \$2,038,811	\$2,038,871 \$2,038,811 \$2,038,811	
2006.120       Non-Motorized Mode of Transportation Master Plan 2006       \$150,000       \$10,000         2006.121       SR 219 (Kiernan Avenue) Widening Phases 1a & 1b       \$53,580,000       \$2,000,000	2006.086 2006.087 2006.088 2006.090	Santa Fe Avenue at Hatch Road Traffic Signals Albers Road at Milnes Road Traffic Signals Geer Road at Service Road Traffic Signals Geer Road at Whitmore Avenue Traffic Signals Las Palmas Avenue at Elm Avenue Traffic Signals	\$2,038,871 \$2,038,811 \$2,038,811 \$1,547,697	\$2,038,871 \$2,038,811 \$2,038,811 \$1,547,697	
2006.120       Non-Motorized Mode of Transportation Master Plan 2006       \$150,000       \$10,000         2006.121       SR 219 (Kiernan Avenue) Widening Phases 1a & 1b       \$53,580,000       \$2,000,000	2006.086 2006.087 2006.088 2006.090 2006.091	Santa Fe Avenue at Hatch Road Traffic Signals Albers Road at Milnes Road Traffic Signals Geer Road at Service Road Traffic Signals Geer Road at Whitmore Avenue Traffic Signals Las Palmas Avenue at Elm Avenue Traffic Signals Las Palmas Avenue at Sycamore Avenue Traffic Signals	\$2,038,871 \$2,038,811 \$2,038,811 \$1,547,697 \$1,547,697	\$2,038,871 \$2,038,811 \$2,038,811 \$1,547,697 \$1,547,697	
2006.121 SR 219 (Kiernan Avenue) Widening Phases 1a & 1b \$53,580,000 \$2,000,000	2006.086 2006.087 2006.088 2006.090 2006.091 2006.117	Santa Fe Avenue at Hatch Road Traffic Signals Albers Road at Milnes Road Traffic Signals Geer Road at Service Road Traffic Signals Geer Road at Whitmore Avenue Traffic Signals Las Palmas Avenue at Elm Avenue Traffic Signals Las Palmas Avenue at Sycamore Avenue Traffic Signals SR 99 at Hammett Road Interchange Project Study Report	\$2,038,871 \$2,038,811 \$2,038,811 \$1,547,697 \$1,547,697 \$450,000	\$2,038,871 \$2,038,811 \$2,038,811 \$1,547,697 \$1,547,697 \$0	
2006.122 SR 132 (Yosemite Boulevard) Widening Phase 1 \$11,607,000 \$0	2006.086 2006.087 2006.088 2006.090 2006.091 2006.117 2006.119	Santa Fe Avenue at Hatch Road Traffic Signals Albers Road at Milnes Road Traffic Signals Geer Road at Service Road Traffic Signals Geer Road at Whitmore Avenue Traffic Signals Las Palmas Avenue at Elm Avenue Traffic Signals Las Palmas Avenue at Sycamore Avenue Traffic Signals SR 99 at Hammett Road Interchange Project Study Report Pavement Management System Update	\$2,038,871 \$2,038,811 \$2,038,811 \$1,547,697 \$1,547,697 \$450,000 \$630,000	\$2,038,871 \$2,038,811 \$2,038,811 \$1,547,697 \$1,547,697 \$0 \$14,400	
	2006.086 2006.087 2006.088 2006.090 2006.091 2006.117 2006.119 2006.120	Santa Fe Avenue at Hatch Road Traffic Signals Albers Road at Milnes Road Traffic Signals Geer Road at Service Road Traffic Signals Geer Road at Whitmore Avenue Traffic Signals Las Palmas Avenue at Elm Avenue Traffic Signals Las Palmas Avenue at Sycamore Avenue Traffic Signals SR 99 at Hammett Road Interchange Project Study Report Pavement Management System Update Non-Motorized Mode of Transportation Master Plan 2006	\$2,038,871 \$2,038,811 \$2,038,811 \$1,547,697 \$1,547,697 \$450,000 \$630,000 \$150,000	\$2,038,871 \$2,038,811 \$2,038,811 \$1,547,697 \$1,547,697 \$0 \$14,400 \$10,000	

2006.158	SR 219 (Kiernan Avenue) at Carver Road Traffic Signals	\$2,629,925	\$2,629,935
2006.159	SR 219 (Kiernan Avenue) at Tully Road Traffic Signals	\$2,629,925	\$2,629,925
2006.162	Road Maintenance Resurfacing by Local Forces 2007	\$125,000	\$125,000
2006.195	Hatch Road Widening Phase 1 Turn Lanes	\$2,130,000	\$2,130,000
2006.197	Lester Road at Main Street/Monte Vista Traffic Signals	\$1,547,697	\$1,547,697
2006.210	SR 99 at SR 219 (Kiernan Avenue) Project Study Report	\$450,000	\$450,000
Pending Imp	plementation		
2006.011	Santa Fe Avenue at Tuolumne River Bridge Replacement	\$12,646,483	\$12,646,483
2006.015	Mitchell Road Bridge at Tuolumne River Approach Slab Repair	\$215,000	\$20,160
2006.029	Resurfacing Program: 2003/2004	\$1,578,092	\$157,809
2006.030	Resurfacing Program 2004/2005	\$1,578,092	\$1,578,092
2006.031	Resurfacing-Asphalt Overlay 4 (Jennings/Keyes Road)	\$1,420,000	\$1,420,000
2006.032	Resurfacing-Asphalt Overlay 3 (Walnut, McHenry, McWilliams Avenues)	\$1,665,000	\$65,000
2006.033	Resurfacing-Asphalt Overlay 2 (Claribel, 26 Mile and Beckwith Roads)	\$1,625,000	\$162,500
2006.034	Resurfacing-Asphalt Overlay 1(Crane, Mitchell, Montellier, Gratton Roads)	\$1,625,000	\$162,500
2006.035	Resurfacing-Asphalt Overlay 5 (Oakdale/Waterford Hwy, Sonora Rd, Milton Rd)	\$2,025,000	\$202,500
2006.036	Resurfacing Program: 2005/2006	\$1,577,035	\$157,703
2006.037	Resurfacing Program: 2006/2007	\$1,817,681	\$208,488
2006.038	Resurfacing Program: 2007/2008	\$1,816,480	\$208,350
2006.039	Resurfacing Program: 2008/2009	\$1,816,480	\$208,350
2006.040	Resurfacing Program: 2009/2010	\$1,816,480	\$208,350
2006.042	Resurfacing-Chip Seal 3 (River, Keyes and Gates Roads)	\$1,578,083	\$157,809
2006.043	Resurfacing-Chip Seal 2 (Hickman, Sierra, La Grange, Valley Home, Rodden Roads)	\$1,819,000	\$209,000
2006.046	Salida Blvd Corridor Phase 1	\$1,271,600	\$1,271,600
2006.092	Crows Landing Road at Grayson Road Traffic Signals	\$2,038,811	\$2,038,811
2006.094	Crows Landing Road at West Main Avenue Traffic Signals	\$2,141,697	\$2,141,697
2006.136	Road Maintenance Grinding Program 2008	\$105,000	\$105,000
2006.137	Road Maintenance Grinding Program 2009	\$110,250	\$110,250
2006.138	Road Maintenance Grinding Program 2010	\$115,762	\$115,762
2006.139	Road Maintenance Grinding Program 2011	\$121,551	\$121,551
2006.140	Road Maintenance Grinding Program 2012	\$127,628	\$127,628
2006.141	Road Maintenance Grinding Program 2013	\$134,010	\$134,010
2006.142	Road Maintenance Grinding Program 2014	\$140,710	\$140,710
2006.143	Road Maintenance Grinding Program 2015	\$147,746	\$147,746
2006.144	Road Maintenance Grinding Program 2016	\$155,133	\$155,133
2006.145	Road Maintenance Asphalt Paving by Local Forces Program 2008	\$420,000	\$420,000
2006.146	Road Maintenance Asphalt Paving by Local Forces Program 2009	\$441,000	\$441,000
2006.147	Road Maintenance Asphalt Paving by Local Forces Program 2010	\$463,050	\$463,050
2006.148	Road Maintenance Asphalt Paving by Local Forces Program 2011	\$486,202	\$486,202

2006.149	Road Maintenance Asphalt Paving by Local Forces Program 2012	\$510,513	\$510,513
2006.150	Road Maintenance Asphalt Paving by Local Forces Program 2013	\$536,038	\$536,038
2006.151	Road Maintenance Asphalt Paving by Local Forces Program 2014	\$562,840	\$562,840
2006.152	Road Maintenance Asphalt Paving by Local Forces Program 2015	\$590,982	\$590,982
2006.153	Road Maintenance Asphalt Paving by Local Forces Program 2016	\$620,531	\$620,531
2006.175	Road Maintenance Resurfacing by Local Forces 2008	\$131,250	\$131,250
2006.176	Road Maintenance Resurfacing by Local Forces 2009	\$137,812	\$137,812
2006.177	Road Maintenance Resurfacing by Local Forces 2010	\$144,703	\$144,703
2006.178	Road Maintenance Resurfacing by Local Forces 2011	\$151,938	\$151,938
2006.179	Road Maintenance Resurfacing by Local Forces 2012	\$159,535	\$159,535
2006.180	Road Maintenance Resurfacing by Local Forces 2013	\$167,512	\$167,512
2006.181	Road Maintenance Resurfacing by Local Forces 2014	\$175,888	\$175,888
2006.182	Road Maintenance Resurfacing by Local Forces 2015	\$184,682	\$184,682
2006.183	Road Maintenance Resurfacing by Local Forces 2016	\$193,916	\$193,916
2006.184	Resurfacing-Chip Seal Church, Milnes, Milton, Patterson & Rodden Rds	\$1,580,000	\$1,580,000
2006.186	Road Maintenance Miscellaneous by Local Forces 2008	\$840,000	\$840,000
2006.187	Road Maintenance Miscellaneous by Local Forces 2009	\$882,000	\$882,000
2006.188	Road Maintenance Miscellaneous by Local Forces 2010	\$926,100	\$926,100
2006.189	Road Maintenance Miscellaneous by Local Forces 2011	\$972,405	\$972,405
2006.190	Road Maintenance Miscellaneous by Local Forces 2012	\$1,021,025	\$1,021,025
2006.191	Road Maintenance Miscellaneous by Local Forces 2013	\$1,072,077	\$1,072,077
2006.192	Road Maintenance Miscellaneous by Local Forces 2014	\$1,125,680	\$1,125,680
2006.193	Road Maintenance Miscellaneous by Local Forces 2015	\$1,181,964	\$1,181,964
2006.194	Road Maintenance Miscellaneous by Local Forces 2016	\$1,241,063	\$1,241,063
2007.050	Purchase of One 3-Axle Dump Vehicle	\$200,000	\$200,000
2007.051	Purchase of One 3-Axle Road Tractor	\$115,000	\$115,000
2007.052	Purchase of One 3-Axle Dump Vehicle	\$200,000	\$200,000
2007.053	Purchase of One Water Truck	\$155,000	\$155,000
2007.054	Purchase of One Utility Truck	\$65,000	\$65,000
2007.055	Purchase of One 2-Axle Road Tractor	\$90,000	\$90,000
2007.056	Purchase of One Suction Truck	\$250,000	\$250,000
2007.057	Purchase of One 3-Axle Dump Truck	\$200,000	\$200,000
2007.058	Purchase of One Water Truck	\$155,000	\$155,000
Future Proje	ect/Master Planned		
2002.326	SR 33 at Crows Landing Road Traffic Signals	\$2,584,368	\$2,584,368
2002.344	Santa Fe Avenue at Main Street Traffic Signals	\$1,747,697	\$1,747,697
2006.006	Grayson Road at Laird Slough (San Joaquin River) Seismic Bridge Repair	\$250,000	\$25,000
2006.007	Shiloh Road at Tuolumne River - Seismic Bridge Repair	\$798,525	\$80,000
2006.008	Geer Road at Tuolumne River Bridge Replacement	\$25,446,257	\$2,544,625
2006.009	Crows Landing Road at San Joaquin River - Seismic Bridge Repair	\$19,612,193	\$1,961,219

2006.013	Hickman Road at Tuolumne River Bridge Replacement	\$18,164,594	\$1,816,459
2006.014	Hills Ferry/River Road (Merced Co.) at San Joaquin River	\$17,245,204	\$1,724,520
	Seismic Bridge Repair		
2006.016	Pete Miller Road at Delta Mendota Canal Seismic Bridge Repair	\$2,500,000	\$250,000
2006.050	Albers Road Widening Phase 2	\$1,659,023	\$1,659,023
2006.051	Crows Landing Road Widening Phase 2	\$1,609,208	\$1,609,208
2006.052	West Main Widening Phase 1	\$1,884,719	\$1,884,719
2006.053	Albers Road Widening Phase 3	\$2,169,534	\$2,169,534
2006.054	Crows Landing Road Widening Phase 3	\$1,609,208	\$1,609,208
2006.055	Geer Road Widening Phase 3	\$1,763,023	\$1,763,023
2006.056	West Main Widening Phase 2	\$2,352,078	\$2,352,078
2006.057	Crows Landing Road Widening Phase 4	\$1,609,208	\$1,609,208
2006.058	West Main Widening Phase 3	\$1,784,719	\$1,784,719
2006.059	Geer Road Widening Phase 2	\$1,914,977	\$1,914,977
2006.060	Crows Landing Road Widening Phase 5	\$1,709,208	\$1,709,208
2006.061	Geer Road Widening Phase 1	\$2,142,906	\$2,142,906
2006.062	Crows Landing Road Widening Phase 6	\$979,603	\$979,603
2006.063	Golden State Boulevard Widening: Taylor Road to Keyes Road	\$2,132,816	\$2,132,816
2006.064	Keyes Road Widening: Faith Home Road to Highway 99	\$1,542,060	\$1,542,060
2006.065	McHenry Avenue Widening Phase 1	\$838,060	\$838,060
2006.066	Faith Home Road Widening: Keyes to Redwood	\$774,428	\$774,728
2006.067	Crows Landing Road Widening Phase 7	\$2,428,614	\$2,428,614
2006.068	McHenry Avenue Widening Phase 2	\$691,045	\$691,045
2006.069	Carpenter Road Widening Phase 1	\$2,310,833	\$2,310,833
2006.070	Carpenter Road Widening Phase 2	\$1,757,216	\$1,757,216
2006.071	Carpenter Road Widening Phase 3	\$1,857,216	\$1,857,216
2006.072	Hatch Road Widening Phase 2	\$4,899,656	\$4,899,656
2006.073	Santa Fe Avenue Widening Phase 1	\$1,515,188	\$1,515,188
2006.074	Santa Fe Avenue Widening Phase 2	\$1,212,150	\$1,212,150
2006.075	Santa Fe Avenue Widening Phase 3	\$2,127,339	\$2,127,339
2006.076	East Avenue Widening: Daubenberger to Gratton Roads	\$1,103,861	\$1,103,861
2006.077	Claus Road Widening: Terminal to Claribel Roads	\$4,653,000	\$4,653,000
2006.078	Pelandale and Highway 99: Modify Interchange & Traffic Signals	\$17,600,988	\$0
2006.089	Carpenter Road at Beverly Drive and Robertson Road Traffic Signals	\$940,000	\$107,818
2006.093	Crows Landing Road at Keyes Road Traffic Signals	\$2,038,811	\$2,038,811
2006.097	Carpenter Road at West Main Avenue Traffic Signals	\$1,793,254	\$1,793,254
2006.098	SR 99 at Keyes Road Traffic Signals	\$2,147,697	\$1,073,849
2006.100	Faith Home Road at Keyes Road Traffic Signals	\$2,038,811	\$2,038,811
2006.103	Carpenter Road at Grayson Road Traffic Signals	\$2,038,811	\$2,038,811
2006.104	Carpenter Road at Keyes Road Traffic Signals	\$2,038,811	\$2,038,811
2006.105	SR 108/120 at Stearns Road Traffic Signals	\$2,047,697	\$1,023,849
2006.106	SR 108/120 at Dillwood Road Traffic Signals	\$1,947,697	\$1,847,697
2006.107	Carpenter Road at Crows Landing Road Traffic Signals	\$1,747,697	\$1,747,697
2006.108	Santa Fe Avenue at Service Road Traffic Signals	\$2,338,811	\$2,338,811
2006.109	Santa Fe Avenue at Keyes Road Traffic Signals	\$2,247,697	\$2,247,697

2006.110	Santa Fe Avenue at East Avenue Traffic Signals	\$2,047,697	\$2,047,697
2006.116	Compressed Natural Gas Maintenance Facilities	\$870,000	\$70,000
2006.154	West Main Widening Phase 4	\$2,452,078	\$2,452,078
2006.155	SR 99 at Keyes Road Interchange	\$8,528,628	\$8,528,628
2006.157	Ladd Road at Carver Road Traffic Signals	\$2,038,811	\$2,038,811
2006.160	SR 219 (Kiernan Avenue) at SR 99 Ramp Improvements	\$609,500	\$609,500
2006.161	SR 219 (Kiernan Avenue) at SR 99 Structure Improvement	\$50,000,000	\$50,000,000
2006.173	SR 219 (Kiernan Avenue) Widening Phase 2	\$107,160,000	\$107,160,000
2006.174	Albers Road at Dry Creek Bridge Widening	\$12,826,293	\$12,826,293
2006.196	Pelandale Avenue at Sisk Road Traffic Signals	\$550,000	\$487,000
2006.198	West Main Avenue at Faith Home Road Traffic Signals	\$2,038,811	\$2,038,811
2006.203	SR 99 at Hammett Road Interchange	\$39,969,907	\$39,969,907
2006.204	SR 120 Widening San Joaquin County to Valley Home Road	\$6,001,333	\$3,000,667
2006.205	SR 99 at Hatch Road Overcrossing Improvements	\$24,356,973	\$12,178,487
2006.206	SR 99 at Faith Home Road Overcrossing Widening	\$14,852,083	\$9,901,884
2006.207	SR 132 (Yosemite Boulevard) Widening Root Road to Geer Road	\$9,059,200	\$4,529,600
2006.208	SR 132 (Yosemite Blvd) Widening Geer/Albers Rd to Reinway Ave	\$5,964,000	\$2,982,000
2006.209	SR 108 Improvements SR 219 (Kiernan Road) to Crane Road	\$9,375,000	\$4,687,500
2006.212	SR 108/120 at Atlas Road Traffic Signals	\$1,947,697	\$1,947,697
2006.213	SR 108/120 at Orange Blossom Road Traffic Signals	\$2,147,697	\$2,147,697
2006.214	SR 132 (Maze Boulevard) at River/Kasson Road Traffic Signals	\$2,047,697	\$1,023,849
2007.034	County Overlay 2008/2009	\$1,770,000	\$1,770,000
2007.035	County Overlay 2009/2010	\$1,980,000	\$1,980,000
2007.037	Rubberrized Chip Seal Program 2008/2009	\$1,510,000	\$1,510,000
2007.038	Rubberized Chip Seal Program 2009/2010	\$1,340,000	\$1,340,000
2007.039	Conventional Chip Overlay Program 2008/2009	\$2,290,000	\$2,290,000
2007.040	Conventional Chip Overlay Program 2009/2010	\$2,370,000	\$2,370,000
2007.041	RSTP Road Resurfacing Program 2008/2009	\$2,940,000	\$338,000
2007.042	RSTP Road Surfacing Program 2009/2010	\$3,890,000	\$3,890,000
Future Proje	ect/Pending Analysis		
2002.284	Interstate 5 at Sperry Road Interchange	\$27,000,000	\$27,000,000
2006.010	La Grange Road at Tuolumne River Bridge Bearing Pad Repair	\$215,000	\$22,161
2006.113	Orestimba Creek Flood Control	\$38,000,000	\$3,750,000
2006.164	Road System Maintenance Program 2008	\$8,700,000	\$8,700,000
2006.165	Road System Maintenance Program 2009	\$8,700,000	\$8,700,000
2006.166	Road System Maintenance Program 2010	\$8,700,000	\$8,700,000
2006.167	Road System Maintenance Program 2011	\$8,700,000	\$8,700,000
2006.168	Road System Maintenance Program 2012	\$8,700,000	\$8,700,000
2006.169	Road System Maintenance Program 2013	\$5,500,000	\$5,500,000
2006.170	Road System Maintenance Program 2014	\$5,000,000	\$5,000,000
2006.171	Road System Maintenance Program 2015	\$3,500,000	\$3,500,000
2006.172	Road System Maintenance Program 2016	\$3,500,000	\$3,500,000
2007.033	Claribel Road Widening (McHenry Avenue to Oakdale Road)	\$5,920,000	\$5,920,000

2007.036	Morgan Road Operations Yard Facility Master Plan		\$12,000,000	\$12,000,000
2007.049	North County Transportation Corridor		\$200,000,000	\$100,000,000
2007.064	Claribel Road at Coffee Road Traffic Signals		\$2,000,000	\$2,000,000
Total - Pu	ublic Works/Roads and Traffic	183	\$1,032,089,107	\$664,998,916
Public Wo	rks/Transit			
Approved/F	unded			
2002.265	Purchase of 40-Foot CNG buses 2007-2008		\$700,000	\$700,000
2006.232	New Backup CNG Fuel Station Compressor		\$1,000,000	\$1,000,000
Future Proj	ect/Master Planned			
2002.261	Rebuild of Seven 40-Foot CNG Buses: 2013-2014		\$875,000	\$875,000
2002.263	Purchase of Bus Stop Facilities: 2008-2009		\$70,000	\$70,000
2002.264	Purchase of Bus Stop Facilities: 2016-2017		\$80,000	\$80,000
2006.225	Purchase of 40 foot CNG Bus 2010-2011		\$400,000	\$400,000
2006.226	Rebuild One 40-Foot CNG Bus: 2017-2018		\$150,000	\$150,000
2006.227	Rebuild One 40-Foot CNG Bus: 2020-2021		\$175,000	\$175,000
2006.228	Replace Two 40 Foot CNG Buses: 2016-2017		\$800,000	\$800,000
2006.229	Replace Seven 40-Foot CNG Buses: 2021-2022		\$3,500,000	\$3,500,000
2006.230	Replace Two 40-Foot CNG Buses: 2024-2025		\$900,000	\$900,000
2006.231	Purchase of Bus Stop Facilities: 2024-2025		\$85,000	\$85,000
2006.233	6.233 Install Information Technology in Buses \$200,000			
Future Proj	ect/Pending Analysis			
2002.260	Purchase of 40-Foot CNG Buses: 2008-2009		\$400,000	\$400,000
2002.272	New Bus Passenger Transfer Facility #2		\$5,000,000	\$5,000,000
Total - Pu	ublic Works/Transit	15	\$14,335,000	\$14,335,000
Redevelop	ment Agency			
Approved/F	unded			
2006.133	Shackelford/Robertson Road Sewer Lateral Connection Program*		\$4,200,000	\$0
Total - Re	edevelopment Agency	1	\$4,200,000	\$0
TOTAL - A well-planned infrastructure system Priority		234	\$1,199,339,107	\$816,593,916

Fiscal Year 2007-2008



Project Nbr.

2007.029

#### Fink Road Landfill Knuckle Boom

Board Priority: A well-planned infrastructure system

CIP Category: Approved/Funded Location: Countywide

Lead Department: Environmental Resources/Landfill

Acquire an additional Knuckle Boom vehicle for use on roadside clean-ups.

Start/Completion Year: 2007 - 2008 Reference Plan:

Other Stakeholders:

Total Project Cost (est.): \$140,000 If Checked below:

X Full Funding has been identified for this project.

County Cost of Project: \$140,000 Board of Supervisors has approved funding of this project.

Source of Funds: Fink Road Landfill Enterprise Fund (100%)

"x" indicates that the County cost of this project may be eligible for partially funding using of Public Facilities Fees.

\* Project titles indicated with an asterisk (\*) are a request for a County funding contribution to a joint public project effort.

Budget Approval Status: Project budget has been reviewed and approved by the Board of Supervisors.

Project Approval Status: Project plan has been reviewed and approved by the Board of Supervisors.

Project Status:: Project is currently underway.

#### Fink Road Landfill Municipal Solid Waste Cell 5 Design

2007.031

Board Priority: A well-planned infrastructure system

CIP Category: Approved/Funded Location: West Hills

Lead Department: Environmental Resources/Landfill

Design a new Municipal Solid Waste Cell 5 for the burial of solid waste.

Start/Completion Year: 2007 - 2008 Reference Plan: Fink Road Landfill Development Plan, 1993

Other Stakeholders:

Total Project Cost (est.): \$1,500,000 If Checked below:

χ Full Funding has been identified for this project.

County Cost of Project: \$1,500,000 Board of Supervisors has approved funding of this project.

Source of Funds: Fink Road Landfill Enterprise Fund (100%)

"x" indicates that the County cost of this project may be eligible for partially funding using of Public Facilities Fees.

\* Project titles indicated with an asterisk (\*) are a request for a County funding contribution to a joint public project effort.

Budget Approval Status: Project budget has been reviewed and approved by the Board of Supervisors.

Project Approval Status: Project plan has been reviewed and approved by the Board of Supervisors.

Project Status:: Project is currently underway.

Fiscal Year 2007-2008



Project Nbr. **2007.023** 

#### Fink Road Landfill Perimeter Litter Fence

Board Priority: A well-planned infrastructure system

CIP Category: Approved/Funded Location: West Hills

Lead Department: Environmental Resources/Landfill

Construct two thousand linear feet of 35' high Litter Fence to contain litter on site at the Fink Road

Landfill.

Start/Completion Year: 2007 - 2008 Reference Plan:

Other Stakeholders:

Total Project Cost (est.): \$415,000 If Checked below:

X Full Funding has been identified for this project.

County Cost of Project: \$415,000 Board of Supervisors has approved funding of this project.

Source of Funds: Fink Road Landfill Enterprise Fund

"x" indicates that the County cost of this project may be eligible for partially funding using of Public Facilities Fees.

\* Project titles indicated with an asterisk (\*) are a request for a County funding contribution to a joint public project effort.

Budget Approval Status: Project budget has been reviewed and approved by the Board of Supervisors.

Project Approval Status: Project plan has been reviewed and approved by the Board of Supervisors.

Project Status:: Project plan has been reviewed and approved by the Board of Supervisors.

#### Fink Road Landfill Ash Cell 4 Construction

2007.027

Board Priority: A well-planned infrastructure system

CIP Category: Future Project/Master Planned Location: West Hills

Lead Department: Environmental Resources/Landfill

Construct a new Ash Cell 4 for the burial of ash received from Convanta Energy.

Start/Completion Year: 2010 - 2012 Reference Plan: Fink Road Landfill Development Plan, 1993

Other Stakeholders:

Total Project Cost (est.): \$4,500,000 If Checked below:

χ Full Funding has been identified for this project.

County Cost of Project: \$4,500,000 Board of Supervisors has approved funding of this project.

Source of Funds: Fink Road Landfill Enterprise Fund (100%)

"x" indicates that the County cost of this project may be eligible for partially funding using of Public Facilities Fees.

\* Project titles indicated with an asterisk (\*) are a request for a County funding contribution to a joint public project effort.

Budget Approval Status: This request will be studied to determine its funding sources prior to proceeding.

Project Approval Status: This is a new request to be considered by the Board of Supervisors.

Fiscal Year 2007-2008



Project Nbr.

2007.028

#### Fink Road Landfill Ash Cell 4 Design

Board Priority: A well-planned infrastructure system

CIP Category: Future Project/Master Planned Location: West Hills

Lead Department: Environmental Resources/Landfill

Design new Ash Cell 4 for the burial of ash received from Covanta Energy.

Start/Completion Year: 2009 - 2010 Reference Plan: Fink Road Landfill Development Plan, 1993

Other Stakeholders:

Total Project Cost (est.): \$1,500,000 If Checked below:

X Full Funding has been identified for this project.

County Cost of Project: \$1,500,000 Board of Supervisors has approved funding of this project.

Source of Funds: Fink Road Landfill Enterprise Fund (100%)

"x" indicates that the County cost of this project may be eligible for partially funding using of Public Facilities Fees.

\* Project titles indicated with an asterisk (\*) are a request for a County funding contribution to a joint public project effort. Budget Approval Status: This request will be studied to determine its funding sources prior to proceeding.

Project Approval Status: This is a new request to be considered by the Board of Supervisors.

Project Status:: Current in the planning phase.

#### Fink Road Landfill Interior Expansion Construction

2007.060

Board Priority: A well-planned infrastructure system

CIP Category: Future Project/Master Planned Location: West Hills

Lead Department: Environmental Resources/Landfill

Construct Cell 1 of the new interior expansion of the landfill (Landfill 3) between Landfill 1 and Landfill 2.

Start/Completion Year: 2010 - 2015 Reference Plan:

Other Stakeholders:

Total Project Cost (est.): \$4,500,000 If Checked below:

X Full Funding has been identified for this project.

County Cost of Project: \$4,500,000 Board of Supervisors has approved funding of this project.

Source of Funds: Fink Road Landfill Enterprise Fund

"x" indicates that the County cost of this project may be eligible for partially funding using of Public Facilities Fees.

\* Project titles indicated with an asterisk (\*) are a request for a County funding contribution to a joint public project effort.

Budget Approval Status: This request will be studied to determine its funding sources prior to proceeding.

Project Approval Status: This is a new request to be considered by the Board of Supervisors.

Fiscal Year 2007-2008



Project Nbr. **2007.059** 

#### Fink Road Landfill Interior Expansion Design

Board Priority: A well-planned infrastructure system

CIP Category: Future Project/Master Planned Location: West Hills

Lead Department: Environmental Resources/Landfill

Design of the new interior expansion of the landfill (Landfill 3) between Landfill 1 and Landfill 2. This

is for the burial of Class 3 municipal solid waste.

Start/Completion Year: 2008 - 2013 Reference Plan:

Other Stakeholders:

Total Project Cost (est.): \$1,500,000 If Checked below:

χ Full Funding has been identified for this project.

County Cost of Project: \$1,500,000 Board of Supervisors has approved funding of this project.

Source of Funds: Fink Road Landfill Enterprise Fund (100%)

"x" indicates that the County cost of this project may be eligible for partially funding using of Public Facilities Fees.

\* Project titles indicated with an asterisk (\*) are a request for a County funding contribution to a joint public project effort.

Budget Approval Status: This request will be studied to determine its funding sources prior to proceeding.

Project Approval Status: This is a new request to be considered by the Board of Supervisors.

Project Status:: Current in the planning phase.

#### Fink Road Landfill Municipal Solid Waste Cell 5 Construction

2007.030

Board Priority: A well-planned infrastructure system

CIP Category: Future Project/Master Planned Location: West Hills

Lead Department: Environmental Resources/Landfill

Construct Base Liner System and new Municipal Solid Waste Cell 5 for the burial of solid waste.

Start/Completion Year: 2008 - 2010 Reference Plan: Fink Road Landfill Development Plan, 1993

Other Stakeholders:

Total Project Cost (est.): \$4,500,000 If Checked below:

χ Full Funding has been identified for this project.

County Cost of Project: \$4,500,000 Board of Supervisors has approved funding of this project.

Source of Funds: Fink Road Landfill Enterprise Fund (100%)

"x" indicates that the County cost of this project may be eligible for partially funding using of Public Facilities Fees.

\* Project titles indicated with an asterisk (\*) are a request for a County funding contribution to a joint public project effort.

Budget Approval Status: This request will be studied to determine its funding sources prior to proceeding.

Project Approval Status: This is a new request to be considered by the Board of Supervisors.

Fiscal Year 2007-2008



Project Nbr. **2007.022** 

#### Fink Road Landfill on Site Water System

Board Priority: A well-planned infrastructure system

CIP Category: Future Project/Master Planned Location: West Hills

Lead Department: Environmental Resources/Landfill

Construct an on-site water system for dust control and fire suppression at the Fink Road Landfill.

Start/Completion Year: 2004 - 2009 Reference Plan: Fink Road Development Plan, 1993

Other Stakeholders:

Total Project Cost (est.): \$750,000 If Checked below:

X Full Funding has been identified for this project.

County Cost of Project: \$750,000 Board of Supervisors has approved funding of this project.

Source of Funds: Fink Road Landfill Enterprise Fund

"x" indicates that the County cost of this project may be eligible for partially funding using of Public Facilities Fees.

\* Project titles indicated with an asterisk (\*) are a request for a County funding contribution to a joint public project effort. Budget Approval Status: This request will be studied to determine its funding sources prior to proceeding.

Project Approval Status: This is a new request to be considered by the Board of Supervisors.

Project Status:: Current in the planning phase.

#### Fink Road Landfill -- Recycling Center

2006.156

10.20

Board Priority: A well-planned infrastructure system

CIP Category: Future Project/Pending Analysis Location: Crows Landing

Lead Department: Environmental Resources/Landfill

Construct a recycling center with hazardous material collection at the Fink Road Landfill to reduce the amount of solid waste being deposited and thereby extend the life of the current facility

Start/Completion Year: 2008 - 2012 Reference Plan:

Other Stakeholders:

Total Project Cost (est.): \$5,750,000 If Checked below:

Full Funding has been identified for this project.

County Cost of Project: \$5,750,000 Board of Supervisors has approved funding of this project.

Source of Funds: Landfill Enterprise fund; State Waste Board Grant

"x" indicates that the County cost of this project may be eligible for partially funding using of Public Facilities Fees.

\* Project titles indicated with an asterisk (\*) are a request for a County funding contribution to a joint public project effort.

Budget Approval Status: This request will be studied to determine its funding sources prior to proceeding.

Project Approval Status: This is a new request to be considered by the Board of Supervisors.

Project Status:: This is a specific project implementation plan to a previously Board-approved master

plan. Board review of the specific plan, budget and funding is required prior to

proceeding.

Fiscal Year 2007-2008



Project Nbr.

10.10

2006.199

#### Fink Road Landfill Biomass Facility

Board Priority: A well-planned infrastructure system

CIP Category: Future Project/Pending Analysis Location: West Hills

Lead Department: Environmental Resources/Landfill

Construct/modify present landfill to a biomass facility to generate methane gas and recover costs

through the sale of energy.

Start/Completion Year: 2008 - 2012 Reference Plan:

Other Stakeholders:

Total Project Cost (est.): \$250,000 If Checked below:

Full Funding has been identified for this project.

County Cost of Project: \$250,000 Board of Supervisors has approved funding of this project.

Source of Funds: Landfill Enterprise fund

"x" indicates that the County cost of this project may be eligible for partially funding using of Public Facilities Fees.

\* Project titles indicated with an asterisk (\*) are a request for a County funding contribution to a joint public project effort.

Budget Approval Status: This request will be studied to determine its funding sources prior to proceeding.

Project Approval Status: This is a new request to be considered by the Board of Supervisors.

Project Status:: This is a specific project implementation plan to a previously Board-approved master

plan. Board review of the specific plan, budget and funding is required prior to

proceeding.

#### **Geer Road Transfer Station**

2007.025

Board Priority: A well-planned infrastructure system

CIP Category: Future Project/Pending Analysis Location: Hughson

Lead Department: Environmental Resources/Landfill

Construct a recycling center with hazardous material collection at Geer Road to reduce the amount of solid waste being deposited and thereby extending the life of the current landfill in Crows Landing.

Start/Completion Year: 2007 - 2009 Reference Plan:

Other Stakeholders:

Total Project Cost (est.): \$2,500,000 If Checked below:

Full Funding has been identified for this project.

County Cost of Project: \$2,500,000 Board of Supervisors has approved funding of this project.

Source of Funds: State Waste Board Grant; Fink Road Landfill Enterprise Fund

"x" indicates that the County cost of this project may be eligible for partially funding using of Public Facilities Fees.

\* Project titles indicated with an asterisk (\*) are a request for a County funding contribution to a joint public project effort.

Budget Approval Status: This request will be studied to determine its funding sources prior to proceeding.

Project Approval Status: This is a new request to be considered by the Board of Supervisors.

Fiscal Year 2007-2008



Project Nbr.

### Frank Raines Regional Park Water System Improvements

2003.003

Board Priority: A well-planned infrastructure system

CIP Category: Approved/Funded Location: West Hills

Lead Department: Parks and Recreation

Improvements to drinking water system at Frank Raines Regional Park.

Start/Completion Year: 2007 - 2010 Reference Plan:

Other Stakeholders:

Total Project Cost (est.): \$850,000

County Cost of Project: \$850,000

Start/Completion Year: 2007 - 2010 Reference Plan:

If Checked below: 

X Full Funding has been identified for this project. Board of Supervisors has approved funding of this project.

Source of Funds: County General Funds

Project Approval Status: Project plan has been reviewed and approved by the Board of Supervisors.

Project Status:: Project is currently underway.

#### **Heron Point Project**

2007.026

Board Priority: A well-planned infrastructure system

CIP Category: Approved/Funded Location: North County

Lead Department: Parks and Recreation

Construction of a new two-lane boat launching ramp, rock slope protection, fish cleaning station, new parking area, new restroom, landscaping and irrigation.

Start/Completion Year: 2007 - 2010 Reference Plan: Parks Master Plan, 1999

Other Stakeholders:

Total Project Cost (est.): \$1,500,000 If Checked below:

X Full Funding has been identified for this project.

County Cost of Project: \$0 — Board of Supervisors has approved funding of this project.

Source of Funds: State Department of Boating and Waterways Grant (100%)

Project Approval Status: This is a new request to be considered by the Board of Supervisors.

<sup>&</sup>quot;x" indicates that the County cost of this project may be eligible for partially funding using of Public Facilities Fees.

<sup>\*</sup> Project titles indicated with an asterisk (\*) are a request for a County funding contribution to a joint public project effort.

Budget Approval Status: Project budget has been reviewed and approved by the Board of Supervisors.

<sup>&</sup>quot;x" indicates that the County cost of this project may be eligible for partially funding using of Public Facilities Fees.

<sup>\*</sup> Project titles indicated with an asterisk (\*) are a request for a County funding contribution to a joint public project effort.

Budget Approval Status: This request will be studied to determine its funding sources prior to proceeding.

Fiscal Year 2007-2008



Project Nbr.

2002.101

#### Parklawn Park Improvements -- Phase I

Board Priority: A well-planned infrastructure system

CIP Category: Approved/Funded Location: Ceres

Lead Department: Parks and Recreation

Design and construct improvements to Parklawn Park.

Start/Completion Yea Other Stakeholders:	ar: 2007 - 2008	Reference Plan: Parks Master Plan, 1999			
Total Project Cost (e County Cost of Proje	,	If Checked below:  Full Funding has been identified for this project.  Board of Supervisors has approved funding of this project.			
Source of Funds: Proposition 12 funds, County General Fund					
"x" indicates that the C	ounty cost of this project may be	eligible for partially funding using of Public Facilities Fees.			
* Project titles indicated w	ith an asterisk (*) are a request fo	or a County funding contribution to a joint public project effort.			
Budget Approval Status:					
Project Approval Status:	Project plan has been reviewed and approved by the Board of Supervisors.				
Project Status	Project plan has been review	wed and approved by the Board of Supervisors			

#### **Woodward Reservoir Park Improvements**

2002.082

Board Priority: A well-planned infrastructure system

CIP Category: Approved/Funded Location: East County

Lead Department: Parks and Recreation

Design and construction of improvements to the existing Woodward Reservoir Park facilities.

Expand and repair existing water system. Repair and replace fencing and roads.

Start/Completion Year: 2006 - 2010 Reference Plan: Parks Master Plan, 1999

Other Stakeholders:

Total Project Cost (est.): \$5,000,000 If Checked below:

Full Funding has been identified for this project.

County Cost of Project: \$3,000,000 Board of Supervisors has approved funding of this project.

Source of Funds: South San Joaquin Irrigation District funds (\$1,000,000); Balance General

Fund, PFF

**x** "x" indicates that the County cost of this project may be eligible for partially funding using of Public Facilities Fees.

\* Project titles indicated with an asterisk (\*) are a request for a County funding contribution to a joint public project effort.

Budget Approval Status: Project budget has been reviewed and approved by the Board of Supervisors.

Project Approval Status: Project plan has been reviewed and approved by the Board of Supervisors.

Project Status:: Project is currently underway.

Fiscal Year 2007-2008



Project Nbr. **2003.023** 

#### **Empire Neighborhood Park Community Pool**

Board Priority: A well-planned infrastructure system

CIP Category: Pending Implementation Location: Empire

Lead Department: Parks and Recreation

Design and construct a new community pool facility at the site of the Empire Neighborhood Park, including restrooms, showers and changing facilities, lifeguard facilities, storage and a small admission/office space.

admission/onice space.

Start/Completion Year: 2006 - 2009 Reference Plan: Parks Master Plan, 1999

Other Stakeholders:

Total Project Cost (est.): \$2,745,000 If Checked below:

χ Full Funding has been identified for this project.

County Cost of Project: \$2,745,000 Board of Supervisors has approved funding of this project.

Source of Funds: Community donations and private funding; State grants \$1,895,000; PFF

\$410,000

x "x" indicates that the County cost of this project may be eligible for partially funding using of Public Facilities Fees.

\* Project titles indicated with an asterisk (\*) are a request for a County funding contribution to a joint public project effort.

Budget Approval Status: This request will be studied to determine its funding sources prior to proceeding.

Project Approval Status: Project concept has been reviewed and approved by the Board of Supervisors.

Project Status:: Current in the planning phase.

#### Frank Raines Off Highway Vehicle Park Fence

2002.084

Board Priority: A well-planned infrastructure system

CIP Category: Pending Implementation Location: West Hills

Lead Department: Parks and Recreation

Design and construct fence work at Frank Raines Off Highway Vehicle Park.

Start/Completion Year: 2006 - 2010 Reference Plan:

Other Stakeholders:

Total Project Cost (est.): \$1,000,000 If Checked below:

Full Funding has been identified for this project.

County Cost of Project: \$800,000 Board of Supervisors has approved funding of this project.

Source of Funds: State Off Highway Vehicle Grant Funds

"x" indicates that the County cost of this project may be eligible for partially funding using of Public Facilities Fees.

\* Project titles indicated with an asterisk (\*) are a request for a County funding contribution to a joint public project effort.

Budget Approval Status: Project budget has been reviewed and approved by the Board of Supervisors.

Project Approval Status: This is a new request to be considered by the Board of Supervisors.

Fiscal Year 2007-2008



Project Nbr.

#### **Burbank Paradise Park Improvements**

2002.095

Board Priority: A well-planned infrastructure system

CIP Category: Future Project/Master Planned Location: West Modesto

Lead Department: Parks and Recreation

Design and construct improvements to Burbank Paradise Park.

Start/Completion Year: Other Stakeholders:	2010 - 2020	Reference Plan: Parks Master Plan, 1999
Total Project Cost (est.): County Cost of Project: Source of Funds: TBD	\$500,000 \$120,000	If Checked below:  Full Funding has been identified for this project.  Board of Supervisors has approved funding of this project.

Budget Approval Status: No funding sources are available at this time to move this project past the study/review

phase.

Project Approval Status: This is a new request which will be studied to determine its need and feasibility prior to

proceeding.

Project Status:: Conceptual plan included in a broader master planning effort pending approval by Board.

#### **Fairview Park Improvements**

2002.102

Board Priority: A well-planned infrastructure system

CIP Category: Future Project/Master Planned Location: Modesto

Lead Department: Parks and Recreation

Design and construct improvements to Fairview Park.

Start/Completion Year: 2010 - 2020 Reference Plan: Parks Master Plan, 1999

Other Stakeholders:

Total Project Cost (est.): \$3,000,000 If Checked below:

Full Funding has been identified for this project.

County Cost of Project: \$3,000,000 Board of Supervisors has approved funding of this project.

Source of Funds: TBD

Project Approval Status: This is a new request to be considered by the Board of Supervisors.

<sup>&</sup>quot;x" indicates that the County cost of this project may be eligible for partially funding using of Public Facilities Fees.

<sup>\*</sup> Project titles indicated with an asterisk (\*) are a request for a County funding contribution to a joint public project effort.

<sup>&</sup>quot;x" indicates that the County cost of this project may be eligible for partially funding using of Public Facilities Fees.

<sup>\*</sup> Project titles indicated with an asterisk (\*) are a request for a County funding contribution to a joint public project effort.

Budget Approval Status: This request will be studied to determine its funding sources prior to proceeding.

Fiscal Year 2007-2008



Project Nbr. **2002.097** 

#### Frank Raines Regional Park Upgrade

Board Priority: A well-planned infrastructure system

CIP Category: Future Project/Master Planned Location: West Hills

Lead Department: Parks and Recreation

Design and construct improvements to Frank Raines Regional Park. Project will improve trails on acquired upper 800 acre site in OHV park and include campground improvements.

Start/Completion Year: 2007 - 2012 Reference Plan: Parks Master Plan, 1999

Other Stakeholders:

Total Project Cost (est.): \$2,000,000 If Checked below:

Full Funding has been identified for this project.

County Cost of Project: \$2,000,000 Board of Supervisors has approved funding of this project.

Source of Funds: TBD

Budget Approval Status: No funding sources are available at this time to move this project past the study/review

phase.

Project Approval Status: This is a new request which will be studied to determine its need and feasibility prior to

proceeding.

Project Status:: Conceptual plan included in a broader master planning effort pending approval by Board.

#### **Hatch Park Improvements**

2002.096

Board Priority: A well-planned infrastructure system

CIP Category: Future Project/Master Planned Location: Keyes

Lead Department: Parks and Recreation

Design and construct improvements to Hatch Park and Community Center, including the parking lot, landscaping, turf and playground equipment upgrades.

Start/Completion Year: 2009 - 2020 Reference Plan: Parks Master Plan, 1999

Other Stakeholders:

Total Project Cost (est.): \$5,000,000 If Checked below:

Full Funding has been identified for this project.

County Cost of Project: \$5,000,000 Board of Supervisors has approved funding of this project.

Source of Funds: Possible Redevelopment Funds; Other Funding TBD

**x** "x" indicates that the County cost of this project may be eligible for partially funding using of Public Facilities Fees.

\* Project titles indicated with an asterisk (\*) are a request for a County funding contribution to a joint public project effort.

Budget Approval Status: No funding sources are available at this time to move this project past the study/review

phase.

Project Approval Status: This is a new request which will be studied to determine its need and feasibility prior to

proceeding.

<sup>&</sup>quot;x" indicates that the County cost of this project may be eligible for partially funding using of Public Facilities Fees.

<sup>\*</sup> Project titles indicated with an asterisk (\*) are a request for a County funding contribution to a joint public project effort.

Fiscal Year 2007-2008

Start/Completion Year:



Project Nbr.

#### **Hickman Neighborhood Park Property Acquisition and Development**

2002.089

Board Priority: A well-planned infrastructure system

CIP Category: Future Project/Master Planned Location: Hickman

Lead Department: Parks and Recreation

Acquire property, design and develop a new neighborhood park in Hickman.

2015 - 2020

Reference Plan: Parks Master Plan, 1999

Budget Approval Status: No funding sources are available at this time to move this project past the study/review

phase.

Project Approval Status: This is a new request which will be studied to determine its need and feasibility prior to

proceeding.

Project Status:: Conceptual plan included in a broader master planning effort pending approval by Board.

#### **Laird Regional Park Improvements**

2002.103

Board Priority: A well-planned infrastructure system

CIP Category: Future Project/Master Planned Location: Grayson

Lead Department: Parks and Recreation

Design and construct improvements to Laird Regional Park.

Start/Completion Year: 2012 - 2015 Reference Plan: Parks Master Plan, 1999

Other Stakeholders: Sheriff

Total Project Cost (est.): \$5,000,000 If Checked below:

Full Funding has been identified for this project.

County Cost of Project: \$5,000,000 Board of Supervisors has approved funding of this project.

Source of Funds: TBD

Project Approval Status: This is a new request to be considered by the Board of Supervisors.

<sup>\*</sup> Project titles indicated with an asterisk (\*) are a request for a County funding contribution to a joint public project effort.

<sup>&</sup>quot;x" indicates that the County cost of this project may be eligible for partially funding using of Public Facilities Fees.

<sup>\*</sup> Project titles indicated with an asterisk (\*) are a request for a County funding contribution to a joint public project effort.

Budget Approval Status: This request will be studied to determine its funding sources prior to proceeding.

Fiscal Year 2007-2008



Project Nbr.

#### Las Palmas Fishing Access and Riparian Restoration

2002.087

Board Priority: A well-planned infrastructure system

CIP Category: Future Project/Master Planned Location: West County

Lead Department: Parks and Recreation

Design and construct a fishing access site and riparian habitat restoration project at Las Palmas/San

Joaquin River.

Start/Completion Year: 2010 - 2020 Reference Plan: Parks Master Plan, 1999

Other Stakeholders:

Total Project Cost (est.): \$175,000 If Checked below:

Full Funding has been identified for this project.

County Cost of Project: \$150,000 Board of Supervisors has approved funding of this project.

Source of Funds: TBD

**x** "x" indicates that the County cost of this project may be eligible for partially funding using of Public Facilities Fees.

\* Project titles indicated with an asterisk (\*) are a request for a County funding contribution to a joint public project effort.

Budget Approval Status: No funding sources are available at this time to move this project past the study/review

phase.

Project Approval Status: This is a new request which will be studied to determine its need and feasibility prior to

proceeding.

Project Status:: Conceptual plan included in a broader master planning effort pending approval by Board.

#### Modesto Reservoir Park Improvements

2002.085

Board Priority: A well-planned infrastructure system

CIP Category: Future Project/Master Planned Location: East County

Lead Department: Parks and Recreation

Design and construct improvements to existing park facilities at Modesto Reservoir, includintg upgrades and maintenance of collection and wastewater treatment systems; replacement of existing fencing, add refuse dumpsters and vaulted restrooms.

Start/Completion Year: 2008 - 2015 Reference Plan: Parks Master Plan, 1999

Other Stakeholders:

Total Project Cost (est.): \$2,000,000 If Checked below:

Full Funding has been identified for this project.

County Cost of Project: \$2,000,000 Board of Supervisors has approved funding of this project.

Source of Funds: TBD

**x** "x" indicates that the County cost of this project may be eligible for partially funding using of Public Facilities Fees.

\* Project titles indicated with an asterisk (\*) are a request for a County funding contribution to a joint public project effort.

Budget Approval Status: No funding sources are available at this time to move this project past the study/review

phase.

Project Approval Status: This is a new request which will be studied to determine its need and feasibility prior to

proceeding.

Fiscal Year 2007-2008



Project Nbr. **2003.004** 

#### Modesto Reservoir Water Ski Facility

Board Priority: A well-planned infrastructure system

CIP Category: Future Project/Master Planned Location: East County

Lead Department: Parks and Recreation

Development of a new ADA-accessible water ski and boating facility.

Start/Completion Year Other Stakeholders:	2010 - 2020	Reference Plan: Parks Master Plan			
Total Project Cost (est County Cost of Project Source of Funds:	,	If Checked below:  Full Funding has been identified for this project.  Board of Supervisors has approved funding of this project.			
"x" indicates that the County cost of this project may be eligible for partially funding using of Public Facilities Fees.  * Project titles indicated with an asterisk (*) are a request for a County funding contribution to a joint public project effort.					
Budget Approval Status:	This request will be studied to	o determine its funding sources prior to proceeding.			
Project Approval Status: This is a new request to be considered by the Board of Supervisors.					
Project Status::	Current in the planning phase	e.			

#### **Mono Park Improvements**

Start/Completion Year:

2002.100

Board Priority: A well-planned infrastructure system

CIP Category: Future Project/Master Planned Location: Modesto

2010 - 2020

Lead Department: Parks and Recreation

Design and construct improvements to Mono Park.

Other Stakeholders:

Total Project Cost (est.): \$1,000,000 

County Cost of Project: \$500,000 

Source of Funds: TBD 

### Checked below: Full Funding has been identified for this project. Board of Supervisors has approved funding of this project.

Reference Plan: Parks Master Plan, 1999

Budget Approval Status: No funding sources are available at this time to move this project past the study/review

phase.

Project Approval Status: This is a new request to be considered by the Board of Supervisors.

<sup>&</sup>quot;x" indicates that the County cost of this project may be eligible for partially funding using of Public Facilities Fees.

<sup>\*</sup> Project titles indicated with an asterisk (\*) are a request for a County funding contribution to a joint public project effort.

Fiscal Year 2007-2008



Project Nbr. **2002.079** 

#### **New Salida Park Development**

Board Priority: A well-planned infrastructure system

CIP Category: Future Project/Master Planned Location: Salida

Lead Department: Parks and Recreation

Development and construction of a new Salida park.

Start/Completion Year:	2010 - 2014	Reference Plan:	Parks Master Plan, 1999
------------------------	-------------	-----------------	-------------------------

Other Stakeholders: Salida Union School District

Total Project Cost (est.): \$2,700,000 If Checked below:

Full Funding has been identified for this project.

County Cost of Project: \$1,500,000 Board of Supervisors has approved funding of this project.

Source of Funds: To be determined.

**x** "x" indicates that the County cost of this project may be eligible for partially funding using of Public Facilities Fees.

\* Project titles indicated with an asterisk (\*) are a request for a County funding contribution to a joint public project effort.

Budget Approval Status: No funding sources are available at this time to move this project past the study/review

phase.

Project Approval Status: Project concept has been reviewed and approved by the Board of Supervisors.

Project Status:: This is a specific project implementation plan to a previously Board-approved master

plan. Board review of the specific plan, budget and funding is required prior to

proceeding.

#### **New South County Regional Park Property Acquisition**

2002.099

Board Priority: A well-planned infrastructure system

CIP Category: Future Project/Master Planned Location: South County

Lead Department: Parks and Recreation

Acquire property for a new regional park in the south county.

Start/Completion Year: 2010 - 2020 Reference Plan: Parks Master Plan, 1999

Other Stakeholders:

Total Project Cost (est.): \$3,000,000 If Checked below:

Full Funding has been identified for this project.

County Cost of Project: \$3,000,000 Board of Supervisors has approved funding of this project.

Source of Funds: TBD

Budget Approval Status: This is a new request to be considered by the Board of Supervisors.

Project Approval Status: This is a new request to be considered by the Board of Supervisors.

<sup>&</sup>quot;x" indicates that the County cost of this project may be eligible for partially funding using of Public Facilities Fees.

<sup>\*</sup> Project titles indicated with an asterisk (\*) are a request for a County funding contribution to a joint public project effort.

Fiscal Year 2007-2008

Source of Funds:



Project Nbr. **2002.093** 

## **Shiloh Fishing Access Development**

Board Priority: A well-planned infrastructure system

CIP Category: Future Project/Master Planned Location: West County

Lead Department: Parks and Recreation

Design and construct a fishing access at the Tuolumne River near the San Joaquin River.

Other Stakeholders:	2012 - 2014	Reference Plan: Parks Master Plan, 1999
Total Project Cost (est.): County Cost of Project:	\$350,000 \$350,000	If Checked below:  Full Funding has been identified for this project.  Board of Supervisors has approved funding of this project.

x "x" indicates that the County cost of this project may be eligible for partially funding using of Public Facilities Fees.

\* Project titles indicated with an asterisk (\*) are a request for a County funding contribution to a joint public project effort.

Budget Approval Status: No funding sources are available at this time to move this project past the study/review

phase.

**TBD** 

Project Approval Status: This is a new request which will be studied to determine its need and feasibility prior to

proceeding.

Project Status:: Conceptual plan included in a broader master planning effort pending approval by Board.

## Parklawn Park Improvements -- Phase II

2007.061

Board Priority: A well-planned infrastructure system

CIP Category: Future Project/Pending Analysis Location: Ceres

Lead Department: Parks and Recreation

Design and construct improvements to Parklawn Park. Will include new construction of a tot lot, resurfacing the basketball court, replace turf, provide security lighting, upgrade picnic shelter, upgrade sprinkler system, etc.

Start/Completion Year: 2010 - 2020 Reference Plan: Parks Master Plan, 1999

Other Stakeholders:

Total Project Cost (est.): \$2,000,000 If Checked below:

Full Funding has been identified for this project.

County Cost of Project: \$2,000,000 Board of Supervisors has approved funding of this project.

Source of Funds:

Project Approval Status: This is a new request to be considered by the Board of Supervisors.

<sup>&</sup>quot;x" indicates that the County cost of this project may be eligible for partially funding using of Public Facilities Fees.

<sup>\*</sup> Project titles indicated with an asterisk (\*) are a request for a County funding contribution to a joint public project effort.

Budget Approval Status: This request will be studied to determine its funding sources prior to proceeding.

Fiscal Year 2007-2008



Project Nbr. **2007.062** 

## **Keyes Storm Drain Improvements -- Phase II**

Board Priority: A well-planned infrastructure system

CIP Category: Approved/Funded Location: Keyes

Lead Department: Planning/Community Development

Storm drain improvements to serve the older portion of Keyes. The second phase project consists of detention basin improvements, including a new pumping station, storm drain collection system and full street improvements.

Start/Completion Year: 2008 - 2010 Reference Plan: Memorandum of Understanding 6/26/07
Other Stakeholders: Redevelopment Agency, Public Works, Parks and Recreation, Keyes

**Community Services District** 

Total Project Cost (est.): \$17,000,000 If Checked below:

x Full Funding has been identified for this project.

County Cost of Project: \$15,000,000 Board of Supervisors has approved funding of this project.

Source of Funds: Tax allocation bond revenue, property tex increment

"x" indicates that the County cost of this project may be eligible for partially funding using of Public Facilities Fees.

\* Project titles indicated with an asterisk (\*) are a request for a County funding contribution to a joint public project effort. Budget Approval Status: This request will be studied to determine its funding sources prior to proceeding.

Project Approval Status: This is a new request to be considered by the Board of Supervisors.

Project Status:: Current in the planning phase.

## **Empire Sewer, Storm Drain and Sidewalk Improvements**

2002.049

Board Priority: A well-planned infrastructure system

CIP Category: Future Project/Master Planned Location: Empire

Lead Department: Planning/Community Development

Public infrastructure (sewer, storm drain, sidewalk) to serve the residential neighborhood generally bounded by McCoy Avenue on the north; MID Lateral Canal on the south; Abbie Street on the east and "A" Street on the west.

Start/Completion Year: 2008 - 2010 Reference Plan: Redevelopment Plan

Other Stakeholders: Redevelopment Agency; Empire Sanitary District; City of Modesto; Co

Public Works; Caltrans

Total Project Cost (est.): \$9,800,000 If Checked below:

Full Funding has been identified for this project.

County Cost of Project: \$9,800,000 Board of Supervisors has approved funding of this project.

Source of Funds: Redevelopment Funds; Tobacco Settlement Funds; Road Funds; Community

**Development Block Grant** 

"x" indicates that the County cost of this project may be eligible for partially funding using of Public Facilities Fees.

\* Project titles indicated with an asterisk (\*) are a request for a County funding contribution to a joint public project effort.

Budget Approval Status: This request will be studied to determine its funding sources prior to proceeding.

Project Approval Status: Project concept has been reviewed and approved by the Board of Supervisors.

Fiscal Year 2007-2008



Project Nbr.

#### West Modesto Sewer, Storm Drain, Sidewalk Infrastructure

2002.044

Board Priority: A well-planned infrastructure system

CIP Category: Future Project/Pending Analysis Location: West Modesto

Lead Department: Planning/Community Development

Public infrastructure (sewer, storm drain, sidewalk) to serve the residential neighborhood generally bounded by Paradise Road on the north; the Tuolumne River on the south; Martin Luther King/Sutter

Avenue on the east and Carpenter Road on the west.

Start/Completion Year: 2007 - 2015 Reference Plan:

Other Stakeholders: Co Public Works; City of Modesto; Weed & Seed Program

Total Project Cost (est.): \$51,500,000 If Checked below:

Full Funding has been identified for this project.

County Cost of Project: \$51,500,000 Board of Supervisors has approved funding of this project.

Source of Funds: Community Development Block Grant funds

"x" indicates that the County cost of this project may be eligible for partially funding using of Public Facilities Fees.

\* Project titles indicated with an asterisk (\*) are a request for a County funding contribution to a joint public project effort.

Budget Approval Status: This request will be studied to determine its funding sources prior to proceeding.

Project Approval Status: This is a new request which will be studied to determine its need and feasibility prior to

proceeding.

Project Status:: Current in the planning phase.

#### Albers Road at Milnes Road Traffic Signals

2006.086

1 22

Board Priority: A well-planned infrastructure system

CIP Category: Approved/Funded Location: Riverbank

Lead Department: Public Works/Roads and Traffic

Install traffic signals and required widening at the intersection of Albers Road and Milnes Road.

Signal Priority: 5.

Start/Completion Year: 2006 - 2008 Reference Plan: PW-CIP

Other Stakeholders:

Total Project Cost (est.): \$2,038,871 If Checked below:

χ Full Funding has been identified for this project.

County Cost of Project: \$2,038,871 Board of Supervisors has approved funding of this project.

Source of Funds: Public Facilities Fees

x "x" indicates that the County cost of this project may be eligible for partially funding using of Public Facilities Fees.

\* Project titles indicated with an asterisk (\*) are a request for a County funding contribution to a joint public project effort.

Budget Approval Status: This request will be studied to determine its funding sources prior to proceeding.

Project Approval Status: This is a new request to be considered by the Board of Supervisors.

Fiscal Year 2007-2008



Project Nbr.

11.12

2006.084

## Geer Road at Santa Fe Avenue Traffic Signals

Board Priority: A well-planned infrastructure system

CIP Category: Approved/Funded Location: Hughson

Lead Department: Public Works/Roads and Traffic

Install traffic signals and road widening at the intersection of Geer Road and Santa Fe Avenue.

Signal Priority: 4.

Start/Completion Year: 2008 - 2009 Reference Plan: PW-CIP

Other Stakeholders:

Total Project Cost (est.): \$2,247,697 If Checked below:

x Full Funding has been identified for this project.

County Cost of Project: \$2,247,697 Board of Supervisors has approved funding of this project.

Source of Funds: Public Facilities Fees; RTIF

**x** "x" indicates that the County cost of this project may be eligible for partially funding using of Public Facilities Fees.

\* Project titles indicated with an asterisk (\*) are a request for a County funding contribution to a joint public project effort. Budget Approval Status: This request will be studied to determine its funding sources prior to proceeding.

Project Approval Status: This is a new request to be considered by the Board of Supervisors.

Project Status:: Current in the planning phase.

## Geer Road at Service Road Traffic Signals

2006.087

11 22

Board Priority: A well-planned infrastructure system

CIP Category: Approved/Funded Location: Hughson

Lead Department: Public Works/Roads and Traffic

Install traffic signals and road widening at the intersection of Geer Road and Service Road. Signal

Priority: 5.

Start/Completion Year: 2007 - 2008 Reference Plan: PW-CIP

Other Stakeholders:

Total Project Cost (est.): \$2,038,811 If Checked below:

χ Full Funding has been identified for this project.

County Cost of Project: \$2,038,811 Board of Supervisors has approved funding of this project.

Source of Funds: Public Facilities Fees

**x** "x" indicates that the County cost of this project may be eligible for partially funding using of Public Facilities Fees.

\* Project titles indicated with an asterisk (\*) are a request for a County funding contribution to a joint public project effort.

Budget Approval Status: This request will be studied to determine its funding sources prior to proceeding.

Project Approval Status: This is a new request to be considered by the Board of Supervisors.

Fiscal Year 2007-2008



Project Nbr.

2006.088

11.24

## Geer Road at Whitmore Avenue Traffic Signals

Board Priority: A well-planned infrastructure system

CIP Category: Approved/Funded Location: Hughson

Lead Department: Public Works/Roads and Traffic

Install traffic signals and road widening at the intersection of Geer Road and Whitmore Avenue.

Signal Priority: 6

Start/Completion Year: 2008 - 2009 Reference Plan: PW-CIP

Other Stakeholders:

Total Project Cost (est.): \$2,038,811 If Checked below:

x Full Funding has been identified for this project.

County Cost of Project: \$2,038,811 Board of Supervisors has approved funding of this project.

Source of Funds: Public Facilities Fees

**x** "x" indicates that the County cost of this project may be eligible for partially funding using of Public Facilities Fees.

\* Project titles indicated with an asterisk (\*) are a request for a County funding contribution to a joint public project effort.

Budget Approval Status: This request will be studied to determine its funding sources prior to proceeding.

Project Approval Status: This is a new request to be considered by the Board of Supervisors.

Project Status:: Current in the planning phase.

#### Hatch Road Widening -- Phase 1 -- Turn Lanes

2006.195

14.10

Board Priority: A well-planned infrastructure system

CIP Category: Approved/Funded Location: Hughson

Lead Department: Public Works/Roads and Traffic

Install turn lanes at the intersections of Hatch Road and Faith Home, Clinton and Gilbert Roads. PW

construction priority 1.

Start/Completion Year: 2006 - 2008 Reference Plan: PW-CIP

Other Stakeholders:

Total Project Cost (est.): \$2,130,000 If Checked below:

Full Funding has been identified for this project.

County Cost of Project: \$2,130,000 Board of Supervisors has approved funding of this project.

Source of Funds: Public Facilities Fees.

**x** "x" indicates that the County cost of this project may be eligible for partially funding using of Public Facilities Fees.

\* Project titles indicated with an asterisk (\*) are a request for a County funding contribution to a joint public project effort.

Budget Approval Status: This request will be studied to determine its funding sources prior to proceeding.

Project Approval Status: This is a new request to be considered by the Board of Supervisors.

Project Status:: This is a specific project implementation plan to a previously Board-approved master

plan. Board review of the specific plan, budget and funding is required prior to

Fiscal Year 2007-2008



Project Nbr.

## **Keyes Improvement Project -- Phase 2**

**2006.048** 9.20

Board Priority: A well-planned infrastructure system

CIP Category: Approved/Funded Location: Keyes

Lead Department: **Public Works/Roads and Traffic**Install curb, gutter and storm drainage in the Town of Keyes

Reference Plan: PW-CIP Start/Completion Year: 2007 - 2009 Other Stakeholders: If Checked below: Total Project Cost (est.): \$9,000,000 Full Funding has been identified for this project. \$9,000,000 County Cost of Project: Board of Supervisors has approved funding of this project. Source of Funds: Redevelopment funds are obligated "x" indicates that the County cost of this project may be eligible for partially funding using of Public Facilities Fees. \* Project titles indicated with an asterisk (\*) are a request for a County funding contribution to a joint public project effort. Budget Approval Status: This request will be studied to determine its funding sources prior to proceeding. Project Approval Status: This is a new request to be considered by the Board of Supervisors. Project Status:: Current in the planning phase.

## Las Palmas Avenue at Elm Avenue Traffic Signals

2006.090

19.10

Board Priority: A well-planned infrastructure system

CIP Category: Approved/Funded Location: Patterson

Lead Department: Public Works/Roads and Traffic

Install traffic signals at the intersection of Las Palmas Avenue and Elm Avenue in the Patterson

area. Signal Priority: 9.

Start/Completion Year: 2007 - 2008 Reference Plan: PW-CIP

Other Stakeholders:

Total Project Cost (est.): \$1,547,697 If Checked below:

Full Funding has been identified for this project.

County Cost of Project: \$1,547,697 Board of Supervisors has approved funding of this project.

Source of Funds: Public Facilities Fees

x "x" indicates that the County cost of this project may be eligible for partially funding using of Public Facilities Fees.

\* Project titles indicated with an asterisk (\*) are a request for a County funding contribution to a joint public project effort. Budget Approval Status: This request will be studied to determine its funding sources prior to proceeding.

Project Approval Status: This is a new request to be considered by the Board of Supervisors.

Fiscal Year 2007-2008



Project Nbr.

19.20

#### 2006.091

**Board Priority:** A well-planned infrastructure system

Las Palmas Avenue at Sycamore Avenue Traffic Signals

CIP Category: Approved/Funded Location: Patterson

**Public Works/Roads and Traffic** Lead Department:

Install traffic signals at the intersection of Las Palmas Avenue and Sycamore Avenue in the

Patterson area. Signal Priority: 10.

Start/Completion Year:	2007 - 2008	Reference Plan: PW-CIP
Other Stakeholders:		

Total Project Cost (est.):	\$1,547,697	If Checked below:	
		Full Funding has been identified for this project.	
County Cost of Project:	\$1,547,697	Board of Supervisors has approved funding of this project.	

**Public Facilities Fees** Source of Funds:

**x** "x" indicates that the County cost of this project may be eligible for partially funding using of Public Facilities Fees. \* Project titles indicated with an asterisk (\*) are a request for a County funding contribution to a joint public project effort. Budget Approval Status: This request will be studied to determine its funding sources prior to proceeding.

Project Approval Status: This is a new request to be considered by the Board of Supervisors.

Project Status:: Current in the planning phase.

#### **Lester Road at Main Street/Monte Vista Traffic Signals**

2006.197

20.00

**Board Priority:** A well-planned infrastructure system

CIP Category: Approved/Funded Location: Denair

**Public Works/Roads and Traffic** Lead Department:

Install traffic signals and road widening at the intersection of Lester Road and Monte Vista/Main

Avenue. Signal priority 13.

Reference Plan: PW-CIP Start/Completion Year: 2007 - 2008

Other Stakeholders:

If Checked below: Total Project Cost (est.): \$1,547,697

Full Funding has been identified for this project.

County Cost of Project: \$1,547,697 Board of Supervisors has approved funding of this project.

Source of Funds: **Public Facilities Fees** 

x "x" indicates that the County cost of this project may be eligible for partially funding using of Public Facilities Fees.

\* Project titles indicated with an asterisk (\*) are a request for a County funding contribution to a joint public project effort.

Budget Approval Status: This request will be studied to determine its funding sources prior to proceeding.

Project Approval Status: This is a new request to be considered by the Board of Supervisors.

Project Status:: This is a specific project implementation plan to a previously Board-approved master

plan. Board review of the specific plan, budget and funding is required prior to

Fiscal Year 2007-2008



Project Nbr.

22.12

2006.083

## McHenry Avenue at Ladd Road Traffic Signals

Board Priority: A well-planned infrastructure system

CIP Category: Approved/Funded Location: Del Rio

Lead Department: Public Works/Roads and Traffic

Install traffic signals and road widening at the intersection of McHenry Avenue and Ladd Road.

Signal Priority: 2.

Start/Completion Year: 2006 - 2008 Reference Plan: PW-CIP

Other Stakeholders:

Total Project Cost (est.): \$1,793,254 If Checked below:

Full Funding has been identified for this project.

County Cost of Project: \$1,793,254 Board of Supervisors has approved funding of this project.

Source of Funds: Public Facilities Fees

**x** "x" indicates that the County cost of this project may be eligible for partially funding using of Public Facilities Fees.

\* Project titles indicated with an asterisk (\*) are a request for a County funding contribution to a joint public project effort.

Budget Approval Status: This request will be studied to determine its funding sources prior to proceeding.

Project Approval Status: This is a new request to be considered by the Board of Supervisors.

Project Status:: Current in the planning phase.

#### McHenry Avenue at Stanislaus River Seismic Bridge Repair

2006.012

22 22

Board Priority: A well-planned infrastructure system

CIP Category: Approved/Funded Location: Riverbank

Lead Department: Public Works/Roads and Traffic

Replace the existing seismic deficient bridge across the Stanislaus River. The project lead for design and construction is San Joaquin County. There are two structures: one across the river, the other across the flood plain. PW Priority: 7.

Start/Completion Year: 2000 - 2012 Reference Plan: PW-CIP

Other Stakeholders:

Total Project Cost (est.): \$18,164,594 If Checked below:

Full Funding has been identified for this project.

County Cost of Project: \$1,816,459 Board of Supervisors has approved funding of this project.

Source of Funds: \$1 million: Co Public Works; \$6 million: HBR programmed

"x" indicates that the County cost of this project may be eligible for partially funding using of Public Facilities Fees.

\* Project titles indicated with an asterisk (\*) are a request for a County funding contribution to a joint public project effort.

Budget Approval Status: This request will be studied to determine its funding sources prior to proceeding.

Project Approval Status: This is a new request to be considered by the Board of Supervisors.

Fiscal Year 2007-2008



Project Nbr.

24.00

2006.120

## Non-Motorized Mode of Transportation Master Plan -- 2006

Board Priority: A well-planned infrastructure system

CIP Category: Approved/Funded Location: Countywide

Lead Department: Public Works/Roads and Traffic

A joint effort of StanCOG, various cities and the County to comply with a federally-required planning

document for the use of Non-Motorized funding. Misc. Priority: 6.

Start/Completion Year: 2005 - 2008 Reference Plan: PW-CIP

Other Stakeholders: StanCOG; various cities

Total Project Cost (est.): \$150,000 If Checked below:

Full Funding has been identified for this project.

County Cost of Project: \$10,000 Board of Supervisors has approved funding of this project.

Source of Funds: \$10K Public Works budget; \$132,000 RSTP; \$8K City funds

"x" indicates that the County cost of this project may be eligible for partially funding using of Public Facilities Fees.

\* Project titles indicated with an asterisk (\*) are a request for a County funding contribution to a joint public project effort. Budget Approval Status: This request will be studied to determine its funding sources prior to proceeding.

Project Approval Status: This is a new request to be considered by the Board of Supervisors.

Project Status:: Current in the planning phase.

#### **Pavement Management System Update**

**2006.119** 26.00

Board Priority: A well-planned infrastructure system

CIP Category: Approved/Funded Location: Countywide

Lead Department: Public Works/Roads and Traffic

Analyze County roadways to catalog, suggest, prioritize and recommend maintenance procedures.

Misc. Priority: 7.

Start/Completion Year: 2005 - 2009 Reference Plan: PW-CIP

Other Stakeholders:

Total Project Cost (est.): \$630,000 If Checked below:

Full Funding has been identified for this project.

County Cost of Project: \$14,400 Board of Supervisors has approved funding of this project.

Source of Funds: \$14,400 Public Works budget; \$558,000 RSTP; \$57,600 City funds

"x" indicates that the County cost of this project may be eligible for partially funding using of Public Facilities Fees.

\* Project titles indicated with an asterisk (\*) are a request for a County funding contribution to a joint public project effort.

Budget Approval Status: This request will be studied to determine its funding sources prior to proceeding.

Project Approval Status: This is a new request to be considered by the Board of Supervisors.

Fiscal Year 2007-2008



Project Nbr.

## Road Maintenance -- Asphalt Paving by Local Forces Program 2007

**2006.017** 32.10

Board Priority: A well-planned infrastructure system

CIP Category: Approved/Funded Location: Countywide

Lead Department: Public Works/Roads and Traffic

Asphalt paving of approximately 62.7 miles of County roadways over the next 10 years by local forces as a maintenance function. This is an annual contribution toward a 10-year program. PW

Maintenance Priority 1.

Start/Completion Year:	2006 - 2007	Reference Plan: PW-CIP

Other Stakeholders:

Total Project Cost (est.): \$400,000 If Checked below:

Full Funding has been identified for this project.

County Cost of Project: \$400,000 Board of Supervisors has approved funding of this project.

Source of Funds: Road Fund

"x" indicates that the County cost of this project may be eligible for partially funding using of Public Facilities Fees.

\* Project titles indicated with an asterisk (\*) are a request for a County funding contribution to a joint public project effort. Budget Approval Status: This request will be studied to determine its funding sources prior to proceeding.

Project Approval Status: This is a new request to be considered by the Board of Supervisors.

Project Status:: Current in the planning phase.

## Road Maintenance - Grinding Program 2007

**2006.026** 

Board Priority: A well-planned infrastructure system

CIP Category: Approved/Funded Location: Countywide

Lead Department: Public Works/Roads and Traffic

Grinding of approximately 32.36 miles of County roadways by local forces to repair road structural failures. This is an annual contribution toward a 10-year program. PW Priority: 2. See Appendix D.

Start/Completion Year: 2006 - 2016 Reference Plan: PW-CIP

Other Stakeholders:

Total Project Cost (est.): \$100,000 If Checked below:

Full Funding has been identified for this project.

County Cost of Project: \$100,000 Board of Supervisors has approved funding of this project.

Source of Funds: County Road Fund

"x" indicates that the County cost of this project may be eligible for partially funding using of Public Facilities Fees.

\* Project titles indicated with an asterisk (\*) are a request for a County funding contribution to a joint public project effort.

Budget Approval Status: This request will be studied to determine its funding sources prior to proceeding.

Project Approval Status: This is a new request to be considered by the Board of Supervisors.

Fiscal Year 2007-2008



Project Nbr.

32.40

## Road Maintenance -- Resurfacing by Local Forces 2007

2006.162

**Board Priority:** A well-planned infrastructure system

CIP Category: Approved/Funded Location: Countywide

**Public Works/Roads and Traffic** Lead Department:

Install a chip or slurry seal on approximately 5 miles of County roadways per year. Chip and slurry seals replace the wearing surface and seal the roadway from the infiltration of water. Contribution

toward 10 year maintenance program. Priority: 1.

Reference Plan: PW-CIP Start/Completion Year: 2006 - 2007

Other Stakeholders:

If Checked below: Total Project Cost (est.): \$125,000

Full Funding has been identified for this project.

County Cost of Project: \$125,000 Board of Supervisors has approved funding of this project.

Source of Funds: County Road Fund.

"x" indicates that the County cost of this project may be eligible for partially funding using of Public Facilities Fees.

\* Project titles indicated with an asterisk (\*) are a request for a County funding contribution to a joint public project effort. Budget Approval Status: This request will be studied to determine its funding sources prior to proceeding.

Project Approval Status: This is a new request to be considered by the Board of Supervisors.

Project Status:: This is a specific project implementation plan to a previously Board-approved master

plan. Board review of the specific plan, budget and funding is required prior to

proceeding.

#### Santa Fe Avenue at Hatch Road Traffic Signals

2006.085 44.14

**Board Priority:** A well-planned infrastructure system

CIP Category: Approved/Funded Location: Hughson

**Public Works/Roads and Traffic** Lead Department:

Install traffic signals and road widening at the intersection of Santa Fe Avenue and Hatch Road. Will require modification of the railroad crossing at the TID Main Canal bridge. Signal Priority: 4.

Reference Plan: PW-CIP Start/Completion Year: 2008 - 2010

Other Stakeholders:

If Checked below: Total Project Cost (est.): \$2,247,697

Full Funding has been identified for this project.

County Cost of Project: \$2,249,697 Board of Supervisors has approved funding of this project.

Source of Funds: Public Facilities Fees; RTIF

x "x" indicates that the County cost of this project may be eligible for partially funding using of Public Facilities Fees.

\* Project titles indicated with an asterisk (\*) are a request for a County funding contribution to a joint public project effort.

Budget Approval Status: This request will be studied to determine its funding sources prior to proceeding.

Project Approval Status: This is a new request to be considered by the Board of Supervisors.

Fiscal Year 2007-2008



Project Nbr.

2006.122

50.10

## SR 132 (Yosemite Boulevard) Widening -- Phase 1

Board Priority: A well-planned infrastructure system

CIP Category: Approved/Funded Location: Empire

Lead Department: Public Works/Roads and Traffic

Widen Yosemite Boulevard (SR 132) between Riverside Drive and Codoni Road to four lanes -- Phase 1. Being spearheaded by StanCOG. Phase 2 (yet to be scoped) is from Codoni to Empire.

Construction Priority: 2.

Start/Completion Year: 2003 - 2009 Reference Plan: PW-CIP

Other Stakeholders: StanCOG

Total Project Cost (est.): \$11,607,000 If Checked below:

χ Full Funding has been identified for this project.

County Cost of Project: \$0 Board of Supervisors has approved funding of this project.

Source of Funds: \$15,634,000 STIP; \$2,880,000 Demo [\$6,907,000 OVER FUND]

\_\_ "x" indicates that the County cost of this project may be eligible for partially funding using of Public Facilities Fees.

\* Project titles indicated with an asterisk (\*) are a request for a County funding contribution to a joint public project effort. Budget Approval Status: This request will be studied to determine its funding sources prior to proceeding.

Project Approval Status: This is a new request to be considered by the Board of Supervisors.

Project Status:: Current in the planning phase.

## SR 219 (Kiernan Avenue) Widening -- Phases 1a & 1b

**2006.121** 51.20

Board Priority: A well-planned infrastructure system

CIP Category: Approved/Funded Location: Salida

Lead Department: Public Works/Roads and Traffic

Widen Kiernan Avenue (SR 219) between SR 99 and Dale Road to four lanes and signals at Dale

Road and Stoddard Road. Requires the cooperation of Caltrans and the City of Modesto.

Construction Priority: 1.

Start/Completion Year: 2007 - 2014 Reference Plan: PW-CIP

Other Stakeholders: State of California; City of Modesto

Total Project Cost (est.): \$53,580,000 If Checked below:

X Full Funding has been identified for this project.

County Cost of Project: \$2,000,000 Board of Supervisors has approved funding of this project.

Source of Funds: \$50,480,000 STIP; \$1.1 mil Demo

**x** "x" indicates that the County cost of this project may be eligible for partially funding using of Public Facilities Fees.

\* Project titles indicated with an asterisk (\*) are a request for a County funding contribution to a joint public project effort.

Budget Approval Status: This request will be studied to determine its funding sources prior to proceeding.

Project Approval Status: This is a new request to be considered by the Board of Supervisors.

Fiscal Year 2007-2008

Source of Funds:



Project Nbr.

51.32

#### 2006.158

SR 219 (Kiernan Avenue) at Carver Road Traffic Signals

Board Priority: A well-planned infrastructure system

CIP Category: Approved/Funded Location: Modesto

Lead Department: Public Works/Roads and Traffic

Install traffic signals at the intersection of Carver Road and SR 219 (Kiernan Avenue). PW priority: 2

Start/Completion Y Other Stakeholders		2006 - 2008	Reference Plan: PW-CIP	
Total Project Cost ( County Cost of Pro Source of Funds:	ject:	\$2,629,925 \$2,629,935 c Facilities Fees	If Checked below:  Full Funding has been identified for this proj Board of Supervisors has approved funding	
* Project titles indicated	with an as	sterisk (*) are a request f	e eligible for partially funding using of Public Facilition a County funding contribution to a joint public public to determine its funding sources prior to pro	roject effort.
Project Approval Status	This is	a new request to be	considered by the Board of Supervisors.	
Project Status::		Board review of the s	plementation plan to a previously Board-app pecific plan, budget and funding is required	
SR 219 (Kiernan		-	d Traffic Signals	2006.159
Board Priority:	A wel	l-planned infrastruc	cture system	51.34
CIP Category:	Appro	oved/Funded	Location: Modesto	
Lead Department: Install traffic signals		c Works/Roads ar ntersection of SR 2	nd Traffic 19 (Kiernan Avenue) and Tully Road. F	W priority: 3.
Start/Completion Y Other Stakeholders		2006 - 2008	Reference Plan: PW-CIP	
Total Project Cost ( County Cost of Pro	,	\$2,629,925 \$2,629,925	If Checked below:  Full Funding has been identified for this proj Board of Supervisors has approved funding	

**x** "x" indicates that the County cost of this project may be eligible for partially funding using of Public Facilities Fees.

\* Project titles indicated with an asterisk (\*) are a request for a County funding contribution to a joint public project effort.

Budget Approval Status: This request will be studied to determine its funding sources prior to proceeding.

Project Approval Status: This is a new request to be considered by the Board of Supervisors.

Project Status:: This is a specific project implementation plan to a previously Board-approved master

plan. Board review of the specific plan, budget and funding is required prior to

proceeding.

**Public Facilities Fees** 

Fiscal Year 2007-2008



Project Nbr.

2006.117

52.10

## SR 99 at Hammett Road Interchange Project Study Report

Board Priority: A well-planned infrastructure system

CIP Category: Approved/Funded Location: Salida

Lead Department: Public Works/Roads and Traffic

Project Study Report (PSR) for the design and replacement of the Hammett Road Interchange at

Highway 99. Misc. Priority: 1.

Start/Completion Year: 2005 - 2008 Reference Plan: PW-CIP

Other Stakeholders:

Total Project Cost (est.): \$450,000 If Checked below:

X Full Funding has been identified for this project.

County Cost of Project: \$0 Board of Supervisors has approved funding of this project.

Source of Funds: \$450,000 Development fees

"x" indicates that the County cost of this project may be eligible for partially funding using of Public Facilities Fees.

\* Project titles indicated with an asterisk (\*) are a request for a County funding contribution to a joint public project effort.

Budget Approval Status: Project budget has been reviewed and approved by the Board of Supervisors.

Project Approval Status: This is a new request to be considered by the Board of Supervisors.

Project Status:: Current in the planning phase.

## SR 99 at SR 219 (Kiernan Avenue) Project Study Report

2006.210

52 20

Board Priority: A well-planned infrastructure system

CIP Category: Approved/Funded Location: Salida

Lead Department: Public Works/Roads and Traffic

Project Study Report (PSR) for the replacement of the Kiernan Avenue interchange at SR 99.

Miscellaneous priority: 2

Start/Completion Year: 2005 - 2008 Reference Plan: PW-CIP

Other Stakeholders: Caltrans

Total Project Cost (est.): \$450,000 If Checked below:

X Full Funding has been identified for this project.

County Cost of Project: \$450,000 Board of Supervisors has approved funding of this project.

Source of Funds: Funded by developer contributions.

"x" indicates that the County cost of this project may be eligible for partially funding using of Public Facilities Fees.

\* Project titles indicated with an asterisk (\*) are a request for a County funding contribution to a joint public project effort.

Budget Approval Status: This request will be studied to determine its funding sources prior to proceeding.

Project Approval Status: This is a new request to be considered by the Board of Supervisors.

Project Status:: This is a specific project implementation plan to a previously Board-approved master

plan. Board review of the specific plan, budget and funding is required prior to

Fiscal Year 2007-2008



Project Nbr.

# Crows Landing Road at Grayson Road Traffic Signals 2006.092 5.12

Board Priority: A well-planned infrastructure system

CIP Category: Pending Implementation Location: Ceres

Lead Department: Public Works/Roads and Traffic

Install traffic signals and required road widening at the intersection of Crows Landing Road and

Grayson Road. Signal Priority: 11.

Start/Completion Year: 2009 - 2010 Reference Plan: PW-CIP

Other Stakeholders:

Total Project Cost (est.): \$2,038,811 If Checked below:

Full Funding has been identified for this project.

County Cost of Project: \$2,038,811 Board of Supervisors has approved funding of this project.

Source of Funds: Public Facilities Fess

 $\underline{\boldsymbol{x}}$  "x" indicates that the County cost of this project may be eligible for partially funding using of Public Facilities Fees.

\* Project titles indicated with an asterisk (\*) are a request for a County funding contribution to a joint public project effort. Budget Approval Status: This request will be studied to determine its funding sources prior to proceeding.

Project Approval Status: This is a new request to be considered by the Board of Supervisors.

Project Status:: Current in the planning phase.

#### **Crows Landing Road at West Main Avenue Traffic Signals**

2006.094

5.32

Board Priority: A well-planned infrastructure system

CIP Category: Pending Implementation Location: Mountain View

Lead Department: Public Works/Roads and Traffic

Install traffic signals and road widening at the intersection of Crows Landing Road and West Main

Avenue in the Town of Mountain View. Signal Priority: 19.

Start/Completion Year: 2009 - 2012 Reference Plan: PW-CIP

Other Stakeholders:

Total Project Cost (est.): \$2,141,697 If Checked below:

Full Funding has been identified for this project.

County Cost of Project: \$2,141,697 Board of Supervisors has approved funding of this project.

Source of Funds: Public Facilities Fees; RTIF

x "x" indicates that the County cost of this project may be eligible for partially funding using of Public Facilities Fees.

\* Project titles indicated with an asterisk (\*) are a request for a County funding contribution to a joint public project effort.

Budget Approval Status: This request will be studied to determine its funding sources prior to proceeding.

Project Approval Status: This is a new request to be considered by the Board of Supervisors.

Fiscal Year 2007-2008



Project Nbr.

## Mitchell Road Bridge at Tuolumne River Approach Slab Repair

**2006.015** 23.00

Board Priority: A well-planned infrastructure system

CIP Category: Pending Implementation Location: Modesto

Lead Department: Public Works/Roads and Traffic

Repair concrete approach slabs on the Mitchell Road bridge across the Tuolumne River. Approach slabs are the transition between the roadway and the bridge. It appears that these transition pieces at this location have cracked are settling.

Start/Completion Year: 2000 - 2008 Reference Plan: PW-CIP

Other Stakeholders:

Total Project Cost (est.): \$215,000 If Checked below:

Full Funding has been identified for this project.

County Cost of Project: \$20,160 Board of Supervisors has approved funding of this project.

Source of Funds: \$20,160 Co. Public Works; \$190,340 RSTP; \$5,000 State Match

"x" indicates that the County cost of this project may be eligible for partially funding using of Public Facilities Fees.

\* Project titles indicated with an asterisk (\*) are a request for a County funding contribution to a joint public project effort. Budget Approval Status: This request will be studied to determine its funding sources prior to proceeding.

Project Approval Status: This is a new request to be considered by the Board of Supervisors.

Project Status:: Current in the planning phase.

#### Purchase of One 2-Axle Road Tractor

**2007.055** 07-122

Board Priority: A well-planned infrastructure system

CIP Category: Pending Implementation Location: Countywide

Lead Department: Public Works/Roads and Traffic

Purchase of one 3-axle dump vehicle to ensure compliance with the California Code of Regulations,

Title 13 and Sect. 2022, 2022.1 to reduce diesel emissions.

Start/Completion Year: 2010 - 2011 Reference Plan:

Other Stakeholders:

Total Project Cost (est.): \$90,000 If Checked below:

X Full Funding has been identified for this project.

County Cost of Project: \$90,000 Board of Supervisors has approved funding of this project.

Source of Funds: Public Works Morgan Shop Fund Balance

"x" indicates that the County cost of this project may be eligible for partially funding using of Public Facilities Fees.

\* Project titles indicated with an asterisk (\*) are a request for a County funding contribution to a joint public project effort.

Budget Approval Status: This request will be studied to determine its funding sources prior to proceeding.

Project Approval Status: This is a new request to be considered by the Board of Supervisors.

Fiscal Year 2007-2008



Project Nbr.

07-124

2007.057

## **Purchase of One 3-Axle Dump Truck**

Board Priority: A well-planned infrastructure system

CIP Category: Pending Implementation Location: Countywide

Lead Department: Public Works/Roads and Traffic

Purchase of one 3-axle dump vehicle to ensure compliance with the California Code of Regulations,

Title 13 and Sect. 2022, 2022.1 to reduce diesel emissions.

Start/Completion Year: 2011 - 2012 Reference Plan:

Other Stakeholders:

Total Project Cost (est.): \$200,000 If Checked below:

X Full Funding has been identified for this project.

County Cost of Project: \$200,000 Board of Supervisors has approved funding of this project.

Source of Funds: Public Works Morgan Shop Fund Balance

"x" indicates that the County cost of this project may be eligible for partially funding using of Public Facilities Fees.

\* Project titles indicated with an asterisk (\*) are a request for a County funding contribution to a joint public project effort. Budget Approval Status: This request will be studied to determine its funding sources prior to proceeding.

Project Approval Status: This is a new request to be considered by the Board of Supervisors.

Project Status:: Current in the planning phase.

#### **Purchase of One 3-Axle Dump Vehicle**

**2007.052** 07-119

Board Priority: A well-planned infrastructure system

CIP Category: Pending Implementation Location: Countywide

Lead Department: Public Works/Roads and Traffic

Purchase of one 3-axle dump vehicle to ensure compliance with the California Code of Regulations,

Title 13 and Sect. 2022, 2022.1 to reduce diesel emissions.

Start/Completion Year: 2009 - 2010 Reference Plan:

Other Stakeholders:

Total Project Cost (est.): \$200,000 If Checked below:

χ Full Funding has been identified for this project.

County Cost of Project: \$200,000 Board of Supervisors has approved funding of this project.

Source of Funds: Public Works Morgan Shop Fund Balance

"x" indicates that the County cost of this project may be eligible for partially funding using of Public Facilities Fees.

\* Project titles indicated with an asterisk (\*) are a request for a County funding contribution to a joint public project effort.

Budget Approval Status: This request will be studied to determine its funding sources prior to proceeding.

Project Approval Status: This is a new request to be considered by the Board of Supervisors.

Fiscal Year 2007-2008



Project Nbr.

**2007.050** 07-117

## **Purchase of One 3-Axle Dump Vehicle**

Board Priority: A well-planned infrastructure system

CIP Category: Pending Implementation Location: Countywide

Lead Department: Public Works/Roads and Traffic

Purchase of one 3-axle dump vehicle to ensure compliance with the California Code of Regulations,

Title 13 and Sect. 2022, 2022.1 to reduce diesel emissions.

Start/Completion Year: 2008 - 2009 Reference Plan:

Other Stakeholders:

Total Project Cost (est.): \$200,000 If Checked below:

X Full Funding has been identified for this project.

County Cost of Project: \$200,000 Board of Supervisors has approved funding of this project.

Source of Funds: Public Works Morgan Shop Fund Balance

"x" indicates that the County cost of this project may be eligible for partially funding using of Public Facilities Fees.

\* Project titles indicated with an asterisk (\*) are a request for a County funding contribution to a joint public project effort. Budget Approval Status: This request will be studied to determine its funding sources prior to proceeding.

Project Approval Status: This is a new request to be considered by the Board of Supervisors.

Project Status:: Current in the planning phase.

#### Purchase of One 3-Axle Road Tractor

2007.051

07-118

Board Priority: A well-planned infrastructure system

CIP Category: Pending Implementation Location: Countywide

Lead Department: Public Works/Roads and Traffic

Purchase of one 3-axle dump vehicle to ensure compliance with the California Code of Regulations,

Title 13 and Sect. 2022, 2022.1 to reduce diesel emissions.

Start/Completion Year: 2008 - 2009 Reference Plan:

Other Stakeholders:

Total Project Cost (est.): \$115,000 If Checked below:

χ Full Funding has been identified for this project.

County Cost of Project: \$115,000 Board of Supervisors has approved funding of this project.

Source of Funds: Public Works Morgan Shop Fund Balance

"x" indicates that the County cost of this project may be eligible for partially funding using of Public Facilities Fees.

\* Project titles indicated with an asterisk (\*) are a request for a County funding contribution to a joint public project effort.

Budget Approval Status: This request will be studied to determine its funding sources prior to proceeding.

Project Approval Status: This is a new request to be considered by the Board of Supervisors.

Fiscal Year 2007-2008



Project Nbr.

## Purchase of One Suction Truck

**2007.056** 07-123

Board Priority: A well-planned infrastructure system

CIP Category: Pending Implementation Location: Countywide

Lead Department: Public Works/Roads and Traffic

Purchase of one 3-axle dump vehicle to ensure compliance with the California Code of Regulations,

Title 13 and Sect. 2022, 2022.1 to reduce diesel emissions.

Start/Completion Year: 2010 - 2011 Reference Plan:

Other Stakeholders:

Total Project Cost (est.): \$250,000 If Checked below:

**X** Full Funding has been identified for this project.

County Cost of Project: \$250,000 Board of Supervisors has approved funding of this project.

Source of Funds: Public Works Morgan Shop Fund Balance

"x" indicates that the County cost of this project may be eligible for partially funding using of Public Facilities Fees.

\* Project titles indicated with an asterisk (\*) are a request for a County funding contribution to a joint public project effort. Budget Approval Status: This request will be studied to determine its funding sources prior to proceeding.

Project Approval Status: This is a new request to be considered by the Board of Supervisors.

Project Status:: Current in the planning phase.

## **Purchase of One Utility Truck**

2007.054

07-121

Board Priority: A well-planned infrastructure system

CIP Category: Pending Implementation Location: Countywide

Lead Department: Public Works/Roads and Traffic

Purchase of one 3-axle dump vehicle to ensure compliance with the California Code of Regulations,

Title 13 and Sect. 2022, 2022.1 to reduce diesel emissions.

Start/Completion Year: 2010 - 2011 Reference Plan:

Other Stakeholders:

Total Project Cost (est.): \$65,000 If Checked below:

X Full Funding has been identified for this project.

County Cost of Project: \$65,000 Board of Supervisors has approved funding of this project.

Source of Funds: Public Works Morgan Shop Fund Balance

"x" indicates that the County cost of this project may be eligible for partially funding using of Public Facilities Fees.

\* Project titles indicated with an asterisk (\*) are a request for a County funding contribution to a joint public project effort.

Budget Approval Status: This request will be studied to determine its funding sources prior to proceeding.

Project Approval Status: This is a new request to be considered by the Board of Supervisors.

Fiscal Year 2007-2008



Project Nbr.

## Purchase of One Water Truck

**2007.053** 07-120

Board Priority: A well-planned infrastructure system

CIP Category: Pending Implementation Location: Countywide

Lead Department: Public Works/Roads and Traffic

Purchase of one 3-axle dump vehicle to ensure compliance with the California Code of Regulations,

Title 13 and Sect. 2022, 2022.1 to reduce diesel emissions.

Start/Completion Year: 2009 - 2010 Reference Plan:

Other Stakeholders:

Total Project Cost (est.): \$155,000 If Checked below:

X Full Funding has been identified for this project.

County Cost of Project: \$155,000 Board of Supervisors has approved funding of this project.

Source of Funds: Public Works Morgan Shop Fund Balance

"x" indicates that the County cost of this project may be eligible for partially funding using of Public Facilities Fees.

\* Project titles indicated with an asterisk (\*) are a request for a County funding contribution to a joint public project effort.

Budget Approval Status: This request will be studied to determine its funding sources prior to proceeding.

Project Approval Status: This is a new request to be considered by the Board of Supervisors.

Project Status:: Current in the planning phase.

#### **Purchase of One Water Truck**

**2007.058** 07-125

Board Priority: A well-planned infrastructure system

CIP Category: Pending Implementation Location: Countywide

Lead Department: Public Works/Roads and Traffic

Purchase of one 3-axle dump vehicle to ensure compliance with the California Code of Regulations,

Title 13 and Sect. 2022, 2022.1 to reduce diesel emissions.

Start/Completion Year: 2011 - 2012 Reference Plan:

Other Stakeholders:

Total Project Cost (est.): \$155,000 If Checked below:

X Full Funding has been identified for this project.

County Cost of Project: \$155,000 Board of Supervisors has approved funding of this project.

Source of Funds: Public Works Morgan Shop Fund Balance

"x" indicates that the County cost of this project may be eligible for partially funding using of Public Facilities Fees.

\* Project titles indicated with an asterisk (\*) are a request for a County funding contribution to a joint public project effort.

Budget Approval Status: This request will be studied to determine its funding sources prior to proceeding.

Project Approval Status: This is a new request to be considered by the Board of Supervisors.

Fiscal Year 2007-2008



Project Nbr.

# Resurfacing Program 2004/2005

**2006.030** 29.20

Board Priority: A well-planned infrastructure system

CIP Category: Pending Implementation Location: Countywide

Lead Department: Public Works/Roads and Traffic

Place an asphalt overlay and/or rubberized chip on approximately 10 miles of County roadways.

Roads have yet to be identified. PW Overlay Priority: 2.

Start/Completion Year: 2004 - 2007 Reference Plan: PW-CIP

Other Stakeholders:

Total Project Cost (est.): \$1,578,092 If Checked below:

Full Funding has been identified for this project.

County Cost of Project: \$1,578,092 Board of Supervisors has approved funding of this project.

Source of Funds: \$181,009 County Public Works Budget; \$1,397,083 RSTP

"x" indicates that the County cost of this project may be eligible for partially funding using of Public Facilities Fees.

\* Project titles indicated with an asterisk (\*) are a request for a County funding contribution to a joint public project effort.

Budget Approval Status: This request will be studied to determine its funding sources prior to proceeding.

Project Approval Status: This is a new request to be considered by the Board of Supervisors.

Project Status:: Current in the planning phase.

Resurfacing Program: 2003/2004

2006.029

29.10

Board Priority: A well-planned infrastructure system

CIP Category: Pending Implementation Location: Countywide

Lead Department: Public Works/Roads and Traffic

Place and asphalt and/or rubberized chip on approximately 10 miles of County roadways. Roads

have yet to be identified. PW Overlay Priority: 1.

Start/Completion Year: 2003 - 2007 Reference Plan: PW-CIP

Other Stakeholders:

Total Project Cost (est.): \$1,578,092 If Checked below:

Full Funding has been identified for this project.

County Cost of Project: \$157,809 Board of Supervisors has approved funding of this project.

Source of Funds: \$181,009 County Public Works budget; \$1,397,083 RSTP

"x" indicates that the County cost of this project may be eligible for partially funding using of Public Facilities Fees.

\* Project titles indicated with an asterisk (\*) are a request for a County funding contribution to a joint public project effort.

Budget Approval Status: This request will be studied to determine its funding sources prior to proceeding.

Project Approval Status: This is a new request to be considered by the Board of Supervisors.

Fiscal Year 2007-2008



Project Nbr.

Resurfacing Program: 2005/2006

**2006.036** 29.30

Board Priority: A well-planned infrastructure system

CIP Category: Pending Implementation Location: Countywide

Lead Department: Public Works/Roads and Traffic

Place either an asphalt overlay or a rubberized chi seal on approximately 10 miles of County roads.

Roads have yet to be selected. Overlay Priority: 8.

Start/Completion Year: 2010 - 2012 Reference Plan:

Other Stakeholders:

Total Project Cost (est.): \$1,577,035 If Checked below:

Full Funding has been identified for this project.

County Cost of Project: \$157,703 Board of Supervisors has approved funding of this project.

Source of Funds: \$157,703 County Road fund; \$1,419,332 RSTIP programmed

"x" indicates that the County cost of this project may be eligible for partially funding using of Public Facilities Fees.

\* Project titles indicated with an asterisk (\*) are a request for a County funding contribution to a joint public project effort.

Budget Approval Status: This request will be studied to determine its funding sources prior to proceeding.

Project Approval Status: This is a new request to be considered by the Board of Supervisors.

Project Status:: Current in the planning phase.

Resurfacing Program: 2006/2007

2006.037

29.40

Board Priority: A well-planned infrastructure system

CIP Category: Pending Implementation Location: Various

Lead Department: Public Works/Roads and Traffic

Place either an asphalt overlay or a rubberized chi seal on approximately 10 miles of County roads.

Roads have yet to be selected. Overlay Priority: 9.

Start/Completion Year: 2006 - 2009 Reference Plan: PW-CIP

Other Stakeholders:

Total Project Cost (est.): \$1,817,681 If Checked below:

Full Funding has been identified for this project.

County Cost of Project: \$208,488 Board of Supervisors has approved funding of this project.

Source of Funds: \$208,488 County Public Works budget; \$1,609,193 RSTP programmed

Project Approval Status: This is a new request to be considered by the Board of Supervisors.

<sup>&</sup>quot;x" indicates that the County cost of this project may be eligible for partially funding using of Public Facilities Fees.

<sup>\*</sup> Project titles indicated with an asterisk (\*) are a request for a County funding contribution to a joint public project effort.

Budget Approval Status: This request will be studied to determine its funding sources prior to proceeding.

Fiscal Year 2007-2008



Project Nbr.

Resurfacing Program: 2007/2008

**2006.038** 29.50

Board Priority: A well-planned infrastructure system

CIP Category: Pending Implementation Location: Countywide

Lead Department: Public Works/Roads and Traffic

Place either an asphalt overlay or a rubberized chi seal on approximately 10 miles of County roads.

Roads have yet to be selected. Overlay Priority: 10.

Start/Completion Year: 2008 - 2010 Reference Plan: PW-CIP

Other Stakeholders:

Total Project Cost (est.): \$1,816,480 If Checked below:

Full Funding has been identified for this project.

County Cost of Project: \$208,350 Board of Supervisors has approved funding of this project.

Source of Funds: \$208,350 County Public Works budget; \$1,608,130 RSTP programmed

"x" indicates that the County cost of this project may be eligible for partially funding using of Public Facilities Fees.

\* Project titles indicated with an asterisk (\*) are a request for a County funding contribution to a joint public project effort.

Budget Approval Status: This request will be studied to determine its funding sources prior to proceeding.

Project Approval Status: This is a new request to be considered by the Board of Supervisors.

Project Status:: Current in the planning phase.

Resurfacing Program: 2008/2009

2006.039

29.60

Board Priority: A well-planned infrastructure system

CIP Category: Pending Implementation Location: Countywide

Lead Department: Public Works/Roads and Traffic

Place either an asphalt overlay or a rubberized chi seal on approximately 10 miles of County roads.

Roads have yet to be selected. Overlay Priority: 11.

Start/Completion Year: 2009 - 2011 Reference Plan: PW-CIP

Other Stakeholders:

Total Project Cost (est.): \$1,816,480 If Checked below:

Full Funding has been identified for this project.

County Cost of Project: \$208,350 Board of Supervisors has approved funding of this project.

Source of Funds: \$208,350 County Public Works budget; \$1,608,130 RSTP programmed

Project Approval Status: This is a new request to be considered by the Board of Supervisors.

<sup>&</sup>quot;x" indicates that the County cost of this project may be eligible for partially funding using of Public Facilities Fees.

<sup>\*</sup> Project titles indicated with an asterisk (\*) are a request for a County funding contribution to a joint public project effort.

Budget Approval Status: This request will be studied to determine its funding sources prior to proceeding.

Fiscal Year 2007-2008



Project Nbr.

30.10

Resurfacing Program: 2009/2010

**2006.040** 29.70

Board Priority: A well-planned infrastructure system

CIP Category: Pending Implementation Location: Countywide

Lead Department: Public Works/Roads and Traffic

Place either an asphalt overlay or a rubberized chip seal on approximately 10 miles of County roads.

Roads have yet to be selected. Overlay Priority: 12.

Start/Completion Year: 2010 - 2012 Reference Plan: PW-CIP

Other Stakeholders:

Total Project Cost (est.): \$1,816,480 If Checked below:

Full Funding has been identified for this project.

County Cost of Project: \$208,350 Board of Supervisors has approved funding of this project.

Source of Funds: \$208,350 County Public Works budget; \$1,608,130 RSTP programmed

"x" indicates that the County cost of this project may be eligible for partially funding using of Public Facilities Fees.

\* Project titles indicated with an asterisk (\*) are a request for a County funding contribution to a joint public project effort.

Budget Approval Status: This request will be studied to determine its funding sources prior to proceeding.

Project Approval Status: This is a new request to be considered by the Board of Supervisors.

Project Status:: Current in the planning phase.

Resurfacing-Asphalt Overlay 1(Crane, Mitchell, Montellier, Gratton Ro 2006.034

Board Priority: A well-planned infrastructure system

CIP Category: Pending Implementation Location: Various

Lead Department: Public Works/Roads and Traffic

Placement of an asphalt overlay on the existing surface of the following roads: Crane Rd fm Patterson north to its end; Mitchell Rd from Tuolumne Riv to Finch Road; Montellier Rd from Keyes

Road to Merced County; Gratton Rd from Main Street to Keyes Rd

Start/Completion Year: 2007 - 2008 Reference Plan: PW-CIP

Other Stakeholders:

Total Project Cost (est.): \$1,625,000 If Checked below:

Full Funding has been identified for this project.

County Cost of Project: \$162,500 Board of Supervisors has approved funding of this project.

Source of Funds: \$162,500 County Road fund; \$1,462,500 Federal Highway fund

"x" indicates that the County cost of this project may be eligible for partially funding using of Public Facilities Fees.

\* Project titles indicated with an asterisk (\*) are a request for a County funding contribution to a joint public project effort.

Budget Approval Status: This request will be studied to determine its funding sources prior to proceeding.

Project Approval Status: This is a new request to be considered by the Board of Supervisors.

Fiscal Year 2007-2008



Project Nbr.

## Resurfacing-Asphalt Overlay 2 (Claribel, 26 Mile and Beckwith Roads)

**2006.033** 30.20

Board Priority: A well-planned infrastructure system

CIP Category: Pending Implementation Location: Various

Lead Department: Public Works/Roads and Traffic

Placement of an asphalt overlay on the existing surface of the following roads: Claribel Road from Claus to Albers Roads; 26 Mile Road from SR 120 to Dorsey Road; and Beckwith Road from SR 99

to Gates Road. Overlay Priority: 5.

Start/Completion Year: 2007 - 2008 Reference Plan: PW-CIP

Other Stakeholders:

Total Project Cost (est.): \$1,625,000 If Checked below:

Full Funding has been identified for this project.

County Cost of Project: \$162,500 Board of Supervisors has approved funding of this project.

Source of Funds: \$162,500 County Road Fund; \$1,462,500 Federal Highway funds

"x" indicates that the County cost of this project may be eligible for partially funding using of Public Facilities Fees.

\* Project titles indicated with an asterisk (\*) are a request for a County funding contribution to a joint public project effort.

Budget Approval Status: This request will be studied to determine its funding sources prior to proceeding.

Project Approval Status: This is a new request to be considered by the Board of Supervisors.

Project Status:: Current in the planning phase.

## Resurfacing-Asphalt Overlay 3 (Walnut, McHenry, McWilliams Avenue

30.30

2006.032

Board Priority: A well-planned infrastructure system

CIP Category: Pending Implementation Location: Various

Lead Department: Public Works/Roads and Traffic

Place an asphalt overlay on the existing road surfaces of Walnut Avenue from Bradbury to Turlock, McHenry Avenue from Ladd Road to the San Joaquin County line and on Woodland Avenue from McWilliams Ave. to City of Modesto. Overlay Priority: 4.

Start/Completion Year: 2007 - 2008 Reference Plan: PW-CIP

Other Stakeholders:

Total Project Cost (est.): \$1,665,000 If Checked below:

Full Funding has been identified for this project.

County Cost of Project: \$65,000 Board of Supervisors has approved funding of this project.

Source of Funds: \$65,000 County Road fund; \$1,600,000 Federal funds

"x" indicates that the County cost of this project may be eligible for partially funding using of Public Facilities Fees.

\* Project titles indicated with an asterisk (\*) are a request for a County funding contribution to a joint public project effort.

Budget Approval Status: This request will be studied to determine its funding sources prior to proceeding.

Project Approval Status: This is a new request to be considered by the Board of Supervisors.

Fiscal Year 2007-2008



Project Nbr.

## Resurfacing-Asphalt Overlay 4 (Jennings/Keyes Road)

**2006.031** 30.40

Board Priority: A well-planned infrastructure system

CIP Category: Pending Implementation Location: Mountain View

Lead Department: Public Works/Roads and Traffic

Placement of an asphalt overlay on the existing surface of Jennings Road from Keyes Road to West Main, and on Keyes Road from Crows Landing Road to Carpenter Road. PW Overlay Priority: 3.

Reference Plan: PW-CIP Start/Completion Year: 2007 - 2008 Other Stakeholders: If Checked below: Total Project Cost (est.): \$1,420,000 Full Funding has been identified for this project. County Cost of Project: \$1,420,000 Board of Supervisors has approved funding of this project. Source of Funds: \$142,000 County Road Fund; \$1,278,000 RSTIP "x" indicates that the County cost of this project may be eligible for partially funding using of Public Facilities Fees. \* Project titles indicated with an asterisk (\*) are a request for a County funding contribution to a joint public project effort. Budget Approval Status: This request will be studied to determine its funding sources prior to proceeding. Project Approval Status: This is a new request to be considered by the Board of Supervisors. Project Status:: Current in the planning phase.

Resurfacing-Asphalt Overlay 5 (Oakdale/Waterford Hwy, Sonora Rd, M 2006.035

Board Priority: A well-planned infrastructure system

30.50

CIP Category: Pending Implementation Location: Various

Lead Department: Public Works/Roads and Traffic

Placement of an asphalt overall on the existing road surface: Oakdale/Waterford Hwy from Milnes to Patterson Rds; Sonora Rd from Orange Blossom Rd to 2.25 mi north; and on Milton Rd fr 1/2 mi south of Dunton Rd to SR 4. Overlay Priority: 7.

Start/Completion Year: 2006 - 2007 Reference Plan: PW-CIP

Other Stakeholders:

Total Project Cost (est.): \$2,025,000 If Checked below:

Full Funding has been identified for this project.

County Cost of Project: \$202,500 Board of Supervisors has approved funding of this project.

Source of Funds: \$202,500 County road fund; \$1,822,500 STIP

"x" indicates that the County cost of this project may be eligible for partially funding using of Public Facilities Fees.

\* Project titles indicated with an asterisk (\*) are a request for a County funding contribution to a joint public project effort.

Budget Approval Status: This request will be studied to determine its funding sources prior to proceeding.

Project Approval Status: This is a new request to be considered by the Board of Supervisors.

Fiscal Year 2007-2008



Project Nbr.

## Resurfacing-Chip Seal 2 (Hickman, Sierra, La Grange, Valley Home, R

**2006.043** 31.20

Board Priority: A well-planned infrastructure system

CIP Category: Pending Implementation Location: Various

Lead Department: Public Works/Roads and Traffic

Chip seal: Hickman Rd fr East Ave to Tuolumne Rd; Sierra Rd fr Oakdale to Wamble Rd; La Grange Rd fr Merced Co to Yosemite Blvd; Valley Home Rd fr SR 120 to San Joaquin Co; Rodden Rd fr SR 120 to Orange Blossom Rd. Overlay Priority: 2.

Start/Completion Year: 2006 - 2007 Reference Plan: PW-CIP

Other Stakeholders:

Total Project Cost (est.): \$1,819,000 If Checked below:

Full Funding has been identified for this project.

County Cost of Project: \$209,000 Board of Supervisors has approved funding of this project.

Source of Funds: \$209,000 County Road funds; \$1,610,000 Federal funds TBD

"x" indicates that the County cost of this project may be eligible for partially funding using of Public Facilities Fees.

\* Project titles indicated with an asterisk (\*) are a request for a County funding contribution to a joint public project effort. Budget Approval Status: This request will be studied to determine its funding sources prior to proceeding.

Project Approval Status: This is a new request to be considered by the Board of Supervisors.

Project Status:: Current in the planning phase.

#### Resurfacing-Chip Seal 3 (River, Keyes and Gates Roads)

2006.042

31.30

Board Priority: A well-planned infrastructure system

CIP Category: Pending Implementation Location: Various

Lead Department: Public Works/Roads and Traffic

Placement of rubberized chip seal on the following roads: River Rd fr Crows Landing Rd to Hills Ferry; Keyes Rd from Geer to Santa Fe Rds; Gates Rd from Bacon Rd to SR132. Overlay Priority: 1.

Start/Completion Year: 2007 - 2008 Reference Plan: PW-CIP

Other Stakeholders:

Total Project Cost (est.): \$1,578,083 If Checked below:

Full Funding has been identified for this project.

County Cost of Project: \$157,809 Board of Supervisors has approved funding of this project.

Source of Funds: \$157,809 County Road fund; \$1,420,274 RTIP programmed

"x" indicates that the County cost of this project may be eligible for partially funding using of Public Facilities Fees.

\* Project titles indicated with an asterisk (\*) are a request for a County funding contribution to a joint public project effort.

Budget Approval Status: This request will be studied to determine its funding sources prior to proceeding.

Project Approval Status: This is a new request to be considered by the Board of Supervisors.

Fiscal Year 2007-2008



Project Nbr.

## Resurfacing-Chip Seal Church, Milnes, Milton, Patterson & Rodden Rd

2006.184

31.10

32.11

Board Priority: A well-planned infrastructure system

CIP Category: Pending Implementation Location: Empire

Lead Department: Public Works/Roads and Traffic

Install rubberized chip seal on Church, Milnes, Milton, Patterson and Rodden Roads. Chip Seal

priority: 4.

Start/Completion Year: 2007 - 2008 Reference Plan: PW-CIP

Other Stakeholders:

Total Project Cost (est.): \$1,580,000 If Checked below:

Full Funding has been identified for this project.

County Cost of Project: \$1,580,000 Board of Supervisors has approved funding of this project.

Source of Funds: \$1,422,000 RSTP; \$158,000 County Road Fund.

"x" indicates that the County cost of this project may be eligible for partially funding using of Public Facilities Fees.

\* Project titles indicated with an asterisk (\*) are a request for a County funding contribution to a joint public project effort. Budget Approval Status: This request will be studied to determine its funding sources prior to proceeding.

Project Approval Status: This is a new request to be considered by the Board of Supervisors.

Project Status:: This is a specific project implementation plan to a previously Board-approved master

plan. Board review of the specific plan, budget and funding is required prior to

proceeding.

Road Maintenance -- Asphalt Paving by Local Forces Program 2008 2006.145

Board Priority: A well-planned infrastructure system

CIP Category: Pending Implementation Location: Countywide

Lead Department: Public Works/Roads and Traffic

Asphalt paving of approximately 62.7 miles of County roadways over the next 10 years by local forces as a maintenance function. This is an annual contribution toward a 10-year program. PW

Maintenance Priority 1.

Start/Completion Year: 2007 - 2008 Reference Plan: PW-CIP

Other Stakeholders:

Total Project Cost (est.): \$420,000 If Checked below:

Full Funding has been identified for this project.

County Cost of Project: \$420,000 Board of Supervisors has approved funding of this project.

Source of Funds: County Road Fund.

Budget Approval Status: This request will be studied to determine its funding sources prior to proceeding.

Project Approval Status: This is a new request to be considered by the Board of Supervisors.

Project Status:: This is a specific project implementation plan to a previously Board-approved master

plan. Board review of the specific plan, budget and funding is required prior to

<sup>&</sup>quot;x" indicates that the County cost of this project may be eligible for partially funding using of Public Facilities Fees.

<sup>\*</sup> Project titles indicated with an asterisk (\*) are a request for a County funding contribution to a joint public project effort.

Fiscal Year 2007-2008



Project Nbr.

32.12

## Road Maintenance -- Asphalt Paving by Local Forces Program 2009

2006.146

Board Priority: A well-planned infrastructure system

CIP Category: Pending Implementation Location: Countywide

Lead Department: Public Works/Roads and Traffic

Asphalt paving of approximately 62.7 miles of County roadways over the next 10 years by local forces as a maintenance function. This is an annual contribution toward a 10-year program. PW

Maintenance Priority 1.

Start/Completion Year: 2008 - 2009 Reference Plan: PW-CIP

Other Stakeholders:

Total Project Cost (est.): \$441,000 If Checked below:

Full Funding has been identified for this project.

County Cost of Project: \$441,000 Board of Supervisors has approved funding of this project.

Source of Funds: County Road Funds

"x" indicates that the County cost of this project may be eligible for partially funding using of Public Facilities Fees.

\* Project titles indicated with an asterisk (\*) are a request for a County funding contribution to a joint public project effort.

Budget Approval Status: This request will be studied to determine its funding sources prior to proceeding.

Project Approval Status: This is a new request to be considered by the Board of Supervisors.

Project Status:: This is a specific project implementation plan to a previously Board-approved master

plan. Board review of the specific plan, budget and funding is required prior to

proceeding.

Road Maintenance -- Asphalt Paving by Local Forces Program 2010

**2006.147** 32.13

Board Priority: A well-planned infrastructure system

CIP Category: Pending Implementation Location: Countywide

Lead Department: Public Works/Roads and Traffic

Asphalt paving of approximately 62.7 miles of County roadways over the next 10 years by local forces as a maintenance function. This is an annual contribution toward a 10-year program. PW

Maintenance Priority 1.

Start/Completion Year: 2009 - 2010 Reference Plan: PW-CIP

Other Stakeholders:

Total Project Cost (est.): \$463,050 If Checked below:

Full Funding has been identified for this project.

County Cost of Project: \$463,050 Board of Supervisors has approved funding of this project.

Source of Funds: County Road Funds

"x" indicates that the County cost of this project may be eligible for partially funding using of Public Facilities Fees.

\* Project titles indicated with an asterisk (\*) are a request for a County funding contribution to a joint public project effort.

Budget Approval Status: This request will be studied to determine its funding sources prior to proceeding.

Project Approval Status: This is a new request to be considered by the Board of Supervisors.

Project Status:: This is a specific project implementation plan to a previously Board-approved master

plan. Board review of the specific plan, budget and funding is required prior to

Fiscal Year 2007-2008



Project Nbr.

32.14

#### Road Maintenance -- Asphalt Paving by Local Forces Program 2011

2006.148

Board Priority: A well-planned infrastructure system

CIP Category: Pending Implementation Location: Countywide

Lead Department: Public Works/Roads and Traffic

Asphalt paving of approximately 62.7 miles of County roadways over the next 10 years by local forces as a maintenance function. This is an annual contribution toward a 10-year program. PW

Maintenance Priority 1.

Start/Completion Year: 2010 - 2011 Reference Plan: PW-CIP

Other Stakeholders:

Total Project Cost (est.): \$486,202 If Checked below:

Full Funding has been identified for this project.

County Cost of Project: \$486,202 Board of Supervisors has approved funding of this project.

Source of Funds: County Road Funds.

"x" indicates that the County cost of this project may be eligible for partially funding using of Public Facilities Fees.

\* Project titles indicated with an asterisk (\*) are a request for a County funding contribution to a joint public project effort. Budget Approval Status: This request will be studied to determine its funding sources prior to proceeding.

Project Approval Status: This is a new request to be considered by the Board of Supervisors.

Project Status:: This is a specific project implementation plan to a previously Board-approved master

plan. Board review of the specific plan, budget and funding is required prior to

proceeding.

**Road Maintenance -- Asphalt Paving by Local Forces Program 2012** 

**2006.149** 32.15

Board Priority: A well-planned infrastructure system

CIP Category: Pending Implementation Location: Countywide

Lead Department: Public Works/Roads and Traffic

Asphalt paving of approximately 62.7 miles of County roadways over the next 10 years by local forces as a maintenance function. This is an annual contribution toward a 10-year program. PW

Maintenance Priority 1.

Start/Completion Year: 2011 - 2012 Reference Plan: PW-CIP

Other Stakeholders:

Total Project Cost (est.): \$510,513 If Checked below:

Full Funding has been identified for this project.

County Cost of Project: \$510,513 Board of Supervisors has approved funding of this project.

Source of Funds: County Road Funds.

Budget Approval Status: This request will be studied to determine its funding sources prior to proceeding.

Project Approval Status: This is a new request to be considered by the Board of Supervisors.

Project Status:: This is a specific project implementation plan to a previously Board-approved master

plan. Board review of the specific plan, budget and funding is required prior to

\_ "x" indicates that the County cost of this project may be eligible for partially funding using of Public Facilities Fees.

<sup>\*</sup> Project titles indicated with an asterisk (\*) are a request for a County funding contribution to a joint public project effort.

Fiscal Year 2007-2008



Project Nbr.

32.17

## Road Maintenance -- Asphalt Paving by Local Forces Program 2013

**2006.150** 32.16

Board Priority: A well-planned infrastructure system

CIP Category: Pending Implementation Location: Countywide

Lead Department: Public Works/Roads and Traffic

Asphalt paving of approximately 62.7 miles of County roadways over the next 10 years by local forces as a maintenance function. This is an annual contribution toward a 10-year program. PW

Maintenance Priority 1.

Start/Completion Year: 20	)12 - 2013	Reference Plan:	PW-CIP
---------------------------	------------	-----------------	--------

Other Stakeholders:

Total Project Cost (est.): \$536,038 | If Checked below:

County Cost of Project: \$536,038 | Full Funding has been identified for this project.

Board of Supervisors has approved funding of this project.

Source of Funds: County Road Funds.

"x" indicates that the County cost of this project may be eligible for partially funding using of Public Facilities Fees.

\* Project titles indicated with an asterisk (\*) are a request for a County funding contribution to a joint public project effort. Budget Approval Status: This request will be studied to determine its funding sources prior to proceeding.

Project Approval Status: This is a new request to be considered by the Board of Supervisors.

Project Status:: This is a specific project implementation plan to a previously Board-approved master

plan. Board review of the specific plan, budget and funding is required prior to

proceeding.

Road Maintenance -- Asphalt Paving by Local Forces Program 2014 2006.151

Board Priority: A well-planned infrastructure system

CIP Category: Pending Implementation Location: Countywide

Lead Department: Public Works/Roads and Traffic

Asphalt paving of approximately 62.7 miles of County roadways over the next 10 years by local forces as a maintenance function. This is an annual contribution toward a 10-year program. PW

Maintenance Priority 1.

Start/Completion Year: 2013 - 2014 Reference Plan: PW-CIP

Other Stakeholders:

Total Project Cost (est.): \$562,840 If Checked below:

Full Funding has been identified for this project.

County Cost of Project: \$562,840 Board of Supervisors has approved funding of this project.

Source of Funds: County Road Funds.

"x" indicates that the County cost of this project may be eligible for partially funding using of Public Facilities Fees.

\* Project titles indicated with an asterisk (\*) are a request for a County funding contribution to a joint public project effort.

Budget Approval Status: This request will be studied to determine its funding sources prior to proceeding.

Project Approval Status: This is a new request to be considered by the Board of Supervisors.

Project Status:: This is a specific project implementation plan to a previously Board-approved master

plan. Board review of the specific plan, budget and funding is required prior to

Fiscal Year 2007-2008



Project Nbr.

32.18

32.19

## Road Maintenance -- Asphalt Paving by Local Forces Program 2015

2006.152

Board Priority: A well-planned infrastructure system

CIP Category: Pending Implementation Location: Countywide

Lead Department: Public Works/Roads and Traffic

Asphalt paving of approximately 62.7 miles of County roadways over the next 10 years by local forces as a maintenance function. This is an annual contribution toward a 10-year program. PW

Maintenance Priority 1.

Start/Completion Year:	2014 - 2015	Reference Plan:	PW-CIP
------------------------	-------------	-----------------	--------

Other Stakeholders:

Total Project Cost (est.): \$590,982 If Checked below:

Full Funding has been identified for this project.

County Cost of Project: \$590,982 Board of Supervisors has approved funding of this project.

Source of Funds: County Road Funds.

Project Approval Status: This is a new request to be considered by the Board of Supervisors.

Project Status:: This is a specific project implementation plan to a previously Board-approved master

plan. Board review of the specific plan, budget and funding is required prior to

proceeding.

#### Road Maintenance -- Asphalt Paving by Local Forces Program 2016 2006.153

Board Priority: A well-planned infrastructure system

Pending Implementation Location: Countywide

Lead Department: Public Works/Roads and Traffic

Asphalt paving of approximately 62.7 miles of County roadways over the next 10 years by local forces as a maintenance function. This is an annual contribution toward a 10-year program. PW

Maintenance Priority 1.

Start/Completion Year: 2015 - 2016 Reference Plan: PW-CIP

Other Stakeholders:

CIP Category:

Total Project Cost (est.): \$620,531 If Checked below:

Full Funding has been identified for this project.

County Cost of Project: \$620,531 Board of Supervisors has approved funding of this project.

Source of Funds: PW-CIP

Project Approval Status: This is a new request to be considered by the Board of Supervisors.

Project Status:: This is a specific project implementation plan to a previously Board-approved master

plan. Board review of the specific plan, budget and funding is required prior to

\_ "x" indicates that the County cost of this project may be eligible for partially funding using of Public Facilities Fees.

<sup>\*</sup> Project titles indicated with an asterisk (\*) are a request for a County funding contribution to a joint public project effort.

Budget Approval Status: This request will be studied to determine its funding sources prior to proceeding.

\_\_ "x" indicates that the County cost of this project may be eligible for partially funding using of Public Facilities Fees.

<sup>\*</sup> Project titles indicated with an asterisk (\*) are a request for a County funding contribution to a joint public project effort.

Budget Approval Status: This request will be studied to determine its funding sources prior to proceeding.

Fiscal Year 2007-2008



Project Nbr.

## Road Maintenance -- Grinding Program 2008

**2006.136** 32.31

Board Priority: A well-planned infrastructure system

CIP Category: Pending Implementation Location: Countywide

Lead Department: Public Works/Roads and Traffic

Grinding of approximately 32.36 miles of County roadways by local forces to repair road structural failures. This is an annual contribution toward a 10-year program. PW Priority: 2. See Appendix D.

Reference Plan: PW-CIP Start/Completion Year: 2007 - 2008 Other Stakeholders: If Checked below: Total Project Cost (est.): \$105,000 Full Funding has been identified for this project. County Cost of Project: \$105,000 Board of Supervisors has approved funding of this project. Source of Funds: County Road Fund "x" indicates that the County cost of this project may be eligible for partially funding using of Public Facilities Fees. \* Project titles indicated with an asterisk (\*) are a request for a County funding contribution to a joint public project effort. Budget Approval Status: This request will be studied to determine its funding sources prior to proceeding. Project Approval Status: This is a new request to be considered by the Board of Supervisors. Project Status:: Current in the planning phase.

#### Road Maintenance -- Grinding Program 2009

**2006.137** 

Board Priority: A well-planned infrastructure system

CIP Category: Pending Implementation Location: Countywide

Lead Department: Public Works/Roads and Traffic

Grinding of approximately 32.36 miles of County roadways by local forces to repair road structural failures. This is an annual contribution toward a 10-year program. PW Priority: 2. See Appendix D.

Start/Completion Year: 2008 - 2009 Reference Plan: PW-CIP

Other Stakeholders:

Total Project Cost (est.): \$110,250 If Checked below:

Full Funding has been identified for this project.

County Cost of Project: \$110,250 Board of Supervisors has approved funding of this project.

Source of Funds: County Road Fund

Project Approval Status: This is a new request to be considered by the Board of Supervisors.

Project Status:: This is a specific project implementation plan to a previously Board-approved master

plan. Board review of the specific plan, budget and funding is required prior to

<sup>&</sup>quot;x" indicates that the County cost of this project may be eligible for partially funding using of Public Facilities Fees.

<sup>\*</sup> Project titles indicated with an asterisk (\*) are a request for a County funding contribution to a joint public project effort.

Budget Approval Status: This request will be studied to determine its funding sources prior to proceeding.

Fiscal Year 2007-2008



Project Nbr.

# Road Maintenance -- Grinding Program 2010

2006.138 32.33

**Board Priority:** A well-planned infrastructure system

CIP Category: Pending Implementation Location: Countywide

Public Works/Roads and Traffic Lead Department:

Grinding of approximately 32.36 miles of County roadways by local forces to repair road structural failures. This is an annual contribution toward a 10-year program. PW Priority: 2. See Appendix D.

oad Maintenance	oad Maintenance Grinding Program 2011 2006.13			
Project Status:: This is a specific project implementation plan to a previously Board-approved master plan. Board review of the specific plan, budget and funding is required prior to proceeding.			iter	
Project Approval Status: This is a new request to be considered by the Board of Supervisors.				
Budget Approval Status: This request will be studied to determine its funding sources prior to proceeding.				
* Project titles indicated with an asterisk (*) are a request for a County funding contribution to a joint public project effort.				
"x" indicates that the C	County cost of this project may be	eligible for partially funding using of Public Facilities Fees.		
Source of Funds:	County Road Fund.			
County Cost of Proje	ect: \$115,762	Board of Supervisors has approved funding of this projection	ect.	
Total Project Cost (e	st.): \$115,762	If Checked below: Full Funding has been identified for this project.		
Start/Completion Yea Other Stakeholders:	ar: 2009 - 2010	Reference Plan: PW-CIP		

#### Road Maintenance -- Grinding Program 2011

32 34

**Board Priority:** A well-planned infrastructure system

CIP Category: Pending Implementation Location: Countywide

**Public Works/Roads and Traffic** Lead Department:

Grinding of approximately 32.36 miles of County roadways by local forces to repair road structural failures. This is an annual contribution toward a 10-year program. PW Priority: 2. See Appendix D.

Start/Completion Year: Reference Plan: PW-CIP 2010 - 2011 Other Stakeholders: If Checked below: Total Project Cost (est.): \$121,551 Full Funding has been identified for this project. County Cost of Project: \$121,551 Board of Supervisors has approved funding of this project. Source of Funds: County Road Fund. "x" indicates that the County cost of this project may be eligible for partially funding using of Public Facilities Fees.

Project Approval Status: This is a new request to be considered by the Board of Supervisors.

Project Status:: This is a specific project implementation plan to a previously Board-approved master

plan. Board review of the specific plan, budget and funding is required prior to

<sup>\*</sup> Project titles indicated with an asterisk (\*) are a request for a County funding contribution to a joint public project effort. Budget Approval Status: This request will be studied to determine its funding sources prior to proceeding.

Fiscal Year 2007-2008



Project Nbr.

32.35

## **Road Maintenance -- Grinding Program 2012**

2006.140

Board Priority: A well-planned infrastructure system

CIP Category: Pending Implementation Location: Countywide

Lead Department: Public Works/Roads and Traffic

Grinding of approximately 32.36 miles of County roadways by local forces to repair road structural failures. This is an annual contribution toward a 10-year program. PW Priority: 2. See Appendix D.

2011 - 2012 Reference Plan: PW-CIP Start/Completion Year: Other Stakeholders: If Checked below: Total Project Cost (est.): \$127,628 Full Funding has been identified for this project. County Cost of Project: \$127,628 Board of Supervisors has approved funding of this project. Source of Funds: County Road Fund. "x" indicates that the County cost of this project may be eligible for partially funding using of Public Facilities Fees. \* Project titles indicated with an asterisk (\*) are a request for a County funding contribution to a joint public project effort. Budget Approval Status: This request will be studied to determine its funding sources prior to proceeding. Project Approval Status: This is a new request to be considered by the Board of Supervisors. This is a specific project implementation plan to a previously Board-approved master Project Status:: plan. Board review of the specific plan, budget and funding is required prior to proceeding.

## Road Maintenance -- Grinding Program 2013

**2006.141** 32.36

Board Priority: A well-planned infrastructure system

CIP Category: Pending Implementation Location: Countywide

Lead Department: Public Works/Roads and Traffic

Grinding of approximately 32.36 miles of County roadways by local forces to repair road structural failures. This is an annual contribution toward a 10-year program. PW Priority: 2. See Appendix D.

Start/Completion Year: 2012 - 2013 Reference Plan: PW-CIP Other Stakeholders:

Total Project Cost (est.): \$134,010 If Checked below:

Full Funding has been identified for this project.

County Cost of Project: \$134,010 — Board of Supervisors has approved funding of this project.

Source of Funds: County Road Fund.

Budget Approval Status: This request will be studied to determine its funding sources prior to proceeding.

Project Approval Status: This is a new request to be considered by the Board of Supervisors.

Project Status:: This is a specific project implementation plan to a previously Board-approved master

plan. Board review of the specific plan, budget and funding is required prior to

<sup>&</sup>quot;x" indicates that the County cost of this project may be eligible for partially funding using of Public Facilities Fees.

\* Project titles indicated with an asterisk (\*) are a request for a County funding contribution to a joint public project effort.

Fiscal Year 2007-2008



Project Nbr.

# Road Maintenance -- Grinding Program 2014

**2006.142** 32.37

Board Priority: A well-planned infrastructure system

CIP Category: Pending Implementation Location: Countywide

Lead Department: Public Works/Roads and Traffic

Grinding of approximately 32.36 miles of County roadways by local forces to repair road structural failures. This is an annual contribution toward a 10-year program. PW Priority: 2. See Appendix D.

2013 - 2014 Reference Plan: PW-CIP Start/Completion Year: Other Stakeholders: If Checked below: Total Project Cost (est.): \$140,710 Full Funding has been identified for this project. County Cost of Project: \$140,710 Board of Supervisors has approved funding of this project. Source of Funds: County Road Fund. "x" indicates that the County cost of this project may be eligible for partially funding using of Public Facilities Fees. \* Project titles indicated with an asterisk (\*) are a request for a County funding contribution to a joint public project effort. Budget Approval Status: This request will be studied to determine its funding sources prior to proceeding. Project Approval Status: This is a new request to be considered by the Board of Supervisors. Project Status:: This is a specific project implementation plan to a previously Board-approved master plan. Board review of the specific plan, budget and funding is required prior to proceeding.

## Road Maintenance -- Grinding Program 2015

**2006.143** 32.38

Board Priority: A well-planned infrastructure system

CIP Category: Pending Implementation Location: Countywide

Lead Department: Public Works/Roads and Traffic

Grinding of approximately 32.36 miles of County roadways by local forces to repair road structural failures. This is an annual contribution toward a 10-year program. PW Priority: 2. See Appendix D.

Start/Completion Year: 2014 - 2015

Other Stakeholders:

Total Project Cost (est.): \$147,746

County Cost of Project: \$147,746

Source of Funds: County Road Fund

Reference Plan: PW-CIP

| Checked below: Full Funding has been identified for this project. Board of Supervisors has approved funding of this project.

\_ "x" indicates that the County cost of this project may be eligible for partially funding using of Public Facilities Fees.

\* Project titles indicated with an asterisk (\*) are a request for a County funding contribution to a joint public project effort.

Budget Approval Status: This request will be studied to determine its funding sources prior to proceeding.

Project Approval Status: This is a new request to be considered by the Board of Supervisors.

Project Status:: This is a specific project implementation plan to a previously Board-approved master

plan. Board review of the specific plan, budget and funding is required prior to

Fiscal Year 2007-2008



Project Nbr.

32.39

# Road Maintenance -- Grinding Program 2016

2006.144

**Board Priority:** A well-planned infrastructure system

CIP Category: Pending Implementation Location: Countywide

Lead Department: **Public Works/Roads and Traffic** 

Grinding of approximately 32.36 miles of County roadways by local forces to repair road structural failures. This is an annual contribution toward a 10-year program. PW Priority: 2. See Appendix D.

2015 - 2016 Reference Plan: PW-CIP Start/Completion Year: Other Stakeholders: If Checked below: Total Project Cost (est.): \$155,133 Full Funding has been identified for this project. County Cost of Project: \$155,133 Board of Supervisors has approved funding of this project. Source of Funds: County Road Fund. "x" indicates that the County cost of this project may be eligible for partially funding using of Public Facilities Fees. \* Project titles indicated with an asterisk (\*) are a request for a County funding contribution to a joint public project effort. Budget Approval Status: This request will be studied to determine its funding sources prior to proceeding. Project Approval Status: This is a new request to be considered by the Board of Supervisors. This is a specific project implementation plan to a previously Board-approved master Project Status:: plan. Board review of the specific plan, budget and funding is required prior to proceeding. 2006.186

#### Road Maintenance -- Miscellaneous by Local Forces 2008

32.51

**Board Priority:** A well-planned infrastructure system

CIP Category: Pending Implementation Location: Countywide

**Public Works/Roads and Traffic** Lead Department:

Annual contribution toward drainage, patching, crack seal, tree and vegetation maintenance, mowing, grading, shoulder repair, traffic striping, pavement markings, bridge & pump maintenance, street sweeping by local forces. PW construction priority 1.1.

Reference Plan: PW-CIP Start/Completion Year: 2007 - 2008

Other Stakeholders:

If Checked below: Total Project Cost (est.): \$840,000

Full Funding has been identified for this project.

County Cost of Project: \$840,000 Board of Supervisors has approved funding of this project.

Source of Funds: County Road Maintenance funds.

Project Approval Status: This is a new request to be considered by the Board of Supervisors.

Project Status:: This is a specific project implementation plan to a previously Board-approved master

plan. Board review of the specific plan, budget and funding is required prior to

<sup>&</sup>quot;x" indicates that the County cost of this project may be eligible for partially funding using of Public Facilities Fees. \* Project titles indicated with an asterisk (\*) are a request for a County funding contribution to a joint public project effort.

Budget Approval Status: This request will be studied to determine its funding sources prior to proceeding.

Fiscal Year 2007-2008



Project Nbr.

# Road Maintenance -- Miscellaneous by Local Forces 2009

**2006.187** 32.52

Board Priority: A well-planned infrastructure system

CIP Category: Pending Implementation Location: Countywide

Lead Department: Public Works/Roads and Traffic

Annual contribution toward drainage, patching, crack seal, tree and vegetation maintenance, mowing, grading, shoulder repair, traffic striping, pavement markings, bridge & pump maintenance, street

sweeping by local forces. PW construction priority 1.2.

Start/Completion Year: 2008 - 2009 Reference Plan: PW-CIP

Other Stakeholders:

Total Project Cost (est.): \$882,000 If Checked below:

Full Funding has been identified for this project.

County Cost of Project: \$882,000 Board of Supervisors has approved funding of this project.

Source of Funds: County Road Maintenance funds.

"x" indicates that the County cost of this project may be eligible for partially funding using of Public Facilities Fees.

\* Project titles indicated with an asterisk (\*) are a request for a County funding contribution to a joint public project effort.

Budget Approval Status: This request will be studied to determine its funding sources prior to proceeding.

Project Approval Status: This is a new request to be considered by the Board of Supervisors.

Project Status:: This is a specific project implementation plan to a previously Board-approved master

plan. Board review of the specific plan, budget and funding is required prior to

proceeding.

#### Road Maintenance -- Miscellaneous by Local Forces 2010

**2006.188** 32.53

Board Priority: A well-planned infrastructure system

CIP Category: Pending Implementation Location: Countywide

Lead Department: Public Works/Roads and Traffic

Annual contribution toward drainage, patching, crack seal, tree and vegetation maintenance, mowing, grading, shoulder repair, traffic striping, pavement markings, bridge & pump maintenance, street sweeping by local forces. PW construction priority 1.3.

Start/Completion Year: 2009 - 2010 Reference Plan: PW-CIP

Other Stakeholders:

Total Project Cost (est.): \$926,100 If Checked below:

Full Funding has been identified for this project.

County Cost of Project: \$926,100 Board of Supervisors has approved funding of this project.

Source of Funds: County Road Maintenance funds.

"x" indicates that the County cost of this project may be eligible for partially funding using of Public Facilities Fees.

\* Project titles indicated with an asterisk (\*) are a request for a County funding contribution to a joint public project effort.

Budget Approval Status: This request will be studied to determine its funding sources prior to proceeding.

Project Approval Status: This is a new request to be considered by the Board of Supervisors.

Project Status:: This is a specific project implementation plan to a previously Board-approved master

plan. Board review of the specific plan, budget and funding is required prior to

Fiscal Year 2007-2008



Project Nbr.

# Road Maintenance -- Miscellaneous by Local Forces 2011

**2006.189** 32.54

Board Priority: A well-planned infrastructure system

CIP Category: Pending Implementation Location: Countywide

Lead Department: Public Works/Roads and Traffic

Annual contribution toward drainage, patching, crack seal, tree and vegetation maintenance, mowing, grading, shoulder repair, traffic striping, pavement markings, bridge & pump maintenance, street

sweeping by local forces. PW construction priority 1.4.

Start/Completion Year: 2010 - 2011 Reference Plan: PW-CIP

Other Stakeholders:

Total Project Cost (est.): \$972,405 If Checked below:

Full Funding has been identified for this project.

County Cost of Project: \$972,405 Board of Supervisors has approved funding of this project.

Source of Funds: County Road Maintenance funds.

"x" indicates that the County cost of this project may be eligible for partially funding using of Public Facilities Fees.

\* Project titles indicated with an asterisk (\*) are a request for a County funding contribution to a joint public project effort.

Budget Approval Status: This request will be studied to determine its funding sources prior to proceeding.

Project Approval Status: This is a new request to be considered by the Board of Supervisors.

Project Status:: This is a specific project implementation plan to a previously Board-approved master

plan. Board review of the specific plan, budget and funding is required prior to

proceeding.

#### Road Maintenance -- Miscellaneous by Local Forces 2012

**2006.190** 32.55

Board Priority: A well-planned infrastructure system

CIP Category: Pending Implementation Location: Countywide

Lead Department: Public Works/Roads and Traffic

Annual contribution toward drainage, patching, crack seal, tree and vegetation maintenance, mowing, grading, shoulder repair, traffic striping, pavement markings, bridge & pump maintenance, street sweeping by local forces. PW construction priority 1.5.

Start/Completion Year: 2011 - 2012 Reference Plan: PW-CIP

Other Stakeholders:

Total Project Cost (est.): \$1,021,025 If Checked below:

Full Funding has been identified for this project.

County Cost of Project: \$1,021,025 Board of Supervisors has approved funding of this project.

Source of Funds: County Road Maintenance funds.

Budget Approval Status: This request will be studied to determine its funding sources prior to proceeding.

Project Approval Status: This is a new request to be considered by the Board of Supervisors.

Project Status:: This is a specific project implementation plan to a previously Board-approved master

plan. Board review of the specific plan, budget and funding is required prior to

<sup>&</sup>quot;x" indicates that the County cost of this project may be eligible for partially funding using of Public Facilities Fees.

<sup>\*</sup> Project titles indicated with an asterisk (\*) are a request for a County funding contribution to a joint public project effort.

Fiscal Year 2007-2008



Project Nbr.

# Road Maintenance -- Miscellaneous by Local Forces 2013

**2006.191** 32.56

Board Priority: A well-planned infrastructure system

CIP Category: Pending Implementation Location: Countywide

Lead Department: Public Works/Roads and Traffic

Annual contribution toward drainage, patching, crack seal, tree and vegetation maintenance, mowing, grading, shoulder repair, traffic striping, pavement markings, bridge & pump maintenance, street

sweeping by local forces. PW construction priority 1.6.

Start/Completion Year: 2012 - 2013 Reference Plan: PW-CIP

Other Stakeholders:

Total Project Cost (est.): \$1,072,077 If Checked below:

Full Funding has been identified for this project.

County Cost of Project: \$1,072,077 Board of Supervisors has approved funding of this project.

Source of Funds: County Road Maintenance funds.

"x" indicates that the County cost of this project may be eligible for partially funding using of Public Facilities Fees.

\* Project titles indicated with an asterisk (\*) are a request for a County funding contribution to a joint public project effort.

Budget Approval Status: This request will be studied to determine its funding sources prior to proceeding.

Project Approval Status: This is a new request to be considered by the Board of Supervisors.

Project Status:: This is a specific project implementation plan to a previously Board-approved master

plan. Board review of the specific plan, budget and funding is required prior to

proceeding.

#### Road Maintenance -- Miscellaneous by Local Forces 2014

**2006.192** 32.57

Board Priority: A well-planned infrastructure system

CIP Category: Pending Implementation Location: Countywide

Lead Department: Public Works/Roads and Traffic

Annual contribution toward drainage, patching, crack seal, tree and vegetation maintenance, mowing, grading, shoulder repair, traffic striping, pavement markings, bridge & pump maintenance, street sweeping by local forces. PW construction priority 1.7.

Start/Completion Year: 2013 - 2014 Reference Plan: PW-CIP

Other Stakeholders:

Total Project Cost (est.): \$1,125,680 If Checked below:

Full Funding has been identified for this project.

County Cost of Project: \$1,125,680 Board of Supervisors has approved funding of this project.

Source of Funds: County Road Maintenance funds.

Budget Approval Status: This request will be studied to determine its funding sources prior to proceeding.

Project Approval Status: This is a new request to be considered by the Board of Supervisors.

Project Status:: This is a specific project implementation plan to a previously Board-approved master

plan. Board review of the specific plan, budget and funding is required prior to

<sup>&</sup>quot;x" indicates that the County cost of this project may be eligible for partially funding using of Public Facilities Fees.

<sup>\*</sup> Project titles indicated with an asterisk (\*) are a request for a County funding contribution to a joint public project effort.

Fiscal Year 2007-2008



Project Nbr.

# Road Maintenance -- Miscellaneous by Local Forces 2015

2006.193

32.58

**Board Priority:** A well-planned infrastructure system

CIP Category: Pending Implementation Location: Countywide

**Public Works/Roads and Traffic** Lead Department:

Annual contribution toward drainage, patching, crack seal, tree and vegetation maintenance, mowing, grading, shoulder repair, traffic striping, pavement markings, bridge & pump maintenance, street

sweeping by local forces. PW construction priority 1.8.

Reference Plan: PW-CIP Start/Completion Year: 2014 - 2015

Other Stakeholders:

If Checked below: Total Project Cost (est.): \$1,181,964

Full Funding has been identified for this project.

County Cost of Project: \$1,181,964 Board of Supervisors has approved funding of this project.

Source of Funds: County Road Maintenance funds.

"x" indicates that the County cost of this project may be eligible for partially funding using of Public Facilities Fees.

\* Project titles indicated with an asterisk (\*) are a request for a County funding contribution to a joint public project effort.

Budget Approval Status: This request will be studied to determine its funding sources prior to proceeding.

Project Approval Status: This is a new request to be considered by the Board of Supervisors.

This is a specific project implementation plan to a previously Board-approved master Project Status::

plan. Board review of the specific plan, budget and funding is required prior to

proceeding.

#### Road Maintenance -- Miscellaneous by Local Forces 2016

2006.194 32.59

**Board Priority:** A well-planned infrastructure system

CIP Category: Pending Implementation Location: Countywide

**Public Works/Roads and Traffic** Lead Department:

Annual contribution toward drainage, patching, crack seal, tree and vegetation maintenance, mowing, grading, shoulder repair, traffic striping, pavement markings, bridge & pump maintenance, street sweeping by local forces. PW construction priority 1.9.

Start/Completion Year:

2015 - 2016

Reference Plan: PW-CIP

Other Stakeholders:

If Checked below: Total Project Cost (est.): \$1,241,063

Full Funding has been identified for this project.

County Cost of Project: \$1,241,063 Board of Supervisors has approved funding of this project.

Source of Funds: County Road Maintenance funds.

Budget Approval Status: This request will be studied to determine its funding sources prior to proceeding.

Project Approval Status: This is a new request to be considered by the Board of Supervisors.

Project Status:: This is a specific project implementation plan to a previously Board-approved master

plan. Board review of the specific plan, budget and funding is required prior to

<sup>&</sup>quot;x" indicates that the County cost of this project may be eligible for partially funding using of Public Facilities Fees.

<sup>\*</sup> Project titles indicated with an asterisk (\*) are a request for a County funding contribution to a joint public project effort.

Fiscal Year 2007-2008



Project Nbr.

# Road Maintenance -- Resurfacing by Local Forces 2008

**2006.175** 32.71

Board Priority: A well-planned infrastructure system

CIP Category: Pending Implementation Location: Countywide

Lead Department: Public Works/Roads and Traffic

Install a chip or slurry seal on approximately 5 miles of County roadways per year. Chip and slurry seals replace the wearing surface and seal the roadway from the infiltration of water. Contribution

toward 10 year maintenance program. Priority: 1.

Start/Completion Year: 2007 - 2008 Reference Plan: PW-CIP

Other Stakeholders:

Total Project Cost (est.): \$131,250 If Checked below:

Full Funding has been identified for this project.

County Cost of Project: \$131,250 Board of Supervisors has approved funding of this project.

Source of Funds: County Road Fund-Maintenance

"x" indicates that the County cost of this project may be eligible for partially funding using of Public Facilities Fees.

\* Project titles indicated with an asterisk (\*) are a request for a County funding contribution to a joint public project effort.

Budget Approval Status: This request will be studied to determine its funding sources prior to proceeding.

Project Approval Status: This is a new request to be considered by the Board of Supervisors.

Project Status:: This is a specific project implementation plan to a previously Board-approved master

plan. Board review of the specific plan, budget and funding is required prior to

proceeding.

# Road Maintenance -- Resurfacing by Local Forces 2009

**2006.176** 

Board Priority: A well-planned infrastructure system

CIP Category: Pending Implementation Location: Countywide

Lead Department: Public Works/Roads and Traffic

Install a chip or slurry seal on approximately 5 miles of County roadways per year. Chip and slurry seals replace the wearing surface and seal the roadway from the infiltration of water. Contribution toward 10 year maintenance program. Priority: 1.

Start/Completion Year: 2008 - 2009 Reference Plan: PW-CIP

Other Stakeholders:

Total Project Cost (est.): \$137,812 If Checked below:

Full Funding has been identified for this project.

County Cost of Project: \$137,812 — Board of Supervisors has approved funding of this project.

Source of Funds: County Road Maintenance funds

Budget Approval Status: This request will be studied to determine its funding sources prior to proceeding.

Project Approval Status: This is a new request to be considered by the Board of Supervisors.

Project Status:: This is a specific project implementation plan to a previously Board-approved master

plan. Board review of the specific plan, budget and funding is required prior to

<sup>&</sup>quot;x" indicates that the County cost of this project may be eligible for partially funding using of Public Facilities Fees.

<sup>\*</sup> Project titles indicated with an asterisk (\*) are a request for a County funding contribution to a joint public project effort.

Fiscal Year 2007-2008



Project Nbr.

# Road Maintenance -- Resurfacing by Local Forces 2010

**2006.177** 32.73

Board Priority: A well-planned infrastructure system

CIP Category: Pending Implementation Location: Countywide

Lead Department: Public Works/Roads and Traffic

Install a chip or slurry seal on approximately 5 miles of County roadways per year. Chip and slurry seals replace the wearing surface and seal the roadway from the infiltration of water. Contribution

toward 10 year maintenance program. Priority: 1.

Start/Completion Year: 2009 - 2010 Reference Plan: PW-CIP

Other Stakeholders:

Project Approval Status:

Total Project Cost (est.): \$144,703 If Checked below:

Full Funding has been identified for this project.

County Cost of Project: \$144,703 Board of Supervisors has approved funding of this project.

Source of Funds: County Road Funds-Maintenance

"x" indicates that the County cost of this project may be eligible for partially funding using of Public Facilities Fees.

\* Project titles indicated with an asterisk (\*) are a request for a County funding contribution to a joint public project effort. Budget Approval Status: This request will be studied to determine its funding sources prior to proceeding.

Project Status:: This is a specific project implementation plan to a previously Board-approved master

This is a new request to be considered by the Board of Supervisors.

plan. Board review of the specific plan, budget and funding is required prior to

proceeding.

#### Road Maintenance -- Resurfacing by Local Forces 2011

**2006.178** 

Board Priority: A well-planned infrastructure system

CIP Category: Pending Implementation Location: Countywide

Lead Department: Public Works/Roads and Traffic

Install a chip or slurry seal on approximately 5 miles of County roadways per year. Chip and slurry seals replace the wearing surface and seal the roadway from the infiltration of water. Contribution toward 10 year maintenance program. Priority: 1.

Start/Completion Year: 2010 - 2011 Reference Plan: PW-CIP

Other Stakeholders:

Total Project Cost (est.): \$151,938 If Checked below:

Full Funding has been identified for this project.

County Cost of Project: \$151,938 — Board of Supervisors has approved funding of this project.

Source of Funds: County Road Funds-Maintenance

Budget Approval Status: This request will be studied to determine its funding sources prior to proceeding.

Project Approval Status: This is a new request to be considered by the Board of Supervisors.

Project Status:: This is a specific project implementation plan to a previously Board-approved master

plan. Board review of the specific plan, budget and funding is required prior to

<sup>&</sup>quot;x" indicates that the County cost of this project may be eligible for partially funding using of Public Facilities Fees.

<sup>\*</sup> Project titles indicated with an asterisk (\*) are a request for a County funding contribution to a joint public project effort.

Fiscal Year 2007-2008



Project Nbr.

32.75

# Road Maintenance -- Resurfacing by Local Forces 2012

2006.179

Board Priority: A well-planned infrastructure system

CIP Category: Pending Implementation Location: Countywide

Lead Department: Public Works/Roads and Traffic

Install a chip or slurry seal on approximately 5 miles of County roadways per year. Chip and slurry seals replace the wearing surface and seal the roadway from the infiltration of water. Contribution

toward 10 year maintenance program. Priority: 1.

Start/Completion Year: 2011 - 2012 Reference Plan: PW-CIP

Other Stakeholders:

Total Project Cost (est.): \$159,535 If Checked below:

Full Funding has been identified for this project.

County Cost of Project: \$159,535 Board of Supervisors has approved funding of this project.

Source of Funds: County Road Maintenance funds

"x" indicates that the County cost of this project may be eligible for partially funding using of Public Facilities Fees.

\* Project titles indicated with an asterisk (\*) are a request for a County funding contribution to a joint public project effort.

Budget Approval Status: This request will be studied to determine its funding sources prior to proceeding.

Project Approval Status: This is a new request to be considered by the Board of Supervisors.

Project Status:: This is a specific project implementation plan to a previously Board-approved master

plan. Board review of the specific plan, budget and funding is required prior to

proceeding

# Road Maintenance -- Resurfacing by Local Forces 2013

**2006.180** 32.76

Board Priority: A well-planned infrastructure system

CIP Category: Pending Implementation Location: Countywide

Lead Department: Public Works/Roads and Traffic

Install a chip or slurry seal on approximately 5 miles of County roadways per year. Chip and slurry seals replace the wearing surface and seal the roadway from the infiltration of water. Contribution toward 10 year maintenance program. Priority: 1.

Start/Completion Year: 2012 - 2013 Reference Plan: PW-CIP

Other Stakeholders:

Total Project Cost (est.): \$167,512 If Checked below:

Full Funding has been identified for this project.

County Cost of Project: \$167,512 — Board of Supervisors has approved funding of this project.

Source of Funds: County Road Maintenance funds

Budget Approval Status: This request will be studied to determine its funding sources prior to proceeding.

Project Approval Status: This is a new request to be considered by the Board of Supervisors.

Project Status:: This is a specific project implementation plan to a previously Board-approved master

plan. Board review of the specific plan, budget and funding is required prior to

\_\_ "x" indicates that the County cost of this project may be eligible for partially funding using of Public Facilities Fees.

<sup>\*</sup> Project titles indicated with an asterisk (\*) are a request for a County funding contribution to a joint public project effort.

Fiscal Year 2007-2008



Project Nbr.

# Road Maintenance -- Resurfacing by Local Forces 2014

**2006.181** 32.77

Board Priority: A well-planned infrastructure system

CIP Category: Pending Implementation Location: Countywide

Lead Department: Public Works/Roads and Traffic

Install a chip or slurry seal on approximately 5 miles of County roadways per year. Chip and slurry seals replace the wearing surface and seal the roadway from the infiltration of water. Contribution

toward 10 year maintenance program. Priority: 1.

Start/Completion Year: 2013 - 2014 Reference Plan: PW-CIP

Other Stakeholders:

Total Project Cost (est.): \$175,888 If Checked below:

Full Funding has been identified for this project.

County Cost of Project: \$175,888 Board of Supervisors has approved funding of this project.

Source of Funds: County Road Maintenance funds

"x" indicates that the County cost of this project may be eligible for partially funding using of Public Facilities Fees.

\* Project titles indicated with an asterisk (\*) are a request for a County funding contribution to a joint public project effort.

Budget Approval Status: This request will be studied to determine its funding sources prior to proceeding.

Project Approval Status: This is a new request to be considered by the Board of Supervisors.

Project Status:: This is a specific project implementation plan to a previously Board-approved master

plan. Board review of the specific plan, budget and funding is required prior to

proceeding

# Road Maintenance -- Resurfacing by Local Forces 2015

**2006.182** 32.78

Board Priority: A well-planned infrastructure system

CIP Category: Pending Implementation Location: Countywide

Lead Department: Public Works/Roads and Traffic

Install a chip or slurry seal on approximately 5 miles of County roadways per year. Chip and slurry seals replace the wearing surface and seal the roadway from the infiltration of water. Contribution toward 10 year maintenance program. Priority: 1.

Start/Completion Year: 2014 - 2015 Reference Plan: PW-CIP

Other Stakeholders:

Total Project Cost (est.): \$184,682 If Checked below:

Full Funding has been identified for this project.

County Cost of Project: \$184,682 — Board of Supervisors has approved funding of this project.

Source of Funds: County Road Maintenance Funds

Budget Approval Status: This request will be studied to determine its funding sources prior to proceeding.

Project Approval Status: This is a new request to be considered by the Board of Supervisors.

Project Status:: This is a specific project implementation plan to a previously Board-approved master

plan. Board review of the specific plan, budget and funding is required prior to

<sup>&</sup>quot;x" indicates that the County cost of this project may be eligible for partially funding using of Public Facilities Fees.

<sup>\*</sup> Project titles indicated with an asterisk (\*) are a request for a County funding contribution to a joint public project effort.

Fiscal Year 2007-2008



Project Nbr.

# Road Maintenance -- Resurfacing by Local Forces 2016

**2006.183** 32.79

Board Priority: A well-planned infrastructure system

CIP Category: Pending Implementation Location: Countywide

Lead Department: Public Works/Roads and Traffic

Install a chip or slurry seal on approximately 5 miles of County roadways per year. Chip and slurry seals replace the wearing surface and seal the roadway from the infiltration of water. Contribution

toward 10 year maintenance program. Priority: 1.

Start/Completion Year: 2015 - 2016 Reference Plan: PW-CIP

Other Stakeholders:

Total Project Cost (est.): \$193,916 If Checked below:

Full Funding has been identified for this project.

County Cost of Project: \$193,916 Board of Supervisors has approved funding of this project.

Source of Funds: County Road Maintenance funds.

"x" indicates that the County cost of this project may be eligible for partially funding using of Public Facilities Fees.

\* Project titles indicated with an asterisk (\*) are a request for a County funding contribution to a joint public project effort.

Budget Approval Status: This request will be studied to determine its funding sources prior to proceeding.

Project Approval Status: This is a new request to be considered by the Board of Supervisors.

Project Status:: This is a specific project implementation plan to a previously Board-approved master

plan. Board review of the specific plan, budget and funding is required prior to

proceeding.

Salida Blvd Corridor -- Phase 1

2006.046

43.10

Board Priority: A well-planned infrastructure system

CIP Category: Pending Implementation Location: Salida

Lead Department: Public Works/Roads and Traffic

Construct sidewalks, street lighting, and landscaping area around the intersection of Broadway Avenue and Salida Blvd. To improve the entrance to the Town of Salida. Construction Priority: 2.

Start/Completion Year: 2006 - 2009 Reference Plan: PW-CIP

Other Stakeholders:

Total Project Cost (est.): \$1,271,600 Full Funding has been identified for this project.

County Cost of Project: \$1,271,600 Board of Supervisors has approved funding of this project.

Source of Funds: \$124,654 Salida Redevelopment funds; \$600,354 Federal TEA funds;

\$546,592 Salida EIR fee

\_\_ "x" indicates that the County cost of this project may be eligible for partially funding using of Public Facilities Fees.

\* Project titles indicated with an asterisk (\*) are a request for a County funding contribution to a joint public project effort.

Budget Approval Status: This request will be studied to determine its funding sources prior to proceeding.

Project Approval Status: This is a new request to be considered by the Board of Supervisors.

Fiscal Year 2007-2008



Project Nbr.

44.12

2006.011

# Santa Fe Avenue at Tuolumne River Bridge Replacement

Board Priority: A well-planned infrastructure system

CIP Category: Pending Implementation Location: Hughson

Lead Department: Public Works/Roads and Traffic

Replace seismically deficient bridge across the Tuolumne River at the Santa Fe Avenue river

crossing. PW Priority: 6

Start/Completion Year: 1997 - 2010 Reference Plan: PW-CIP

Other Stakeholders:

Total Project Cost (est.): \$12,646,483 If Checked below:

Full Funding has been identified for this project.

County Cost of Project: \$12,646,483 Board of Supervisors has approved funding of this project.

Source of Funds: \$963,000 Co Public Works; \$3,744,000 HBR programmed

x "x" indicates that the County cost of this project may be eligible for partially funding using of Public Facilities Fees.

\* Project titles indicated with an asterisk (\*) are a request for a County funding contribution to a joint public project effort.

Budget Approval Status: This request will be studied to determine its funding sources prior to proceeding.

Project Approval Status: This is a new request to be considered by the Board of Supervisors.

Project Status:: Current in the planning phase.

#### Albers Road at Dry Creek Bridge Widening

2006.174

1 34

Board Priority: A well-planned infrastructure system

CIP Category: Future Project/Master Planned Location: Hughson

Lead Department: Public Works/Roads and Traffic

Widen or replace the bridge to accommodate the future widening of Albers Road Phase 3.

Start/Completion Year: 1995 - 2012 Reference Plan: PW-CIP

Other Stakeholders:

Total Project Cost (est.): \$12,826,293 If Checked below:

Full Funding has been identified for this project.

County Cost of Project: \$12,826,293 Board of Supervisors has approved funding of this project.

Source of Funds: Public Facilities Fees-RTIF

"x" indicates that the County cost of this project may be eligible for partially funding using of Public Facilities Fees.

\* Project titles indicated with an asterisk (\*) are a request for a County funding contribution to a joint public project effort.

Budget Approval Status: This request will be studied to determine its funding sources prior to proceeding.

Project Approval Status: This is a new request to be considered by the Board of Supervisors.

Project Status:: This is a specific project implementation plan to a previously Board-approved master

plan. Board review of the specific plan, budget and funding is required prior to

Fiscal Year 2007-2008



Project Nbr.

1.20

# Albers Road Widening -- Phase 2

2006.050

Board Priority: A well-planned infrastructure system

CIP Category: Future Project/Master Planned Location: Oakdale

Lead Department: Public Works/Roads and Traffic

Widen Albers Road between Claribel Road and Milnes Road to three lanes. Construction Priority: 6.

Start/Completion Year: 2008 - 2010 Reference Plan: PW-CIP

Other Stakeholders:

Total Project Cost (est.): \$1,659,023 If Checked below:

Full Funding has been identified for this project.

County Cost of Project: \$1,659,023 Board of Supervisors has approved funding of this project.

Source of Funds: Public Facilities Fees; RTIF

 $\underline{\boldsymbol{x}}$  "x" indicates that the County cost of this project may be eligible for partially funding using of Public Facilities Fees.

\* Project titles indicated with an asterisk (\*) are a request for a County funding contribution to a joint public project effort.

Budget Approval Status: This request will be studied to determine its funding sources prior to proceeding.

Project Approval Status: This is a new request to be considered by the Board of Supervisors.

Project Status:: Current in the planning phase.

Albers Road Widening -- Phase 3

2006.053

1.30

Board Priority: A well-planned infrastructure system

CIP Category: Future Project/Master Planned Location: Hickman

Lead Department: Public Works/Roads and Traffic

Widen Albers Road between Milnes and Yosemite Boulevard to three lanes plus replace bridge over

Dry Creek. Construction Priority: 9.

Start/Completion Year: 2010 - 2012 Reference Plan: PW-CIP

Other Stakeholders:

Total Project Cost (est.): \$2,169,534 If Checked below:

Full Funding has been identified for this project.

County Cost of Project: \$2,169,534 Board of Supervisors has approved funding of this project.

Source of Funds: Public Facilities Fees RTIF

x "x" indicates that the County cost of this project may be eligible for partially funding using of Public Facilities Fees.

\* Project titles indicated with an asterisk (\*) are a request for a County funding contribution to a joint public project effort.

Budget Approval Status: This request will be studied to determine its funding sources prior to proceeding.

Project Approval Status: This is a new request to be considered by the Board of Supervisors.

Fiscal Year 2007-2008



Project Nbr.

#### Carpenter Road at Beverly Drive and Robertson Road Traffic Signals

**2006.089** 2.00

Board Priority: A well-planned infrastructure system

CIP Category: Future Project/Master Planned Location: West Modesto

Lead Department: Public Works/Roads and Traffic

Install traffic signals at the intersections of Carpenter Road and Beverly Drive and at Robertson

Road. Signal Priority: 7.

Start/Completion Year: 2006 - 2009 Reference Plan: PW-CIP

Other Stakeholders:

Total Project Cost (est.): \$940,000 If Checked below:

Full Funding has been identified for this project.

County Cost of Project: \$107,818 Board of Supervisors has approved funding of this project.

Source of Funds: \$107,818 County Road fund; \$832,182 RSTP

"x" indicates that the County cost of this project may be eligible for partially funding using of Public Facilities Fees.

\* Project titles indicated with an asterisk (\*) are a request for a County funding contribution to a joint public project effort. Budget Approval Status: This request will be studied to determine its funding sources prior to proceeding.

Project Approval Status: This is a new request to be considered by the Board of Supervisors.

Project Status:: Current in the planning phase.

#### Carpenter Road at Crows Landing Road Traffic Signals

2006.107

5 64

Board Priority: A well-planned infrastructure system

CIP Category: Future Project/Master Planned Location: Crows Landing

Lead Department: Public Works/Roads and Traffic

Install traffic signals and required road widening at the intersection of Carpenter Road and Crows

Landing Road. Signal Priority: 21.

Start/Completion Year: 2015 - 2017 Reference Plan: PW-CIP

Other Stakeholders:

Total Project Cost (est.): \$1,747,697 If Checked below:

Full Funding has been identified for this project.

County Cost of Project: \$1,747,697 Board of Supervisors has approved funding of this project.

Source of Funds: Public Facilities Fees; RTIF

**x** "x" indicates that the County cost of this project may be eligible for partially funding using of Public Facilities Fees.

\* Project titles indicated with an asterisk (\*) are a request for a County funding contribution to a joint public project effort.

Budget Approval Status: This request will be studied to determine its funding sources prior to proceeding.

Project Approval Status: This is a new request to be considered by the Board of Supervisors.

Fiscal Year 2007-2008



Project Nbr.

2.12

2006.103

# **Carpenter Road at Grayson Road Traffic Signals**

Board Priority: A well-planned infrastructure system

CIP Category: Future Project/Master Planned Location: Ceres

Lead Department: Public Works/Roads and Traffic

Install traffic signals and required road widening at the intersection of Carpenter Road and Grayson

Road. Signal Priority: 17.

Start/Completion Year: 2011 - 2013 Reference Plan: PW-CIP

Other Stakeholders:

Total Project Cost (est.): \$2,038,811 If Checked below:

Full Funding has been identified for this project.

County Cost of Project: \$2,038,811 Board of Supervisors has approved funding of this project.

Source of Funds: Public Facilities Fees

**x** "x" indicates that the County cost of this project may be eligible for partially funding using of Public Facilities Fees.

\* Project titles indicated with an asterisk (\*) are a request for a County funding contribution to a joint public project effort. Budget Approval Status: This request will be studied to determine its funding sources prior to proceeding.

Project Approval Status: This is a new request to be considered by the Board of Supervisors.

Project Status:: Current in the planning phase.

#### Carpenter Road at Keyes Road Traffic Signals

2006.104

2 14

Board Priority: A well-planned infrastructure system

CIP Category: Future Project/Master Planned Location: Ceres

Lead Department: Public Works/Roads and Traffic

Install traffic signals and required road widening at the intersection of Carpenter Road and Keyes

Road. Signal Priority: 18.

Start/Completion Year: 2014 - 2016 Reference Plan: PW-CIP

Other Stakeholders:

Total Project Cost (est.): \$2,038,811 If Checked below:

Full Funding has been identified for this project.

County Cost of Project: \$2,038,811 Board of Supervisors has approved funding of this project.

Source of Funds: Public Facilities Fees

x "x" indicates that the County cost of this project may be eligible for partially funding using of Public Facilities Fees.

\* Project titles indicated with an asterisk (\*) are a request for a County funding contribution to a joint public project effort.

Budget Approval Status: This request will be studied to determine its funding sources prior to proceeding.

Project Approval Status: This is a new request to be considered by the Board of Supervisors.

Fiscal Year 2007-2008



Project Nbr.

2.32

2006.097

# Carpenter Road at West Main Avenue Traffic Signals

Board Priority: A well-planned infrastructure system

CIP Category: Future Project/Master Planned Location: Mountain View

Lead Department: Public Works/Roads and Traffic

Install traffic signals and required road widening at the intersection of Carpenter Road and West Main

Avenue. Signal Priority: 20.

Start/Completion Year: 2014 - 2016 Reference Plan: PW-CIP

Other Stakeholders:

Total Project Cost (est.): \$1,793,254 If Checked below:

Full Funding has been identified for this project.

County Cost of Project: \$1,793,254 Board of Supervisors has approved funding of this project.

Source of Funds: Public Facilities Fess

**x** "x" indicates that the County cost of this project may be eligible for partially funding using of Public Facilities Fees.

\* Project titles indicated with an asterisk (\*) are a request for a County funding contribution to a joint public project effort. Budget Approval Status: This request will be studied to determine its funding sources prior to proceeding.

Project Approval Status: This is a new request to be considered by the Board of Supervisors.

Project Status:: Current in the planning phase.

#### Carpenter Road Widening -- Phase 1

2006.069

2 10

Board Priority: A well-planned infrastructure system

CIP Category: Future Project/Master Planned Location: Ceres

Lead Department: Public Works/Roads and Traffic

Widen Carpenter Road between Whitmore Avenue and Keyes Road to three lanes and install

required drainage facilities. Construction Priority: 10.

Start/Completion Year: 2011 - 2013 Reference Plan: PW-CIP

Other Stakeholders:

Total Project Cost (est.): \$2,310,833 If Checked below:

Full Funding has been identified for this project.

County Cost of Project: \$2,310,833 Board of Supervisors has approved funding of this project.

Source of Funds: Public Facilities Fees; RTIF

x "x" indicates that the County cost of this project may be eligible for partially funding using of Public Facilities Fees.

\* Project titles indicated with an asterisk (\*) are a request for a County funding contribution to a joint public project effort.

Budget Approval Status: This request will be studied to determine its funding sources prior to proceeding.

Project Approval Status: This is a new request to be considered by the Board of Supervisors.

Fiscal Year 2007-2008



Project Nbr.

# **Carpenter Road Widening -- Phase 2**

**2006.070** 2.20

Board Priority: A well-planned infrastructure system

CIP Category: Future Project/Master Planned Location: Mountain View

Lead Department: Public Works/Roads and Traffic

Widen Carpenter Road between Keyes Road and Monte Vista Avenue to three lanes and install the

required drainage facilities. Construction Priority: 26.

Start/Completion Year: 2014 - 2016 Reference Plan: PW-CIP

Other Stakeholders:

Total Project Cost (est.): \$1,757,216 If Checked below:

Full Funding has been identified for this project.

County Cost of Project: \$1,757,216 Board of Supervisors has approved funding of this project.

Source of Funds: Public Facilities Fees; RTIF

**x** "x" indicates that the County cost of this project may be eligible for partially funding using of Public Facilities Fees.

\* Project titles indicated with an asterisk (\*) are a request for a County funding contribution to a joint public project effort. Budget Approval Status: This request will be studied to determine its funding sources prior to proceeding.

Project Approval Status: This is a new request to be considered by the Board of Supervisors.

Project Status:: Current in the planning phase.

#### Carpenter Road Widening -- Phase 3

2006.071

2.30

Board Priority: A well-planned infrastructure system

CIP Category: Future Project/Master Planned Location: Mountain View

Lead Department: Public Works/Roads and Traffic

Widen Carpenter Road between Monte Vista Avenue and West Main to three lanes and install

required drainage facilities. Construction Priority: 27.

Start/Completion Year: 2016 - 2018 Reference Plan: PW-CIP

Other Stakeholders:

Total Project Cost (est.): \$1,857,216 If Checked below:

Full Funding has been identified for this project.

County Cost of Project: \$1,857,216 Board of Supervisors has approved funding of this project.

Source of Funds: Public Facilities Fees; RTIF

x "x" indicates that the County cost of this project may be eligible for partially funding using of Public Facilities Fees.

\* Project titles indicated with an asterisk (\*) are a request for a County funding contribution to a joint public project effort.

Budget Approval Status: This request will be studied to determine its funding sources prior to proceeding.

Project Approval Status: This is a new request to be considered by the Board of Supervisors.

Fiscal Year 2007-2008



Project Nbr.

2006.077

3.00

# Claus Road Widening: Terminal to Claribel Roads

Board Priority: A well-planned infrastructure system

CIP Category: Future Project/Master Planned Location: Riverbank

Lead Department: Public Works/Roads and Traffic

Widen Claus Road between Terminal and Claribel Roads to seven lanes. Construction Priority: 33.

Reference Plan: PW-CIP Start/Completion Year: 2022 - 2024 Other Stakeholders: If Checked below: Total Project Cost (est.): \$4,653,000 Full Funding has been identified for this project. County Cost of Project: \$4,653,000 Board of Supervisors has approved funding of this project. Source of Funds: **Public Facilities Fess x** "x" indicates that the County cost of this project may be eligible for partially funding using of Public Facilities Fees. \* Project titles indicated with an asterisk (\*) are a request for a County funding contribution to a joint public project effort. Budget Approval Status: This request will be studied to determine its funding sources prior to proceeding. Project Approval Status: This is a new request to be considered by the Board of Supervisors.

# **Compressed Natural Gas Maintenance Facilities**

2006.116

4 10

Board Priority: A well-planned infrastructure system

CIP Category: Future Project/Master Planned Location: Various

Current in the planning phase.

Lead Department: Public Works/Roads and Traffic

Construct a facility for the maintenance and repair of CNG vehicles. Specialized CNG facility requirements apply. Cooperative program with Riverbank; County's share of cost = approx. 40%.

Construction Priority: 4.

Project Status::

Start/Completion Year: 2000 - 2009 Reference Plan: PW-CIP

Other Stakeholders: City of Riverbank

Total Project Cost (est.): \$870,000 If Checked below:

Full Funding has been identified for this project.

County Cost of Project: \$70,000 Board of Supervisors has approved funding of this project.

Source of Funds: \$40K Public Works budget; \$60K Riverbank; \$770K CMAQ

"x" indicates that the County cost of this project may be eligible for partially funding using of Public Facilities Fees.

\* Project titles indicated with an asterisk (\*) are a request for a County funding contribution to a joint public project effort.

Budget Approval Status: This request will be studied to determine its funding sources prior to proceeding.

Project Approval Status: This is a new request to be considered by the Board of Supervisors.

Fiscal Year 2007-2008



Project Nbr.

**2007.039** 07-106

#### **Conventional Chip Overlay Program 2008/2009**

Board Priority: A well-planned infrastructure system

CIP Category: Future Project/Master Planned Location: Various

Lead Department: Public Works/Roads and Traffic

Apply conventional chip overlay to approximately 76 miles of various roadways throughout the

County, by local forces.

Start/Completion Year: 2008 - 2009 Reference Plan:

Other Stakeholders:

Total Project Cost (est.): \$2,290,000 If Checked below:

X Full Funding has been identified for this project.

County Cost of Project: \$2,290,000 Board of Supervisors has approved funding of this project.

Source of Funds: Proposition 42 and/or Proposition 1B

"x" indicates that the County cost of this project may be eligible for partially funding using of Public Facilities Fees.

\* Project titles indicated with an asterisk (\*) are a request for a County funding contribution to a joint public project effort. Budget Approval Status: This request will be studied to determine its funding sources prior to proceeding.

Project Approval Status: This is a new request to be considered by the Board of Supervisors.

Project Status:: Current in the planning phase.

# Conventional Chip Overlay Program 2009/2010

2007.040

07-107

Board Priority: A well-planned infrastructure system

CIP Category: Future Project/Master Planned Location: Various

Lead Department: Public Works/Roads and Traffic

Apply conventional chip overlay to approximately 79 miles of various roadways throughout Stanislaus

County, by local forces.

Start/Completion Year: 2009 - 2010 Reference Plan:

Other Stakeholders:

Total Project Cost (est.): \$2,370,000 If Checked below:

χ Full Funding has been identified for this project.

County Cost of Project: \$2,370,000 Board of Supervisors has approved funding of this project.

Source of Funds: Proposition 42 and/or Proposition 1B

"x" indicates that the County cost of this project may be eligible for partially funding using of Public Facilities Fees.

\* Project titles indicated with an asterisk (\*) are a request for a County funding contribution to a joint public project effort.

Budget Approval Status: This request will be studied to determine its funding sources prior to proceeding.

Project Approval Status: This is a new request to be considered by the Board of Supervisors.

Fiscal Year 2007-2008



Project Nbr.

2007.034 07-101

# County Overlay 2008/2009

**Board Priority:** A well-planned infrastructure system

CIP Category: Location: Various Future Project/Master Planned

**Public Works/Roads and Traffic** Lead Department:

Asphalt overlay of approximately 25 miles of various roads throughout Stanislaus County.

Reference Plan: Start/Completion Year: 2008 - 2009 Other Stakeholders: If Checked below: Total Project Cost (est.): \$1,770,000 Full Funding has been identified for this project. County Cost of Project: \$1,770,000 Board of Supervisors has approved funding of this project. Source of Funds: Proposition 42 and/or Proposition 1B "x" indicates that the County cost of this project may be eligible for partially funding using of Public Facilities Fees. \* Project titles indicated with an asterisk (\*) are a request for a County funding contribution to a joint public project effort. Budget Approval Status: This request will be studied to determine its funding sources prior to proceeding. **Project Approval Status:** This is a new request to be considered by the Board of Supervisors. Project Status:: Current in the planning phase.

#### County Overlay 2009/2010

2007.035 07-102

**Board Priority:** A well-planned infrastructure system

CIP Category: Future Project/Master Planned Location: Various

2009 - 2010

**Public Works/Roads and Traffic** Lead Department:

Asphalt overlay of approximately 25 miles of various roads throughout Stanislaus County.

Start/Completion Year: Other Stakeholders: If Checked below: Total Project Cost (est.): \$1,980,000 Full Funding has been identified for this project. County Cost of Project: \$1,980,000 Board of Supervisors has approved funding of this project. Source of Funds: Proposition 42 and/or Proposition 1B "x" indicates that the County cost of this project may be eligible for partially funding using of Public Facilities Fees.

Reference Plan:

\* Project titles indicated with an asterisk (\*) are a request for a County funding contribution to a joint public project effort.

Budget Approval Status: This request will be studied to determine its funding sources prior to proceeding.

Project Approval Status: This is a new request to be considered by the Board of Supervisors.

Fiscal Year 2007-2008



Project Nbr.

5.24

2006.093

2006.009

# **Crows Landing Road at Keyes Road Traffic Signals**

Board Priority: A well-planned infrastructure system

CIP Category: Future Project/Master Planned Location: Mountain View

Lead Department: Public Works/Roads and Traffic

Install traffic signals and road widening at the intersection of Crows Landing Road and Keyes Road.

Signal Priority: 12.

Start/Completion Year: 2011 - 2013 Reference Plan: PW-CIP

Other Stakeholders:

Total Project Cost (est.): \$2,038,811 If Checked below:

Full Funding has been identified for this project.

County Cost of Project: \$2,038,811 Board of Supervisors has approved funding of this project.

Source of Funds: Public Facilities Fess

**x** "x" indicates that the County cost of this project may be eligible for partially funding using of Public Facilities Fees.

\* Project titles indicated with an asterisk (\*) are a request for a County funding contribution to a joint public project effort. Budget Approval Status: This request will be studied to determine its funding sources prior to proceeding.

Project Approval Status: This is a new request to be considered by the Board of Supervisors.

Project Status:: Current in the planning phase.

#### Crows Landing Road at San Joaquin River - Seismic Bridge Repair

Doord Driggits 11 A well played infractive type over a section 5.62

Board Priority: A well-planned infrastructure system

CIP Category: Future Project/Master Planned Location: Crows Landing

Lead Department: Public Works/Roads and Traffic

Replace the existing seismic deficient bridge across the San Joaquin River with a new structure.

PW Priority: 4.

Start/Completion Year: 2000 - 2012 Reference Plan: PW-CIP

Other Stakeholders:

Total Project Cost (est.): \$19,612,193 If Checked below:

Full Funding has been identified for this project.

County Cost of Project: \$1,961,219 — Board of Supervisors has approved funding of this project.

Source of Funds: \$6 million: HBRR programmed (FTIP);Co. Public Works budget

"x" indicates that the County cost of this project may be eligible for partially funding using of Public Facilities Fees.

\* Project titles indicated with an asterisk (\*) are a request for a County funding contribution to a joint public project effort.

Budget Approval Status: This request will be studied to determine its funding sources prior to proceeding.

Project Approval Status: This is a new request to be considered by the Board of Supervisors.

Fiscal Year 2007-2008



Project Nbr.

# Crows Landing Road Widening -- Phase 2 2006.051

Board Priority: A well-planned infrastructure system

CIP Category: Future Project/Master Planned Location: Mountain View

Lead Department: Public Works/Roads and Traffic

Widen Crows Landing Road between Keyes Road and Monte Vista Avenue to three lanes and install

required drainage facilities. Construction Priority: 7.

Start/Completion Year: 2008 - 2010 Reference Plan: PW-CIP

Other Stakeholders:

Total Project Cost (est.): \$1,609,208 If Checked below:

Full Funding has been identified for this project.

County Cost of Project: \$1,609,208 Board of Supervisors has approved funding of this project.

Source of Funds: Public Facilities Fees; RTIF

**x** "x" indicates that the County cost of this project may be eligible for partially funding using of Public Facilities Fees.

\* Project titles indicated with an asterisk (\*) are a request for a County funding contribution to a joint public project effort. Budget Approval Status: This request will be studied to determine its funding sources prior to proceeding.

Project Approval Status: This is a new request to be considered by the Board of Supervisors.

Project Status:: Current in the planning phase.

#### **Crows Landing Road Widening -- Phase 3**

2006.054

5.30

Board Priority: A well-planned infrastructure system

CIP Category: Future Project/Master Planned Location: Turlock

Lead Department: Public Works/Roads and Traffic

Widen Crows Landing Road between Monte Vista Avenue and West Main to three lanes and install

required drainage facilities. Construction Priority: 12.

Start/Completion Year: 2013 - 2015 Reference Plan: PW-CIP

Other Stakeholders:

Total Project Cost (est.): \$1,609,208 If Checked below:

Full Funding has been identified for this project.

County Cost of Project: \$1,609,208 — Board of Supervisors has approved funding of this project.

Source of Funds: Public Facilities Fees; RTIF

**x** "x" indicates that the County cost of this project may be eligible for partially funding using of Public Facilities Fees.

\* Project titles indicated with an asterisk (\*) are a request for a County funding contribution to a joint public project effort.

Budget Approval Status: This request will be studied to determine its funding sources prior to proceeding.

Project Approval Status: This is a new request to be considered by the Board of Supervisors.

Fiscal Year 2007-2008



Project Nbr.

5.40

2006.057

# Crows Landing Road Widening -- Phase 4

Board Priority: A well-planned infrastructure system

CIP Category: Future Project/Master Planned Location: Mountain View

Lead Department: Public Works/Roads and Traffic

Widen Crows Landing Road between West Main Avenue and Harding Road to three lanes and

provide the required draining facilities. Construction Priority: 13.

Start/Completion Year: 2015 - 2017 Reference Plan: PW-CIP

Other Stakeholders:

Total Project Cost (est.): \$1,609,208 If Checked below:

Full Funding has been identified for this project.

County Cost of Project: \$1,609,208 Board of Supervisors has approved funding of this project.

Source of Funds: Public Facilities Fees; RTIF

**x** "x" indicates that the County cost of this project may be eligible for partially funding using of Public Facilities Fees.

\* Project titles indicated with an asterisk (\*) are a request for a County funding contribution to a joint public project effort. Budget Approval Status: This request will be studied to determine its funding sources prior to proceeding.

Project Approval Status: This is a new request to be considered by the Board of Supervisors.

Project Status:: Current in the planning phase.

#### **Crows Landing Road Widening -- Phase 5**

2006.060

5.50

Board Priority: A well-planned infrastructure system

CIP Category: Future Project/Master Planned Location: Mountain View

Lead Department: Public Works/Roads and Traffic

Widen Crows Landing Road between Harding Road and Carpenter Road to three lanes and provide

required drainage facilities. Construction Priority: 17.

Start/Completion Year: 2017 - 2019 Reference Plan: PW-CIP

Other Stakeholders:

Total Project Cost (est.): \$1,709,208 If Checked below:

Full Funding has been identified for this project.

County Cost of Project: \$1,709,208 — Board of Supervisors has approved funding of this project.

Source of Funds: Public Facilities Fees; RTIF

x "x" indicates that the County cost of this project may be eligible for partially funding using of Public Facilities Fees.

\* Project titles indicated with an asterisk (\*) are a request for a County funding contribution to a joint public project effort.

Budget Approval Status: This request will be studied to determine its funding sources prior to proceeding.

Project Approval Status: This is a new request to be considered by the Board of Supervisors.

Fiscal Year 2007-2008



Project Nbr.

# **Crows Landing Road Widening -- Phase 6**

**2006.062** 5.60

Board Priority: A well-planned infrastructure system

CIP Category: Future Project/Master Planned Location: Crows Landing

Lead Department: Public Works/Roads and Traffic

Widen Crows Landing Road between Carpenter Road and River Road/Marshall Road to three lanes and install required drainage facilities. Project does not include the bridge crossing over the San

Joaquin River. Construction Priority: 24.

Start/Completion Year: 2019 - 2021 Reference Plan: PW-CIP

Other Stakeholders:

Total Project Cost (est.): \$979,603 If Checked below:

Full Funding has been identified for this project.

County Cost of Project: \$979,603 Board of Supervisors has approved funding of this project.

Source of Funds: Public Facilities Fees; RTIF

x "x" indicates that the County cost of this project may be eligible for partially funding using of Public Facilities Fees.

\* Project titles indicated with an asterisk (\*) are a request for a County funding contribution to a joint public project effort.

Budget Approval Status: This request will be studied to determine its funding sources prior to proceeding.

Project Approval Status: This is a new request to be considered by the Board of Supervisors.

Project Status:: Current in the planning phase.

# **Crows Landing Road Widening -- Phase 7**

2006.067

5370

Board Priority: A well-planned infrastructure system

CIP Category: Future Project/Master Planned Location: Crows Landing

Lead Department: Public Works/Roads and Traffic

Widen Crows Landing Road between River Road/Marshall Road to SR 33 to three lanes and install

required drainage facilities. Construction Priority: 27.

Start/Completion Year: 2021 - 2024 Reference Plan: PW-CIP

Other Stakeholders:

Total Project Cost (est.): \$2,428,614 If Checked below:

Full Funding has been identified for this project.

County Cost of Project: \$2,428,614 Board of Supervisors has approved funding of this project.

Source of Funds: Public Facilities Fees; RTIF

x "x" indicates that the County cost of this project may be eligible for partially funding using of Public Facilities Fees.

\* Project titles indicated with an asterisk (\*) are a request for a County funding contribution to a joint public project effort.

Budget Approval Status: This request will be studied to determine its funding sources prior to proceeding.

Project Approval Status: This is a new request to be considered by the Board of Supervisors.

Fiscal Year 2007-2008



Project Nbr.

6.00

2006.076

# East Avenue Widening: Daubenberger to Gratton Roads

Board Priority: A well-planned infrastructure system

CIP Category: Future Project/Master Planned Location: Turlock

Lead Department: Public Works/Roads and Traffic

Widen East Avenue from Daubenberger Road to Gratton Road to three lanes and provide required

drainage facilities. Construction Priority: 33.

Start/Completion Year: 2022 - 2024 Reference Plan: PW-CIP

Other Stakeholders:

Total Project Cost (est.): \$1,103,861 If Checked below:

Full Funding has been identified for this project.

County Cost of Project: \$1,103,861 Board of Supervisors has approved funding of this project.

Source of Funds: Public Facilities Fees; CC

**x** "x" indicates that the County cost of this project may be eligible for partially funding using of Public Facilities Fees.

\* Project titles indicated with an asterisk (\*) are a request for a County funding contribution to a joint public project effort.

Budget Approval Status: This request will be studied to determine its funding sources prior to proceeding.

Project Approval Status: This is a new request to be considered by the Board of Supervisors.

Project Status:: Current in the planning phase.

#### Faith Home Road at Keyes Road Traffic Signals

2006.100

7 20

Board Priority: A well-planned infrastructure system

CIP Category: Future Project/Master Planned Location: Keyes

Lead Department: Public Works/Roads and Traffic

Install traffic signals and road widening at the intersection of Faith Home Road and Keyes Road.

Signal Priority: 22.

Start/Completion Year: 2019 - 2022 Reference Plan: PW-CIP

Other Stakeholders:

Total Project Cost (est.): \$2,038,811 If Checked below:

Full Funding has been identified for this project.

County Cost of Project: \$2,038,811 Board of Supervisors has approved funding of this project.

Source of Funds: Public Facilities Fees

x "x" indicates that the County cost of this project may be eligible for partially funding using of Public Facilities Fees.

\* Project titles indicated with an asterisk (\*) are a request for a County funding contribution to a joint public project effort.

Budget Approval Status: This request will be studied to determine its funding sources prior to proceeding.

Project Approval Status: This is a new request to be considered by the Board of Supervisors.

Fiscal Year 2007-2008



Project Nbr.

2006.066

7.00

# Faith Home Road Widening: Keyes to Redwood

Board Priority: A well-planned infrastructure system

CIP Category: Future Project/Master Planned Location: Keyes

Lead Department: Public Works/Roads and Traffic

Widen Faith Home Road between Keyes Road and Redwood Road to three lanes and install required drainage facilities. Project does not include the overcrossing over Highway 99.

Construction Priority: 28.

Start/Completion Year: 2020 - 2024 Reference Plan: PW-CIP

Other Stakeholders:

Total Project Cost (est.): \$774,428 If Checked below:

Full Funding has been identified for this project.

County Cost of Project: \$774,728 Board of Supervisors has approved funding of this project.

Source of Funds: \$432,428 Public Facilities Fees; RTIF; \$342,000 Keyes Community Plan

x "x" indicates that the County cost of this project may be eligible for partially funding using of Public Facilities Fees.

\* Project titles indicated with an asterisk (\*) are a request for a County funding contribution to a joint public project effort.

Budget Approval Status: This request will be studied to determine its funding sources prior to proceeding.

Project Approval Status: This is a new request to be considered by the Board of Supervisors.

Project Status:: Current in the planning phase.

#### Geer Road at Tuolumne River Bridge Replacement

2006.008

11 32

Board Priority: A well-planned infrastructure system

CIP Category: Future Project/Master Planned Location: Hughson

Lead Department: Public Works/Roads and Traffic

Study and environmental analysis to replace a seismically deficient bridge located on Geer Road at

its crossing of the Tuolumne River. PW Priority: 3.

Start/Completion Year: 1999 - 2012 Reference Plan: PW-CIP

Other Stakeholders:

Total Project Cost (est.): \$25,446,257 If Checked below:

Full Funding has been identified for this project.

County Cost of Project: \$2,544,625 Board of Supervisors has approved funding of this project.

Source of Funds: \$277,875 HBRR Programmed

"x" indicates that the County cost of this project may be eligible for partially funding using of Public Facilities Fees.

\* Project titles indicated with an asterisk (\*) are a request for a County funding contribution to a joint public project effort.

Budget Approval Status: This request will be studied to determine its funding sources prior to proceeding.

Project Approval Status: This is a new request to be considered by the Board of Supervisors.

Fiscal Year 2007-2008



Project Nbr.

# Geer Road Widening -- Phase 1

**2006.061** 

Board Priority: A well-planned infrastructure system

CIP Category: Future Project/Master Planned Location: Hickman

Lead Department: Public Works/Roads and Traffic

Widen Geer Road between Taylor Road and Santa Fe Avenue to three lanes and provide required drainage facilities. Project will tie into the widening already completed adjacent to the grain mill north

of Grayson Road. Construction Priority: 17.

Start/Completion Year: 2013 - 2015 Reference Plan: PW-CIP

Other Stakeholders:

Total Project Cost (est.): \$2,142,906 If Checked below:

Full Funding has been identified for this project.

County Cost of Project: \$2,142,906 Board of Supervisors has approved funding of this project.

Source of Funds: Public Facilities Fees; RTIF

x "x" indicates that the County cost of this project may be eligible for partially funding using of Public Facilities Fees.

\* Project titles indicated with an asterisk (\*) are a request for a County funding contribution to a joint public project effort.

Budget Approval Status: This request will be studied to determine its funding sources prior to proceeding.

Project Approval Status: This is a new request to be considered by the Board of Supervisors.

Project Status:: Current in the planning phase.

# Geer Road Widening -- Phase 2

2006.059

11 20

Board Priority: A well-planned infrastructure system

CIP Category: Future Project/Master Planned Location: Hickman

Lead Department: Public Works/Roads and Traffic

Widen Geer Road between Santa Fe Avenue and Hatch Road to three lanes and install required

drainage facilities. Construction Priority: 15.

Start/Completion Year: 2015 - 2017 Reference Plan: PW-CIP

Other Stakeholders:

Total Project Cost (est.): \$1,914,977 If Checked below:

Full Funding has been identified for this project.

County Cost of Project: \$1,914,977 Board of Supervisors has approved funding of this project.

Source of Funds: Public Facilities Fees; RTIF

**x** "x" indicates that the County cost of this project may be eligible for partially funding using of Public Facilities Fees.

\* Project titles indicated with an asterisk (\*) are a request for a County funding contribution to a joint public project effort.

Budget Approval Status: This request will be studied to determine its funding sources prior to proceeding.

Project Approval Status: This is a new request to be considered by the Board of Supervisors.

Fiscal Year 2007-2008



Project Nbr.

# **Geer Road Widening -- Phase 3**

**2006.055** 

Board Priority: A well-planned infrastructure system

CIP Category: Future Project/Master Planned Location: Hickman

Lead Department: Public Works/Roads and Traffic

Widen Geer Road between Hatch Road and Yosemite Boulevard to three lanes and provide required

drainage facilities. Project does not include the bridge crossing over the Tuolumne River.

Construction Priority: 23.

Start/Completion Year: 2017 - 2019 Reference Plan: PW-CIP

Other Stakeholders:

Total Project Cost (est.): \$1,763,023 If Checked below:

Full Funding has been identified for this project.

County Cost of Project: \$1,763,023 Board of Supervisors has approved funding of this project.

Source of Funds: Public Facilites Fees; RTIF

**x** "x" indicates that the County cost of this project may be eligible for partially funding using of Public Facilities Fees.

\* Project titles indicated with an asterisk (\*) are a request for a County funding contribution to a joint public project effort. Budget Approval Status: This request will be studied to determine its funding sources prior to proceeding.

Project Approval Status: This is a new request to be considered by the Board of Supervisors.

Project Status:: Current in the planning phase.

#### Golden State Boulevard Widening: Taylor Road to Keyes Road

2006.063

12.00

Board Priority: A well-planned infrastructure system

CIP Category: Future Project/Master Planned Location: Keyes

Lead Department: Public Works/Roads and Traffic

Complete the widening of Golden State Boulevard between Taylor Road and Keyes Road to five lanes. Some widening has been completed by adjacent development already. Construction Priority:

19.

Start/Completion Year: 2016 - 2018 Reference Plan: PW-CIP

Other Stakeholders:

Total Project Cost (est.): \$2,132,816 If Checked below:

Full Funding has been identified for this project.

County Cost of Project: \$2,132,816 Board of Supervisors has approved funding of this project.

Source of Funds: Public Facilities Fees; CC

**x** "x" indicates that the County cost of this project may be eligible for partially funding using of Public Facilities Fees.

\* Project titles indicated with an asterisk (\*) are a request for a County funding contribution to a joint public project effort.

Budget Approval Status: This request will be studied to determine its funding sources prior to proceeding.

Project Approval Status: This is a new request to be considered by the Board of Supervisors.

Fiscal Year 2007-2008



Project Nbr.

# Grayson Road at Laird Slough (San Joaquin River) Seismic Bridge Re

**2006.006** 13.00

Board Priority: A well-planned infrastructure system

CIP Category: Future Project/Master Planned Location: Grayson

Lead Department: Public Works/Roads and Traffic

Repair the existing seismically deficient bridge to make it able to withstand an anticipated seismic

event. PW Priority: 1

Start/Completion Year: 2000 - 2010 Reference Plan: PW-CIP

Other Stakeholders:

Total Project Cost (est.): \$250,000 If Checked below:

Full Funding has been identified for this project.

County Cost of Project: \$25,000 Board of Supervisors has approved funding of this project.

Source of Funds: \$225,000 HBRR Programmed

"x" indicates that the County cost of this project may be eligible for partially funding using of Public Facilities Fees.

\* Project titles indicated with an asterisk (\*) are a request for a County funding contribution to a joint public project effort. Budget Approval Status: This request will be studied to determine its funding sources prior to proceeding.

Project Approval Status: This is a new request to be considered by the Board of Supervisors.

Project Status:: Current in the planning phase.

#### Hatch Road Widening -- Phase 2

2006.072

14 20

Board Priority: A well-planned infrastructure system

CIP Category: Future Project/Master Planned Location: Hughson

Lead Department: Public Works/Roads and Traffic

Widen Hatch Road to five lanes between Faith Home Road and Santa Fe Avenue. Construction

Priority: 26.

Start/Completion Year: 2018 - 2020 Reference Plan: PW-CIP

Other Stakeholders:

Total Project Cost (est.): \$4,899,656 If Checked below:

Full Funding has been identified for this project.

County Cost of Project: \$4,899,656 Board of Supervisors has approved funding of this project.

Source of Funds: Public Facilities Fees; CC

x "x" indicates that the County cost of this project may be eligible for partially funding using of Public Facilities Fees.

\* Project titles indicated with an asterisk (\*) are a request for a County funding contribution to a joint public project effort.

Budget Approval Status: This request will be studied to determine its funding sources prior to proceeding.

Project Approval Status: This is a new request to be considered by the Board of Supervisors.

Fiscal Year 2007-2008



Project Nbr.

**2006.013** 15.00

# Hickman Road at Tuolumne River Bridge Replacement

Board Priority: A well-planned infrastructure system

CIP Category: Future Project/Master Planned Location: Hickman

Lead Department: Public Works/Roads and Traffic

Replace or repair the existing seismically deficient bridge. PW Priority: 8.

Reference Plan: PW-CIP Start/Completion Year: 1996 - 2015 Other Stakeholders: If Checked below: Total Project Cost (est.): \$18,164,594 Full Funding has been identified for this project. County Cost of Project: \$1,816,459 Board of Supervisors has approved funding of this project. Source of Funds: \$30,000 Co. Public Works: \$240,000 HBR programmed "x" indicates that the County cost of this project may be eligible for partially funding using of Public Facilities Fees. \* Project titles indicated with an asterisk (\*) are a request for a County funding contribution to a joint public project effort. Budget Approval Status: This request will be studied to determine its funding sources prior to proceeding. Project Approval Status: This is a new request to be considered by the Board of Supervisors. Project Status:: Current in the planning phase.

# Hills Ferry/River Road (Merced Co.) at San Joaquin River Seismic Brid 2006.014

Board Priority: A well-planned infrastructure system

Future Project/Master Planned Location: West County

Lead Department: Public Works/Roads and Traffic

FTIP project to replace the existing seismic deficient bridge across the San Joaquin River. The project lead for design and construction is Merced County. There are two structures: one across the river; the other spans the flood plain.

Start/Completion Year: 2000 - 2010 Reference Plan: PW-CIP

Other Stakeholders:

CIP Category:

Total Project Cost (est.): \$17,245,204 If Checked below:

Full Funding has been identified for this project.

County Cost of Project: \$1,724,520 Board of Supervisors has approved funding of this project.

Source of Funds: \$1 million: Co. Public Works; \$6 million: HBRR

Project Approval Status: This is a new request to be considered by the Board of Supervisors.

<sup>&</sup>quot;x" indicates that the County cost of this project may be eligible for partially funding using of Public Facilities Fees.

<sup>\*</sup> Project titles indicated with an asterisk (\*) are a request for a County funding contribution to a joint public project effort.

Budget Approval Status: This request will be studied to determine its funding sources prior to proceeding.

Fiscal Year 2007-2008



Project Nbr.

# Keyes Road Widening: Faith Home Road to Highway 99

2006.064

**Board Priority:** A well-planned infrastructure system

CIP Category: Future Project/Master Planned Location: Keyes

Lead Department: **Public Works/Roads and Traffic** 

Widen Keyes Road between Faith Home Road and Highway 99 to five lanes and provide required

drainage facilities. Construction Priority: 29.

Start/Completion Year:	2020 - 2022	Reference Plan: PW-CIP
0.1 0.1 1 1 1		

Other Stakeholders:

If Checked below: Total Project Cost (est.): \$1,542,060 Full Funding has been identified for this project. County Cost of Project: \$1,542,060 Board of Supervisors has approved funding of this project.

Source of Funds: **Public Facilities Fees** 

**x** "x" indicates that the County cost of this project may be eligible for partially funding using of Public Facilities Fees. \* Project titles indicated with an asterisk (\*) are a request for a County funding contribution to a joint public project effort.

Budget Approval Status: This request will be studied to determine its funding sources prior to proceeding.

Project Approval Status: This is a new request to be considered by the Board of Supervisors.

Project Status:: Current in the planning phase.

#### **Ladd Road at Carver Road Traffic Signals**

2006.157

18.00

**Board Priority:** A well-planned infrastructure system

CIP Category: Future Project/Master Planned Location: Del Rio

Public Works/Roads and Traffic Lead Department:

Install traffic signals at the intersection of Ladd and Carver Roads and realign the south leg of the

offset intersection to line up with the north leg. Public Works priority: 8.

Reference Plan: PW-CIP Start/Completion Year: 2007 - 2008

Other Stakeholders:

If Checked below: Total Project Cost (est.): \$2,038,811

Full Funding has been identified for this project.

County Cost of Project: \$2,038,811 Board of Supervisors has approved funding of this project.

Source of Funds: **Public Facilities Fees** 

x "x" indicates that the County cost of this project may be eligible for partially funding using of Public Facilities Fees.

\* Project titles indicated with an asterisk (\*) are a request for a County funding contribution to a joint public project effort.

Budget Approval Status: This request will be studied to determine its funding sources prior to proceeding.

Project Approval Status: This is a new request to be considered by the Board of Supervisors.

Project Status:: This is a specific project implementation plan to a previously Board-approved master

plan. Board review of the specific plan, budget and funding is required prior to

proceeding.

156

8.00

Fiscal Year 2007-2008



Project Nbr.

# McHenry Avenue Widening -- Phase 1

**2006.065** 22.10

Board Priority: A well-planned infrastructure system

CIP Category: Future Project/Master Planned Location: Del Rio

Lead Department: Public Works/Roads and Traffic

Widen McHenry Avenue between Ladd Road and Hogue Road to three lanes. Construction Priority:

9.

Start/Completion Year: 2009 - 2011 Reference Plan: PW-CIP

Other Stakeholders:

Total Project Cost (est.): \$838,060 If Checked below:

Full Funding has been identified for this project.

County Cost of Project: \$838,060 Board of Supervisors has approved funding of this project.

Source of Funds: Public Facilities Fees; RTIF

**x** "x" indicates that the County cost of this project may be eligible for partially funding using of Public Facilities Fees.

\* Project titles indicated with an asterisk (\*) are a request for a County funding contribution to a joint public project effort. Budget Approval Status: This request will be studied to determine its funding sources prior to proceeding.

Project Approval Status: This is a new request to be considered by the Board of Supervisors.

Project Status:: Current in the planning phase.

#### McHenry Avenue Widening -- Phase 2

2006.068

22 20

Board Priority: A well-planned infrastructure system

CIP Category: Future Project/Master Planned Location: Del Rio

Lead Department: Public Works/Roads and Traffic

Widen McHenry Avenue from Hogue Road to San Joaquin County. Does not include the bridge

crossing at the Stanislaus River. Construction Priority: 24.

Start/Completion Year: 2011 - 2013 Reference Plan: PW-CIP

Other Stakeholders:

Total Project Cost (est.): \$691,045 If Checked below:

Full Funding has been identified for this project.

County Cost of Project: \$691,045 Board of Supervisors has approved funding of this project.

Source of Funds: Public Facilities Fees

x "x" indicates that the County cost of this project may be eligible for partially funding using of Public Facilities Fees.

\* Project titles indicated with an asterisk (\*) are a request for a County funding contribution to a joint public project effort.

Budget Approval Status: This request will be studied to determine its funding sources prior to proceeding.

Project Approval Status: This is a new request to be considered by the Board of Supervisors.

Fiscal Year 2007-2008



Project Nbr.

54.00

2006.078

# Pelandale and Highway 99: Modify Interchange & Traffic Signals

Board Priority: A well-planned infrastructure system

CIP Category: Future Project/Master Planned Location: Modesto

Lead Department: Public Works/Roads and Traffic

This is a City of Modesto lead project to reconstruct and modify traffic signals at the interchange.

Construction Priority: 8.

Start/Completion Year: 2013 - 2019 Reference Plan: PW-CIP

Other Stakeholders:

Total Project Cost (est.): \$17,600,988 If Checked below:

Full Funding has been identified for this project.

County Cost of Project: \$0 Board of Supervisors has approved funding of this project.

Source of Funds: \$487,000 STIP funds; \$63,000 City of Modesto

"x" indicates that the County cost of this project may be eligible for partially funding using of Public Facilities Fees.

\* Project titles indicated with an asterisk (\*) are a request for a County funding contribution to a joint public project effort. Budget Approval Status: This request will be studied to determine its funding sources prior to proceeding.

Project Approval Status: This is a new request to be considered by the Board of Supervisors.

Project Status:: Current in the planning phase.

# Pelandale Avenue at Sisk Road Traffic Signals

2006.196

27.00

Board Priority: A well-planned infrastructure system

CIP Category: Future Project/Master Planned Location: Salida

Lead Department: Public Works/Roads and Traffic

This is a contribution to a City of Modesto project to reconstruct and modify traffic signals at the

interchange. PW Construction priority 35.

Start/Completion Year: 2007 - 2008 Reference Plan: PW-CIP

Other Stakeholders: City of Modesto

Total Project Cost (est.): \$550,000 If Checked below:

Full Funding has been identified for this project.

County Cost of Project: \$487,000 Board of Supervisors has approved funding of this project.

Source of Funds: STIP; \$63,000 City of Modesto

"x" indicates that the County cost of this project may be eligible for partially funding using of Public Facilities Fees.

\* Project titles indicated with an asterisk (\*) are a request for a County funding contribution to a joint public project effort.

Budget Approval Status: This request will be studied to determine its funding sources prior to proceeding.

Project Approval Status: This is a new request to be considered by the Board of Supervisors.

Project Status:: This is a specific project implementation plan to a previously Board-approved master

plan. Board review of the specific plan, budget and funding is required prior to

Fiscal Year 2007-2008



Project Nbr.

28.00

2006.016

# Pete Miller Road at Delta Mendota Canal Seismic Bridge Repair

Board Priority: A well-planned infrastructure system

CIP Category: Future Project/Master Planned Location: West County

Lead Department: Public Works/Roads and Traffic

Replace seismically deficient bridge on Pete Miller Road at Delta Mendota Canal. PW Priority: 11.

Reference Plan: PW-CIP Start/Completion Year: 1995 - 2012 Other Stakeholders: If Checked below: Total Project Cost (est.): \$2,500,000 Full Funding has been identified for this project. \$250,000 County Cost of Project: Board of Supervisors has approved funding of this project. Source of Funds: \$250,000 Co Public Works; \$2,250,000 HBR programmed. "x" indicates that the County cost of this project may be eligible for partially funding using of Public Facilities Fees. \* Project titles indicated with an asterisk (\*) are a request for a County funding contribution to a joint public project effort. Budget Approval Status: This request will be studied to determine its funding sources prior to proceeding. Project Approval Status: This is a new request to be considered by the Board of Supervisors.

#### **RSTP Road Resurfacing Program 2008/2009**

**2007.041** 07-108

Board Priority: A well-planned infrastructure system

CIP Category: Future Project/Master Planned Location: Various

Current in the planning phase.

Lead Department: Public Works/Roads and Traffic

Place an asphalt overlay or rubberized asphalt overlay on approximately 37 miles of various

roadways throughout Stanislaus County.

Start/Completion Year: 2008 - 2009 Reference Plan:

Other Stakeholders:

Project Status::

Total Project Cost (est.): \$2,940,000 If Checked below:

χ Full Funding has been identified for this project.

County Cost of Project: \$338,000 Board of Supervisors has approved funding of this project.

Source of Funds: \$2,602,074 RSTP programmed; \$337, 126 Road & Bridge budget

"x" indicates that the County cost of this project may be eligible for partially funding using of Public Facilities Fees.

\* Project titles indicated with an asterisk (\*) are a request for a County funding contribution to a joint public project effort.

Budget Approval Status: This request will be studied to determine its funding sources prior to proceeding.

Project Approval Status: This is a new request to be considered by the Board of Supervisors.

Fiscal Year 2007-2008



Project Nbr.

**2007.042** 07-109

# RSTP Road Surfacing Program 2009/2010

Board Priority: A well-planned infrastructure system

CIP Category: Future Project/Master Planned Location: Various

Lead Department: Public Works/Roads and Traffic

Place an asphalt overlay or rubberized asphalt overlay on approximately 37 miles of various

roadways throughout Stanislaus County.

Start/Completion Year: 2009 - 2010 Reference Plan:

Other Stakeholders:

Total Project Cost (est.): \$3,890,000 If Checked below:

χ Full Funding has been identified for this project.

County Cost of Project: \$3,890,000 Board of Supervisors has approved funding of this project.

Source of Funds: \$3,439,214 RSTP programmed; \$445,586 Road & Bridge budget

"x" indicates that the County cost of this project may be eligible for partially funding using of Public Facilities Fees.

\* Project titles indicated with an asterisk (\*) are a request for a County funding contribution to a joint public project effort.

Budget Approval Status: This request will be studied to determine its funding sources prior to proceeding.

Project Approval Status: This is a new request to be considered by the Board of Supervisors.

Project Status:: Current in the planning phase.

#### Rubberized Chip Seal Program 2009/2010

**2007.038** 07-105

Board Priority: A well-planned infrastructure system

CIP Category: Future Project/Master Planned Location: Various

Lead Department: Public Works/Roads and Traffic

Apply rubberized chip seal on approximately 27 miles of various roadways throughout Stanislaus

County.

Start/Completion Year: 2009 - 2010 Reference Plan:

Other Stakeholders:

Total Project Cost (est.): \$1,340,000 If Checked below:

X Full Funding has been identified for this project.

County Cost of Project: \$1,340,000 Board of Supervisors has approved funding of this project.

Source of Funds: Proposition 42 and/or Proposition 1B

"x" indicates that the County cost of this project may be eligible for partially funding using of Public Facilities Fees.

\* Project titles indicated with an asterisk (\*) are a request for a County funding contribution to a joint public project effort.

Budget Approval Status: This request will be studied to determine its funding sources prior to proceeding.

Project Approval Status: This is a new request to be considered by the Board of Supervisors.

Fiscal Year 2007-2008



Project Nbr.

**2007.037** 07-104

# Rubberrized Chip Seal Program 2008/2009

Board Priority: A well-planned infrastructure system

CIP Category: Future Project/Master Planned Location: Various

Lead Department: Public Works/Roads and Traffic

Apply rubberized chil seal on approximately 30 miles of various roadways throughout Stanislaus

County.

Start/Completion Year: 2008 - 2009 Reference Plan:

Other Stakeholders:

Total Project Cost (est.): \$1,510,000 If Checked below:

X Full Funding has been identified for this project.

County Cost of Project: \$1,510,000 Board of Supervisors has approved funding of this project.

Source of Funds: Proposition 42 and/or Proposition 1B

"x" indicates that the County cost of this project may be eligible for partially funding using of Public Facilities Fees.

\* Project titles indicated with an asterisk (\*) are a request for a County funding contribution to a joint public project effort.

Budget Approval Status: This request will be studied to determine its funding sources prior to proceeding.

Project Approval Status: This is a new request to be considered by the Board of Supervisors.

Project Status:: Current in the planning phase.

#### Santa Fe Avenue at East Avenue Traffic Signals

2006.110

44.60

Board Priority: A well-planned infrastructure system

CIP Category: Future Project/Master Planned Location: Denair

Lead Department: Public Works/Roads and Traffic

Install traffic signals and road widening at the intersection of Santa Fe Avenue and East Avenue.

Requires modification of the railroad crossing. Signal Priority: 25.

Start/Completion Year: 2023 - 2024 Reference Plan: PW-CIP

Other Stakeholders:

Total Project Cost (est.): \$2,047,697 If Checked below:

Full Funding has been identified for this project.

County Cost of Project: \$2,047,697 Board of Supervisors has approved funding of this project.

Source of Funds: Public Facilities Fees; RTIF

**x** "x" indicates that the County cost of this project may be eligible for partially funding using of Public Facilities Fees.

\* Project titles indicated with an asterisk (\*) are a request for a County funding contribution to a joint public project effort.

Budget Approval Status: This request will be studied to determine its funding sources prior to proceeding.

Project Approval Status: This is a new request to be considered by the Board of Supervisors.

Fiscal Year 2007-2008



Project Nbr.

2006.109

44.32

# Santa Fe Avenue at Keyes Road Traffic Signals

Board Priority: A well-planned infrastructure system

CIP Category: Future Project/Master Planned Location: Denair

Lead Department: Public Works/Roads and Traffic

Install traffic signals and road widening at the intersection of Santa Fe Avenue and Keyes Road.

Requires modification of the railroad crossing. Signal Priority: 24.

Start/Completion Year: 2021 - 2023 Reference Plan: PW-CIP

Other Stakeholders:

Total Project Cost (est.): \$2,247,697 If Checked below:

Full Funding has been identified for this project.

County Cost of Project: \$2,247,697 Board of Supervisors has approved funding of this project.

Source of Funds: Public Facilities Fees; RTIF

**x** "x" indicates that the County cost of this project may be eligible for partially funding using of Public Facilities Fees.

\* Project titles indicated with an asterisk (\*) are a request for a County funding contribution to a joint public project effort. Budget Approval Status: This request will be studied to determine its funding sources prior to proceeding.

Project Approval Status: This is a new request to be considered by the Board of Supervisors.

Project Status:: Current in the planning phase.

#### Santa Fe Avenue at Main Street Traffic Signals

**2002.344** 44.40

Board Priority: A well-planned infrastructure system

CIP Category: Future Project/Master Planned Location: Denair

Lead Department: Public Works/Roads and Traffic

Installation of traffic signals and road widening at Santa Fe Avenue and Main Street. Signal priority

16.

Start/Completion Year: 2010 - 2012 Reference Plan: PW-CIP

Other Stakeholders:

Total Project Cost (est.): \$1,747,697 If Checked below:

Full Funding has been identified for this project.

County Cost of Project: \$1,747,697 Board of Supervisors has approved funding of this project.

Source of Funds: Public Facilities Fees; CC

x "x" indicates that the County cost of this project may be eligible for partially funding using of Public Facilities Fees.

\* Project titles indicated with an asterisk (\*) are a request for a County funding contribution to a joint public project effort.

Budget Approval Status: This request will be studied to determine its funding sources prior to proceeding.

Project Approval Status: This is a new request to be considered by the Board of Supervisors.

Project Status:: This is a specific project implementation plan to a previously Board-approved master

plan. Board review of the specific plan, budget and funding is required prior to

Fiscal Year 2007-2008



Project Nbr.

44.22

2006.108

# Santa Fe Avenue at Service Road Traffic Signals

Board Priority: A well-planned infrastructure system

CIP Category: Future Project/Master Planned Location: Hughson

Lead Department: Public Works/Roads and Traffic

Install traffic signals and road widening at the intersection of Santa Fe Avenue and Service Road. Will require modification of the railroad crossing and widening of the existing TID canal crossing.

Signal Priority: 23.

Start/Completion Year: 2021 - 2023 Reference Plan: PW-CIP

Other Stakeholders:

Total Project Cost (est.): \$2,338,811 If Checked below:

Full Funding has been identified for this project.

County Cost of Project: \$2,338,811 Board of Supervisors has approved funding of this project.

Source of Funds: Public Facilities Fees

x "x" indicates that the County cost of this project may be eligible for partially funding using of Public Facilities Fees.

\* Project titles indicated with an asterisk (\*) are a request for a County funding contribution to a joint public project effort.

Budget Approval Status: This request will be studied to determine its funding sources prior to proceeding.

Project Approval Status: This is a new request to be considered by the Board of Supervisors.

Project Status:: Current in the planning phase.

#### Santa Fe Avenue Widening -- Phase 1

**2006.073** 44.10

Board Priority: A well-planned infrastructure system

CIP Category: Future Project/Master Planned Location: Hughson

Lead Department: Public Works/Roads and Traffic

Widen Santa Fe Avenue between the Tuolumne River and Hatch Road to three lanes. Construction

Priority: 30.

Start/Completion Year: 2020 - 2022 Reference Plan: PW-CIP

Other Stakeholders:

Total Project Cost (est.): \$1,515,188 If Checked below:

Full Funding has been identified for this project.

County Cost of Project: \$1,515,188 Board of Supervisors has approved funding of this project.

Source of Funds: Public Facilities Fess; RTIF

x "x" indicates that the County cost of this project may be eligible for partially funding using of Public Facilities Fees.

\* Project titles indicated with an asterisk (\*) are a request for a County funding contribution to a joint public project effort.

Budget Approval Status: This request will be studied to determine its funding sources prior to proceeding.

Project Approval Status: This is a new request to be considered by the Board of Supervisors.

Fiscal Year 2007-2008



Project Nbr.

**2006.074** 44.20

# Santa Fe Avenue Widening -- Phase 2

Board Priority: A well-planned infrastructure system

CIP Category: Future Project/Master Planned Location: Hughson

Lead Department: Public Works/Roads and Traffic

Widen Santa Fe Avenue between Hughson and Geer Road to three lanes. Construction Priority: 31.

Start/Completion Year: 2021 - 2023 Reference Plan: PW-CIP

Other Stakeholders:

Total Project Cost (est.): \$1,212,150 If Checked below:

Full Funding has been identified for this project.

County Cost of Project: \$1,212,150 Board of Supervisors has approved funding of this project.

Source of Funds: Public Facilities Fees; RTIF

**x** "x" indicates that the County cost of this project may be eligible for partially funding using of Public Facilities Fees.

\* Project titles indicated with an asterisk (\*) are a request for a County funding contribution to a joint public project effort. Budget Approval Status: This request will be studied to determine its funding sources prior to proceeding.

Project Approval Status: This is a new request to be considered by the Board of Supervisors.

Project Status:: Current in the planning phase.

#### Santa Fe Avenue Widening -- Phase 3

2006.075

44.30

Board Priority: A well-planned infrastructure system

CIP Category: Future Project/Master Planned Location: Hughson

Lead Department: Public Works/Roads and Traffic

Widen Santa Fe Avenue between Geer Road and Keyes Road to three lanes. Construction Priority:

32.

Start/Completion Year: 2021 - 2023 Reference Plan: PW-CIP

Other Stakeholders:

Total Project Cost (est.): \$2,127,339 If Checked below:

Full Funding has been identified for this project.

County Cost of Project: \$2,127,339 Board of Supervisors has approved funding of this project.

Source of Funds: Public Facilities Fees; RTIF

x "x" indicates that the County cost of this project may be eligible for partially funding using of Public Facilities Fees.

\* Project titles indicated with an asterisk (\*) are a request for a County funding contribution to a joint public project effort.

Budget Approval Status: This request will be studied to determine its funding sources prior to proceeding.

Project Approval Status: This is a new request to be considered by the Board of Supervisors.

Fiscal Year 2007-2008



Project Nbr.

45.00

2006.007

# Shiloh Road at Tuolumne River - Seismic Bridge Repair

Board Priority: A well-planned infrastructure system

CIP Category: Future Project/Master Planned Location: West County

Lead Department: Public Works/Roads and Traffic

Repair the existing seismically deficient bridge to make it able to withstand an anticipated seismic

event. PW Priority: 2

Start/Completion Year: 2000 - 2010 Reference Plan: PW-CIP

Other Stakeholders:

Total Project Cost (est.): \$798,525 If Checked below:

Full Funding has been identified for this project.

County Cost of Project: \$80,000 Board of Supervisors has approved funding of this project.

Source of Funds: \$718,525 HBRR Programmed

"x" indicates that the County cost of this project may be eligible for partially funding using of Public Facilities Fees.

\* Project titles indicated with an asterisk (\*) are a request for a County funding contribution to a joint public project effort. Budget Approval Status: This request will be studied to determine its funding sources prior to proceeding.

Project Approval Status: This is a new request to be considered by the Board of Supervisors.

Project Status:: Current in the planning phase.

#### SR 108 Improvements -- SR 219 (Kiernan Road) to Crane Road

**2006.209** 47.00

Board Priority: A well-planned infrastructure system

CIP Category: Future Project/Master Planned Location: Riverbank

Lead Department: Public Works/Roads and Traffic

Improve SR 108 from SR 219 (Kiernan Road) to Crane Road. Construction priority: 15.

Start/Completion Year: 2023 - 2028 Reference Plan: PW-CIP

Other Stakeholders: Caltrans

Total Project Cost (est.): \$9,375,000 If Checked below:

Full Funding has been identified for this project.

County Cost of Project: \$4,687,500 Board of Supervisors has approved funding of this project.

Source of Funds: Public Facilities Fees, CC; Caltrans

**x** "x" indicates that the County cost of this project may be eligible for partially funding using of Public Facilities Fees.

\* Project titles indicated with an asterisk (\*) are a request for a County funding contribution to a joint public project effort.

Budget Approval Status: This request will be studied to determine its funding sources prior to proceeding.

Project Approval Status: This is a new request to be considered by the Board of Supervisors.

Project Status:: This is a specific project implementation plan to a previously Board-approved master

plan. Board review of the specific plan, budget and funding is required prior to

Fiscal Year 2007-2008



Project Nbr.

48.10

2006.212

# SR 108/120 at Atlas Road Traffic Signals

Board Priority: A well-planned infrastructure system

CIP Category: Future Project/Master Planned Location: Oakdale

Lead Department: Public Works/Roads and Traffic

Install traffic signals at the intersection of Atlas Road and SR 108/120.

Start/Completion Year: 2016 - 2020 Reference Plan: PW-CIP

Other Stakeholders: Caltrans

Total Project Cost (est.): \$1,947,697 If Checked below:

Full Funding has been identified for this project.

County Cost of Project: \$1,947,697 Board of Supervisors has approved funding of this project.

Source of Funds: Public Facilities Fees; TRIF

x "x" indicates that the County cost of this project may be eligible for partially funding using of Public Facilities Fees.

\* Project titles indicated with an asterisk (\*) are a request for a County funding contribution to a joint public project effort.

Budget Approval Status: This request will be studied to determine its funding sources prior to proceeding.

Project Approval Status: This is a new request to be considered by the Board of Supervisors.

Project Status:: This is a specific project implementation plan to a previously Board-approved master

plan. Board review of the specific plan, budget and funding is required prior to

proceeding.

#### SR 108/120 at Dillwood Road Traffic Signals

**2006.106** 48.20

Board Priority: A well-planned infrastructure system

CIP Category: Future Project/Master Planned Location: Oakdale

Lead Department: Public Works/Roads and Traffic

Install traffic signals at the intersection of Dillwood Road and Highway 108/120. Requires

cooperation of Caltrans. Signal Priority: 5.

Start/Completion Year: 2016 - 2020 Reference Plan: PW-CIP

Other Stakeholders: Caltrans

Total Project Cost (est.): \$1,947,697 If Checked below:

Full Funding has been identified for this project.

County Cost of Project: \$1,847,697 Board of Supervisors has approved funding of this project.

Source of Funds: Public Facilities Fees, TRIF; \$100,000 CEQA mitigation

**x** "x" indicates that the County cost of this project may be eligible for partially funding using of Public Facilities Fees.

\* Project titles indicated with an asterisk (\*) are a request for a County funding contribution to a joint public project effort.

Budget Approval Status: This request will be studied to determine its funding sources prior to proceeding.

Project Approval Status: This is a new request to be considered by the Board of Supervisors.

Fiscal Year 2007-2008



Project Nbr.

48.30

2006.213

# SR 108/120 at Orange Blossom Road Traffic Signals

Board Priority: A well-planned infrastructure system

CIP Category: Future Project/Master Planned Location: Oakdale

Lead Department: Public Works/Roads and Traffic

Install traffic signals at the intersection of SR 108/120 and Orange Blossom Road. Signal priority: 7.

Start/Completion Year: 2014 - 2017 Reference Plan: PW-CIP

Other Stakeholders: Caltrans

Total Project Cost (est.): \$2,147,697 If Checked below:

Full Funding has been identified for this project.

County Cost of Project: \$2,147,697 Board of Supervisors has approved funding of this project.

Source of Funds: Public Facilities Fees, RTIF

x "x" indicates that the County cost of this project may be eligible for partially funding using of Public Facilities Fees.

\* Project titles indicated with an asterisk (\*) are a request for a County funding contribution to a joint public project effort.

Budget Approval Status: This request will be studied to determine its funding sources prior to proceeding.

Project Approval Status: This is a new request to be considered by the Board of Supervisors.

Project Status:: This is a specific project implementation plan to a previously Board-approved master

plan. Board review of the specific plan, budget and funding is required prior to

proceeding.

#### SR 108/120 at Stearns Road Traffic Signals

2006.105

48.40

Board Priority: A well-planned infrastructure system

CIP Category: Future Project/Master Planned Location: Oakdale

Lead Department: Public Works/Roads and Traffic

Install traffic signals at the intersection of Stearns Road and Highway 108/120. Requires Caltrans

coordination. Signal Priority: 4.

Start/Completion Year: 2016 - 2018 Reference Plan: PW-CIP

Other Stakeholders: City of Oakdale; Caltrans

Total Project Cost (est.): \$2,047,697 If Checked below:

Full Funding has been identified for this project.

County Cost of Project: \$1,023,849 Board of Supervisors has approved funding of this project.

Source of Funds: Public Facilities Fees, CC; City of Oakdale

x "x" indicates that the County cost of this project may be eligible for partially funding using of Public Facilities Fees.

\* Project titles indicated with an asterisk (\*) are a request for a County funding contribution to a joint public project effort.

Budget Approval Status: This request will be studied to determine its funding sources prior to proceeding.

Project Approval Status: This is a new request to be considered by the Board of Supervisors.

Fiscal Year 2007-2008



Project Nbr.

# SR 120 Widening San Joaquin County to Valley Home Road

**2006.204** 49.00

Board Priority: A well-planned infrastructure system

CIP Category: Future Project/Master Planned Location: Oakdale

Lead Department: Public Works/Roads and Traffic

Widen SR 120 from the San Joaquin County to Valley Home Road to four lanes; approximately 3.25

miles. Construction priority 7.

Start/Completion Year: 2017 - 2023 Reference Plan: PW-CIP

Other Stakeholders: Caltrans

Total Project Cost (est.): \$6,001,333 If Checked below:

Full Funding has been identified for this project.

County Cost of Project: \$3,000,667 Board of Supervisors has approved funding of this project.

Source of Funds: Public Facilities Fees; RTIF; Caltrans

**x** "x" indicates that the County cost of this project may be eligible for partially funding using of Public Facilities Fees.

\* Project titles indicated with an asterisk (\*) are a request for a County funding contribution to a joint public project effort.

Budget Approval Status: This request will be studied to determine its funding sources prior to proceeding.

Project Approval Status: This is a new request to be considered by the Board of Supervisors.

Project Status:: This is a specific project implementation plan to a previously Board-approved master

plan. Board review of the specific plan, budget and funding is required prior to

proceeding.

#### SR 132 (Maze Boulevard) at River/Kasson Road Traffic Signals

**2006.214** 50.00

Board Priority: A well-planned infrastructure system

CIP Category: Future Project/Master Planned Location: West County

Lead Department: Public Works/Roads and Traffic

Install traffic signals at the intersection of River Road and Maze Boulevard (SR 132). Signal priority:

8.

Start/Completion Year: 2016 - 2020 Reference Plan: PW-CIP

Other Stakeholders: Caltrans

Total Project Cost (est.): \$2,047,697 If Checked below:

Full Funding has been identified for this project.

County Cost of Project: \$1,023,849 Board of Supervisors has approved funding of this project.

Source of Funds: Public Facilities Fees, RTIF; \$1,023,848 Caltrans

x "x" indicates that the County cost of this project may be eligible for partially funding using of Public Facilities Fees.

\* Project titles indicated with an asterisk (\*) are a request for a County funding contribution to a joint public project effort.

Budget Approval Status: This request will be studied to determine its funding sources prior to proceeding.

Project Approval Status: This is a new request to be considered by the Board of Supervisors.

Project Status:: This is a specific project implementation plan to a previously Board-approved master

plan. Board review of the specific plan, budget and funding is required prior to

Fiscal Year 2007-2008



Project Nbr.

# SR 132 (Yosemite Blvd) Widening -- Geer/Albers Rd to Reinway Ave

**2006.208** 50.20

Board Priority: A well-planned infrastructure system

CIP Category: Future Project/Master Planned Location: Waterford

Lead Department: Public Works/Roads and Traffic

Widen SR 132 (Yosemite Boulevard) from Geer Road/Albers Road to Reinway Avenue to five lanes.

Construction priority: 14.

Start/Completion Year: 2024 - 2030 Reference Plan: PW-CIP

Other Stakeholders: Caltrans

Total Project Cost (est.): \$5,964,000 If Checked below:

Full Funding has been identified for this project.

County Cost of Project: \$2,982,000 Board of Supervisors has approved funding of this project.

Source of Funds: Public Facilities Fees, RTIF; Caltrans

**x** "x" indicates that the County cost of this project may be eligible for partially funding using of Public Facilities Fees.

\* Project titles indicated with an asterisk (\*) are a request for a County funding contribution to a joint public project effort.

Budget Approval Status: This request will be studied to determine its funding sources prior to proceeding.

Project Approval Status: This is a new request to be considered by the Board of Supervisors.

Project Status:: This is a specific project implementation plan to a previously Board-approved master

plan. Board review of the specific plan, budget and funding is required prior to

proceeding.

SR 132 (Yosemite Boulevard) Widening -- Root Road to Geer Road

**2006.207** 50.30

Board Priority: A well-planned infrastructure system

CIP Category: Future Project/Master Planned Location: Hughson

Lead Department: Public Works/Roads and Traffic

Widen SR 132 (Yosemite Boulevard) from Rood Road to Geer Road to five lanes. Construction

priority 13.

Start/Completion Year: 2023 - 2029 Reference Plan: PW-CIP

Other Stakeholders: Caltrans

Total Project Cost (est.): \$9,059,200 If Checked below:

Full Funding has been identified for this project.

County Cost of Project: \$4,529,600 Board of Supervisors has approved funding of this project.

Source of Funds: Public Facilities Fees, RTIF; Caltrans

**x** "x" indicates that the County cost of this project may be eligible for partially funding using of Public Facilities Fees.

\* Project titles indicated with an asterisk (\*) are a request for a County funding contribution to a joint public project effort.

Budget Approval Status: This request will be studied to determine its funding sources prior to proceeding.

Project Approval Status: This is a new request to be considered by the Board of Supervisors.

Project Status:: This is a specific project implementation plan to a previously Board-approved master

plan. Board review of the specific plan, budget and funding is required prior to

Fiscal Year 2007-2008



Project Nbr.

51.00

#### 2006.160

Board Priority: A well-planned infrastructure system

CIP Category: Future Project/Master Planned Location: Salida

SR 219 (Kiernan Avenue) at SR 99 Ramp Improvements

Lead Department: Public Works/Roads and Traffic

Improve the ramps at the SR 219 (Kiernan Avenue) interchange with State Route 99. PW priority: 3.

Start/Completion Year Other Stakeholders:	ar: 2014 - 2016	Reference Plan: PW-CIP		
Total Project Cost (e: County Cost of Proje		If Checked below:  Full Funding has been identified for this project.  Board of Supervisors has approved funding of this project.		
Source of Funds:	Public Facilities Fees.			
* Project titles indicated wi	ith an asterisk (*) are a request f	e eligible for partially funding using of Public Facilities Fees. or a County funding contribution to a joint public project effort. to determine its funding sources prior to proceeding.		
Project Approval Status:		considered by the Board of Supervisors.		
Project Status::		plementation plan to a previously Board-approved master pecific plan, budget and funding is required prior to		
SR 219 (Kiernan A	venue) at SR 99 Stru	ucture Improvement 2006.1		
Board Priority:	A well-planned infrastruc	ture system 57	1.25	
CIP Category:	Future Project/Master Planned Location: Salida			
Lead Department:	Public Works/Roads an	nd Traffic		
Reconstruct the struct (PSR.) PW Priority:		accordance with the approved Project Study Report		
Start/Completion Yea Other Stakeholders:	ar: 2011 - 2014	Reference Plan: PW-CIP		
Total Project Cost (es	st.): \$50,000,000	If Checked below: Full Funding has been identified for this project.		
County Cost of Proje	ct: \$50,000,000	Board of Supervisors has approved funding of this project.		
Source of Funds:	Public Facilities Fees.	<del>_</del>		
<del></del>	ith an asterisk (*) are a request f	e eligible for partially funding using of Public Facilities Fees. or a County funding contribution to a joint public project effort. to determine its funding sources prior to proceeding.		
Project Approval Status:	This is a new request to be	considered by the Board of Supervisors.		
Project Status::	This is a specific project imp	plementation plan to a previously Board-approved master		

proceeding.

plan. Board review of the specific plan, budget and funding is required prior to

Fiscal Year 2007-2008

Start/Completion Year:



Project Nbr.

2006.173

51.30

# SR 219 (Kiernan Avenue) Widening -- Phase 2

Board Priority: A well-planned infrastructure system

CIP Category: Future Project/Master Planned Location: Modesto

2007 - 2011

Lead Department: Public Works/Roads and Traffic

Widen SR 219 (Kiernan Avenue) from Dale Road to McHenry Avenue (SR 108). Does not include the traffic signals at Carver and Tully Roads. Approximately 3 miles in length. PW priority: 9.

Other Stakeholders:

Total Project Cost (est.): \$107,160,000 

County Cost of Project: \$107,160,000 

Source of Funds: 

## Checked below: Full Funding has been identified for this project. Board of Supervisors has approved funding of this project.

"x" indicates that the County cost of this project may be eligible for partially funding using of Public Facilities Fees.

\* Project titles indicated with an asterisk (\*) are a request for a County funding contribution to a joint public project effort.

Budget Approval Status: This request will be studied to determine its funding sources prior to proceeding.

Project Approval Status: This is a new request to be considered by the Board of Supervisors.

Project Status:: This is a specific project implementation plan to a previously Board-approved master

plan. Board review of the specific plan, budget and funding is required prior to

Reference Plan: PW-CIP

proceeding.

#### SR 33 at Crows Landing Road Traffic Signals

2002.326

5.72

Board Priority: A well-planned infrastructure system

CIP Category: Future Project/Master Planned Location: Crows Landing

Lead Department: Public Works/Roads and Traffic

Installation of traffic signals at Crows Landing Road and SR 33. Signal priority 9.

Start/Completion Year: 2021 - 2024 Reference Plan: PW-CIP

Other Stakeholders: Caltrans; Union Pacific Railroad

Total Project Cost (est.): \$2,584,368 If Checked below:

Full Funding has been identified for this project.

County Cost of Project: \$2,584,368 Board of Supervisors has approved funding of this project.

Source of Funds: Public Facilities Fees

**x** "x" indicates that the County cost of this project may be eligible for partially funding using of Public Facilities Fees.

\* Project titles indicated with an asterisk (\*) are a request for a County funding contribution to a joint public project effort. Budget Approval Status: This request will be studied to determine its funding sources prior to proceeding.

Project Approval Status: This is a new request which will be studied to determine its need and feasibility prior to

proceeding.

Fiscal Year 2007-2008



Project Nbr.

2006.206

7.10

# SR 99 at Faith Home Road Overcrossing Widening

Board Priority: A well-planned infrastructure system

CIP Category: Future Project/Master Planned Location: Keyes

Lead Department: Public Works/Roads and Traffic

Widen the existing overcrossing of SR 99 at Faith Home Road to four lanes. Construction priority 11.

Start/Completion Year: 2020 - 2024 Reference Plan: PW-CIP

Other Stakeholders: Caltrans

Total Project Cost (est.): \$14,852,083 If Checked below:

Full Funding has been identified for this project.

County Cost of Project: \$9,901,884 Board of Supervisors has approved funding of this project.

Source of Funds: Public Faclities Fees, RTIF; Keyes Community Plan; Caltrans

x "x" indicates that the County cost of this project may be eligible for partially funding using of Public Facilities Fees.

\* Project titles indicated with an asterisk (\*) are a request for a County funding contribution to a joint public project effort.

Budget Approval Status: This request will be studied to determine its funding sources prior to proceeding.

Project Approval Status: This is a new request to be considered by the Board of Supervisors.

Project Status:: This is a specific project implementation plan to a previously Board-approved master

plan. Board review of the specific plan, budget and funding is required prior to

proceeding.

#### SR 99 at Hammett Road Interchange

2006.203

52.15

Board Priority: A well-planned infrastructure system

CIP Category: Future Project/Master Planned Location: Salida

Lead Department: Public Works/Roads and Traffic

Reconstruct the existing Hammett Road at SR 99 interchange to be in conformance with the project developed and approved by Caltrans in the Project Study Report (CIP Nbr. 2006.118). Construction priority 5.

Start/Completion Year: 2011 - 2014

Reference Plan: PW-CIP

Other Stakeholders:

Total Project Cost (est.): \$39,969,907 If Checked below:

Full Funding has been identified for this project.

County Cost of Project: \$39,969,907 Board of Supervisors has approved funding of this project.

Source of Funds: TBD.

Budget Approval Status: This request will be studied to determine its funding sources prior to proceeding.

Project Approval Status: This is a new request to be considered by the Board of Supervisors.

Project Status:: This is a specific project implementation plan to a previously Board-approved master

plan. Board review of the specific plan, budget and funding is required prior to

<sup>&</sup>quot;x" indicates that the County cost of this project may be eligible for partially funding using of Public Facilities Fees.

<sup>\*</sup> Project titles indicated with an asterisk (\*) are a request for a County funding contribution to a joint public project effort.

Fiscal Year 2007-2008



Project Nbr.

53.00

2006.205

# SR 99 at Hatch Road Overcrossing Improvements

Board Priority: A well-planned infrastructure system

CIP Category: Future Project/Master Planned Location: Ceres

Lead Department: Public Works/Roads and Traffic

Widen the Hatch Road overcrossing structure at its intersection with SR 99. Construction priority 10.

Start/Completion Year: 2028 - 2032 Reference Plan: PW-CIP

Other Stakeholders: Caltrans; City of Ceres

Total Project Cost (est.): \$24,356,973 If Checked below:

Full Funding has been identified for this project.

County Cost of Project: \$12,178,487 Board of Supervisors has approved funding of this project.

Source of Funds: Public Facilities Fees; CC; Caltrans.

x "x" indicates that the County cost of this project may be eligible for partially funding using of Public Facilities Fees.

\* Project titles indicated with an asterisk (\*) are a request for a County funding contribution to a joint public project effort.

Budget Approval Status: This request will be studied to determine its funding sources prior to proceeding.

Project Approval Status: This is a new request to be considered by the Board of Supervisors.

Project Status:: This is a specific project implementation plan to a previously Board-approved master

plan. Board review of the specific plan, budget and funding is required prior to

proceeding.

#### SR 99 at Keyes Road Interchange

2006.155

8.10

Board Priority: A well-planned infrastructure system

CIP Category: Future Project/Master Planned Location: Keyes

Lead Department: Public Works/Roads and Traffic

Widen the structure of Keyes Road over State Route 99. Public Works priority 12.

Start/Completion Year: 2019 - 2023 Reference Plan: PW-CIP

Other Stakeholders:

Total Project Cost (est.): \$8,528,628 If Checked below:

Full Funding has been identified for this project.

County Cost of Project: \$8,528,628 Board of Supervisors has approved funding of this project.

Source of Funds: Public facilities fees.

**x** "x" indicates that the County cost of this project may be eligible for partially funding using of Public Facilities Fees.

\* Project titles indicated with an asterisk (\*) are a request for a County funding contribution to a joint public project effort.

Budget Approval Status: This request will be studied to determine its funding sources prior to proceeding.

Project Approval Status: This is a new request to be considered by the Board of Supervisors.

Project Status:: This is a specific project implementation plan to a previously Board-approved master

plan. Board review of the specific plan, budget and funding is required prior to

Fiscal Year 2007-2008



Project Nbr.

# SR 99 at Keyes Road Traffic Signals

2006.098

Board Priority: A well-planned infrastructure system

CIP Category: Future Project/Master Planned Location: Keyes

Lead Department: Public Works/Roads and Traffic

Install traffic signals at the intersection of Keyes Road and the on/off ramps of SR 99. No structure

modifications are anticipated. Signal Priority 10.

Start/Completion Year: 2021 - 2023 Reference Plan: PW-CIP

Other Stakeholders:

Total Project Cost (est.): \$2,147,697 If Checked below:

χ Full Funding has been identified for this project.

County Cost of Project: \$1,073,849 Board of Supervisors has approved funding of this project.

Source of Funds: Public facilities fess, CC; \$232,000 Keyes Community Plan; \$1,073,848

Caltrans

**x** "x" indicates that the County cost of this project may be eligible for partially funding using of Public Facilities Fees.

\* Project titles indicated with an asterisk (\*) are a request for a County funding contribution to a joint public project effort. Budget Approval Status: This request will be studied to determine its funding sources prior to proceeding.

Project Approval Status: This is a new request to be considered by the Board of Supervisors.

Project Status:: Current in the planning phase.

#### West Main Avenue at Faith Home Road Traffic Signals

**2006.198** 54.12

Board Priority: A well-planned infrastructure system

CIP Category: Future Project/Master Planned Location: Turlock

Lead Department: Public Works/Roads and Traffic

Install traffic signals and road widening at the intersection of Faith Home Road and West Main

Avenue. Signal priority 14

Start/Completion Year: 2011 - 2013 Reference Plan: PW-CIP

Other Stakeholders:

Total Project Cost (est.): \$2,038,811 If Checked below:

Full Funding has been identified for this project.

County Cost of Project: \$2,038,811 Board of Supervisors has approved funding of this project.

Source of Funds: Public Facilities Fees; RTIF

**x** "x" indicates that the County cost of this project may be eligible for partially funding using of Public Facilities Fees.

\* Project titles indicated with an asterisk (\*) are a request for a County funding contribution to a joint public project effort.

Budget Approval Status: This request will be studied to determine its funding sources prior to proceeding.

Project Approval Status: This is a new request to be considered by the Board of Supervisors.

Project Status:: This is a specific project implementation plan to a previously Board-approved master

plan. Board review of the specific plan, budget and funding is required prior to

Fiscal Year 2007-2008



Project Nbr.

West Main Widening -- Phase 1

**2006.052** 54.10

Board Priority: A well-planned infrastructure system

CIP Category: Future Project/Master Planned Location: Turlock

Lead Department: Public Works/Roads and Traffic

Widen West Main Avenue between Washington Road and Mitchell Road to three lanes. Construction

Priority: 8.

Start/Completion Year: 2011 - 2013 Reference Plan: PW-CIP

Other Stakeholders:

Total Project Cost (est.): \$1,884,719 If Checked below:

Full Funding has been identified for this project.

County Cost of Project: \$1,884,719 Board of Supervisors has approved funding of this project.

Source of Funds: Public Facilities Fees; RTIF

**x** "x" indicates that the County cost of this project may be eligible for partially funding using of Public Facilities Fees.

\* Project titles indicated with an asterisk (\*) are a request for a County funding contribution to a joint public project effort. Budget Approval Status: This request will be studied to determine its funding sources prior to proceeding.

Project Approval Status: This is a new request to be considered by the Board of Supervisors.

Project Status:: Current in the planning phase.

West Main Widening -- Phase 2

2006.056

54.20

Board Priority: A well-planned infrastructure system

CIP Category: Future Project/Master Planned Location: Turlock

Lead Department: Public Works/Roads and Traffic

Widen West Main Street between Mitchell Road and Crows Landing to three lanes. Construction

Priority: 13.

Start/Completion Year: 2014 - 2016 Reference Plan: PW-CIP

Other Stakeholders:

Total Project Cost (est.): \$2,352,078 If Checked below:

Full Funding has been identified for this project.

County Cost of Project: \$2,352,078 Board of Supervisors has approved funding of this project.

Source of Funds: Public Facilities Fees; RTIF

x "x" indicates that the County cost of this project may be eligible for partially funding using of Public Facilities Fees.

\* Project titles indicated with an asterisk (\*) are a request for a County funding contribution to a joint public project effort.

Budget Approval Status: This request will be studied to determine its funding sources prior to proceeding.

Project Approval Status: This is a new request to be considered by the Board of Supervisors.

Fiscal Year 2007-2008



Project Nbr.

# West Main Widening -- Phase 3

**2006.058** 55.30

Board Priority: A well-planned infrastructure system

CIP Category: Future Project/Master Planned Location: Crows Landing

Lead Department: Public Works/Roads and Traffic

Widen West Main Avenue between Crows Landing to Carpenter to three lanes. Construction Priority:

14.

Start/Completion Year: 2016 - 2018 Reference Plan: PW-CIP

Other Stakeholders:

Total Project Cost (est.): \$1,784,719 If Checked below:

Full Funding has been identified for this project.

County Cost of Project: \$1,784,719 Board of Supervisors has approved funding of this project.

Source of Funds: Public Facilities Fees; RTIF

**x** "x" indicates that the County cost of this project may be eligible for partially funding using of Public Facilities Fees.

\* Project titles indicated with an asterisk (\*) are a request for a County funding contribution to a joint public project effort. Budget Approval Status: This request will be studied to determine its funding sources prior to proceeding.

Project Approval Status: This is a new request to be considered by the Board of Supervisors.

Project Status:: Current in the planning phase.

### West Main Widening -- Phase 4

2006.154

55.40

Board Priority: A well-planned infrastructure system

CIP Category: Future Project/Master Planned Location: Crows Landing

Lead Department: Public Works/Roads and Traffic

Widen West Main Avenue between Carpenter and San Joaquin River to three lanes. Construction

Priority: 21.

Start/Completion Year: 2018 - 2020 Reference Plan:

Other Stakeholders:

Total Project Cost (est.): \$2,452,078 If Checked below:

Full Funding has been identified for this project.

County Cost of Project: \$2,452,078 Board of Supervisors has approved funding of this project.

Source of Funds: Public Facilities Fees; RTIF.

x "x" indicates that the County cost of this project may be eligible for partially funding using of Public Facilities Fees.

\* Project titles indicated with an asterisk (\*) are a request for a County funding contribution to a joint public project effort.

Budget Approval Status: This request will be studied to determine its funding sources prior to proceeding.

Project Approval Status: This is a new request to be considered by the Board of Supervisors.

Project Status:: This is a specific project implementation plan to a previously Board-approved master

plan. Board review of the specific plan, budget and funding is required prior to

Project Status::

#### **Final Capital Improvement Plan**

Fiscal Year 2007-2008



Project Nbr.

2007.064

# Claribel Road at Coffee Road Traffic Signals

Board Priority: A well-planned infrastructure system

CIP Category: Future Project/Pending Analysis Location: Modesto

Lead Department: **Public Works/Roads and Traffic**Install traffic signals at Claribel Road and Coffee Road.

Reference Plan: Start/Completion Year: 2008 - 2010 Other Stakeholders: If Checked below: Total Project Cost (est.): \$2,000,000 Full Funding has been identified for this project. County Cost of Project: \$2,000,000 Board of Supervisors has approved funding of this project. Source of Funds: To be determined "x" indicates that the County cost of this project may be eligible for partially funding using of Public Facilities Fees. \* Project titles indicated with an asterisk (\*) are a request for a County funding contribution to a joint public project effort. Budget Approval Status: This request will be studied to determine its funding sources prior to proceeding. Project Approval Status: This is a new request to be considered by the Board of Supervisors. Project Status:: Current in the planning phase.

#### Claribel Road Widening (McHenry Avenue to Oakdale Road)

**2007.033** 07-100

Board Priority: A well-planned infrastructure system

CIP Category: Future Project/Pending Analysis Location: Riverbank

Lead Department: Public Works/Roads and Traffic

Widen Claribel Road to four lanes from McHenry Avenue to Oakdale Road.

Current in the planning phase.

Reference Plan: Start/Completion Year: 2008 - 2010 Other Stakeholders: If Checked below: Total Project Cost (est.): \$5,920,000 Full Funding has been identified for this project. County Cost of Project: \$5,920,000 Board of Supervisors has approved funding of this project. This project has been submitted for the PFF update currently underway. Source of Funds: "x" indicates that the County cost of this project may be eligible for partially funding using of Public Facilities Fees. \* Project titles indicated with an asterisk (\*) are a request for a County funding contribution to a joint public project effort. Budget Approval Status: This request will be studied to determine its funding sources prior to proceeding. Project Approval Status: This is a new request to be considered by the Board of Supervisors.

Fiscal Year 2007-2008



Project Nbr.

46.00

2002.284

# Interstate 5 at Sperry Road Interchange

Board Priority: A well-planned infrastructure system

CIP Category: Future Project/Pending Analysis Location: Patterson

Lead Department: Public Works/Roads and Traffic

Reconstruct Sperry Road interchange.

Start/Completion Year: 2012 - 2016 Reference Plan: Regional Transportation Plan, 2001

Other Stakeholders:

Total Project Cost (est.): \$27,000,000 If Checked below:

Full Funding has been identified for this project.

County Cost of Project: \$27,000,000 Board of Supervisors has approved funding of this project.

Source of Funds: \$8,400,494 PFF-CC; \$400,000 CEQA; \$8,800,494 Caltrans

x" indicates that the County cost of this project may be eligible for partially funding using of Public Facilities Fees.
 Project titles indicated with an asterisk (\*) are a request for a County funding contribution to a joint public project effort.
 Budget Approval Status: This request will be studied to determine its funding sources prior to proceeding.

Project Approval Status: This is a new request which will be studied to determine its need and feasibility prior to

proceeding.

Project Status:: Current in the planning phase.

#### La Grange Road at Tuolumne River Bridge Bearing Pad Repair

2006.010

17 00

Board Priority: A well-planned infrastructure system

CIP Category: Future Project/Pending Analysis Location: La Grange

Lead Department: Public Works/Roads and Traffic

The bearing pads (those pads that cushion the bridge from the bridge abutment) have crushed. This project replaces the crushed bearing pads with new materials. PW Priority: 5

Start/Completion Year: 2000 - 2010 Reference Plan: PW-CIP

Other Stakeholders:

Total Project Cost (est.): \$215,000 If Checked below:

Full Funding has been identified for this project.

County Cost of Project: \$22,161 — Board of Supervisors has approved funding of this project.

Source of Funds: \$22,161: Co Public Works; \$190,340 RSTP; \$1,000 State Match

"x" indicates that the County cost of this project may be eligible for partially funding using of Public Facilities Fees.

\* Project titles indicated with an asterisk (\*) are a request for a County funding contribution to a joint public project effort.

Budget Approval Status: This request will be studied to determine its funding sources prior to proceeding.

Project Approval Status: This is a new request to be considered by the Board of Supervisors.

Fiscal Year 2007-2008

Project Approval Status:

Project Status::



Project Nbr.

**2007.036** 07-103

# **Morgan Road Operations Yard Facility Master Plan**

Board Priority: A well-planned infrastructure system

CIP Category: Future Project/Pending Analysis Location: Ceres

Lead Department: Public Works/Roads and Traffic

Master Plan of the Morgan Road Operations Yard Facility to include a new office complex (20,000 square feet for approximately 80 staff), a vehicle maintenance facility and site improvements to include security, parking, drainage and landscaping.

Reference Plan: Start/Completion Year: 2008 - 2014 Other Stakeholders: If Checked below: Total Project Cost (est.): \$12,000,000 Full Funding has been identified for this project. \$12,000,000 County Cost of Project: Board of Supervisors has approved funding of this project. Source of Funds: To be determined "x" indicates that the County cost of this project may be eligible for partially funding using of Public Facilities Fees. \* Project titles indicated with an asterisk (\*) are a request for a County funding contribution to a joint public project effort. Budget Approval Status: This request will be studied to determine its funding sources prior to proceeding.

This is a new request to be considered by the Board of Supervisors.

#### **North County Transportation Corridor**

2007.049

07-116

Board Priority: A well-planned infrastructure system

CIP Category: Future Project/Pending Analysis Location: Various

Current in the planning phase.

Lead Department: Public Works/Roads and Traffic

New four-lane expressway from SR 99 to east of Oakdale. Anticipated to be built in four phass in partnership with the cities of Modesto, Oakdale, Riverbank and with StanCOG. Construction phases have not been identified. Rough cost is estimated.

Start/Completion Year: 2008 - 2028 Reference Plan:

Other Stakeholders: StanCOG, Cities of Modesto, Oakdale and Riverbank

Total Project Cost (est.): \$200,000,000 If Checked below:

Full Funding has been identified for this project.

County Cost of Project: \$100,000,000 Board of Supervisors has approved funding of this project.

Source of Funds: Public Facilities Fees (RTIF); federal funds

x "x" indicates that the County cost of this project may be eligible for partially funding using of Public Facilities Fees.

\* Project titles indicated with an asterisk (\*) are a request for a County funding contribution to a joint public project effort.

Budget Approval Status: This request will be studied to determine its funding sources prior to proceeding.

Project Approval Status: This is a new request to be considered by the Board of Supervisors.

Fiscal Year 2007-2008



Project Nbr.

25.00

2006.113

#### **Orestimba Creek Flood Control**

Board Priority: A well-planned infrastructure system

CIP Category: Future Project/Pending Analysis Location: Newman

Lead Department: Public Works/Roads and Traffic

Construction of a dry dam upstream of Newman to protect the area against flooding due to

Orestimba Creek. Construction Priority: 1.

Start/Completion Year: 2008 - 2012 Reference Plan: PW-CIP

Other Stakeholders:

Total Project Cost (est.): \$38,000,000 If Checked below:

Full Funding has been identified for this project.

County Cost of Project: \$3,750,000 Board of Supervisors has approved funding of this project.

Source of Funds: \$3,750,000 County Bonds; \$19 million Army Corps; \$14,250,000 State DNR;

\$1,000,000 TBD

"x" indicates that the County cost of this project may be eligible for partially funding using of Public Facilities Fees.

\* Project titles indicated with an asterisk (\*) are a request for a County funding contribution to a joint public project effort. Budget Approval Status: This request will be studied to determine its funding sources prior to proceeding.

Project Approval Status: This is a new request to be considered by the Board of Supervisors.

Project Status:: Current in the planning phase.

#### **Road System Maintenance Program 2008**

**2006.164** 34.00

Board Priority: A well-planned infrastructure system

CIP Category: Future Project/Pending Analysis Location: Countywide

Lead Department: Public Works/Roads and Traffic

Annual contribution toward 10 year road maintenance program identified in the County's Pavement Management System (see Appendix C.) Actual roads to be determined by needs assessment. PW

priority: 4.

Start/Completion Year: 2007 - 2008 Reference Plan: PW-CIP

Other Stakeholders:

Total Project Cost (est.): \$8,700,000 If Checked below:

Full Funding has been identified for this project.

County Cost of Project: \$8,700,000 Board of Supervisors has approved funding of this project.

Source of Funds: Anticipated Proposition 42, 1/2 cent transportation sales tax funds and

infrastructure bonds.

"x" indicates that the County cost of this project may be eligible for partially funding using of Public Facilities Fees.

\* Project titles indicated with an asterisk (\*) are a request for a County funding contribution to a joint public project effort.

Budget Approval Status: This request will be studied to determine its funding sources prior to proceeding.

Project Approval Status: This is a new request to be considered by the Board of Supervisors.

Project Status:: This is a specific project implementation plan to a previously Board-approved master

plan. Board review of the specific plan, budget and funding is required prior to

Fiscal Year 2007-2008



Project Nbr.

35.00

2006.165

# **Road System Maintenance Program 2009**

Board Priority: A well-planned infrastructure system

CIP Category: Future Project/Pending Analysis Location: Countywide

Lead Department: Public Works/Roads and Traffic

Annual contribution toward 10 year road maintenance program identified in the County's Pavement Management System (see Appendix C.) Actual roads to be determined by needs assessment. PW

priority: 5

Start/Completion Year: 2008 - 2009 Reference Plan: PW-CIP

Other Stakeholders:

Total Project Cost (est.): \$8,700,000 If Checked below:

Full Funding has been identified for this project.

County Cost of Project: \$8,700,000 Board of Supervisors has approved funding of this project.

Source of Funds: Anticipated Proposition 42, 1/2 cent transportation sales tax funds and

infrastructure bonds.

"x" indicates that the County cost of this project may be eligible for partially funding using of Public Facilities Fees.

\* Project titles indicated with an asterisk (\*) are a request for a County funding contribution to a joint public project effort. Budget Approval Status: This request will be studied to determine its funding sources prior to proceeding.

Project Approval Status: This is a new request to be considered by the Board of Supervisors.

Project Status:: This is a specific project implementation plan to a previously Board-approved master

plan. Board review of the specific plan, budget and funding is required prior to

proceeding.

#### **Road System Maintenance Program 2010**

2006.166

36.00

Board Priority: A well-planned infrastructure system

CIP Category: Future Project/Pending Analysis Location: Countywide

Lead Department: Public Works/Roads and Traffic

Annual contribution toward 10 year road maintenance program identified in the County's Pavement Management System (see Appendix C.) Actual roads to be determined by needs assessment. PW priority: 6.

Start/Completion Year: 2009 - 2010 Reference Plan: PW-CIP

Other Stakeholders:

Total Project Cost (est.): \$8,700,000 If Checked below:

Full Funding has been identified for this project.

County Cost of Project: \$8,700,000 Board of Supervisors has approved funding of this project.

Source of Funds: Anticipated Proposition 42, 1/2 cent transportation sales tax funds and

infrastructure bonds.

"x" indicates that the County cost of this project may be eligible for partially funding using of Public Facilities Fees.

\* Project titles indicated with an asterisk (\*) are a request for a County funding contribution to a joint public project effort.

Budget Approval Status: This request will be studied to determine its funding sources prior to proceeding.

Project Approval Status: This is a new request to be considered by the Board of Supervisors.

Project Status:: This is a specific project implementation plan to a previously Board-approved master

plan. Board review of the specific plan, budget and funding is required prior to

Fiscal Year 2007-2008



Project Nbr.

37.00

2006.167

# **Road System Maintenance Program 2011**

Board Priority: A well-planned infrastructure system

CIP Category: Future Project/Pending Analysis Location: Countywide

Lead Department: Public Works/Roads and Traffic

Annual contribution toward 10 year road maintenance program identified in the County's Pavement Management System (see Appendix C.) Actual roads to be determined by needs assessment. PW

priority: 7

Start/Completion Year: 2010 - 2011 Reference Plan: PW-CIP

Other Stakeholders:

Total Project Cost (est.): \$8,700,000 If Checked below:

Full Funding has been identified for this project.

County Cost of Project: \$8,700,000 Board of Supervisors has approved funding of this project.

Source of Funds: Anticipated Proposition 42, 1/2 cent transportation sales tax funds and

infrastructure bonds.

"x" indicates that the County cost of this project may be eligible for partially funding using of Public Facilities Fees.

\* Project titles indicated with an asterisk (\*) are a request for a County funding contribution to a joint public project effort.

Budget Approval Status: This request will be studied to determine its funding sources prior to proceeding.

Project Approval Status: This is a new request to be considered by the Board of Supervisors.

Project Status:: This is a specific project implementation plan to a previously Board-approved master

plan. Board review of the specific plan, budget and funding is required prior to

proceeding.

#### **Road System Maintenance Program 2012**

2006.168

38.00

Board Priority: A well-planned infrastructure system

CIP Category: Future Project/Pending Analysis Location: Countywide

Lead Department: Public Works/Roads and Traffic

Annual contribution toward 10 year road maintenance program identified in the County's Pavement Management System (see Appendix C.) Actual roads to be determined by needs assessment. PW priority: 8.

Start/Completion Year: 2011 - 2012 Reference Plan: PW-CIP

Other Stakeholders:

Total Project Cost (est.): \$8,700,000 If Checked below:

Full Funding has been identified for this project.

County Cost of Project: \$8,700,000 Board of Supervisors has approved funding of this project.

Source of Funds: Anticipated Proposition 42, 1/2 cent transportation sales tax funds and

infrastructure bonds.

"x" indicates that the County cost of this project may be eligible for partially funding using of Public Facilities Fees.

\* Project titles indicated with an asterisk (\*) are a request for a County funding contribution to a joint public project effort.

Budget Approval Status: This request will be studied to determine its funding sources prior to proceeding.

Project Approval Status: This is a new request to be considered by the Board of Supervisors.

Project Status:: This is a specific project implementation plan to a previously Board-approved master

plan. Board review of the specific plan, budget and funding is required prior to

Fiscal Year 2007-2008



Project Nbr.

39.00

2006.169

# **Road System Maintenance Program 2013**

Board Priority: A well-planned infrastructure system

CIP Category: Future Project/Pending Analysis Location: Countywide

Lead Department: Public Works/Roads and Traffic

Annual contribution toward 10 year road maintenance program identified in the County's Pavement Management System (see Appendix C.) Actual roads to be determined by needs assessment. PW

priority: 9

Start/Completion Year: 2012 - 2013 Reference Plan: PW-CIP

Other Stakeholders:

Total Project Cost (est.): \$5,500,000 If Checked below:

Full Funding has been identified for this project.

County Cost of Project: \$5,500,000 Board of Supervisors has approved funding of this project.

Source of Funds: Anticipated Proposition 42 and 1/2 cent trasnportation sales tax funds

"x" indicates that the County cost of this project may be eligible for partially funding using of Public Facilities Fees.

\* Project titles indicated with an asterisk (\*) are a request for a County funding contribution to a joint public project effort. Budget Approval Status: This request will be studied to determine its funding sources prior to proceeding.

Project Approval Status: This is a new request to be considered by the Board of Supervisors.

Project Status:: This is a specific project implementation plan to a previously Board-approved master

plan. Board review of the specific plan, budget and funding is required prior to

proceeding.

#### **Road System Maintenance Program 2014**

2006.170

40.00

Board Priority: A well-planned infrastructure system

CIP Category: Future Project/Pending Analysis Location: Countywide

Lead Department: Public Works/Roads and Traffic

Annual contribution toward 10 year road maintenance program identified in the County's Pavement Management System (see Appendix C.) Actual roads to be determined by needs assessment. PW priority: 10.

Start/Completion Year:

2013 - 2014 Reference Plan: PW-CIP

Other Stakeholders:

Total Project Cost (est.): \$5,000,000 If Checked below:

Full Funding has been identified for this project.

County Cost of Project: \$5,000,000 Board of Supervisors has approved funding of this project.

Source of Funds: Anticipated Proposition 42 and 1/2 cent transportation sales tax funds

Budget Approval Status: This request will be studied to determine its funding sources prior to proceeding.

Project Approval Status: This is a new request to be considered by the Board of Supervisors.

Project Status:: This is a specific project implementation plan to a previously Board-approved master

plan. Board review of the specific plan, budget and funding is required prior to

\_ "x" indicates that the County cost of this project may be eligible for partially funding using of Public Facilities Fees.

<sup>\*</sup> Project titles indicated with an asterisk (\*) are a request for a County funding contribution to a joint public project effort.

Fiscal Year 2007-2008



Project Nbr.

41.00

2006.171

# **Road System Maintenance Program 2015**

Board Priority: A well-planned infrastructure system

CIP Category: Future Project/Pending Analysis Location: Countywide

Lead Department: Public Works/Roads and Traffic

Annual contribution toward 10 year road maintenance program identified in the County's Pavement Management System (see Appendix C.) Actual roads to be determined by needs assessment. PW

priority: 11.

Start/Completion Year: 2014 - 2015 Reference Plan: PW-CIP

Other Stakeholders:

Total Project Cost (est.): \$3,500,000 If Checked below:

Full Funding has been identified for this project.

County Cost of Project: \$3,500,000 Board of Supervisors has approved funding of this project.

Source of Funds: Anticipated Proposition 42 and 1/2 cent trasnportation sales tax funds

"x" indicates that the County cost of this project may be eligible for partially funding using of Public Facilities Fees.

\* Project titles indicated with an asterisk (\*) are a request for a County funding contribution to a joint public project effort. Budget Approval Status: This request will be studied to determine its funding sources prior to proceeding.

Project Approval Status: This is a new request to be considered by the Board of Supervisors.

Project Status:: This is a specific project implementation plan to a previously Board-approved master

plan. Board review of the specific plan, budget and funding is required prior to

proceeding.

#### **Road System Maintenance Program 2016**

2006.172

42 00

Board Priority: A well-planned infrastructure system

CIP Category: Future Project/Pending Analysis Location: Countywide

Lead Department: Public Works/Roads and Traffic

Annual contribution toward 10 year road maintenance program identified in the County's Pavement Management System (see Appendix C.) Actual roads to be determined by needs assessment. PW

priority: 12.

Start/Completion Year: 2014 - 2015 Reference Plan: PW-CIP

Other Stakeholders:

Total Project Cost (est.): \$3,500,000 If Checked below:

Full Funding has been identified for this project.

County Cost of Project: \$3,500,000 Board of Supervisors has approved funding of this project.

Source of Funds: Anticipated Proposition 42 and 1/2 cent transportation sales tax funds

Budget Approval Status: This request will be studied to determine its funding sources prior to proceeding.

Project Approval Status: This is a new request to be considered by the Board of Supervisors.

Project Status:: This is a specific project implementation plan to a previously Board-approved master

plan. Board review of the specific plan, budget and funding is required prior to

<sup>&</sup>quot;x" indicates that the County cost of this project may be eligible for partially funding using of Public Facilities Fees.

<sup>\*</sup> Project titles indicated with an asterisk (\*) are a request for a County funding contribution to a joint public project effort.

Fiscal Year 2007-2008



Project Nbr.

2006.232

# **New Backup CNG Fuel Station Compressor**

Board Priority: A well-planned infrastructure system

CIP Category: Approved/Funded Location: Ceres

Lead Department: Public Works/Transit

Construct a new backup compressor for the existing CNG fuel station.

Start/Completion Year: 2007 - 2008 Reference Plan: Transit CIP

Other Stakeholders:

Total Project Cost (est.): \$1,000,000 If Checked below:

x Full Funding has been identified for this project.

County Cost of Project: \$1,000,000 Board of Supervisors has approved funding of this project.

Source of Funds: State and Federal Transit funds

"x" indicates that the County cost of this project may be eligible for partially funding using of Public Facilities Fees.

\* Project titles indicated with an asterisk (\*) are a request for a County funding contribution to a joint public project effort. Budget Approval Status: This request will be studied to determine its funding sources prior to proceeding.

Project Approval Status: This is a new request to be considered by the Board of Supervisors.

Project Status:: This is a specific project implementation plan to a previously Board-approved master

plan. Board review of the specific plan, budget and funding is required prior to

proceeding.

#### Purchase of 40-Foot CNG buses 2007-2008

2002.265

Board Priority: A well-planned infrastructure system

CIP Category: Approved/Funded Location: Countywide

Lead Department: **Public Works/Transit**Purchase two 40 foot CNG powered buses.

Start/Completion Year: 2007 - 2008 Reference Plan:

Other Stakeholders:

Total Project Cost (est.): \$700,000 If Checked below:

Full Funding has been identified for this project.

County Cost of Project: \$700,000 Board of Supervisors has approved funding of this project.

Source of Funds: State and Federal Transit funds.

"x" indicates that the County cost of this project may be eligible for partially funding using of Public Facilities Fees.

\* Project titles indicated with an asterisk (\*) are a request for a County funding contribution to a joint public project effort.

Budget Approval Status: This request will be studied to determine its funding sources prior to proceeding.

Project Approval Status: This is a new request which will be studied to determine its need and feasibility prior to

proceeding.

Fiscal Year 2007-2008



Project Nbr. 2006.233

# **Install Information Technology in Buses**

**Board Priority:** A well-planned infrastructure system

CIP Category: Future Project/Master Planned Location: Countywide

Lead Department: **Public Works/Transit** 

Install new information technology systems in transit buses.

Reference Plan: Transit CIP Start/Completion Year: 2008 - 2009

Other Stakeholders:

If Checked below: Total Project Cost (est.): \$200,000

x Full Funding has been identified for this project.

\$200,000 County Cost of Project: Board of Supervisors has approved funding of this project.

Source of Funds: State and Federal Transit funds.

"x" indicates that the County cost of this project may be eligible for partially funding using of Public Facilities Fees.

\* Project titles indicated with an asterisk (\*) are a request for a County funding contribution to a joint public project effort. Budget Approval Status: This request will be studied to determine its funding sources prior to proceeding.

Project Approval Status: This is a new request to be considered by the Board of Supervisors.

Project Status:: This is a specific project implementation plan to a previously Board-approved master

plan. Board review of the specific plan, budget and funding is required prior to

proceeding.

#### Purchase of 40 foot CNG Bus 2010-2011

2006.225

**Board Priority:** A well-planned infrastructure system

CIP Category: Future Project/Master Planned Location: Countywide

**Public Works/Transit** Lead Department:

Purchase 40 foot CNG bus.

Reference Plan: Start/Completion Year: 2010 - 2011

Other Stakeholders:

If Checked below: Total Project Cost (est.): \$400,000

Full Funding has been identified for this project.

County Cost of Project: \$400,000 Board of Supervisors has approved funding of this project.

Source of Funds: State and Federal Transit funds

"x" indicates that the County cost of this project may be eligible for partially funding using of Public Facilities Fees.

\* Project titles indicated with an asterisk (\*) are a request for a County funding contribution to a joint public project effort.

Budget Approval Status: This request will be studied to determine its funding sources prior to proceeding.

Project Approval Status: This is a new request to be considered by the Board of Supervisors.

Project Status:: This is a specific project implementation plan to a previously Board-approved master

plan. Board review of the specific plan, budget and funding is required prior to

proceeding.

186

Fiscal Year 2007-2008



Project Nbr.

2002.263

# Purchase of Bus Stop Facilities: 2008-2009

**Board Priority:** A well-planned infrastructure system

CIP Category: Future Project/Master Planned Location: Countywide

Lead Department: **Public Works/Transit** 

Purchase of ten bus stop facilities.

Start/Completion Yea Other Stakeholders:	ar: 2008 - 2009	Reference Plan: Transit CIP
Total Project Cost (e County Cost of Proje Source of Funds:		Board of Supervisors has approved funding of this project.
"x" indicates that the C	ounty cost of this project n	nay be eligible for partially funding using of Public Facilities Fees.
* Project titles indicated w	ith an asterisk (*) are a req	uest for a County funding contribution to a joint public project effort.
Budget Approval Status:	This request will be stu	udied to determine its funding sources prior to proceeding.
Project Approval Status:	This is a new request proceeding.	which will be studied to determine its need and feasibility prior to
Project Status::	Current in the planning	phase.

#### Purchase of Bus Stop Facilities: 2016-2017

2002.264

**Board Priority:** A well-planned infrastructure system

CIP Category: Future Project/Master Planned Location: Countywide

Current in the planning phase.

**Public Works/Transit** Lead Department:

Purchase of ten bus stop facilities.

Start/Completion Year: Reference Plan: 2016 - 2017 Other Stakeholders: If Checked below: Total Project Cost (est.): \$80,000 Full Funding has been identified for this project. County Cost of Project: \$80,000 Board of Supervisors has approved funding of this project. Source of Funds: State and Federal Transit funds. "x" indicates that the County cost of this project may be eligible for partially funding using of Public Facilities Fees. \* Project titles indicated with an asterisk (\*) are a request for a County funding contribution to a joint public project effort. Budget Approval Status: This request will be studied to determine its funding sources prior to proceeding. Project Approval Status: This is a new request which will be studied to determine its need and feasibility prior to proceeding. Project Status::

Fiscal Year 2007-2008



Project Nbr.

2006.231

2002.261

#### Purchase of Bus Stop Facilities: 2024-2025

Board Priority: A well-planned infrastructure system

CIP Category: Future Project/Master Planned Location: Countywide

Lead Department: Public Works/Transit

Purchase ten bus stop facilities.

Start/Completion Year: 2024 - 2025 Reference Plan: Transit CIP

Other Stakeholders:

Total Project Cost (est.): \$85,000 If Checked below:

X Full Funding has been identified for this project.

County Cost of Project: \$85,000 Board of Supervisors has approved funding of this project.

Source of Funds: State and Federal Transit funds

"x" indicates that the County cost of this project may be eligible for partially funding using of Public Facilities Fees.

\* Project titles indicated with an asterisk (\*) are a request for a County funding contribution to a joint public project effort. Budget Approval Status: This request will be studied to determine its funding sources prior to proceeding.

Project Approval Status: This is a new request to be considered by the Board of Supervisors.

Project Status:: This is a specific project implementation plan to a previously Board-approved master

plan. Board review of the specific plan, budget and funding is required prior to

proceeding.

Rebuild of Seven 40-Foot CNG Buses: 2013-2014

Board Priority: A well-planned infrastructure system

CIP Category: Future Project/Master Planned Location: Countywide

Lead Department: Public Works/Transit

Rebuild seven CNG buses.

Start/Completion Year: 2013 - 2014 Reference Plan: Transit CIP

Other Stakeholders:

Total Project Cost (est.): \$875,000 If Checked below:

Full Funding has been identified for this project.

County Cost of Project: \$875,000 Board of Supervisors has approved funding of this project.

Source of Funds: State and Federal Transit funds.

"x" indicates that the County cost of this project may be eligible for partially funding using of Public Facilities Fees.

\* Project titles indicated with an asterisk (\*) are a request for a County funding contribution to a joint public project effort. Budget Approval Status: This request will be studied to determine its funding sources prior to proceeding.

Project Approval Status: This is a new request which will be studied to determine its need and feasibility prior to

proceeding.

Fiscal Year 2007-2008



Project Nbr.

2006.226

#### Rebuild One 40-Foot CNG Bus: 2017-2018

Board Priority: A well-planned infrastructure system

CIP Category: Future Project/Master Planned Location: Countywide

Lead Department: Public Works/Transit

Rebuilt one 40-foot CNG transit bus.

Reference Plan: Transit CIP Start/Completion Year: 2017 - 2018 Other Stakeholders: If Checked below: Total Project Cost (est.): \$150,000 Full Funding has been identified for this project. \$150,000 County Cost of Project: Board of Supervisors has approved funding of this project. Source of Funds: State and Federal Transit Funds "x" indicates that the County cost of this project may be eligible for partially funding using of Public Facilities Fees. \* Project titles indicated with an asterisk (\*) are a request for a County funding contribution to a joint public project effort. Budget Approval Status: This request will be studied to determine its funding sources prior to proceeding. Project Approval Status: This is a new request to be considered by the Board of Supervisors. Project Status:: This is a specific project implementation plan to a previously Board-approved master plan. Board review of the specific plan, budget and funding is required prior to proceeding.

Rebuild One 40-Foot CNG Bus: 2020-2021

2006.227

Board Priority: A well-planned infrastructure system

CIP Category: Future Project/Master Planned Location: Countywide

Lead Department: Public Works/Transit

Rebuild one 40-foot CNG Transit bus.

Start/Completion Year: 2020 - 2021 Reference Plan: Transit CIP

Other Stakeholders:

Total Project Cost (est.): \$175,000 If Checked below:

Full Funding has been identified for this project.

County Cost of Project: \$175,000 Board of Supervisors has approved funding of this project.

Source of Funds: State and Federal Transit funds

Project Approval Status: This is a new request to be considered by the Board of Supervisors.

Project Status:: This is a specific project implementation plan to a previously Board-approved master

plan. Board review of the specific plan, budget and funding is required prior to

<sup>&</sup>quot;x" indicates that the County cost of this project may be eligible for partially funding using of Public Facilities Fees.

\* Project titles indicated with an asterisk (\*) are a request for a County funding contribution to a joint public project effort.

Budget Approval Status: This request will be studied to determine its funding sources prior to proceeding.

Fiscal Year 2007-2008



Project Nbr.

2006.229

2006.228

#### Replace Seven 40-Foot CNG Buses: 2021-2022

Board Priority: A well-planned infrastructure system

CIP Category: Future Project/Master Planned Location: Countywide

Lead Department: Public Works/Transit

Replace seven 40-Foot CNG buses.

Start/Completion Year: 2021 - 2022 Reference Plan: Transit CIP

Other Stakeholders:

Total Project Cost (est.): \$3,500,000 If Checked below:

Full Funding has been identified for this project.

County Cost of Project: \$3,500,000 Board of Supervisors has approved funding of this project.

Source of Funds: State and Federal Transit fundd.

"x" indicates that the County cost of this project may be eligible for partially funding using of Public Facilities Fees.

\* Project titles indicated with an asterisk (\*) are a request for a County funding contribution to a joint public project effort. Budget Approval Status: This request will be studied to determine its funding sources prior to proceeding.

Project Approval Status: This is a new request to be considered by the Board of Supervisors.

Project Status:: This is a specific project implementation plan to a previously Board-approved master

plan. Board review of the specific plan, budget and funding is required prior to

proceeding.

Replace Two 40 Foot CNG Buses: 2016-2017

Board Priority: A well-planned infrastructure system

CIP Category: Future Project/Master Planned Location: Countywide

Lead Department: Public Works/Transit

Replace two 40-foot CNG buses.

Start/Completion Year: 2016 - 2017 Reference Plan: Transit CIP

Other Stakeholders:

Total Project Cost (est.): \$800,000 If Checked below:

x Full Funding has been identified for this project.

County Cost of Project: \$800,000 Board of Supervisors has approved funding of this project.

Source of Funds: State and Federal Transit funds

"x" indicates that the County cost of this project may be eligible for partially funding using of Public Facilities Fees.

\* Project titles indicated with an asterisk (\*) are a request for a County funding contribution to a joint public project effort.

Budget Approval Status: This request will be studied to determine its funding sources prior to proceeding.

Project Approval Status: This is a new request to be considered by the Board of Supervisors.

Project Status:: This is a specific project implementation plan to a previously Board-approved master

plan. Board review of the specific plan, budget and funding is required prior to

Fiscal Year 2007-2008



Project Nbr. **2006.230** 

# Replace Two 40-Foot CNG Buses: 2024-2025

Board Priority: A well-planned infrastructure system

CIP Category: Future Project/Master Planned Location: Countywide

Lead Department: Public Works/Transit

Replace two 40-foot CNG buses.

Start/Completion Yea Other Stakeholders:	ar: 2024 - 2025	Reference Plan: Transit CIP		
Total Project Cost (es County Cost of Project Source of Funds:	,	If Checked below:  Full Funding has been identified for this project.  Board of Supervisors has approved funding of this project.  Sit funds		
<del></del>		e eligible for partially funding using of Public Facilities Fees. for a County funding contribution to a joint public project effort.		
Budget Approval Status: This request will be studied to determine its funding sources prior to proceeding.				
Project Approval Status:	This is a new request to be	e considered by the Board of Supervisors.		
Project Status::	This is a specific project implementation plan to a previously Board-approved master plan. Board review of the specific plan, budget and funding is required prior to proceeding.			

#### **New Bus Passenger Transfer Facility #2**

2002.272

Board Priority: A well-planned infrastructure system

CIP Category: Future Project/Pending Analysis Location: Countywide

Lead Department: Public Works/Transit

Acquire property, design and construct a new bus passenger transfer facility, possibly in conjunction with West County cities and/or Turlock.

Start/Completion Year: 2021 - 2022 Reference Plan:

Other Stakeholders:

Total Project Cost (est.): \$5,000,000 If Checked below:

County Cost of Project: \$5,000,000 Board of Supervisors has approved funding of this project.

Source of Funds: State and Federal Transit funds.

"x" indicates that the County cost of this project may be eligible for partially funding using of Public Facilities Fees.

"x" indicates that the County cost of this project may be eligible for partially funding using of Public Facilities Fees.

\* Project titles indicated with an asterisk (\*) are a request for a County funding contribution to a joint public project effort.

Budget Approval Status: This request will be studied to determine its funding sources prior to proceeding.

Project Approval Status: This is a new request which will be studied to determine its need and feasibility prior to

proceeding.

Fiscal Year 2007-2008



Project Nbr.

2002.260

#### Purchase of 40-Foot CNG Buses: 2008-2009

Board Priority: A well-planned infrastructure system

CIP Category: Future Project/Pending Analysis Location: Countywide

Lead Department: Public Works/Transit

Purchase of two CNG buses.

Start/Completion Year: 2008 - 2009 Reference Plan:

Other Stakeholders:

Total Project Cost (est.): \$400,000 If Checked below:

Full Funding has been identified for this project.

County Cost of Project: \$400,000 Board of Supervisors has approved funding of this project.

Source of Funds: State and Federal Transit funds.

"x" indicates that the County cost of this project may be eligible for partially funding using of Public Facilities Fees.

\* Project titles indicated with an asterisk (\*) are a request for a County funding contribution to a joint public project effort.

Budget Approval Status: This request will be studied to determine its funding sources prior to proceeding.

Project Approval Status: This is a new request which will be studied to determine its need and feasibility prior to

proceeding.

Project Status:: Current in the planning phase.

#### Shackelford/Robertson Road Sewer Lateral Connection Program\*

2006.133

Board Priority: A well-planned infrastructure system

CIP Category: Approved/Funded Location: West Modesto

Lead Department: Redevelopment Agency

Financial assistance to property owners for relevant fee charges and construction costs associated with individual sewer laterals to a municipal sewer collection system.

Start/Completion Year: 2006 - 2020 Reference Plan: Consolidated Plan adopted 2002

Other Stakeholders: Public Works, Env. Resources, Property Owners and City of Modesto

Total Project Cost (est.): \$4,200,000 If Checked below:

χ Full Funding has been identified for this project.

County Cost of Project: \$0 Board of Supervisors has approved funding of this project.

Source of Funds: RDA, CDBG and/or HOME budgets (ongoing until project completion)

"x" indicates that the County cost of this project may be eligible for partially funding using of Public Facilities Fees.

\* Project titles indicated with an asterisk (\*) are a request for a County funding contribution to a joint public project effort.

Budget Approval Status: Project budget has been reviewed and approved by the Board of Supervisors.

Project Approval Status: Project concept has been reviewed and approved by the Board of Supervisors.

Project Status:: Project is currently underway.

# **Stanislaus County**





# Efficient delivery of public services

# **COUNTY DEPARTMENTS**

Assessor
Auditor-Controller
Chief Executive Office
Clerk of the Board
Clerk Recorder
County Counsel
General Services Agency
Strategic Business Technology
Treasurer-Tax Collector



#### **EFFICIENT DELIVERY OF PUBLIC SERVICES**

#### Introduction

The public expects government to be responsive to their needs and to conduct business efficiently. County departments provide services to a diverse customer base. To serve our customers effectively, we must understand what is important to our customers and how to improve our service. Customer feedback encourages County departments to remain focused on continuously improving how we serve our customers. Conducting business via the web is a convenient method for many of our residents. Providing services electronically recognizes this increasing trend and enhances the methods used to serve the public. Improving the efficiency of our core services allows staff to increase their focus on streamlining services and enhancing quality. Electronic services and more efficient processes mean customers spend less time conducting business with us.

The Assessor is responsible for preparing an annual assessment roll for property tax revenues using fair, accurate and timely property valuations. The Auditor-Controller safeguards the County's resources and ensures its financial integrity through fiscal monitoring and reporting. The Board of Supervisors provides governing, administrative and legislative direction to County departments and determines the overall policies for Stanislaus County government. The Clerk of the Board maintains accurate County legislative records and provides customer access to those records. The Chief Executive Office provides overall management of County government including the management of County resources, long-range financial planning, and facilities and organizational planning. The C.A.R.E. Unit, a division of the Chief Executive Office, is responsible for organizational development including implementation of Board of Supervisors priorities, goals and measures, and supports employee learning to enhance skills and knowledge. The Risk Management Division of the Chief Executive Office manages the health, safety and well being of Stanislaus County employees through administration of Employee Benefits, Liability Claims/Insurance, Disabilities Management (workers' compensation), and Safety. The Clerk-Recorder processes all documents and records related to marriage licenses, certified copies of vital statistics, document filings and recording of real property; processes passports; and conducts civil wedding ceremonies. The Clerk-Recorder is also responsible for conducting elections and ensuring citizens have the opportunity to exercise their right to vote. County Counsel serves as the principle legal counsel for the Board of Supervisors and provides legal advice to all County offices, departments and commissions. The General Services Agency supports County departments through purchasing services for goods, contracts, leased property and equipment; through printing, bulk store, delivery, mailroom and messenger services; through maintenance and operation of all building systems and equipment; and through maintenance services for County vehicles. Strategic Business Technology support the technology and web-based needs of County departments by providing help desk and desktop support services, email services, technology security and County website services. The Treasurer-Tax Collector collects secured and unsecured property taxes, as well as other revenue, and issues various licenses including business licenses.

The following section lists those Capital Improvement Plan projects that support the Board of Supervisors' priority of "Efficient delivery of public services" based on the lead department assigned to each project. A summary of the projects by department is followed by a detailed listing of the individual project information, provided in implementation category order.

Specific information for any project may be located by referencing the indices provided in the back of this document.

Pictures from top to bottom: Tenth Street Place, Paradise Medical Office, Clerk-Recorder Elections Warehouse, and Health Services Agency Building 4.



# Efficient delivery of public services

**Estimated Project Cost** 

			<u>Estimate</u>	d Project Cost
-		Nbr. Projects	Total Cost	County Cost
Chief Exec	cutive Office/Capital Projects			
Pending Im	plementation			
2006.234	34 Build-Out of District Attorney Expansion Space at 12th Street		\$550,000	\$550,000
Future Proj	ect/Master Planned			
2001.016	Waterford Partnership City-County Facility		\$8,000,000	\$2,600,000
Future Proj	ect/Pending Analysis			
2006.005	Relocation of Services From County Center II		\$20,000,000	\$20,000,000
2006.126	2006.126 Underground Utilities at 12th Street Office/Parking Garage		\$750,000	\$750,000
Total - C	hief Executive Office/Capital Projects	4	\$29,300,000	\$23,900,000
Chief Exec	cutive Office/Public Information			
Future Proj	ect/Master Planned			
2007.001	Electronic Document Management Implementation		\$500,000	\$500,000
2007.002	Information Technology Business Continuity		\$650,000	\$650,000
Total - C	hief Executive Office/Public Information	2	\$1,150,000	\$1,150,000
Clerk-Rec	<u>order</u>			
Future Proj	ect/Pending Analysis			
2002.108	Elections Warehouse/Office Improvements		\$1,000,000	\$1,000,000
2007.005	Clerk-Recorder/Elections Office Expansion		\$12,000,000	\$9,000,000
Total - C	lerk-Recorder	2	\$13,000,000	\$10,000,000
General Se	ervices Agency			
Future Proj	ect/Pending Analysis			
2007.008	Centralize General Service Agency Office Location	S	\$400,000	\$400,000
2007.010	Additional County Storage Facilities		\$250,000	\$250,000
Total - G	eneral Services Agency	2	\$650,000	\$650,000
General Se	ervices/Building Maintenance			
Future Proj	ect/Master Planned			
2006.216	Building Maintenance Deferred Maintenance Sched	dule 2008	\$500,000	\$500,000
2006.217	Building Maintenance Deferred Maintenance Sched	dule 2009	\$1,000,000	\$1,000,000

TOTAL All	Capital Improvement Plan Projects	304	\$1,468,582,617	\$1,048,681,995
TOTAL - Eff	icient delivery of public services Priority	27	\$63,379,106	\$48,680,340
Total - St	rategic Business Technologies	1	\$1,500,000	\$1,500,000
2007.021	Voice-Over-IP Implementation		\$1,500,000	\$1,500,000
Approved/F	unded			
Strategic F	Business Technologies			
Total - Pu	ublic Works/Transit	6	\$7,120,000	\$821,234
2007.048	Rebuild Two CNG Buses		\$400,000	\$46,000
2007.047	Purchase of Three 40-Foot Buses		\$1,500,000	\$175,000
2007.046	Multi-Modal Transfer Facility		\$4,000,000	\$460,000
2007.045	Turlock Transfer Facility		\$1,000,000	\$115,000
2007.044	Patterson Transfer Facility		\$200,000	\$22,940
Future Proj	ect/Pending Analysis			
2007.043	Purchase of Bus Stop Facilities		\$20,000	\$2,294
Approved/F	unded			
	rks/Transit			
	_	.0	ψ10,000,100	ψ10,033,100
Total - C	eneral Services/Building Maintenance	10	\$10,659,106	\$10,659,106
2007.063	Building Maintenance Deferred Maintenance Scher		\$1,266,770	\$1,266,770
2006.224	Building Maintenance Deferred Maintenance School		\$1,229,874	\$1,229,874
2006.222	Building Maintenance Deferred Maintenance Scher		\$1,194,052	\$1,194,052
2006.221	Building Maintenance Deferred Maintenance Scher Building Maintenance Deferred Maintenance Scher		\$1,125,509 \$1,159,274	\$1,125,509 \$1,159,274
2006.220 2006.221	Building Maintenance Deferred Maintenance Schedule 2012		\$1,092,727	\$1,092,727 \$1,135,500
2006.219	Building Maintenance Deferred Maintenance Scher		\$1,060,900	\$1,060,900
2006.218	Building Maintenance Deferred Maintenance Sche		\$1,030,000	\$1,030,000

Fiscal Year 2007-2008



Project Nbr.

# **Build-Out of District Attorney Expansion Space at 12th Street**

2006.234

Board Priority: Efficient delivery of public services

CIP Category: Pending Implementation Location: Modesto

Lead Department: Chief Executive Office/Capital Projects

Design and construct expansion space for the District Attorney office at the 5th floor of the 12th Street Office Building at 832 12th Street, Modesto. This space was planned for DA expansion within

unimproved floor area on the 5th floor.

Start/Completion Year: 2007 - 2009 Reference Plan:

Other Stakeholders: District Attorney

Total Project Cost (est.): \$550,000 If Checked below:

Full Funding has been identified for this project.

County Cost of Project: \$550,000 Board of Supervisors has approved funding of this project.

Source of Funds: Possible Public Facilities Fees; TBD

x" indicates that the County cost of this project may be eligible for partially funding using of Public Facilities Fees.
 Project titles indicated with an asterisk (\*) are a request for a County funding contribution to a joint public project effort.
 Budget Approval Status: This request will be studied to determine its funding sources prior to proceeding.

Project Approval Status: This is a new request to be considered by the Board of Supervisors.

Project Status:: This is a specific project implementation plan to a previously Board-approved master

plan. Board review of the specific plan, budget and funding is required prior to

proceeding.

#### **Waterford Partnership City-County Facility**

2001.016

Board Priority: Efficient delivery of public services

CIP Category: Future Project/Master Planned Location: Waterford

Lead Department: Chief Executive Office/Capital Projects

City-County facility to house a new Library and de-centralized Sheriff's East County Substation, Community Room and City of Waterford facilities in approx. 24,000 sq. ft. at a new site. Implements a portion of Project 2007.019.

Start/Completion Year: 2007 - 2010 Reference Plan: Waterford City-County Facility Program

Other Stakeholders: Sheriff, Library, City of Waterford

Total Project Cost (est.): \$8,000,000 If Checked below:

Full Funding has been identified for this project.

County Cost of Project: \$2,600,000 Board of Supervisors has approved funding of this project.

Source of Funds: Tobacco Settlement funds; County would incur debt and would make annual

debt payment for a portion of this cost. \$300,000 has been dedicated for this

**x** "x" indicates that the County cost of this project may be eligible for partially funding using of Public Facilities Fees.

\* Project titles indicated with an asterisk (\*) are a request for a County funding contribution to a joint public project effort. Budget Approval Status: This request will be studied to determine its funding sources prior to proceeding.

Project Approval Status: Project concept has been reviewed and approved by the Board of Supervisors.

Fiscal Year 2007-2008



Project Nbr. **2006.005** 

# Relocation of Services From County Center II

Board Priority: Efficient delivery of public services

CIP Category: Future Project/Pending Analysis Location: Modesto

Lead Department: Chief Executive Office/Capital Projects

Design, construct new facilities for relocation of Public Health; HSA Administration, Finance, HR and Billing (CBO); Behavioral Health & Recovery Services Administration and Central Services to vacate

County Center II.

Start/Completion Year: 2010 - 2015 Reference Plan: Health Services Agency Master Plan

Other Stakeholders:

Total Project Cost (est.): \$20,000,000 If Checked below:

Full Funding has been identified for this project.

County Cost of Project: \$20,000,000 Board of Supervisors has approved funding of this project.

Source of Funds: To be determined

x "x" indicates that the County cost of this project may be eligible for partially funding using of Public Facilities Fees.

\* Project titles indicated with an asterisk (\*) are a request for a County funding contribution to a joint public project effort.

Budget Approval Status: This is a new request to be considered by the Board of Supervisors.

Project Approval Status: This is a new request to be considered by the Board of Supervisors.

Project Status:: Project plan currently being developed and pending approval by Board.

#### **Underground Utilities at 12th Street Office/Parking Garage**

2006.126

Board Priority: Efficient delivery of public services

CIP Category: Future Project/Pending Analysis Location: Modesto

Lead Department: Chief Executive Office/Capital Projects

Underground existing overhead utilities along alley between 12th and 13th Street, H and I Streets in

Modesto adjacent to the 12t Street Office Building and Parking Garage.

Start/Completion Year: 2009 - 2012 Reference Plan:

Other Stakeholders:

Total Project Cost (est.): \$750,000 If Checked below:

Full Funding has been identified for this project.

County Cost of Project: \$750,000 Board of Supervisors has approved funding of this project.

Source of Funds: To be determined

"x" indicates that the County cost of this project may be eligible for partially funding using of Public Facilities Fees.

\* Project titles indicated with an asterisk (\*) are a request for a County funding contribution to a joint public project effort.

Budget Approval Status: This request will be studied to determine its funding sources prior to proceeding.

Project Approval Status: This is a new request to be considered by the Board of Supervisors.

Fiscal Year 2007-2008



Project Nbr.

#### **Electronic Document Management Implementation**

2007.001

Board Priority: Efficient delivery of public services

CIP Category: Future Project/Master Planned Location: Countywide

Lead Department: Chief Executive Office/Public Information

Implement a core County-wide Electronic Document Management system to be deployed to streamline paper-based business activity and to automate business functions online, while reducing the storage space needs of County departments.

Start/Completion Year: 2008 - 2010 Reference Plan:

Other Stakeholders: General Services Agency; Strategic Business Technology

Total Project Cost (est.): \$500,000 If Checked below:

Full Funding has been identified for this project.

County Cost of Project: \$500,000 Board of Supervisors has approved funding of this project.

Source of Funds: County General Funds

Budget Approval Status: This is a new request to be considered by the Board of Supervisors.

Project Approval Status: This is a new request which will be studied to determine its need and feasibility prior to

proceeding.

Project Status:: Current in the planning phase.

# Information Technology Business Continuity

2007.002

Board Priority: Efficient delivery of public services

CIP Category: Future Project/Master Planned Location: Countywide

Lead Department: Chief Executive Office/Public Information

Develop a County-wide IT Business Continuity Plan; implement specific IT infrastructure improvements necessary to create a robust environment to support IT operations that can survive

disruption at any critical location.

Start/Completion Year: 2008 - 2010 Reference Plan:

Other Stakeholders: Strategic Business Technology; Community Services Agency

Total Project Cost (est.): \$650,000 If Checked below:

Full Funding has been identified for this project.

County Cost of Project: \$650,000 Board of Supervisors has approved funding of this project.

Source of Funds: County General Funds

This request will be studied to determine its runding sources prior to proceeding.

Project Approval Status: This is a new request which will be studied to determine its need and feasibility prior to

proceeding.

<sup>&</sup>quot;x" indicates that the County cost of this project may be eligible for partially funding using of Public Facilities Fees.

<sup>\*</sup> Project titles indicated with an asterisk (\*) are a request for a County funding contribution to a joint public project effort.

<sup>&</sup>quot;x" indicates that the County cost of this project may be eligible for partially funding using of Public Facilities Fees.

<sup>\*</sup> Project titles indicated with an asterisk (\*) are a request for a County funding contribution to a joint public project effort. Budget Approval Status: This request will be studied to determine its funding sources prior to proceeding.

Fiscal Year 2007-2008



Project Nbr.

2007.005

# Clerk-Recorder/Elections Office Expansion

Board Priority: Efficient delivery of public services

CIP Category: Future Project/Pending Analysis Location: Modesto

Lead Department: Clerk-Recorder

Expand and update the Clerk-Recorder and Elections offices and storage facilities to meet growing operational needs, evolving standards and functions mandated by State and Federal law.

Start/Completion Year: 2008 - 2010 Reference Plan: Other Stakeholders:

Total Project Cost (est.): \$12,000,000 If Checked below:

Full Funding has been identified for this project.

County Cost of Project: \$9,000,000 Board of Supervisors has approved funding of this project.

Source of Funds: Clerk-Recorder Modernization Funds (\$3,000,000); \$6,000,000 TBD

x" indicates that the County cost of this project may be eligible for partially funding using of Public Facilities Fees.
 Project titles indicated with an asterisk (\*) are a request for a County funding contribution to a joint public project effort.
 Budget Approval Status: This request will be studied to determine its funding sources prior to proceeding.

Project Approval Status: This is a new request to be considered by the Board of Supervisors.

Project Status:: Current in the planning phase.

#### **Elections Warehouse/Office Improvements**

2002.108

Board Priority: Efficient delivery of public services

CIP Category: Future Project/Pending Analysis Location: Modesto

Lead Department: Clerk-Recorder

Update security, insulation and efficiency of Elections warehouse operations.

Start/Completion Year: 2008 - 2012 Reference Plan:

Other Stakeholders: Elections Division

Total Project Cost (est.): \$1,000,000 If Checked below:

Full Funding has been identified for this project.

County Cost of Project: \$1,000,000 Board of Supervisors has approved funding of this project.

Source of Funds: TBD

x "x" indicates that the County cost of this project may be eligible for partially funding using of Public Facilities Fees.

\* Project titles indicated with an asterisk (\*) are a request for a County funding contribution to a joint public project effort. Budget Approval Status: This request will be studied to determine its funding sources prior to proceeding.

Project Approval Status: This is a new request which will be studied to determine its need and feasibility prior to

proceeding.

Fiscal Year 2007-2008



Project Nbr. **2007.010** 

#### **Additional County Storage Facilities**

Board Priority: Efficient delivery of public services

CIP Category: Future Project/Pending Analysis Location: Countywide

Lead Department: General Services Agency

Build additional storage facilities wth a staff office to accommodate the increasing need for records retention and other storage demands.

2010 - 2010 Reference Plan: Start/Completion Year: Other Stakeholders: If Checked below: Total Project Cost (est.): \$250,000 Full Funding has been identified for this project. County Cost of Project: \$250,000 Board of Supervisors has approved funding of this project. Source of Funds: County General Funds "x" indicates that the County cost of this project may be eligible for partially funding using of Public Facilities Fees. \* Project titles indicated with an asterisk (\*) are a request for a County funding contribution to a joint public project effort. Budget Approval Status: This request will be studied to determine its funding sources prior to proceeding. Project Approval Status: This is a new request to be considered by the Board of Supervisors. Project Status:: Current in the planning phase.

# Centralize General Service Agency Office Locations

2007.008

Board Priority: Efficient delivery of public services

CIP Category: Future Project/Pending Analysis Location: Countywide

Lead Department: General Services Agency

Consolidate office locations from 1018 Scenic Drive, 1010 10th Street, County Center III and East Hackett Road to improve efficiency of the organization and improve communication.

Start/Completion Year: 2010 - 2010 Reference Plan:

Other Stakeholders:

Total Project Cost (est.): \$400,000 Full Funding has been identified for this project.

County Cost of Project: \$400,000 Board of Supervisors has approved funding of this project.

Source of Funds:

"x" indicates that the County cost of this project may be eligible for partially funding using of Public Facilities Fees.

\* Project titles indicated with an asterisk (\*) are a request for a County funding contribution to a joint public project effort.

Budget Approval Status: This request will be studied to determine its funding sources prior to proceeding.

Project Approval Status: This is a new request to be considered by the Board of Supervisors.

Fiscal Year 2007-2008



Project Nbr.

# **Building Maintenance Deferred Maintenance Schedule 2008**

2006.216

Board Priority: Efficient delivery of public services

CIP Category: Future Project/Master Planned Location: Countywide

Lead Department: General Services/Building Maintenance

Annual contribution toward deferred maintenance projects prioritized in Appendix A, Deferred Maintenance Project list.

Reference Plan: Start/Completion Year: 2007 - 2008 Other Stakeholders: If Checked below: Total Project Cost (est.): \$500,000 Full Funding has been identified for this project. County Cost of Project: \$500,000 Board of Supervisors has approved funding of this project. Source of Funds: "x" indicates that the County cost of this project may be eligible for partially funding using of Public Facilities Fees. \* Project titles indicated with an asterisk (\*) are a request for a County funding contribution to a joint public project effort. Budget Approval Status: This request will be studied to determine its funding sources prior to proceeding. **Project Approval Status:** This is a new request to be considered by the Board of Supervisors. This is a specific project implementation plan to a previously Board-approved master Project Status:: plan. Board review of the specific plan, budget and funding is required prior to proceeding.

#### **Building Maintenance Deferred Maintenance Schedule 2009**

2006.217

Board Priority: Efficient delivery of public services

CIP Category: Future Project/Master Planned Location: Countywide

Lead Department: General Services/Building Maintenance

Annual contribution toward deferred maintenance projects prioritized in Appendix A, Deferred Maintenance Project list.

Start/Completion Year: 2008 - 2009 Reference Plan:

Other Stakeholders:

Total Project Cost (est.): \$1,000,000 If Checked below:

County Cost of Project: \$1,000,000 Board of Supervisors has approved funding of this project.

Source of Funds:

Project Approval Status: This is a new request to be considered by the Board of Supervisors.

Project Status:: This is a specific project implementation plan to a previously Board-approved master

plan. Board review of the specific plan, budget and funding is required prior to

proceeding.

<sup>&</sup>quot;x" indicates that the County cost of this project may be eligible for partially funding using of Public Facilities Fees.

<sup>\*</sup> Project titles indicated with an asterisk (\*) are a request for a County funding contribution to a joint public project effort.

Budget Approval Status: This request will be studied to determine its funding sources prior to proceeding.

Fiscal Year 2007-2008



Project Nbr.

#### **Building Maintenance Deferred Maintenance Schedule 2010**

2006.218

Board Priority: Efficient delivery of public services

CIP Category: Future Project/Master Planned Location: Countywide

Lead Department: General Services/Building Maintenance

Annual contribution toward deferred maintenance projects prioritized in Appendix A, Deferred Maintenance Project list.

Reference Plan: Start/Completion Year: 2009 - 2010 Other Stakeholders: If Checked below: Total Project Cost (est.): \$1,030,000 Full Funding has been identified for this project. County Cost of Project: \$1,030,000 Board of Supervisors has approved funding of this project. Source of Funds: "x" indicates that the County cost of this project may be eligible for partially funding using of Public Facilities Fees. \* Project titles indicated with an asterisk (\*) are a request for a County funding contribution to a joint public project effort. Budget Approval Status: This request will be studied to determine its funding sources prior to proceeding. **Project Approval Status:** This is a new request to be considered by the Board of Supervisors. This is a specific project implementation plan to a previously Board-approved master Project Status:: plan. Board review of the specific plan, budget and funding is required prior to proceeding.

#### **Building Maintenance Deferred Maintenance Schedule 2011**

2006.219

Board Priority: Efficient delivery of public services

CIP Category: Future Project/Master Planned Location: Countywide

Lead Department: General Services/Building Maintenance

Annual contribution toward deferred maintenance projects prioritized in Appendix A, Deferred Maintenance Project list.

Start/Completion Year: 2010 - 2011 Reference Plan:

Other Stakeholders:

Total Project Cost (est.): \$1,060,900 Full Funding has been identified for this project.

County Cost of Project: \$1,060,900 Board of Supervisors has approved funding of this project.

Source of Funds:

Project Approval Status: This is a new request to be considered by the Board of Supervisors.

Project Status:: This is a specific project implementation plan to a previously Board-approved master

plan. Board review of the specific plan, budget and funding is required prior to

proceeding.

\_\_ "x" indicates that the County cost of this project may be eligible for partially funding using of Public Facilities Fees.

<sup>\*</sup> Project titles indicated with an asterisk (\*) are a request for a County funding contribution to a joint public project effort.

Budget Approval Status: This request will be studied to determine its funding sources prior to proceeding.

Fiscal Year 2007-2008



Project Nbr.

# **Building Maintenance Deferred Maintenance Schedule 2012**

2006.220

Board Priority: Efficient delivery of public services

CIP Category: Future Project/Master Planned Location: Countywide

Lead Department: General Services/Building Maintenance

Annual contribution toward deferred maintenance projects prioritized in Appendix A, Deferred Maintenance Project list.

Reference Plan: Start/Completion Year: 2011 - 2012 Other Stakeholders: If Checked below: Total Project Cost (est.): \$1,092,727 Full Funding has been identified for this project. County Cost of Project: \$1,092,727 Board of Supervisors has approved funding of this project. Source of Funds: "x" indicates that the County cost of this project may be eligible for partially funding using of Public Facilities Fees. \* Project titles indicated with an asterisk (\*) are a request for a County funding contribution to a joint public project effort. Budget Approval Status: This request will be studied to determine its funding sources prior to proceeding. **Project Approval Status:** This is a new request to be considered by the Board of Supervisors. Project Status:: This is a specific project implementation plan to a previously Board-approved master plan. Board review of the specific plan, budget and funding is required prior to proceeding.

#### **Building Maintenance Deferred Maintenance Schedule 2013**

2006.221

Board Priority: Efficient delivery of public services

CIP Category: Future Project/Master Planned Location: Countywide

Lead Department: General Services/Building Maintenance

Annual contribution toward deferred maintenance projects prioritized in Appendix A, Deferred Maintenance Project list.

Start/Completion Year:
Other Stakeholders:

Total Project Cost (est.):
County Cost of Project:

Source of Funds:

PReference Plan:

Reference Plan:

If Checked below:
Full Funding has been identified for this project.
Board of Supervisors has approved funding of this project.

Project Approval Status: This is a new request to be considered by the Board of Supervisors.

<sup>&</sup>quot;x" indicates that the County cost of this project may be eligible for partially funding using of Public Facilities Fees.

<sup>\*</sup> Project titles indicated with an asterisk (\*) are a request for a County funding contribution to a joint public project effort.

Budget Approval Status: This request will be studied to determine its funding sources prior to proceeding.

Fiscal Year 2007-2008



Project Nbr.

# **Building Maintenance Deferred Maintenance Schedule 2014**

2006.222

Board Priority: Efficient delivery of public services

CIP Category: Future Project/Master Planned Location: Countywide

Lead Department: General Services/Building Maintenance

Annual contribution toward deferred maintenance projects prioritized in Appendix A, Deferred

Maintenance Project list.

Start/Completion Year: 2013 - 2014 Reference Plan:

Other Stakeholders:

Total Project Cost (est.): \$1,159,274 | If Checked below:
Full Funding has been identified for this project.
Board of Supervisors has approved funding of this project.
Source of Funds:

"x" indicates that the County cost of this project may be eligible for partially funding using of Public Facilities Fees.

\* Project titles indicated with an asterisk (\*) are a request for a County funding contribution to a joint public project effort.

Budget Approval Status: This request will be studied to determine its funding sources prior to proceeding.

Project Approval Status: This is a new request to be considered by the Board of Supervisors.

Project Status:: Current in the planning phase.

#### **Building Maintenance Deferred Maintenance Schedule 2015**

2006.223

Board Priority: Efficient delivery of public services

CIP Category: Future Project/Master Planned Location: Countywide

Lead Department: General Services/Building Maintenance

Annual contribution toward deferred maintenance projects prioritized in Appendix A, Deferred

Maintenance Project list.

Start/Completion Year: 2014 - 2015 Reference Plan:

Other Stakeholders:

Total Project Cost (est.): \$1,194,052 If Checked below:

Full Funding has been identified for this project.

County Cost of Project: \$1,194,052 Board of Supervisors has approved funding of this project.

Source of Funds:

Project Approval Status: This is a new request to be considered by the Board of Supervisors.

<sup>&</sup>quot;x" indicates that the County cost of this project may be eligible for partially funding using of Public Facilities Fees.

<sup>\*</sup> Project titles indicated with an asterisk (\*) are a request for a County funding contribution to a joint public project effort.

Budget Approval Status: This request will be studied to determine its funding sources prior to proceeding.

Fiscal Year 2007-2008

Source of Funds:



Project Nbr.

# **Building Maintenance Deferred Maintenance Schedule 2016**

2006.224

Board Priority: Efficient delivery of public services

CIP Category: Future Project/Master Planned Location: Countywide

Lead Department: General Services/Building Maintenance

Annual contribution toward deferred maintenance projects prioritized in Appendix A, Deferred Maintenance Project list.

Start/Completion Year: 2015 - 2016 Reference Plan:

Other Stakeholders:

Total Project Cost (est.): \$1,229,874 County Cost of Project: \$1,229,874 Full Funding has been identified for this project. Board of Supervisors has approved funding of this project.

"x" indicates that the County cost of this project may be eligible for partially funding using of Public Facilities Fees.

\* Project titles indicated with an asterisk (\*) are a request for a County funding contribution to a joint public project effort.

Budget Approval Status: This request will be studied to determine its funding sources prior to proceeding.

Project Approval Status: This is a new request to be considered by the Board of Supervisors.

Project Status:: Current in the planning phase.

#### **Building Maintenance Deferred Maintenance Schedule 2017**

2007.063

Board Priority: Efficient delivery of public services

CIP Category: Future Project/Master Planned Location: Countywide

Lead Department: General Services/Building Maintenance

Annual contribution toward deferred maintenance projects prioritized in Appendix A, Deferred

Maintenance Project list.

Start/Completion Year: 2017 - 2018 Reference Plan: Deferred Maintenance Schedule

Other Stakeholders:

Total Project Cost (est.): \$1,266,770 If Checked below:

Full Funding has been identified for this project.

County Cost of Project: \$1,266,770 Board of Supervisors has approved funding of this project.

Source of Funds:

Project Approval Status: This is a new request to be considered by the Board of Supervisors.

\_\_ "x" indicates that the County cost of this project may be eligible for partially funding using of Public Facilities Fees.

<sup>\*</sup> Project titles indicated with an asterisk (\*) are a request for a County funding contribution to a joint public project effort.

Budget Approval Status: This request will be studied to determine its funding sources prior to proceeding.

Fiscal Year 2007-2008



Project Nbr.

**2007.043** 07-110

#### **Purchase of Bus Stop Facilities**

Board Priority: Efficient delivery of public services

CIP Category: Approved/Funded Location: Various

Lead Department: Public Works/Transit

Purchase of bus stop facilities.

Start/Completion Yea Other Stakeholders:	ar: 2007 - 2008	Reference Plan:
Total Project Cost (es		If Checked below:  Full Funding has been identified for this project.  Board of Supervisors has approved funding of this project.
Source of Funds:	Federal grant/local transp	ortation funds (LTF) for local match
		eligible for partially funding using of Public Facilities Fees. r a County funding contribution to a joint public project effort.
		o determine its funding sources prior to proceeding.
Project Approval Status:	This is a new request to be o	considered by the Board of Supervisors.
Project Status::	Current in the planning phas	e.

#### **Multi-Modal Transfer Facility**

**2007.046** 07-113

Board Priority: Efficient delivery of public services

CIP Category: Future Project/Pending Analysis Location: Countywide

Lead Department: Public Works/Transit

Construction of a multiple model transit transfer facility

Start/Completion Year:
Other Stakeholders:

Regional transit services and patrons

Total Project Cost (est.):

County Cost of Project:

\$4,000,000

\$4,000,000

Full Funding has been identified for this project.

Board of Supervisors has approved funding of this project.

Source of Funds: Federal Grant/Local Transportation Funds (LTF) for local match.

Project Approval Status: This is a new request to be considered by the Board of Supervisors.

<sup>&</sup>quot;x" indicates that the County cost of this project may be eligible for partially funding using of Public Facilities Fees.

\* Project titles indicated with an asterisk (\*) are a request for a County funding contribution to a joint public project effort.

Budget Approval Status: This request will be studied to determine its funding sources prior to proceeding.

Fiscal Year 2007-2008



Project Nbr.

2007.044

07-111

#### **Patterson Transfer Facility**

Board Priority: Efficient delivery of public services

CIP Category: Future Project/Pending Analysis Location: Patterson

Lead Department: Public Works/Transit

Construction of a Transit transfer facility in the Patterson area.

Start/Completion Year: 2008 - 2009 Reference Plan:

Other Stakeholders: West County residents

Total Project Cost (est.): \$200,000 If Checked below:

Full Funding has been identified for this project.

County Cost of Project: \$22,940 Board of Supervisors has approved funding of this project.

Source of Funds: Federal Grant/ Local Transportation Funds (LTF) for local match

"x" indicates that the County cost of this project may be eligible for partially funding using of Public Facilities Fees.

\* Project titles indicated with an asterisk (\*) are a request for a County funding contribution to a joint public project effort. Budget Approval Status: This request will be studied to determine its funding sources prior to proceeding.

Project Approval Status: This is a new request to be considered by the Board of Supervisors.

Project Status:: Current in the planning phase.

#### **Purchase of Three 40-Foot Buses**

**2007.047** 07-114

Efficient delivery of public services

CIP Category: Future Project/Pending Analysis Location: Countywide

Lead Department: Public Works/Transit

Purchase of three 40 foot Compressed Natural Gas powered buses.

Start/Completion Year: 2020 - 2021 Reference Plan:

Other Stakeholders:

**Board Priority:** 

Total Project Cost (est.): \$1,500,000 If Checked below:

Full Funding has been identified for this project.

County Cost of Project: \$175,000 Board of Supervisors has approved funding of this project.

Source of Funds: Federal Grant/Local Transportation Funds (LTF) for local match.

"x" indicates that the County cost of this project may be eligible for partially funding using of Public Facilities Fees.

\* Project titles indicated with an asterisk (\*) are a request for a County funding contribution to a joint public project effort.

Budget Approval Status: This request will be studied to determine its funding sources prior to proceeding.

Project Approval Status: This is a new request to be considered by the Board of Supervisors.

Fiscal Year 2007-2008



Project Nbr.

**2007.048** 07-115

#### **Rebuild Two CNG Buses**

Board Priority: Efficient delivery of public services

CIP Category: Future Project/Pending Analysis Location: Countywide

Lead Department: Public Works/Transit

Rebuild two 40 foot Compressed Natural Gas powered buses

Start/Completion Year Other Stakeholders:	ar: 2020 - 2021	Reference Plan:
Total Project Cost (ex County Cost of Proje Source of Funds:	ct: \$46,000	If Checked below:  Full Funding has been identified for this project.  Board of Supervisors has approved funding of this project.  sportation Funds (LTF) for local match.
_	th an asterisk (*) are a request fo	eligible for partially funding using of Public Facilities Fees.  r a County funding contribution to a joint public project effort.  to determine its funding sources prior to proceeding.
Project Approval Status:	This is a new request to be o	considered by the Board of Supervisors.
Project Status::	Current in the planning phas	e.

Turlock Transfer Facility

**2007.045** 07-112

Board Priority: Efficient delivery of public services

CIP Category: Future Project/Pending Analysis Location: Turlock

Lead Department: Public Works/Transit

Partner with the City of Turlock to partially fund construction of a transit transfer facility in Turlock.

Start/Completion Year: 2009 - 2010 Reference Plan:

Other Stakeholders: City of Turlock and South County residents

Total Project Cost (est.): \$1,000,000 If Checked below:

Full Funding has been identified for this project.

County Cost of Project: \$115,000 Board of Supervisors has approved funding of this project.

Source of Funds: Federal Grant/Local Transportation Funds (LTF) for local match.

Project Approval Status: This is a new request to be considered by the Board of Supervisors.

<sup>&</sup>quot;x" indicates that the County cost of this project may be eligible for partially funding using of Public Facilities Fees.

<sup>\*</sup> Project titles indicated with an asterisk (\*) are a request for a County funding contribution to a joint public project effort.

Budget Approval Status: This request will be studied to determine its funding sources prior to proceeding.

**Board Priority:** 

### **Final Capital Improvement Plan**

Fiscal Year 2007-2008



Project Nbr. **2007.021** 

## Voice-Over-IP Implementation

Efficient delivery of public services

CIP Category: Approved/Funded Location: Countywide

Lead Department: Strategic Business Technologies

Replace existing legacy telephone systems with a modern, reliable Voice-Over-Internet Protocol

phone network, leveraging our existing data network infrastructures.

Start/Completion Year: 2006 - 2011 Reference Plan:

Other Stakeholders: All County departments

Total Project Cost (est.): \$1,500,000 If Checked below:

Full Funding has been identified for this project.

County Cost of Project: \$1,500,000 Board of Supervisors has approved funding of this project.

Source of Funds: County General Funds

"x" indicates that the County cost of this project may be eligible for partially funding using of Public Facilities Fees.

\* Project titles indicated with an asterisk (\*) are a request for a County funding contribution to a joint public project effort.

Budget Approval Status: This request will be studied to determine its funding sources prior to proceeding.

Project Approval Status: This is a new request to be considered by the Board of Supervisors.

# **Stanislaus County**





Lead Department Location of Project CIP Number Eligible for Public Facilities Fees

# **Project Index By Lead Department**

Stanislaus County Capital Improvement Plan Project List -- Fiscal Year 2007-2008

Project Location	n / CIP Project Number / Project Title	CIP Category	Page Nbr.
Animal Serv			
2002.013	Animal Services Facilities Plan Implementation	В	41
Area Agenc	v on Aging		
2003.017	Mancini Hall Addition	D	55
Pohovioral	Health & Recovery Services	_	
2002.017	Stanislaus Recovery Center Kitchen	D	57
2002.017	Behavioral Health and Recovery Services New Administrative Office	D	55
2002.023	Behavioral Health and Recovery Services Warehouse/Offices	D	56
2002.024	Old Hospital Building Demolition at Stanislaus Recovery Center	D	56
OL's CEssas	•		
2001.016	Itive Office/Capital Projects	_	405
2001.016	Waterford Partnership City-County Facility	C	195
2006.005	Relocation of Services From County Center II Underground Utilities at 12th Street Office/Parking Garage	D	196
2006.120	Build-Out of District Attorney Expansion Space at 12th Street	D	196 195
2000.204	Build-Out of District Attorney Expansion Space at 12th Street	В	193
	tive Office/Economic Development		
2002.347	Crows Landing Air Facility Master Development Plan	Α	64
2002.350	Crows Landing Air Facility Runway Improvements	D	64
Chief Execu	tive Office/Emergency Services		
2002.027	Emergency Operations Ctr Mgmt System/Internet Based Management	D	41
Chief Execu	itive Office/Public Information		
2007.001	Electronic Document Management Implementation	С	197
2007.002	Information Technology Business Continuity	С	197
2007.003	Integrated Public Safety System Computer Assisted Dispatch	Α	42
2007.004	Integrated County Justice Information System ("ICJIS")	Α	42
Child Supp	ort Services		
	Family Service Facility Master Plan	В	57
Clerk-Reco	der		
2002.108	Elections Warehouse/Office Improvements	D	198
2007.005	Clerk-Recorder/Elections Office Expansion	D	198
0 '(-	·		
2002.054	Services Agency Westside Community Service Equility	_	00
2002.054	Westside Community Service Facility	D	60
2002.057	Family Services Facility Security Upgrades  Oakdalo/Piverbank Community Services Facility	D	59 60
2002.000	Oakdale/Riverbank Community Services Facility	D	60

<sup>&</sup>quot;C" - Future Project/Master Planned; "D" - Future Project/Pending Analysis; "X" - Not Categorized

Project Location	n / CIP Project Number / Project Title	CIP Category	Page Nbr.
2006.131	Healthy Community Service Center, Turlock	D	59
2007.006	Community Services Document Imaging System	D	58
2007.007	Community Services C-IV Technology	D	58
Cooperative	e Extension		
2002.052	Agricultural Center Perimeter Parking and Road	В	68
Environmer	ntal Resources/Landfill		
2006.156	Fink Road Landfill Recycling Center	D	80
2006.199	Fink Road Landfill Biomass Facility	D	81
2007.022	Fink Road Landfill on Site Water System	С	80
2007.023	Fink Road Landfill Perimeter Litter Fence	Α	77
2007.025	Geer Road Transfer Station	D	81
2007.027	Fink Road Landfill Ash Cell 4 Construction	С	77
2007.028	Fink Road Landfill Ash Cell 4 Design	С	78
2007.029	Fink Road Landfill Knuckle Boom	Α	76
2007.030	Fink Road Landfill Municipal Solid Waste Cell 5 Construction	С	79
2007.031	Fink Road Landfill Municipal Solid Waste Cell 5 Design	Α	76
2007.059	Fink Road Landfill Interior Expansion Design	С	79
2007.060	Fink Road Landfill Interior Expansion Construction	С	78
General Ser	vices Agency		
2007.008	Centralize General Service Agency Office Locations	D	199
2007.010	Additional County Storage Facilities	D	199
General Ser	vices/Building Maintenance		
2006.216	Building Maintenance Deferred Maintenance Schedule 2008	С	200
2006.217	Building Maintenance Deferred Maintenance Schedule 2009	С	200
2006.218	Building Maintenance Deferred Maintenance Schedule 2010	С	201
2006.219	Building Maintenance Deferred Maintenance Schedule 2011	С	201
2006.220	Building Maintenance Deferred Maintenance Schedule 2012	С	202
2006.221	Building Maintenance Deferred Maintenance Schedule 2013	С	202
2006.222	Building Maintenance Deferred Maintenance Schedule 2014	С	203
2006.223	Building Maintenance Deferred Maintenance Schedule 2015	С	203
2006.224	Building Maintenance Deferred Maintenance Schedule 2016	С	204
2007.063	Building Maintenance Deferred Maintenance Schedule 2017	С	204
Health Serv	ices Agency		
2003.005	Public Health Laboratory Negative Pressure/Bio-Safety Room	D	62
2007.011	Electronic Medical Records	D	61
2007.012	Relocation of Central Scheduling Unit	D	62
2007.013	Chiller Absorber Replacement at 830 Scenic Drive	D	61

<sup>&</sup>quot;C" - Future Project/Master Planned; "D" - Future Project/Pending Analysis; "X" - Not Categorized

Project Locatio	n / CIP Project Number / Project Title	CIP Category	Page Nbr.
Library			
2006.003	Replace Entrance Canopy at Salida Regional Library	D	65
2007.014	Salida Regional Library - Phase III Improvements	D	66
2007.024	Library Master Plan Update	В	65
Parks and F	Recreation		
2002.079	New Salida Park Development	С	90
2002.082	Woodward Reservoir Park Improvements	A	83
2002.084	Frank Raines Off Highway Vehicle Park Fence	В	84
2002.085	Modesto Reservoir Park Improvements	C	88
2002.087	Las Palmas Fishing Access and Riparian Restoration	C	88
2002.089	Hickman Neighborhood Park Property Acquisition and Development	C	87
2002.093	Shiloh Fishing Access Development	C	91
2002.095	Burbank Paradise Park Improvements	C	85
2002.096	Hatch Park Improvements	С	86
2002.097	Frank Raines Regional Park Upgrade	С	86
2002.099	New South County Regional Park Property Acquisition	С	90
2002.100	Mono Park Improvements	С	89
2002.101	Parklawn Park Improvements Phase I	Α	83
2002.102	Fairview Park Improvements	С	85
2002.103	Laird Regional Park Improvements	С	87
2003.003	Frank Raines Regional Park Water System Improvements	Α	82
2003.004	Modesto Reservoir Water Ski Facility	С	89
2003.023	Empire Neighborhood Park Community Pool	В	84
2007.026	Heron Point Project	Α	82
2007.061	Parklawn Park Improvements Phase II	D	91
Planning/Co	ommunity Development		
2002.044	West Modesto Sewer, Storm Drain, Sidewalk Infrastructure	D	93
2002.049	Empire Sewer, Storm Drain and Sidewalk Improvements	С	92
2007.062	Keyes Storm Drain Improvements Phase II	Α	92
Probation			
2002.036	Juvenile Hall Security Electronics & Life Safety Improvements	Α	43
2002.039	Juvenile Hall Booking/Intake/Reception Areas Redesign/Renovation	С	43
2002.040	Juvenile Hall New Commitment Facility	С	44
Public Worl	ks/Roads and Traffic		
2002.284	Interstate 5 at Sperry Road Interchange	D	178
2002.326	SR 33 at Crows Landing Road Traffic Signals	C	171
2002.344	Santa Fe Avenue at Main Street Traffic Signals	C	162

<sup>&</sup>quot;C" - Future Project/Master Planned; "D" - Future Project/Pending Analysis; "X" - Not Categorized

Project Location	/ CIP Project Number / Project Title	CIP ategory	Page Nbr.
2006.006	Grayson Road at Laird Slough (San Joaquin River) Seismic Bridge Repair	C	154
2006.007	Shiloh Road at Tuolumne River - Seismic Bridge Repair	C	165
2006.008	Geer Road at Tuolumne River Bridge Replacement	C	151
2006.009	Crows Landing Road at San Joaquin River - Seismic Bridge Repair	C	146
2006.010	La Grange Road at Tuolumne River Bridge Bearing Pad Repair	D	178
2006.011	Santa Fe Avenue at Tuolumne River Bridge Replacement	В	137
2006.012	McHenry Avenue at Stanislaus River Seismic Bridge Repair	Α	98
2006.013	Hickman Road at Tuolumne River Bridge Replacement	С	155
2006.014	Hills Ferry/River Road (Merced Co.) at San Joaquin River Seismic Bridge Re	С	155
2006.015	Mitchell Road Bridge at Tuolumne River Approach Slab Repair	В	106
2006.016	Pete Miller Road at Delta Mendota Canal Seismic Bridge Repair	С	159
2006.017	Road Maintenance Asphalt Paving by Local Forces Program 2007	Α	100
2006.026	Road Maintenance - Grinding Program 2007	Α	100
2006.029	Resurfacing Program: 2003/2004	В	111
2006.030	Resurfacing Program 2004/2005	В	111
2006.031	Resurfacing-Asphalt Overlay 4 (Jennings/Keyes Road)	В	116
2006.032	Resurfacing-Asphalt Overlay 3 (Walnut, McHenry, McWilliams Avenues)	В	115
2006.033	Resurfacing-Asphalt Overlay 2 (Claribel, 26 Mile and Beckwith Roads)	В	115
2006.034	Resurfacing-Asphalt Overlay 1(Crane, Mitchell, Montellier, Gratton Roads)	В	114
2006.035	Resurfacing-Asphalt Overlay 5 (Oakdale/Waterford Hwy, Sonora Rd, Milton	В	116
2006.036	Resurfacing Program: 2005/2006	В	112
2006.037	Resurfacing Program: 2006/2007	В	112
2006.038	Resurfacing Program: 2007/2008	В	113
2006.039	Resurfacing Program: 2008/2009	В	113
2006.040	Resurfacing Program: 2009/2010	В	114
2006.042	Resurfacing-Chip Seal 3 (River, Keyes and Gates Roads)	В	117
2006.043	Resurfacing-Chip Seal 2 (Hickman, Sierra, La Grange, Valley Home, Rodder	В	117
2006.046	Salida Blvd Corridor Phase 1	В	136
2006.048	Keyes Improvement Project Phase 2	Α	96
2006.050	Albers Road Widening Phase 2	С	138
2006.051	Crows Landing Road Widening Phase 2	С	147
2006.052	West Main Widening Phase 1	С	175
2006.053	Albers Road Widening Phase 3	С	138
2006.054	Crows Landing Road Widening Phase 3	С	147
2006.055	Geer Road Widening Phase 3	С	153
2006.056	West Main Widening Phase 2	С	175
2006.057	Crows Landing Road Widening Phase 4	С	148
2006.058	West Main Widening Phase 3	С	176
2006.059	Geer Road Widening Phase 2	С	152

<sup>&</sup>quot;C" - Future Project/Master Planned; "D" - Future Project/Pending Analysis; "X" - Not Categorized

Project Location	n / CIP Project Number / Project Title	CIP Category	Page Nbr.
2006.060	Crows Landing Road Widening Phase 5	С	148
2006.061	Geer Road Widening Phase 1	C	152
2006.062	Crows Landing Road Widening Phase 6	С	149
2006.063	Golden State Boulevard Widening: Taylor Road to Keyes Road	С	153
2006.064	Keyes Road Widening: Faith Home Road to Highway 99	С	156
2006.065	McHenry Avenue Widening Phase 1	С	157
2006.066	Faith Home Road Widening: Keyes to Redwood	С	151
2006.067	Crows Landing Road Widening Phase 7	С	149
2006.068	McHenry Avenue Widening Phase 2	С	157
2006.069	Carpenter Road Widening Phase 1	С	141
2006.070	Carpenter Road Widening Phase 2	С	142
2006.071	Carpenter Road Widening Phase 3	С	142
2006.072	Hatch Road Widening Phase 2	С	154
2006.073	Santa Fe Avenue Widening Phase 1	С	163
2006.074	Santa Fe Avenue Widening Phase 2	С	164
2006.075	Santa Fe Avenue Widening Phase 3	С	164
2006.076	East Avenue Widening: Daubenberger to Gratton Roads	С	150
2006.077	Claus Road Widening: Terminal to Claribel Roads	С	143
2006.078	Pelandale and Highway 99: Modify Interchange & Traffic Signals	С	158
2006.083	McHenry Avenue at Ladd Road Traffic Signals	Α	98
2006.084	Geer Road at Santa Fe Avenue Traffic Signals	Α	94
2006.085	Santa Fe Avenue at Hatch Road Traffic Signals	Α	101
2006.086	Albers Road at Milnes Road Traffic Signals	Α	93
2006.087	Geer Road at Service Road Traffic Signals	Α	94
2006.088	Geer Road at Whitmore Avenue Traffic Signals	Α	95
2006.089	Carpenter Road at Beverly Drive and Robertson Road Traffic Signals	С	139
2006.090	Las Palmas Avenue at Elm Avenue Traffic Signals	Α	96
2006.091	Las Palmas Avenue at Sycamore Avenue Traffic Signals	Α	97
2006.092	Crows Landing Road at Grayson Road Traffic Signals	В	105
2006.093	Crows Landing Road at Keyes Road Traffic Signals	С	146
2006.094	Crows Landing Road at West Main Avenue Traffic Signals	В	105
2006.097	Carpenter Road at West Main Avenue Traffic Signals	С	141
2006.098	SR 99 at Keyes Road Traffic Signals	С	174
2006.100	Faith Home Road at Keyes Road Traffic Signals	С	150
2006.103	Carpenter Road at Grayson Road Traffic Signals	С	140
2006.104	Carpenter Road at Keyes Road Traffic Signals	С	140
2006.105	SR 108/120 at Stearns Road Traffic Signals	С	167
2006.106	SR 108/120 at Dillwood Road Traffic Signals	С	166
2006.107	Carpenter Road at Crows Landing Road Traffic Signals	С	139

<sup>&</sup>quot;C" - Future Project/Master Planned; "D" - Future Project/Pending Analysis; "X" - Not Categorized

Project Location	n / CIP Project Number / Project Title	CIP Category	Page Nbr.
2006.108	Santa Fe Avenue at Service Road Traffic Signals	С	163
2006.109	Santa Fe Avenue at Keyes Road Traffic Signals	C	162
2006.110	Santa Fe Avenue at East Avenue Traffic Signals	C	161
2006.113	Orestimba Creek Flood Control	D	180
2006.116	Compressed Natural Gas Maintenance Facilities	С	143
2006.117	SR 99 at Hammett Road Interchange Project Study Report	Α	104
2006.119	Pavement Management System Update	Α	99
2006.120	Non-Motorized Mode of Transportation Master Plan 2006	Α	99
2006.121	SR 219 (Kiernan Avenue) Widening Phases 1a & 1b	Α	102
2006.122	SR 132 (Yosemite Boulevard) Widening Phase 1	Α	102
2006.136	Road Maintenance Grinding Program 2008	В	123
2006.137	Road Maintenance Grinding Program 2009	В	123
2006.138	Road Maintenance Grinding Program 2010	В	124
2006.139	Road Maintenance Grinding Program 2011	В	124
2006.140	Road Maintenance Grinding Program 2012	В	125
2006.141	Road Maintenance Grinding Program 2013	В	125
2006.142	Road Maintenance Grinding Program 2014	В	126
2006.143	Road Maintenance Grinding Program 2015	В	126
2006.144	Road Maintenance Grinding Program 2016	В	127
2006.145	Road Maintenance Asphalt Paving by Local Forces Program 2008	В	118
2006.146	Road Maintenance Asphalt Paving by Local Forces Program 2009	В	119
2006.147	Road Maintenance Asphalt Paving by Local Forces Program 2010	В	119
2006.148	Road Maintenance Asphalt Paving by Local Forces Program 2011	В	120
2006.149	Road Maintenance Asphalt Paving by Local Forces Program 2012	В	120
2006.150	Road Maintenance Asphalt Paving by Local Forces Program 2013	В	121
2006.151	Road Maintenance Asphalt Paving by Local Forces Program 2014	В	121
2006.152	Road Maintenance Asphalt Paving by Local Forces Program 2015	В	122
2006.153	Road Maintenance Asphalt Paving by Local Forces Program 2016	В	122
2006.154	West Main Widening Phase 4	С	176
2006.155	SR 99 at Keyes Road Interchange	С	173
2006.157	Ladd Road at Carver Road Traffic Signals	С	156
2006.158	SR 219 (Kiernan Avenue) at Carver Road Traffic Signals	Α	103
2006.159	SR 219 (Kiernan Avenue) at Tully Road Traffic Signals	Α	103
2006.160	SR 219 (Kiernan Avenue) at SR 99 Ramp Improvements	С	170
2006.161	SR 219 (Kiernan Avenue) at SR 99 Structure Improvement	С	170
2006.162	Road Maintenance Resurfacing by Local Forces 2007	Α	101
2006.164	Road System Maintenance Program 2008	D	180
2006.165	Road System Maintenance Program 2009	D	181
2006.166	Road System Maintenance Program 2010	D	181

<sup>&</sup>quot;C" - Future Project/Master Planned; "D" - Future Project/Pending Analysis; "X" - Not Categorized

Project Location	n / CIP Project Number / Project Title	CIP Category	Page Nbr.
2006.167	Road System Maintenance Program 2011	D	182
2006.168	Road System Maintenance Program 2012	D	182
2006.169	Road System Maintenance Program 2013	D	183
2006.170	Road System Maintenance Program 2014	D	183
2006.171	Road System Maintenance Program 2015	D	184
2006.172	Road System Maintenance Program 2016	D	184
2006.173	SR 219 (Kiernan Avenue) Widening Phase 2	С	171
2006.174	Albers Road at Dry Creek Bridge Widening	С	137
2006.175	Road Maintenance Resurfacing by Local Forces 2008	В	132
2006.176	Road Maintenance Resurfacing by Local Forces 2009	В	132
2006.177	Road Maintenance Resurfacing by Local Forces 2010	В	133
2006.178	Road Maintenance Resurfacing by Local Forces 2011	В	133
2006.179	Road Maintenance Resurfacing by Local Forces 2012	В	134
2006.180	Road Maintenance Resurfacing by Local Forces 2013	В	134
2006.181	Road Maintenance Resurfacing by Local Forces 2014	В	135
2006.182	Road Maintenance Resurfacing by Local Forces 2015	В	135
2006.183	Road Maintenance Resurfacing by Local Forces 2016	В	136
2006.184	Resurfacing-Chip Seal Church, Milnes, Milton, Patterson & Rodden Rds	В	118
2006.186	Road Maintenance Miscellaneous by Local Forces 2008	В	127
2006.187	Road Maintenance Miscellaneous by Local Forces 2009	В	128
2006.188	Road Maintenance Miscellaneous by Local Forces 2010	В	128
2006.189	Road Maintenance Miscellaneous by Local Forces 2011	В	129
2006.190	Road Maintenance Miscellaneous by Local Forces 2012	В	129
2006.191	Road Maintenance Miscellaneous by Local Forces 2013	В	130
2006.192	Road Maintenance Miscellaneous by Local Forces 2014	В	130
2006.193	Road Maintenance Miscellaneous by Local Forces 2015	В	131
2006.194	Road Maintenance Miscellaneous by Local Forces 2016	В	131
2006.195	Hatch Road Widening Phase 1 Turn Lanes	Α	95
2006.196	Pelandale Avenue at Sisk Road Traffic Signals	С	158
2006.197	Lester Road at Main Street/Monte Vista Traffic Signals	Α	97
2006.198	West Main Avenue at Faith Home Road Traffic Signals	С	174
2006.203	SR 99 at Hammett Road Interchange	С	172
2006.204	SR 120 Widening San Joaquin County to Valley Home Road	С	168
2006.205	SR 99 at Hatch Road Overcrossing Improvements	С	173
2006.206	SR 99 at Faith Home Road Overcrossing Widening	С	172
2006.207	SR 132 (Yosemite Boulevard) Widening Root Road to Geer Road	С	169
2006.208	SR 132 (Yosemite Blvd) Widening Geer/Albers Rd to Reinway Ave	С	169
2006.209	SR 108 Improvements SR 219 (Kiernan Road) to Crane Road	С	165
2006.210	SR 99 at SR 219 (Kiernan Avenue) Project Study Report	Α	104

<sup>&</sup>quot;C" - Future Project/Master Planned; "D" - Future Project/Pending Analysis; "X" - Not Categorized

Project Location	n / CIP Project Number / Project Title	CIP Category	Page Nbr.
2006.212	SR 108/120 at Atlas Road Traffic Signals	С	166
2006.213	SR 108/120 at Orange Blossom Road Traffic Signals	C	167
2006.214	SR 132 (Maze Boulevard) at River/Kasson Road Traffic Signals	С	168
2007.033	Claribel Road Widening (McHenry Avenue to Oakdale Road)	D	177
2007.034	County Overlay 2008/2009	С	145
2007.035	County Overlay 2009/2010	С	145
2007.036	Morgan Road Operations Yard Facility Master Plan	D	179
2007.037	Rubberrized Chip Seal Program 2008/2009	С	161
2007.038	Rubberized Chip Seal Program 2009/2010	С	160
2007.039	Conventional Chip Overlay Program 2008/2009	С	144
2007.040	Conventional Chip Overlay Program 2009/2010	С	144
2007.041	RSTP Road Resurfacing Program 2008/2009	С	159
2007.042	RSTP Road Surfacing Program 2009/2010	С	160
2007.049	North County Transportation Corridor	D	179
2007.050	Purchase of One 3-Axle Dump Vehicle	В	108
2007.051	Purchase of One 3-Axle Road Tractor	В	108
2007.052	Purchase of One 3-Axle Dump Vehicle	В	107
2007.053	Purchase of One Water Truck	В	110
2007.054	Purchase of One Utility Truck	В	109
2007.055	Purchase of One 2-Axle Road Tractor	В	106
2007.056	Purchase of One Suction Truck	В	109
2007.057	Purchase of One 3-Axle Dump Truck	В	107
2007.058	Purchase of One Water Truck	В	110
2007.064	Claribel Road at Coffee Road Traffic Signals	D	177
Public Work	ks/Transit		
2002.260	Purchase of 40-Foot CNG Buses: 2008-2009	D	192
2002.261	Rebuild of Seven 40-Foot CNG Buses: 2013-2014	С	188
2002.263	Purchase of Bus Stop Facilities: 2008-2009	С	187
2002.264	Purchase of Bus Stop Facilities: 2016-2017	С	187
2002.265	Purchase of 40-Foot CNG buses 2007-2008	Α	185
2002.272	New Bus Passenger Transfer Facility #2	D	191
2006.225	Purchase of 40 foot CNG Bus 2010-2011	С	186
2006.226	Rebuild One 40-Foot CNG Bus: 2017-2018	С	189
2006.227	Rebuild One 40-Foot CNG Bus: 2020-2021	С	189
2006.228	Replace Two 40 Foot CNG Buses: 2016-2017	С	190
2006.229	Replace Seven 40-Foot CNG Buses: 2021-2022	С	190
2006.230	Replace Two 40-Foot CNG Buses: 2024-2025	С	191
2006.231	Purchase of Bus Stop Facilities: 2024-2025	С	188

<sup>&</sup>quot;C" - Future Project/Master Planned; "D" - Future Project/Pending Analysis; "X" - Not Categorized

Project Location	n / CIP Project Number / Project Title	CIP Category	Page Nbr.
2006.232	New Backup CNG Fuel Station Compressor	Α	185
2006.233	Install Information Technology in Buses	С	186
2007.043	Purchase of Bus Stop Facilities	Α	205
2007.044	Patterson Transfer Facility	D	206
2007.045	Turlock Transfer Facility	D	207
2007.046	Multi-Modal Transfer Facility	D	205
2007.047	Purchase of Three 40-Foot Buses	D	206
2007.048	Rebuild Two CNG Buses	D	207
Redevelopr	nent Agency		
2006.133	Shackelford/Robertson Road Sewer Lateral Connection Program*	Α	192
Sheriff			
2002.352	Honor Farm Facility Emergency Backup Power	D	49
2002.353	Sheriff's Operations Center and Kitchen Emergency Backup Power	В	45
2002.356	Patterson Joint City-County Law Enforcement Facility	D	50
2006.001	Coroner/Public Administrator Facility	В	44
2006.004	Public Safety Center Capacity Expansion	С	47
2006.129	Remodel Evidence Room and Lobby at Sheriff's Operations Center	В	45
2007.015	Inmate Programs Training and Education Facility	D	49
2007.016	Firearms Range and Facility	D	48
2007.017	Emergency Vehicle Operations Driving Course	D	48
2007.018	Riverbank Joint City-County Law Enforcement Facility	С	47
2007.019	Expansion of Law Enforcement Facilities	С	46
2007.020	High-Tech Crimes Facility	С	46
2007.032	Sheriff's Operations Center Information Technology Room Upgrades	D	50
Stanislaus	Regional 911		
2002.026	Video Conferencing/Web Casting	D	51
Strategic B	usiness Technologies		
2007.021	Voice-Over-IP Implementation	Α	208

<sup>&</sup>quot;C" - Future Project/Master Planned; "D" - Future Project/Pending Analysis; "X" - Not Categorized

# **Project Index By Location**

Stanislaus County Capital Improvement Plan Project List -- Fiscal Year 2007-2008

Project Location	/ CIP Project Number / Project Title	Page Number
Ceres		
2002.024	Old Hospital Building Demolition at Stanislaus Recovery Center	56
2002.101	Parklawn Park Improvements Phase I	83
2006.205	SR 99 at Hatch Road Overcrossing Improvements	173
2007.036	Morgan Road Operations Yard Facility Master Plan	179
2002.017	Stanislaus Recovery Center Kitchen	57
2002.018	Behavioral Health and Recovery Services New Administrative Office	55
2006.232	New Backup CNG Fuel Station Compressor	185
2002.056	Family Service Facility Master Plan	57
2006.104	Carpenter Road at Keyes Road Traffic Signals	140
2002.353	Sheriff's Operations Center and Kitchen Emergency Backup Power	45
2006.103	Carpenter Road at Grayson Road Traffic Signals	140
2007.061	Parklawn Park Improvements Phase II	91
2006.092	Crows Landing Road at Grayson Road Traffic Signals	105
2002.057	Family Services Facility Security Upgrades	59
2006.069	Carpenter Road Widening Phase 1	141
2002.052	Agricultural Center Perimeter Parking and Road	68
2007.015	Inmate Programs Training and Education Facility	49
2007.020	High-Tech Crimes Facility	46
2007.019	Expansion of Law Enforcement Facilities	46
Countywide		
2006.179	Road Maintenance Resurfacing by Local Forces 2012	134
2006.186	Road Maintenance Miscellaneous by Local Forces 2008	127
2006.183	Road Maintenance Resurfacing by Local Forces 2016	136
2006.182	Road Maintenance Resurfacing by Local Forces 2015	135
2006.187	Road Maintenance Miscellaneous by Local Forces 2009	128
2006.180	Road Maintenance Resurfacing by Local Forces 2013	134
2006.146	Road Maintenance Asphalt Paving by Local Forces Program 2009	119
2006.178	Road Maintenance Resurfacing by Local Forces 2011	133
2006.177	Road Maintenance Resurfacing by Local Forces 2010	133
2006.176	Road Maintenance Resurfacing by Local Forces 2009	132
2006.175	Road Maintenance Resurfacing by Local Forces 2008	132
2006.172	Road System Maintenance Program 2016	184
2006.171	Road System Maintenance Program 2015	184
2006.181	Road Maintenance Resurfacing by Local Forces 2014	135
2006.192	Road Maintenance Miscellaneous by Local Forces 2014	130
2006.145	Road Maintenance Asphalt Paving by Local Forces Program 2008	118
2006.188	Road Maintenance Miscellaneous by Local Forces 2010	128
2006.189	Road Maintenance Miscellaneous by Local Forces 2011	129
2006.190	Road Maintenance Miscellaneous by Local Forces 2012	129
2006.191	Road Maintenance Miscellaneous by Local Forces 2013	130
2006.138	Road Maintenance Grinding Program 2010	124

Project Location	/ CIP Project Number / Project Title	Page Number
2006.143	Road Maintenance Grinding Program 2015	126
2006.137	Road Maintenance Grinding Program 2009	123
2006.193	Road Maintenance Miscellaneous by Local Forces 2015	131
2006.170	Road System Maintenance Program 2014	183
2006.141	Road Maintenance Grinding Program 2013	125
2006.140	Road Maintenance Grinding Program 2012	125
2006.139	Road Maintenance Grinding Program 2011	124
2006.142	Road Maintenance Grinding Program 2014	126
2006.144	Road Maintenance Grinding Program 2016	127
2006.039	Resurfacing Program: 2008/2009	113
2002.264	Purchase of Bus Stop Facilities: 2016-2017	187
2002.265	Purchase of 40-Foot CNG buses 2007-2008	185
2002.272	New Bus Passenger Transfer Facility #2	191
2007.063	Building Maintenance Deferred Maintenance Schedule 2017	204
2006.120	Non-Motorized Mode of Transportation Master Plan 2006	99
2007.052	Purchase of One 3-Axle Dump Vehicle	107
2006.040	Resurfacing Program: 2009/2010	114
2002.260	Purchase of 40-Foot CNG Buses: 2008-2009	192
2006.038	Resurfacing Program: 2007/2008	113
2006.036	Resurfacing Program: 2005/2006	112
2006.030	Resurfacing Program 2004/2005	111
2006.029	Resurfacing Program: 2003/2004	111
2006.026	Road Maintenance - Grinding Program 2007	100
2006.017	Road Maintenance Asphalt Paving by Local Forces Program 2007	100
2006.119	Pavement Management System Update	99
2006.167	Road System Maintenance Program 2011	182
2006.168	Road System Maintenance Program 2012	182
2006.166	Road System Maintenance Program 2010	181
2006.164	Road System Maintenance Program 2008	180
2006.162	Road Maintenance Resurfacing by Local Forces 2007	101
2007.054	Purchase of One Utility Truck	109
2007.053	Purchase of One Water Truck	110
2002.263	Purchase of Bus Stop Facilities: 2008-2009	187
2007.051	Purchase of One 3-Axle Road Tractor	108
2002.261	Rebuild of Seven 40-Foot CNG Buses: 2013-2014	188
2007.050	Purchase of One 3-Axle Dump Vehicle	108
2002.027	Emergency Operations Ctr Mgmt System/Internet Based Management	41
2007.048	Rebuild Two CNG Buses	207
2007.047	Purchase of Three 40-Foot Buses	206
2007.046	Multi-Modal Transfer Facility	205
2006.169	Road System Maintenance Program 2013	183
2006.147	Road Maintenance Asphalt Paving by Local Forces Program 2010	119
2007.006	Community Services Document Imaging System	58
2006.224	Building Maintenance Deferred Maintenance Schedule 2016	204
2006.225	Purchase of 40 foot CNG Bus 2010-2011	186
2006.226	Rebuild One 40-Foot CNG Bus: 2017-2018	189

Project Location	n / CIP Project Number / Project Title	Page Number
2006.227	Rebuild One 40-Foot CNG Bus: 2020-2021	189
2006.228	Replace Two 40 Foot CNG Buses: 2016-2017	190
2006.229	Replace Seven 40-Foot CNG Buses: 2021-2022	190
2006.230	Replace Two 40-Foot CNG Buses: 2024-2025	191
2006.231	Purchase of Bus Stop Facilities: 2024-2025	188
2006.233	Install Information Technology in Buses	186
2007.024	Library Master Plan Update	65
2007.001	Electronic Document Management Implementation	197
2007.002	Information Technology Business Continuity	197
2007.029	Fink Road Landfill Knuckle Boom	76
2006.223	Building Maintenance Deferred Maintenance Schedule 2015	203
2007.057	Purchase of One 3-Axle Dump Truck	107
2007.021	Voice-Over-IP Implementation	208
2007.017	Emergency Vehicle Operations Driving Course	48
2007.016	Firearms Range and Facility	48
2007.011	Electronic Medical Records	61
2007.010	Additional County Storage Facilities	199
2007.003	Integrated Public Safety System Computer Assisted Dispatch	42
2007.058	Purchase of One Water Truck	110
2007.004	Integrated County Justice Information System ("ICJIS")	42
2007.056	Purchase of One Suction Truck	109
2006.165	Road System Maintenance Program 2009	181
2007.055	Purchase of One 2-Axle Road Tractor	106
2006.148	Road Maintenance Asphalt Paving by Local Forces Program 2011	120
2007.007	Community Services C-IV Technology	58
2007.008	Centralize General Service Agency Office Locations	199
2006.136	Road Maintenance Grinding Program 2008	123
2006.218	Building Maintenance Deferred Maintenance Schedule 2010	201
2006.152	Road Maintenance Asphalt Paving by Local Forces Program 2015	122
2006.153	Road Maintenance Asphalt Paving by Local Forces Program 2016	122
2006.194	Road Maintenance Miscellaneous by Local Forces 2016	131
2006.151	Road Maintenance Asphalt Paving by Local Forces Program 2014	121
2006.216 2006.217	Building Maintenance Deferred Maintenance Schedule 2008  Ruilding Maintenance Deferred Maintenance Schedule 2009	200 200
2006.217	Building Maintenance Deferred Maintenance Schedule 2009  Building Maintenance Deferred Maintenance Schedule 2011	200
2006.219	Road Maintenance Asphalt Paving by Local Forces Program 2012	120
2006.143	Building Maintenance Deferred Maintenance Schedule 2012	202
2006.221	Building Maintenance Deferred Maintenance Schedule 2013	202
2006.222	Building Maintenance Deferred Maintenance Schedule 2014	203
2006.150	Road Maintenance Asphalt Paving by Local Forces Program 2013	121
		121
Crows Land	_	4.40
2006.067	Crows Landing Road Widening Phase 7	149
2006.156	Fink Road Landfill Recycling Center	80
2006.058 2002.326	West Main Widening Phase 3	176
	SR 33 at Crows Landing Road Traffic Signals	171
2006.107	Carpenter Road at Crows Landing Road Traffic Signals	139

Project Locatio	n / CIP Project Number / Project Title	Page Numbe
2006.062 2002.350	Crows Landing Road Widening Phase 6	149 64
2006.009	Crows Landing Air Facility Runway Improvements Crows Landing Road at San Joaquin River - Seismic Bridge Repair	146
2002.347	Crows Landing Air Facility Master Development Plan	64
2006.154	West Main Widening Phase 4	176
Del Rio		
2006.157	Ladd Road at Carver Road Traffic Signals	156
2006.068	McHenry Avenue Widening Phase 2	157
2006.083	McHenry Avenue at Ladd Road Traffic Signals	98
2006.065	McHenry Avenue Widening Phase 1	157
Denair		
2006.109	Santa Fe Avenue at Keyes Road Traffic Signals	162
2006.110	Santa Fe Avenue at East Avenue Traffic Signals	161
2006.197	Lester Road at Main Street/Monte Vista Traffic Signals	97
2002.344	Santa Fe Avenue at Main Street Traffic Signals	162
<b>East County</b>	,	
2002.085	Modesto Reservoir Park Improvements	88
2003.004	Modesto Reservoir Water Ski Facility	89
2002.082	Woodward Reservoir Park Improvements	83
Empire		
2006.184	Resurfacing-Chip Seal Church, Milnes, Milton, Patterson & Rodden Rds	118
2006.122	SR 132 (Yosemite Boulevard) Widening Phase 1	102
2002.049	Empire Sewer, Storm Drain and Sidewalk Improvements	92
2003.023	Empire Neighborhood Park Community Pool	84
Grayson		
2002.352	Honor Farm Facility Emergency Backup Power	49
2006.006	Grayson Road at Laird Slough (San Joaquin River) Seismic Bridge Repair	154
2002.103	Laird Regional Park Improvements	87
Hickman		
2006.055	Geer Road Widening Phase 3	153
2006.059	Geer Road Widening Phase 2	152
2006.053	Albers Road Widening Phase 3	138
2006.013	Hickman Road at Tuolumne River Bridge Replacement	155
2006.061	Geer Road Widening Phase 1	152
2002.089	Hickman Neighborhood Park Property Acquisition and Development	87
Hughson		
2006.207	SR 132 (Yosemite Boulevard) Widening Root Road to Geer Road	169
2006.088	Geer Road at Whitmore Avenue Traffic Signals	95
2006.087	Geer Road at Service Road Traffic Signals	94
2006.195	Hatch Road Widening Phase 1 Turn Lanes	95
2006.085	Santa Fe Avenue at Hatch Road Traffic Signals	101
2006.084	Geer Road at Santa Fe Avenue Traffic Signals	94

Project Location	n / CIP Project Number / Project Title	Page Numbe
2006.174	Albers Road at Dry Creek Bridge Widening	137
2006.011	Santa Fe Avenue at Tuolumne River Bridge Replacement	137
2006.008	Geer Road at Tuolumne River Bridge Replacement	151
2006.074	Santa Fe Avenue Widening Phase 2	164
2006.108	Santa Fe Avenue at Service Road Traffic Signals	163
2006.075	Santa Fe Avenue Widening Phase 3	164
2006.073	Santa Fe Avenue Widening Phase 1	163
2006.072	Hatch Road Widening Phase 2	154
2007.025	Geer Road Transfer Station	81
Keyes		
2006.066	Faith Home Road Widening: Keyes to Redwood	151
2006.100	Faith Home Road at Keyes Road Traffic Signals	150
2006.063	Golden State Boulevard Widening: Taylor Road to Keyes Road	153
2006.064	Keyes Road Widening: Faith Home Road to Highway 99	156
2006.048	Keyes Improvement Project Phase 2	96
2007.062	Keyes Storm Drain Improvements Phase II	92
2006.206	SR 99 at Faith Home Road Overcrossing Widening	172
2002.096	Hatch Park Improvements	86
2006.098	SR 99 at Keyes Road Traffic Signals	174
2006.155	SR 99 at Keyes Road Interchange	173
La Grange		
2006.010	La Grange Road at Tuolumne River Bridge Bearing Pad Repair	178
Modesto		
2007.012	Relocation of Central Scheduling Unit	62
2002.102	Fairview Park Improvements	85
2002.036	Juvenile Hall Security Electronics & Life Safety Improvements	43
2007.005	Clerk-Recorder/Elections Office Expansion	198
2007.032	Sheriff's Operations Center Information Technology Room Upgrades	50
2002.023	Behavioral Health and Recovery Services Warehouse/Offices	56
2002.039	Juvenile Hall Booking/Intake/Reception Areas Redesign/Renovation	43
2006.234	Build-Out of District Attorney Expansion Space at 12th Street	195
2006.005	Relocation of Services From County Center II	196
2006.004	Public Safety Center Capacity Expansion	47
2003.017	Mancini Hall Addition	55
2006.001	Coroner/Public Administrator Facility	44
2007.013	Chiller Absorber Replacement at 830 Scenic Drive	61
2006.078	Pelandale and Highway 99: Modify Interchange & Traffic Signals	158
2006.173	SR 219 (Kiernan Avenue) Widening Phase 2	171
2007.064	Claribel Road at Coffee Road Traffic Signals	177
2006.015	Mitchell Road Bridge at Tuolumne River Approach Slab Repair	106
2002.013	Animal Services Facilities Plan Implementation	41
2006.129	Remodel Evidence Room and Lobby at Sheriff's Operations Center	45
2002.026	Video Conferencing/Web Casting	51
2002.100	Mono Park Improvements	89
2003 005	Public Health Laboratory Negative Pressure/Rio-Safety Room	62

Project Location	n / CIP Project Number / Project Title	Page Number
2006.159	SR 219 (Kiernan Avenue) at Tully Road Traffic Signals	103
2006.126	Underground Utilities at 12th Street Office/Parking Garage	196
2002.040	Juvenile Hall New Commitment Facility	44
2006.158	SR 219 (Kiernan Avenue) at Carver Road Traffic Signals	103
2002.108	Elections Warehouse/Office Improvements	198
Mountain Vi	ew	
2006.031	Resurfacing-Asphalt Overlay 4 (Jennings/Keyes Road)	116
2006.051	Crows Landing Road Widening Phase 2	147
2006.070	Carpenter Road Widening Phase 2	142
2006.093	Crows Landing Road at Keyes Road Traffic Signals	146
2006.094	Crows Landing Road at West Main Avenue Traffic Signals	105
2006.071	Carpenter Road Widening Phase 3	142
2006.060	Crows Landing Road Widening Phase 5	148
2006.097	Carpenter Road at West Main Avenue Traffic Signals	141
2006.057	Crows Landing Road Widening Phase 4	148
Newman		
2006.113	Orestimba Creek Flood Control	180
North Count	у	
2007.026	Heron Point Project	82
Oakdale		
2006.213	SR 108/120 at Orange Blossom Road Traffic Signals	167
2006.050	Albers Road Widening Phase 2	138
2006.212	SR 108/120 at Atlas Road Traffic Signals	166
2006.105	SR 108/120 at Stearns Road Traffic Signals	167
2006.204	SR 120 Widening San Joaquin County to Valley Home Road	168
2006.106	SR 108/120 at Dillwood Road Traffic Signals	166
Patterson		
2006.090	Las Palmas Avenue at Elm Avenue Traffic Signals	96
2007.044	Patterson Transfer Facility	206
2002.054	Westside Community Service Facility	60
2002.356	Patterson Joint City-County Law Enforcement Facility	50
2002.284	Interstate 5 at Sperry Road Interchange	178
2006.091	Las Palmas Avenue at Sycamore Avenue Traffic Signals	97
Riverbank		
2002.058	Oakdale/Riverbank Community Services Facility	60
2006.012	McHenry Avenue at Stanislaus River Seismic Bridge Repair	98
2007.033	Claribel Road Widening (McHenry Avenue to Oakdale Road)	177
2007.018	Riverbank Joint City-County Law Enforcement Facility	47
2006.209	SR 108 Improvements SR 219 (Kiernan Road) to Crane Road	165
2006.077	Claus Road Widening: Terminal to Claribel Roads	143
2006.086	Albers Road at Milnes Road Traffic Signals	93

Project Location	/ CIP Project Number / Project Title	Page Number
Salida		
2006.161	SR 219 (Kiernan Avenue) at SR 99 Structure Improvement	170
2006.160	SR 219 (Kiernan Avenue) at SR 99 Ramp Improvements	170
2006.117	SR 99 at Hammett Road Interchange Project Study Report	104
2006.121	SR 219 (Kiernan Avenue) Widening Phases 1a & 1b	102
2006.003	Replace Entrance Canopy at Salida Regional Library	65
2006.196	Pelandale Avenue at Sisk Road Traffic Signals	158
2006.203	SR 99 at Hammett Road Interchange	172
2002.079	New Salida Park Development	90
2006.210	SR 99 at SR 219 (Kiernan Avenue) Project Study Report	104
2007.014	Salida Regional Library - Phase III Improvements	66
2006.046	Salida Blvd Corridor Phase 1	136
South Count	v	
2002.099	New South County Regional Park Property Acquisition	90
	110W Could County Regional Function Property Adjustment	00
Turlock		
2007.045	Turlock Transfer Facility	207
2006.131	Healthy Community Service Center, Turlock	59
2006.056	West Main Widening Phase 2	175
2006.054	Crows Landing Road Widening Phase 3	147
2006.052	West Main Widening Phase 1	175
2006.198	West Main Avenue at Faith Home Road Traffic Signals	174
2006.076	East Avenue Widening: Daubenberger to Gratton Roads	150
Various		
2007.040	Conventional Chip Overlay Program 2009/2010	144
2007.049	North County Transportation Corridor	179
2007.042	RSTP Road Surfacing Program 2009/2010	160
2007.034	County Overlay 2008/2009	145
2007.043	Purchase of Bus Stop Facilities	205
2007.041	RSTP Road Resurfacing Program 2008/2009	159
2006.037	Resurfacing Program: 2006/2007	112
2006.032	Resurfacing-Asphalt Overlay 3 (Walnut, McHenry, McWilliams Avenues)	115
2006.033	Resurfacing-Asphalt Overlay 2 (Claribel, 26 Mile and Beckwith Roads)	115
2006.035	Resurfacing-Asphalt Overlay 5 (Oakdale/Waterford Hwy, Sonora Rd, Milton R	116
2007.039	Conventional Chip Overlay Program 2008/2009	144
2006.042	Resurfacing-Chip Seal 3 (River, Keyes and Gates Roads)	117
2006.043	Resurfacing-Chip Seal 2 (Hickman, Sierra, La Grange, Valley Home, Rodden	117
2007.035	County Overlay 2009/2010	145
2006.034	Resurfacing-Asphalt Overlay 1(Crane, Mitchell, Montellier, Gratton Roads)	114
2006.116	Compressed Natural Gas Maintenance Facilities	143
2007.038	Rubberized Chip Seal Program 2009/2010	160
2007.037	Rubberrized Chip Seal Program 2008/2009	161
Waterford		
2006.208	SR 132 (Yosemite Blvd) Widening Geer/Albers Rd to Reinway Ave	169
2001.016	Waterford Partnership City-County Facility	195

<b>West County</b>	<i>1</i>	
2006.007	Shiloh Road at Tuolumne River - Seismic Bridge Repair	165
2002.093	Shiloh Fishing Access Development	91
2006.214	SR 132 (Maze Boulevard) at River/Kasson Road Traffic Signals	168
2006.016	Pete Miller Road at Delta Mendota Canal Seismic Bridge Repair	159
2006.014	Hills Ferry/River Road (Merced Co.) at San Joaquin River Seismic Bridge Rep	155
2002.087	Las Palmas Fishing Access and Riparian Restoration	88
West Hills		
2007.030	Fink Road Landfill Municipal Solid Waste Cell 5 Construction	79
2002.084	Frank Raines Off Highway Vehicle Park Fence	84
2007.060	Fink Road Landfill Interior Expansion Construction	78
2007.059	Fink Road Landfill Interior Expansion Design	79
2007.031	Fink Road Landfill Municipal Solid Waste Cell 5 Design	76
2007.028	Fink Road Landfill Ash Cell 4 Design	78
2007.027	Fink Road Landfill Ash Cell 4 Construction	77
2007.022	Fink Road Landfill on Site Water System	80
2002.097	Frank Raines Regional Park Upgrade	86
2006.199	Fink Road Landfill Biomass Facility	81
2003.003	Frank Raines Regional Park Water System Improvements	82
2007.023	Fink Road Landfill Perimeter Litter Fence	77
West Modes	to	
2002.095	Burbank Paradise Park Improvements	85
2006.089	Carpenter Road at Beverly Drive and Robertson Road Traffic Signals	139
2002.044	West Modesto Sewer, Storm Drain, Sidewalk Infrastructure	93
2006.133	Shackelford/Robertson Road Sewer Lateral Connection Program*	192

Project I	ndex By CIP Project Number	Page Number
2001.016	Waterford Partnership City-County Facility	195
2002.013	Animal Services Facilities Plan Implementation	41
2002.017	Stanislaus Recovery Center Kitchen	57
2002.018	Behavioral Health and Recovery Services New Administrative Office	55
2002.023	Behavioral Health and Recovery Services Warehouse/Offices	56
2002.024	Old Hospital Building Demolition at Stanislaus Recovery Center	56
2002.026	Video Conferencing/Web Casting	51
2002.027	Emergency Operations Ctr Mgmt System/Internet Based Management	41
2002.036	Juvenile Hall Security Electronics & Life Safety Improvements	43
2002.039	Juvenile Hall Booking/Intake/Reception Areas Redesign/Renovation	43
2002.040	Juvenile Hall New Commitment Facility	44
2002.044	West Modesto Sewer, Storm Drain, Sidewalk Infrastructure	93
2002.049	Empire Sewer, Storm Drain and Sidewalk Improvements	92
2002.052	Agricultural Center Perimeter Parking and Road	68
2002.054	Westside Community Service Facility	60
2002.056	Family Service Facility Master Plan	57
2002.057	Family Services Facility Security Upgrades	59
2002.058	Oakdale/Riverbank Community Services Facility	60
2002.079	New Salida Park Development	90
2002.082	Woodward Reservoir Park Improvements	83
2002.084	Frank Raines Off Highway Vehicle Park Fence	84
2002.085	Modesto Reservoir Park Improvements	88
2002.087	Las Palmas Fishing Access and Riparian Restoration	88
2002.089	Hickman Neighborhood Park Property Acquisition and Development	87
2002.093	Shiloh Fishing Access Development	91
2002.095	Burbank Paradise Park Improvements	85
2002.096	Hatch Park Improvements	86
2002.097	Frank Raines Regional Park Upgrade	86
2002.099	New South County Regional Park Property Acquisition	90
2002.100	Mono Park Improvements	89
2002.101	Parklawn Park Improvements Phase I	83
2002.102	Fairview Park Improvements	85
2002.103	Laird Regional Park Improvements	87
2002.108	Elections Warehouse/Office Improvements	198
2002.260	Purchase of 40-Foot CNG Buses: 2008-2009	192
2002.261	Rebuild of Seven 40-Foot CNG Buses: 2013-2014	188
2002.263	Purchase of Bus Stop Facilities: 2008-2009	187
2002.264	Purchase of Bus Stop Facilities: 2016-2017	187
2002.265	Purchase of 40-Foot CNG buses 2007-2008	185
2002.272	New Bus Passenger Transfer Facility #2	191
2002.284	Interstate 5 at Sperry Road Interchange	178
2002.326	SR 33 at Crows Landing Road Traffic Signals	171
2002.344	Santa Fe Avenue at Main Street Traffic Signals	162
2002.347	Crows Landing Air Facility Master Development Plan	64

Project I	ndex By CIP Project Number	Page Number
2002.350	Crows Landing Air Facility Runway Improvements	64
2002.352	Honor Farm Facility Emergency Backup Power	49
2002.353	Sheriff's Operations Center and Kitchen Emergency Backup Power	45
2002.356	Patterson Joint City-County Law Enforcement Facility	50
2003.003	Frank Raines Regional Park Water System Improvements	82
2003.004	Modesto Reservoir Water Ski Facility	89
2003.005	Public Health Laboratory Negative Pressure/Bio-Safety Room	62
2003.017	Mancini Hall Addition	55
2003.023	Empire Neighborhood Park Community Pool	84
2006.001	Coroner/Public Administrator Facility	44
2006.003	Replace Entrance Canopy at Salida Regional Library	65
2006.004	Public Safety Center Capacity Expansion	47
2006.005	Relocation of Services From County Center II	196
2006.006	Grayson Road at Laird Slough (San Joaquin River) Seismic Bridge Repair	154
2006.007	Shiloh Road at Tuolumne River - Seismic Bridge Repair	165
2006.008	Geer Road at Tuolumne River Bridge Replacement	151
2006.009	Crows Landing Road at San Joaquin River - Seismic Bridge Repair	146
2006.010	La Grange Road at Tuolumne River Bridge Bearing Pad Repair	178
2006.011	Santa Fe Avenue at Tuolumne River Bridge Replacement	137
2006.012	McHenry Avenue at Stanislaus River Seismic Bridge Repair	98
2006.013	Hickman Road at Tuolumne River Bridge Replacement	155
2006.014	Hills Ferry/River Road (Merced Co.) at San Joaquin River Seismic Bridge Repair	155
2006.015	Mitchell Road Bridge at Tuolumne River Approach Slab Repair	106
2006.016	Pete Miller Road at Delta Mendota Canal Seismic Bridge Repair	159
2006.017	Road Maintenance Asphalt Paving by Local Forces Program 2007	100
2006.026	Road Maintenance - Grinding Program 2007	100
2006.029	Resurfacing Program: 2003/2004	111
2006.030	Resurfacing Program 2004/2005	111
2006.031	Resurfacing-Asphalt Overlay 4 (Jennings/Keyes Road)	116
2006.032	Resurfacing-Asphalt Overlay 3 (Walnut, McHenry, McWilliams Avenues)	115
2006.033	Resurfacing-Asphalt Overlay 2 (Claribel, 26 Mile and Beckwith Roads)	115
2006.034	Resurfacing-Asphalt Overlay 1(Crane, Mitchell, Montellier, Gratton Roads)	114
2006.035	Resurfacing-Asphalt Overlay 5 (Oakdale/Waterford Hwy, Sonora Rd, Milton Rd)	116
2006.036	Resurfacing Program: 2005/2006	112
2006.037	Resurfacing Program: 2006/2007	112
2006.038	Resurfacing Program: 2007/2008	113
2006.039	Resurfacing Program: 2008/2009	113
2006.040	Resurfacing Program: 2009/2010	114
2006.042	Resurfacing-Chip Seal 3 (River, Keyes and Gates Roads)	117
2006.043	Resurfacing-Chip Seal 2 (Hickman, Sierra, La Grange, Valley Home, Rodden Ro	a 117
2006.046	Salida Blvd Corridor Phase 1	136
2006.048	Keyes Improvement Project Phase 2	96
2006.050	Albers Road Widening Phase 2	138
2006 051	Crows Landing Road Widening Phase 2	147

Project Index By CIP Project Number		Page Number
2006.052	West Main Widening Phase 1	175
2006.053	Albers Road Widening Phase 3	138
2006.054	Crows Landing Road Widening Phase 3	147
2006.055	Geer Road Widening Phase 3	153
2006.056	West Main Widening Phase 2	175
2006.057	Crows Landing Road Widening Phase 4	148
2006.058	West Main Widening Phase 3	176
2006.059	Geer Road Widening Phase 2	152
2006.060	Crows Landing Road Widening Phase 5	148
2006.061	Geer Road Widening Phase 1	152
2006.062	Crows Landing Road Widening Phase 6	149
2006.063	Golden State Boulevard Widening: Taylor Road to Keyes Road	153
2006.064	Keyes Road Widening: Faith Home Road to Highway 99	156
2006.065	McHenry Avenue Widening Phase 1	157
2006.066	Faith Home Road Widening: Keyes to Redwood	151
2006.067	Crows Landing Road Widening Phase 7	149
2006.068	McHenry Avenue Widening Phase 2	157
2006.069	Carpenter Road Widening Phase 1	141
2006.070	Carpenter Road Widening Phase 2	142
2006.071	Carpenter Road Widening Phase 3	142
2006.072	Hatch Road Widening Phase 2	154
2006.073	Santa Fe Avenue Widening Phase 1	163
2006.074	Santa Fe Avenue Widening Phase 2	164
2006.075	Santa Fe Avenue Widening Phase 3	164
2006.076	East Avenue Widening: Daubenberger to Gratton Roads	150
2006.077	Claus Road Widening: Terminal to Claribel Roads	143
2006.078	Pelandale and Highway 99: Modify Interchange & Traffic Signals	158
2006.083	McHenry Avenue at Ladd Road Traffic Signals	98
2006.084	Geer Road at Santa Fe Avenue Traffic Signals	94
2006.085	Santa Fe Avenue at Hatch Road Traffic Signals	101
2006.086	Albers Road at Milnes Road Traffic Signals	93
2006.087	Geer Road at Service Road Traffic Signals	94
2006.088	Geer Road at Whitmore Avenue Traffic Signals	95
2006.089	Carpenter Road at Beverly Drive and Robertson Road Traffic Signals	139
2006.090	Las Palmas Avenue at Elm Avenue Traffic Signals	96
2006.091	Las Palmas Avenue at Sycamore Avenue Traffic Signals	97
2006.092	Crows Landing Road at Grayson Road Traffic Signals	105
2006.093	Crows Landing Road at Keyes Road Traffic Signals	146
2006.094	Crows Landing Road at West Main Avenue Traffic Signals	105
2006.097	Carpenter Road at West Main Avenue Traffic Signals	141
2006.098	SR 99 at Keyes Road Traffic Signals	174
2006.100	Faith Home Road at Keyes Road Traffic Signals	150
2006.103	Carpenter Road at Grayson Road Traffic Signals	140
2006.104	Carpenter Road at Keyes Road Traffic Signals	140

Project Index By CIP Project Number		Page Number
2006.105	SR 108/120 at Stearns Road Traffic Signals	167
2006.106	SR 108/120 at Dillwood Road Traffic Signals	166
2006.107	Carpenter Road at Crows Landing Road Traffic Signals	139
2006.108	Santa Fe Avenue at Service Road Traffic Signals	163
2006.109	Santa Fe Avenue at Keyes Road Traffic Signals	162
2006.110	Santa Fe Avenue at East Avenue Traffic Signals	161
2006.113	Orestimba Creek Flood Control	180
2006.116	Compressed Natural Gas Maintenance Facilities	143
2006.117	SR 99 at Hammett Road Interchange Project Study Report	104
2006.119	Pavement Management System Update	99
2006.120	Non-Motorized Mode of Transportation Master Plan 2006	99
2006.121	SR 219 (Kiernan Avenue) Widening Phases 1a & 1b	102
2006.122	SR 132 (Yosemite Boulevard) Widening Phase 1	102
2006.126	Underground Utilities at 12th Street Office/Parking Garage	196
2006.129	Remodel Evidence Room and Lobby at Sheriff's Operations Center	45
2006.131	Healthy Community Service Center, Turlock	59
2006.133	Shackelford/Robertson Road Sewer Lateral Connection Program*	192
2006.136	Road Maintenance Grinding Program 2008	123
2006.137	Road Maintenance Grinding Program 2009	123
2006.138	Road Maintenance Grinding Program 2010	124
2006.139	Road Maintenance Grinding Program 2011	124
2006.140	Road Maintenance Grinding Program 2012	125
2006.141	Road Maintenance Grinding Program 2013	125
2006.142	Road Maintenance Grinding Program 2014	126
2006.143	Road Maintenance Grinding Program 2015	126
2006.144	Road Maintenance Grinding Program 2016	127
2006.145	Road Maintenance Asphalt Paving by Local Forces Program 2008	118
2006.146	Road Maintenance Asphalt Paving by Local Forces Program 2009	119
2006.147	Road Maintenance Asphalt Paving by Local Forces Program 2010	119
2006.148	Road Maintenance Asphalt Paving by Local Forces Program 2011	120
2006.149	Road Maintenance Asphalt Paving by Local Forces Program 2012	120
2006.150	Road Maintenance Asphalt Paving by Local Forces Program 2013	121
2006.151	Road Maintenance Asphalt Paving by Local Forces Program 2014	121
2006.152	Road Maintenance Asphalt Paving by Local Forces Program 2015	122
2006.153	Road Maintenance Asphalt Paving by Local Forces Program 2016	122
2006.154	West Main Widening Phase 4	176
2006.155	SR 99 at Keyes Road Interchange	173
2006.156	Fink Road Landfill Recycling Center	80
2006.157	Ladd Road at Carver Road Traffic Signals	156
2006.158	SR 219 (Kiernan Avenue) at Carver Road Traffic Signals	103
2006.159	SR 219 (Kiernan Avenue) at Tully Road Traffic Signals	103
2006.160	SR 219 (Kiernan Avenue) at SR 99 Ramp Improvements	170
2006.161	SR 219 (Kiernan Avenue) at SR 99 Structure Improvement	170
2006.162	Road Maintenance Resurfacing by Local Forces 2007	101

Project II	ndex By CIP Project Number	Page Number
2006.164	Road System Maintenance Program 2008	180
2006.165	Road System Maintenance Program 2009	181
2006.166	Road System Maintenance Program 2010	181
2006.167	Road System Maintenance Program 2011	182
2006.168	Road System Maintenance Program 2012	182
2006.169	Road System Maintenance Program 2013	183
2006.170	Road System Maintenance Program 2014	183
2006.171	Road System Maintenance Program 2015	184
2006.172	Road System Maintenance Program 2016	184
2006.173	SR 219 (Kiernan Avenue) Widening Phase 2	171
2006.174	Albers Road at Dry Creek Bridge Widening	137
2006.175	Road Maintenance Resurfacing by Local Forces 2008	132
2006.176	Road Maintenance Resurfacing by Local Forces 2009	132
2006.177	Road Maintenance Resurfacing by Local Forces 2010	133
2006.178	Road Maintenance Resurfacing by Local Forces 2011	133
2006.179	Road Maintenance Resurfacing by Local Forces 2012	134
2006.180	Road Maintenance Resurfacing by Local Forces 2013	134
2006.181	Road Maintenance Resurfacing by Local Forces 2014	135
2006.182	Road Maintenance Resurfacing by Local Forces 2015	135
2006.183	Road Maintenance Resurfacing by Local Forces 2016	136
2006.184	Resurfacing-Chip Seal Church, Milnes, Milton, Patterson & Rodden Rds	118
2006.186	Road Maintenance Miscellaneous by Local Forces 2008	127
2006.187	Road Maintenance Miscellaneous by Local Forces 2009	128
2006.188	Road Maintenance Miscellaneous by Local Forces 2010	128
2006.189	Road Maintenance Miscellaneous by Local Forces 2011	129
2006.190	Road Maintenance Miscellaneous by Local Forces 2012	129
2006.191	Road Maintenance Miscellaneous by Local Forces 2013	130
2006.192	Road Maintenance Miscellaneous by Local Forces 2014	130
2006.193	Road Maintenance Miscellaneous by Local Forces 2015	131
2006.194	Road Maintenance Miscellaneous by Local Forces 2016	131
2006.195	Hatch Road Widening Phase 1 Turn Lanes	95
2006.196	Pelandale Avenue at Sisk Road Traffic Signals	158
2006.197	Lester Road at Main Street/Monte Vista Traffic Signals	97
2006.198	West Main Avenue at Faith Home Road Traffic Signals	174
2006.199	Fink Road Landfill Biomass Facility	81
2006.203	SR 99 at Hammett Road Interchange	172
2006.204	SR 120 Widening San Joaquin County to Valley Home Road	168
2006.205	SR 99 at Hatch Road Overcrossing Improvements	173
2006.206	SR 99 at Faith Home Road Overcrossing Widening	172
2006.207	SR 132 (Yosemite Boulevard) Widening Root Road to Geer Road	169
2006.208	SR 132 (Yosemite Blvd) Widening Geer/Albers Rd to Reinway Ave	169
2006.209	SR 108 Improvements SR 219 (Kiernan Road) to Crane Road	165
2006.210	SR 99 at SR 219 (Kiernan Avenue) Project Study Report	104
2006.212	SR 108/120 at Atlas Road Traffic Signals	166

Project Index By CIP Project Number		Page Number
2006.213	SR 108/120 at Orange Blossom Road Traffic Signals	167
2006.214	SR 132 (Maze Boulevard) at River/Kasson Road Traffic Signals	168
2006.216	Building Maintenance Deferred Maintenance Schedule 2008	200
2006.217	Building Maintenance Deferred Maintenance Schedule 2009	200
2006.218	Building Maintenance Deferred Maintenance Schedule 2010	201
2006.219	Building Maintenance Deferred Maintenance Schedule 2011	201
2006.220	Building Maintenance Deferred Maintenance Schedule 2012	202
2006.221	Building Maintenance Deferred Maintenance Schedule 2013	202
2006.222	Building Maintenance Deferred Maintenance Schedule 2014	203
2006.223	Building Maintenance Deferred Maintenance Schedule 2015	203
2006.224	Building Maintenance Deferred Maintenance Schedule 2016	204
2006.225	Purchase of 40 foot CNG Bus 2010-2011	186
2006.226	Rebuild One 40-Foot CNG Bus: 2017-2018	189
2006.227	Rebuild One 40-Foot CNG Bus: 2020-2021	189
2006.228	Replace Two 40 Foot CNG Buses: 2016-2017	190
2006.229	Replace Seven 40-Foot CNG Buses: 2021-2022	190
2006.230	Replace Two 40-Foot CNG Buses: 2024-2025	191
2006.231	Purchase of Bus Stop Facilities: 2024-2025	188
2006.232	New Backup CNG Fuel Station Compressor	185
2006.233	Install Information Technology in Buses	186
2006.234	Build-Out of District Attorney Expansion Space at 12th Street	195
2007.001	Electronic Document Management Implementation	197
2007.002	Information Technology Business Continuity	197
2007.003	Integrated Public Safety System Computer Assisted Dispatch	42
2007.004	Integrated County Justice Information System ("ICJIS")	42
2007.005	Clerk-Recorder/Elections Office Expansion	198
2007.006	Community Services Document Imaging System	58
2007.007	Community Services C-IV Technology	58
2007.008	Centralize General Service Agency Office Locations	199
2007.010	Additional County Storage Facilities	199
2007.011	Electronic Medical Records	61
2007.012	Relocation of Central Scheduling Unit	62
2007.013	Chiller Absorber Replacement at 830 Scenic Drive	61
2007.014	Salida Regional Library - Phase III Improvements	66
2007.015	Inmate Programs Training and Education Facility	49
2007.016	Firearms Range and Facility	48
2007.017	Emergency Vehicle Operations Driving Course	48
2007.018	Riverbank Joint City-County Law Enforcement Facility	47
2007.019	Expansion of Law Enforcement Facilities	46
2007.020	High-Tech Crimes Facility	46
2007.021	Voice-Over-IP Implementation	208
2007.022	Fink Road Landfill on Site Water System	80
2007.023	Fink Road Landfill Perimeter Litter Fence	77
2007.024	Library Master Plan Update	65

Project I	ndex By CIP Project Number	Page Number
2007.025	Geer Road Transfer Station	81
2007.026	Heron Point Project	82
2007.027	Fink Road Landfill Ash Cell 4 Construction	77
2007.028	Fink Road Landfill Ash Cell 4 Design	78
2007.029	Fink Road Landfill Knuckle Boom	76
2007.030	Fink Road Landfill Municipal Solid Waste Cell 5 Construction	79
2007.031	Fink Road Landfill Municipal Solid Waste Cell 5 Design	76
2007.032	Sheriff's Operations Center Information Technology Room Upgrades	50
2007.033	Claribel Road Widening (McHenry Avenue to Oakdale Road)	177
2007.034	County Overlay 2008/2009	145
2007.035	County Overlay 2009/2010	145
2007.036	Morgan Road Operations Yard Facility Master Plan	179
2007.037	Rubberrized Chip Seal Program 2008/2009	161
2007.038	Rubberized Chip Seal Program 2009/2010	160
2007.039	Conventional Chip Overlay Program 2008/2009	144
2007.040	Conventional Chip Overlay Program 2009/2010	144
2007.041	RSTP Road Resurfacing Program 2008/2009	159
2007.042	RSTP Road Surfacing Program 2009/2010	160
2007.043	Purchase of Bus Stop Facilities	205
2007.044	Patterson Transfer Facility	206
2007.045	Turlock Transfer Facility	207
2007.046	Multi-Modal Transfer Facility	205
2007.047	Purchase of Three 40-Foot Buses	206
2007.048	Rebuild Two CNG Buses	207
2007.049	North County Transportation Corridor	179
2007.050	Purchase of One 3-Axle Dump Vehicle	108
2007.051	Purchase of One 3-Axle Road Tractor	108
2007.052	Purchase of One 3-Axle Dump Vehicle	107
2007.053	Purchase of One Water Truck	110
2007.054	Purchase of One Utility Truck	109
2007.055	Purchase of One 2-Axle Road Tractor	106
2007.056	Purchase of One Suction Truck	109
2007.057	Purchase of One 3-Axle Dump Truck	107
2007.058	Purchase of One Water Truck	110
2007.059	Fink Road Landfill Interior Expansion Design	79
2007.060	Fink Road Landfill Interior Expansion Construction	78
2007.061	Parklawn Park Improvements Phase II	91
2007.062	Keyes Storm Drain Improvements Phase II	92
2007.063	Building Maintenance Deferred Maintenance Schedule 2017	204
2007.064	Claribel Road at Coffee Road Traffic Signals	177

# Capital Improvement Projects Eligible For Use of Public Facilities Fees (PFF) Funds

The following projects are identified as eligible for full or partial funding by use of Stanislaus County Public Facilities Fees (PFF). To the extent that they are eligible for PFF funding, these projects include the expansion of existing County-provided services to new population growth. Some of these projects may also include replacement or renovation of existing facilities that is not eligible for use of PFF funding. Please refer to the Stanislaus County Public Facilities Plan Update, Final Report, Adopted by the Board of Supervisors on February 4, 2003.

Projects are listed by "lead department" (the department primarily responsible for directing the project), then by categorization within the Capital Improvement Plan (Approved/Funded; Pending Implementation; Future Master Planned; etc.); and finally by year of implementation.

Project Start / Completion	CIP Proj. Nbr.	Project Title	Page Number
Animal Service	es		
Pending Imp		on	
<b>2007 - 2010</b>	2002.013	Animal Services Facilities Plan Implementation	41
Area Agency o	n Aging		
Future Proje	ct/Pending	g Analysis	
<b>2009 - 2012</b>	2003.017	Mancini Hall Addition	55
Behavioral Hea	alth & Red	covery Services	
Future Proje	ct/Pendino	g Analysis	
<b>2008 - 2010</b>	2002.017	Stanislaus Recovery Center Kitchen	57
<b>2008 - 2012</b>	2002.023	Behavioral Health and Recovery Services Warehouse/Offices	56
<b>2008 - 2012</b>	2002.018	Behavioral Health and Recovery Services New Administrative Office	55
Chief Executive	e Office/C	Capital Projects	
Pending Imp	lementatio	on	
<b>2007 - 2009</b>	2006.234	Build-Out of District Attorney Expansion Space at 12th Street	195
Future Proje	ct/Master	Planned	
<b>2007 - 2010</b>	2001.016	Waterford Partnership City-County Facility	195
Future Proje	ct/Pendino	g Analysis	
<b>2010 - 2015</b>	2006.005	Relocation of Services From County Center II	196
Clerk-Recorde	<u>r</u>		
Future Proje	ct/Pendino	g Analysis	
<b>2008 - 2010</b>	2007.005	Clerk-Recorder/Elections Office Expansion	198
<b>2008 - 2012</b>	2002.108	Elections Warehouse/Office Improvements	198
Cooperative Ex	<u>ktension</u>		
Pending Imp	lementatio	on	
<b>2005 - 2007</b>	2002.052	Agricultural Center Perimeter Parking and Road	68
Parks and Reci	<u>reation</u>		
Approved/Fu	ınded		
<b>2006 - 2010</b>	2002.082	Woodward Reservoir Park Improvements	83

2006 - 2009   2003 - 2035   Empire Neighborhood Park Community Pool   84	Project Start / Completion	CIP Proj. Nbr.	Project Title	Page Number
Future Project Master Planned   1	Pending Im	plementation	on	
■ 2008 - 2015         2002 - 096         Hatch Park Improvements         88           ■ 2010 - 2014         2002 - 096         Hatch Park Improvements         96           ■ 2010 - 2014         2002 - 097         New Sallda Park Development         90           ■ 2010 - 2014         2002 - 093         Shalbh Fishing Access and Riparian Restoration         88           ■ 2012 - 2014         2002 - 093         Shilbh Fishing Access Development         Probation           Fruture Project/Master Planned           ■ 2008 - 2013         2020 - 040         Juvenile Hall Booking/Intake/Reception Areas Redesign/Renovation         43           ■ 2008 - 2013         2020 - 040         Juvenile Hall New Commitment Facility         44           Public Works/Pode Tradic           ■ 2006 - 2008         2005 - 50         SR 219 (Kiernan Avenue) at Carver Road Traffic Signals         103           ■ 2006 - 2008         2005 - 159         SR 219 (Kiernan Avenue) at Carver Road Traffic Signals         103           ■ 2006 - 2008         2005 - 159         SR 219 (Kiernan Avenue) at Ladd Road Traffic Signals         103           ■ 2006 - 2008         2006 - 159         SR 219 (Kiernan Avenue) at Ladd Road Traffic Signals         93           ■ 2006 - 2008         2006 - 159         SR 219 (Kiernan Avenue at Ladd Road Traffic Signals	<b>2006 - 2009</b>	2003.023	Empire Neighborhood Park Community Pool	84
■ 2010 - 2021         2002.09%         Hatch Park Improvements         96           ■ 2010 - 2021         2020.207         New Salda Park Development         90           ■ 2012 - 2014         2002.097         Las Palmas Fishing Access and Riparlan Restoration         88           ■ 2012 - 2014         2002.093         Shiloh Fishing Access Development         91           Future Project/Master Planned           ■ 2008 - 2012         2002.039         Juvenile Hall Booking/Intake/Reception Areas Redesign/Renovation         43           ■ 2008 - 2012         2002.039         Juvenile Hall New Commitment Facility         44           Public Works/Reads and Traffic           Approved/Funder           ■ 2006 - 2008         2006.159         SR 219 (Kiernan Avenue) at Carver Road Traffic Signals         103           ■ 2006 - 2008         2006.159         SR 219 (Kiernan Avenue) at Tulfy Road Traffic Signals         103           ■ 2006 - 2008         2006.159         SR 219 (Kiernan Avenue) at Tulfy Road Traffic Signals         103           ■ 2006 - 2008         2006.159         Hatch Road Widening - Phase 1 - Turn Lanes         95           ■ 2007 - 2008         2006.086         Albers Road at Miller Road Traffic Signals         94           ■ 2007 - 2008         2006.089         Geer Road	Future Proje	ect/Master	Planned	
■ 2010 - 2014         2002 .097         Les Palmas Fishing Access and Riparian Restoration         88           ■ 2012 - 2012         2002 .093         Shiloh Fishing Access Development         97           Probation           Future Project/Master Planned           ■ 2008 - 2012         2002 .039         Juvenile Hall Booking/Intake/Reception Areas Redesign/Renovation         43           ■ 2008 - 2013         2002 .040         Juvenile Hall New Commitment Facility         44           Public Works/Roads and Traffic           Approved/Funded           ■ 2006 - 2008         2005 .158         SR 219 (Kiernan Avenue) at Carver Road Traffic Signals         103           ■ 2006 - 2008         2006 .159         SR 219 (Kiernan Avenue) at Tully Road Traffic Signals         103           ■ 2006 - 2008         2006 .159         SR 219 (Kiernan Avenue) at Tully Road Traffic Signals         93           ■ 2006 - 2008         2006 .159         Albers Road at Milbers Road Traffic Signals         93           ■ 2006 - 2008         2006 .159         Hatch Road Widening Phase 1 Turn Lanes         96           ■ 2007 - 2008         2006 .159         Las Palmas Avenue at Lafd Road Traffic Signals         96           ■ 2007 - 2008         2006 .191         Las Palmas Avenue at Sycamore Avenue Traffic Signals <td><b>2008 - 2015</b></td> <td>2002.085</td> <td>Modesto Reservoir Park Improvements</td> <td>88</td>	<b>2008 - 2015</b>	2002.085	Modesto Reservoir Park Improvements	88
2010 - 2020   2002 .087   As Palmas Fishing Access and Riparian Restoration   91	<b>2009 - 2020</b>	2002.096	Hatch Park Improvements	86
Probation         Future Project/Master Planned         2008 - 2012   2002.039         Juvenile Hall Booking/Intake/Reception Areas Redesign/Renovation         43           ■ 2008 - 2012   2002.039         Juvenile Hall New Commitment Facility         43           ■ 2008 - 2013   2002.040         Juvenile Hall New Commitment Facility         44           Approved / Furure           ■ 2008 - 2018   2002.040         SR 219 (Kiernan Avenue) at Carver Road Traffic Signals         103           ■ 2006 - 2008   2006   2006   80         SR 219 (Kiernan Avenue) at Tully Road Traffic Signals         103           ■ 2006 - 2008   2006   2006   60         Albers Road at Milnes Road Traffic Signals         103           ■ 2006 - 2008   2006   2006   60         Albers Road at Milnes Road Traffic Signals         93           ■ 2006 - 2008   2006   200	<b>2010 - 2014</b>	2002.079	New Salida Park Development	90
Future Project//Master Planned           ■ 2008 - 2012   2002.039   Juvenille Hall Booking/Intake/Reception Areas Redesign/Renovation   43           ■ 2008 - 2013   2002.040   Juvenille Hall New Commitment Facility   44           Public Works/ Jovenses and Traffic           Approved/Funder           ■ 2006 - 2008   2006   58         SR 219 (Klernan Avenue) at Carver Road Traffic Signals   103           ■ 2006 - 2008   2006   59         SR 219 (Klernan Avenue) at Tully Road Traffic Signals   103           ■ 2006 - 2008   2006   60         Albers Road at Milnes Road Traffic Signals   93           ■ 2006 - 2008   2006   60         Albers Road at Milnes Road Traffic Signals   93           ■ 2006 - 2008   2006   60         Albern Avenue at Ladd Road Traffic Signals   98           ■ 2007 - 2008   2006   60         Beer Road at Service Road Traffic Signals   94           ■ 2007 - 2008   2006   60         Las Palmas Avenue at Elm Avenue Traffic Signals   96           ■ 2007 - 2008   2006   60         Las Palmas Avenue at Sycamore Avenue Traffic Signals   97           ■ 2007 - 2008   2006   60         Lester Road at Main Street/Monte Vista Traffic Signals   97           ■ 2007 - 2008   2006   60         Santa Fe Avenue at Hatch Road Traffic Signals   96           ■ 2008 - 2001   2006   60         Santa Fe Avenue at Hatch Road Traffic Signals   96           ■ 2008 - 2010   2006   60         Santa Fe Avenue at Hatch Road Traffic Signals   96	<b>2010 - 2020</b>	2002.087	Las Palmas Fishing Access and Riparian Restoration	88
Future Project/Master Planned           ■ 2008 - 2012   2002 039   Juvenile Hall Booking/Intake/Reception Areas Redesign/Renovation   43           ■ 2008 - 2013   2002 040   Juvenile Hall New Commitment Facility   44           Public Works/Roads and Traffic           Approved/Funded           ■ 2006 - 2008   2006 159   58   SR 219 (Kiernan Avenue) at Carver Road Traffic Signals   103           ■ 2006 - 2008   2006 159   58   219 (Kiernan Avenue) at Tully Road Traffic Signals   103           ■ 2006 - 2008   2006 086   Albers Road at Milnes Road Traffic Signals   93           ■ 2006 - 2008   2006 087   59   Hatch Road Widening Phase 1 Turn Lanes   95           ■ 2007 - 2008   2006 080   McHenry Avenue at Ladd Road Traffic Signals   98           ■ 2007 - 2008   2006 080   Geer Road at Service Road Traffic Signals   94           ■ 2007 - 2008   2006 090   Las Palmas Avenue at Elm Avenue Traffic Signals   97           ■ 2007 - 2008   2006 091   Las Palmas Avenue at Sycamore Avenue Traffic Signals   97           ■ 2007 - 2014   2006 121   SR 219 (Kiernan Avenue) Widening Phases 1a & 1b   102           ■ 2008 - 2009   2006 088   Geer Road at Whitmore Avenue Traffic Signals   95           ■ 2008 - 2009   2006 088   Geer Road at Whitmore Avenue Traffic Signals   91           ■ 2008 - 2010   2006 080   Santa Fe Avenue at Hatch Road Traffic Signals   105           ■ 2009 - 2011   2006 081   Santa Fe Avenue at Tuolumne River Bridge Replacement   137           ■ 2009 - 2012   2006 092   Crows Land	<b>2012 - 2014</b>	2002.093	•	91
Future Project/Master Planned           ■ 2008 - 2012   2002 039   Juvenile Hall Booking/Intake/Reception Areas Redesign/Renovation   43           ■ 2008 - 2013   2002 040   Juvenile Hall New Commitment Facility   44           Public Works/Roads and Traffic           Approved/Funded           ■ 2006 - 2008   2006 159   58   SR 219 (Kiernan Avenue) at Carver Road Traffic Signals   103           ■ 2006 - 2008   2006 159   58   219 (Kiernan Avenue) at Tully Road Traffic Signals   103           ■ 2006 - 2008   2006 086   Albers Road at Milnes Road Traffic Signals   93           ■ 2006 - 2008   2006 087   59   Hatch Road Widening Phase 1 Turn Lanes   95           ■ 2007 - 2008   2006 080   McHenry Avenue at Ladd Road Traffic Signals   98           ■ 2007 - 2008   2006 080   Geer Road at Service Road Traffic Signals   94           ■ 2007 - 2008   2006 090   Las Palmas Avenue at Elm Avenue Traffic Signals   97           ■ 2007 - 2008   2006 091   Las Palmas Avenue at Sycamore Avenue Traffic Signals   97           ■ 2007 - 2014   2006 121   SR 219 (Kiernan Avenue) Widening Phases 1a & 1b   102           ■ 2008 - 2009   2006 088   Geer Road at Whitmore Avenue Traffic Signals   95           ■ 2008 - 2009   2006 088   Geer Road at Whitmore Avenue Traffic Signals   91           ■ 2008 - 2010   2006 080   Santa Fe Avenue at Hatch Road Traffic Signals   105           ■ 2009 - 2011   2006 081   Santa Fe Avenue at Tuolumne River Bridge Replacement   137           ■ 2009 - 2012   2006 092   Crows Land	Probation			
2008 - 2012   2002 0.39   Juvenile Hall Booking/Intake/Reception Areas Redesign/Renovation   43     2008 - 2013   2002 0.40   Juvenile Hall New Commitment Facility   44     Public Works/Roads and Traffic Approved/Funded   2006 - 2008   2006 1.59   SR 219 (Klernan Avenue) at Carver Road Traffic Signals   103     2006 - 2008   2006 0.59   SR 219 (Klernan Avenue) at Tuliy Road Traffic Signals   103     2006 - 2008   2006 0.60   Albers Road at Milnes Road Traffic Signals   93     2006 - 2008   2006 0.60   Albers Road at Milnes Road Traffic Signals   96     2007 - 2008   2006 0.83   McHenry Avenue at Ladd Road Traffic Signals   96     2007 - 2008   2006 0.83   McHenry Avenue at Ladd Road Traffic Signals   96     2007 - 2008   2006 0.90   Las Palmas Avenue at Sycamore Avenue Traffic Signals   96     2007 - 2008   2006 0.90   Las Palmas Avenue at Sycamore Avenue Traffic Signals   97     2007 - 2008   2006 0.91   Las Palmas Avenue at Sycamore Avenue Traffic Signals   97     2008 - 2009   2006 0.81   SR 219 (Klernan Avenue) Widening Phases 1a & 1b   102     2008 - 2009   2006 0.81   Geer Road at Whitmore Avenue Traffic Signals   95     2008 - 2009   2006 0.85   Santa Fe Avenue at Hatch Road Traffic Signals   96     2008 - 2009   2006 0.85   Santa Fe Avenue at Hatch Road Traffic Signals   96     2009 - 2010   2006 0.85   Santa Fe Avenue at Hatch Road Traffic Signals   96     2009 - 2011   2006 0.91   Santa Fe Avenue at Tuolumne River Bridge Replacement   137     2009 - 2012   2006 0.92   Crows Landing Road at Grayson Road Traffic Signals   105     2008 - 2010   2006 0.95   Santa Fe Avenue at Tuolumne River Bridge Replacement   137     2009 - 2011   2006 0.95   Crows Landing Road at West Main Avenue Traffic Signals   105     2008 - 2011   2006 0.95   Albers Road Widening Phase 2   147     2009 - 2011   2006 0.95   McHenry Avenue Widening Phase 2   147     2010 - 2012   2000 0.96   McHenry Avenue Widening Phase 2   138     2011 - 2011   2000 0.96   McHenry Avenue Widening Phase 2   157     2011 - 2013   2	<u> </u>	ect/Master	Planned	
Public Works/Roads and Traffic           Approved/Funder           ■ 2006 - 2008         2006.158         SR 219 (Kiernan Avenue) at Carver Road Traffic Signals         103           ■ 2006 - 2008         2006.158         SR 219 (Kiernan Avenue) at Tully Road Traffic Signals         103           ■ 2006 - 2008         2006.159         SR 219 (Kiernan Avenue) at Tully Road Traffic Signals         103           ■ 2006 - 2008         2006.080         Albers Road at Milnes Road Traffic Signals         93           ■ 2006 - 2008         2006.081         McHenry Avenue at Ladd Road Traffic Signals         98           ■ 2007 - 2008         2006.087         Geer Road at Service Road Traffic Signals         94           ■ 2007 - 2008         2006.090         Las Palmas Avenue at Elm Avenue Traffic Signals         97           ■ 2007 - 2008         2006.091         Las Palmas Avenue at Sycamore Avenue Traffic Signals         97           ■ 2007 - 2008         2006.091         Lester Road at Main Street/Monte Vista Traffic Signals         97           ■ 2007 - 2008         2006.091         Lester Road at Main Street/Monte Vista Traffic Signals         95           ■ 2007 - 2008         2006.082         Geer Road at Santa Fe Avenue Traffic Signals         95           ■ 2008 - 2009         2006.088         Geer Road at Santa Fe Avenue	•			43
Public Works/Roads and Traffic           Approved/Funct           ■ 2006 - 2008         2006.158         SR 219 (Klernan Avenue) at Carver Road Traffic Signals         103           ■ 2006 - 2008         2006.159         SR 219 (Klernan Avenue) at Tully Road Traffic Signals         103           ■ 2006 - 2008         2006.086         Albers Road at Milnes Road Traffic Signals         93           ■ 2006 - 2008         2006.095         Hatch Road Widening Phase 1 Turn Lanes         95           ■ 2007 - 2008         2006.097         Geer Road at Service Road Traffic Signals         98           ■ 2007 - 2008         2006.0987         Geer Road at Service Road Traffic Signals         96           ■ 2007 - 2008         2006.090         Las Palmas Avenue at Elm Avenue Traffic Signals         96           ■ 2007 - 2008         2006.091         Las Palmas Avenue at Sycamore Avenue Traffic Signals         97           ■ 2007 - 2008         2006.091         Las Palmas Avenue at Sycamore Avenue Traffic Signals         97           ■ 2007 - 2014         2006.197         Lester Road at Main Street/Monte Vista Traffic Signals         97           ■ 2008 - 2009         2006.088         Geer Road at Santa Fe Avenue Traffic Signals         95           ■ 2008 - 2010         2006.091         Santa Fe Avenue at Hatch Road Traffic Signals				44
Approved/Funded           ■ 2006 - 2008   2006.158   SR 219 (Klernan Avenue) at Carver Road Traffic Signals   103           ■ 2006 - 2008   2006.159   SR 219 (Klernan Avenue) at Tully Road Traffic Signals   103           ■ 2006 - 2008   2006.086   Albers Road at Milnes Road Traffic Signals   93           ■ 2006 - 2008   2006.095   Hatch Road Widening Phase 1 Turn Lanes   95           ■ 2006 - 2008   2006.087   Geer Road at Service Road Traffic Signals   94           ■ 2007 - 2008   2006.097   Geer Road at Service Road Traffic Signals   94           ■ 2007 - 2008   2006.097   Las Palmas Avenue at Elm Avenue Traffic Signals   96           ■ 2007 - 2008   2006.091   Las Palmas Avenue at Sycamore Avenue Traffic Signals   97           ■ 2007 - 2008   2006.121   SR 219 (Kiernan Avenue) Widening Phases 1a & 1b   102           ■ 2008 - 2009   2006.088   Geer Road at Whitmore Avenue Traffic Signals   95           ■ 2008 - 2000   2006.084   Geer Road at Santa Fe Avenue Traffic Signals   94           ■ 2008 - 2010   2006.085   Santa Fe Avenue at Hatch Road Traffic Signals   94           ■ 2008 - 2010   2006.085   Santa Fe Avenue at Hatch Road Traffic Signals   94           ■ 2009 - 2010   2006.095   Crows Landing Road at Grayson Road Traffic Signals   105           ■ 2009 - 2012   2006.096   Crows Landing Road at Grayson Road Traffic Signals   105           ■ 2009 - 2012   2006.096   Crows Landing Road Widening Phase 2   147           ■ 2009 - 2011   2006.055   Albers Road Widening Phase 2   147           ■ 2009 - 2011   200	Public Works	/Doads an	·	
2006 - 2008         2006.158         SR 219 (Kiernan Avenue) at Carver Road Traffic Signals         103           2006 - 2008         2006.159         SR 219 (Kiernan Avenue) at Tully Road Traffic Signals         103           2006 - 2008         2006.086         Albers Road at Milnes Road Traffic Signals         93           2006 - 2008         2006.195         Hatch Road Widening Phase 1 Turn Lanes         95           2006 - 2008         2006.083         McHenry Avenue at Ladd Road Traffic Signals         98           2007 - 2008         2006.090         Las Palmas Avenue at Elm Avenue Traffic Signals         94           2007 - 2008         2006.090         Las Palmas Avenue at Sycamore Avenue Traffic Signals         97           2007 - 2008         2006.091         Las Palmas Avenue at Sycamore Avenue Traffic Signals         97           2007 - 2008         2006.092         Lester Road at Main Street/Monte Vista Traffic Signals         97           2007 - 2008         2006.197         Lester Road at Main Street/Monte Vista Traffic Signals         97           2007 - 2014         2006.121         SR 219 (Kiernan Avenue) Widening Phases 1a & 1b         102           2008 - 2009         2006.088         Geer Road at Whitmore Avenue Traffic Signals         95           2008 - 2009         2006.088         Geer Road at Winter Avenue Traf	·		<del>u Trame</del>	
■ 2006 - 2008         2006 . 159         SR 219 (Kiernan Avenue) at Tully Road Traffic Signals         103           ■ 2006 - 2008         2006 . 806         Albers Road at Milnes Road Traffic Signals         93           ■ 2006 - 2008         2006 . 93         Hatch Road Widening Phase 1 Turn Lanes         95           ■ 2007 - 2008         2006 . 83         McHenry Avenue at Ladd Road Traffic Signals         98           ■ 2007 - 2008         2006 . 097         Las Palmas Avenue at Elm Avenue Traffic Signals         96           ■ 2007 - 2008         2006 . 091         Las Palmas Avenue at Sycamore Avenue Traffic Signals         97           ■ 2007 - 2008         2006 . 091         Las Palmas Avenue at Sycamore Avenue Traffic Signals         97           ■ 2007 - 2014         2006 . 197         Lester Road at Main Street/Monte Vista Traffic Signals         97           ■ 2007 - 2014         2006 . 121         SR 219 (Kiernan Avenue) Widening Phases 1a & 1b         102           ■ 2008 - 2009         2006 . 088         Geer Road at Whitmore Avenue Traffic Signals         95           ■ 2008 - 2010         2006 . 084         Geer Road at Santa Fe Avenue Traffic Signals         101           ■ 2008 - 2010         2006 . 085         Santa Fe Avenue at Tuolumne River Bridge Replacement         137           ■ 2009 - 2010         2006 . 092			SR 219 (Kiernan Avenue) at Carver Road Traffic Signals	103
■ 2006 - 2008         2006.086         Albers Road at Milnes Road Traffic Signals         93           ■ 2006 - 2008         2006.195         Hatch Road Widening Phase 1 Turn Lanes         95           ■ 2006 - 2008         2006.083         McHenry Avenue at Ladd Road Traffic Signals         98           ■ 2007 - 2008         2006.097         Geer Road at Service Road Traffic Signals         94           ■ 2007 - 2008         2006.090         Las Palmas Avenue at Elm Avenue Traffic Signals         96           ■ 2007 - 2008         2006.091         Las Palmas Avenue at Sycamore Avenue Traffic Signals         97           ■ 2007 - 2008         2006.197         Lester Road at Main Street/Monte Vista Traffic Signals         97           ■ 2007 - 2014         2006.121         SR 219 (Kiernan Avenue) Widening Phases 1a & 1b         102           ■ 2008 - 2009         2006.088         Geer Road at Whitmore Avenue Traffic Signals         95           ■ 2008 - 2010         2006.085         Santa Fe Avenue at Hatch Road Traffic Signals         101           ■ 2008 - 2010         2006.085         Santa Fe Avenue at Tuolumne River Bridge Replacement         137           ■ 2009 - 2012         2006.091         Santa Fe Avenue at Tuolumne River Bridge Replacement         137           ■ 2009 - 2012         2006.094         Crows Landing Road at Grays				
■ 2006- 2008         2006.195         Hatch Road Widening Phase 1 Turn Lanes         95           ■ 2006- 2008         2006.083         McHenry Avenue at Ladd Road Traffic Signals         98           ■ 2007- 2008         2006.087         Geer Road at Service Road Traffic Signals         94           ■ 2007- 2008         2006.090         Las Palmas Avenue at Elm Avenue Traffic Signals         96           ■ 2007- 2008         2006.091         Las Palmas Avenue at Sycamore Avenue Traffic Signals         97           ■ 2007- 2014         2006.197         Lester Road at Main Street/Monte Vista Traffic Signals         97           ■ 2007- 2014         2006.121         SR 219 (Kiernan Avenue) Widening Phases 1a & 1b         102           ■ 2008- 2009         2006.088         Geer Road at Santa Fe Avenue Traffic Signals         95           ■ 2008- 2009         2006.084         Geer Road at Santa Fe Avenue Traffic Signals         94           ■ 2008- 2010         2006.095         Santa Fe Avenue at Tuolumne River Bridge Replacement         137           ■ 1997- 2010         2006.091         Santa Fe Avenue at Tuolumne River Bridge Replacement         137           ■ 2009- 2012         2006.092         Crows Landing Road at Grayson Road Traffic Signals         105           ■ 2009- 2012         2006.093         Crows Landing Road at Widening			•	
2006- 2008         2006.083         McHenry Avenue at Ladd Road Traffic Signals         98           2007- 2008         2006.087         Geer Road at Service Road Traffic Signals         94           2007- 2008         2006.090         Las Palmas Avenue at Elm Avenue Traffic Signals         96           2007- 2008         2006.091         Las Palmas Avenue at Sycamore Avenue Traffic Signals         97           2007- 2014         2006.197         Lester Road at Main Street/Monte Vista Traffic Signals         97           2007- 2014         2006.121         SR 219 (Kiernan Avenue) Widening Phases 1a & 1b         102           2008- 2009         2006.088         Geer Road at Santa Fe Avenue Traffic Signals         95           2008- 2010         2006.085         Santa Fe Avenue at Hatch Road Traffic Signals         101           Pending Implementation           1 1997- 2010         2006.085         Santa Fe Avenue at Tuolumne River Bridge Replacement         137           2 2009- 2010         2006.092         Crows Landing Road at Grayson Road Traffic Signals         105           2 2009- 2012         2006.094         Crows Landing Road at West Main Avenue Traffic Signals         105           2 2007- 2008         2006.157         Ladd Road at Carver Road Traffic Signals         156           2 2008- 2010         200			-	
2007 - 2008   2006.087   Geer Road at Service Road Traffic Signals   94     2007 - 2008   2006.090   Las Palmas Avenue at Elm Avenue Traffic Signals   96     2007 - 2008   2006.091   Las Palmas Avenue at Sycamore Avenue Traffic Signals   97     2007 - 2008   2006.091   Lester Road at Main Street/Monte Vista Traffic Signals   97     2007 - 2014   2006.121   SR 219 (Kiernan Avenue) Widening Phases 1a & 1b   102     2008 - 2009   2006.088   Geer Road at Whitmore Avenue Traffic Signals   95     2008 - 2009   2006.084   Geer Road at Santa Fe Avenue Traffic Signals   94     2008 - 2010   2006.085   Santa Fe Avenue at Hatch Road Traffic Signals   101     Pending Implementation   1997 - 2010   2006.085   Santa Fe Avenue at Tuolumne River Bridge Replacement   137     2009 - 2010   2006.092   Crows Landing Road at Grayson Road Traffic Signals   105     2009 - 2012   2006.094   Crows Landing Road at West Main Avenue Traffic Signals   105     2007 - 2008   2006.094   Crows Landing Road at West Main Avenue Traffic Signals   156     2008 - 2010   2006.051   Crows Landing Road Widening Phase 2   147     2008 - 2010   2006.050   Albers Road Widening Phase 2   138     2010 - 2012   2002.344   Santa Fe Avenue at Main Street Traffic Signals   162     2010 - 2012   2002.344   Santa Fe Avenue at Main Street Traffic Signals   162     2011 - 2013   2006.068   McHenry Avenue Widening Phase 2   157     2011 - 2013   2006.069   Carpenter Road Widening Phase 2   157     2011 - 2013   2006.069   Carpenter Road Widening Phase 1   141     2011 - 2013   2006.069   Carpenter Road Widening Phase 1   141     2011 - 2013   2006.069   Carpenter Road Widening Phase 1   141     2011 - 2013   2006.069   Carpenter Road Widening Phase 1   141     2011 - 2013   2006.069   Carpenter Road Widening Phase 1   141     2011 - 2013   2006.069   Carpenter Road Widening Phase 1   141     2011 - 2013   2006.069   Carpenter Road Widening Phase 1   141     2011 - 2013   2006.069   Carpenter Road Widening Phase 1   141     2			-	
■ 2007 - 2008         2006.090         Las Palmas Avenue at Elm Avenue Traffic Signals         96           ■ 2007 - 2008         2006.091         Las Palmas Avenue at Sycamore Avenue Traffic Signals         97           ■ 2007 - 2008         2006.197         Lester Road at Main Street/Monte Vista Traffic Signals         97           ■ 2007 - 2014         2006.121         SR 219 (Kiernan Avenue) Widening Phases 1a & 1b         102           ■ 2008 - 2009         2006.088         Geer Road at Whitmore Avenue Traffic Signals         95           ■ 2008 - 2010         2006.084         Geer Road at Santa Fe Avenue Traffic Signals         94           ■ 2008 - 2010         2006.085         Santa Fe Avenue at Hatch Road Traffic Signals         101           Pending Implementation           ■ 1997 - 2010         2006.091         Santa Fe Avenue at Tuolumne River Bridge Replacement         137           ■ 2009 - 2010         2006.092         Crows Landing Road at Grayson Road Traffic Signals         105           ■ 2009 - 2011         2006.094         Crows Landing Road at West Main Avenue Traffic Signals         105           ■ 2007 - 2008         2006.157         Ladd Road at Carver Road Traffic Signals         156           ■ 2007 - 2018         2006.051         Crows Landing Road Widening Phase 2         147           ■ 2008			-	
■ 2007 - 2008       2006.091       Las Palmas Avenue at Sycamore Avenue Traffic Signals       97         ■ 2007 - 2008       2006.197       Lester Road at Main Street/Monte Vista Traffic Signals       97         ■ 2007 - 2014       2006.121       SR 219 (Kiernan Avenue) Widening Phases 1a & 1b       102         ■ 2008 - 2009       2006.088       Geer Road at Whitmore Avenue Traffic Signals       95         ■ 2008 - 2010       2006.085       Geer Road at Santa Fe Avenue Traffic Signals       94         ■ 2008 - 2010       2006.085       Santa Fe Avenue at Hatch Road Traffic Signals       101         Pending Implementation         ■ 1997 - 2010       2006.091       Santa Fe Avenue at Tuolumne River Bridge Replacement       137         ■ 2009 - 2010       2006.092       Crows Landing Road at Grayson Road Traffic Signals       105         ■ 2009 - 2010       2006.094       Crows Landing Road at West Main Avenue Traffic Signals       105         ■ 2007 - 2008       2006.094       Ladd Road at Carver Road Traffic Signals       156         ■ 2007 - 2008       2006.157       Ladd Road at Carver Road Traffic Signals       156         ■ 2008 - 2010       2006.051       Crows Landing Road Widening Phase 2       147         ■ 2009 - 2011       2006.055       McHenry Avenue Widening Phase 1 <td< td=""><td></td><td></td><td>-</td><td></td></td<>			-	
■ 2007 - 2008         2006.197         Lester Road at Main Street/Monte Vista Traffic Signals         97           ■ 2007 - 2014         2006.121         SR 219 (Kiernan Avenue) Widening Phases 1a & 1b         102           ■ 2008 - 2009         2006.088         Geer Road at Whitmore Avenue Traffic Signals         95           ■ 2008 - 2009         2006.084         Geer Road at Santa Fe Avenue Traffic Signals         94           ■ 2008 - 2010         2006.085         Santa Fe Avenue at Hatch Road Traffic Signals         101           Pending Implementation           ■ 1997 - 2010         2006.091         Santa Fe Avenue at Tuolumne River Bridge Replacement         137           ■ 2009 - 2010         2006.092         Crows Landing Road at Grayson Road Traffic Signals         105           ■ 2009 - 2012         2006.094         Crows Landing Road at West Main Avenue Traffic Signals         105           Future Project/Master Planned           ■ 2007 - 2008         2006.051         Ladd Road at Carver Road Traffic Signals         156           ■ 2008 - 2010         2006.055         Albers Road Widening Phase 2         147           ■ 2008 - 2010         2006.050         Albers Road Widening Phase 1         157           ■ 2010 - 2012         2002.344         Santa Fe Avenue at Main Street Traffic Signals			-	
■ 2007 - 2014       2006.121       SR 219 (Kiernan Avenue) Widening Phases 1a & 1b       102         ■ 2008 - 2009       2006.088       Geer Road at Whitmore Avenue Traffic Signals       95         ■ 2008 - 2009       2006.084       Geer Road at Santa Fe Avenue Traffic Signals       94         ■ 2008 - 2010       2006.085       Santa Fe Avenue at Hatch Road Traffic Signals       101         Pending Implementation         ■ 1997 - 2010       2006.011       Santa Fe Avenue at Tuolumne River Bridge Replacement       137         ■ 2009 - 2010       2006.092       Crows Landing Road at Grayson Road Traffic Signals       105         ■ 2009 - 2012       2006.094       Crows Landing Road at West Main Avenue Traffic Signals       105         Future Project/Master Planned         ■ 2007 - 2008       2006.157       Ladd Road at Carver Road Traffic Signals       156         ■ 2008 - 2010       2006.051       Crows Landing Road Widening Phase 2       147         ■ 2008 - 2010       2006.055       Albers Road Widening Phase 2       138         ■ 2010 - 2012       2006.055       McHenry Avenue Widening Phase 3       138         ■ 2011 - 2013       2006.068       McHenry Avenue Widening Phase 2       157         ■ 2011 - 2013       2006.069       Carpenter Road Wid			•	
■ 2008 - 2009         2006 .088         Geer Road at Whitmore Avenue Traffic Signals         95           ■ 2008 - 2009         2006 .084         Geer Road at Santa Fe Avenue Traffic Signals         94           ■ 2008 - 2010         2006 .085         Santa Fe Avenue at Hatch Road Traffic Signals         101           Pending Implementation           ■ 1997 - 2010         2006 .011         Santa Fe Avenue at Tuolumne River Bridge Replacement         137           ■ 2009 - 2010         2006 .092         Crows Landing Road at Grayson Road Traffic Signals         105           ■ 2009 - 2012         2006 .094         Crows Landing Road at West Main Avenue Traffic Signals         105           Future Project/Master Planned           ■ 2007 - 2008         2006 .051         Ladd Road at Carver Road Traffic Signals         156           ■ 2007 - 2008         2006 .051         Crows Landing Road Widening Phase 2         147           ■ 2008 - 2010         2006 .051         Crows Landing Road Widening Phase 2         138           ■ 2009 - 2011         2006 .055         McHenry Avenue Widening Phase 1         157           ■ 2010 - 2012         2002 .344         Santa Fe Avenue at Main Street Traffic Signals         162           ■ 2011 - 2013         2006 .053         Albers Road Widening Phase 2         157 <td></td> <td></td> <td>-</td> <td></td>			-	
■ 2008 - 2009         2006.084         Geer Road at Santa Fe Avenue Traffic Signals         94           ■ 2008 - 2010         2006.085         Santa Fe Avenue at Hatch Road Traffic Signals         101           Pending Implementation           ■ 1997 - 2010         2006.091         Santa Fe Avenue at Tuolumne River Bridge Replacement         137           ■ 2009 - 2010         2006.092         Crows Landing Road at Grayson Road Traffic Signals         105           ■ 2009 - 2012         2006.094         Crows Landing Road at West Main Avenue Traffic Signals         105           Future Project/Master Planned           ■ 2007 - 2008         2006.157         Ladd Road at Carver Road Traffic Signals         156           ■ 2008 - 2010         2006.051         Crows Landing Road Widening Phase 2         147           ■ 2008 - 2010         2006.051         Crows Landing Road Widening Phase 2         138           ■ 2009 - 2011         2006.055         McHenry Avenue Widening Phase 1         157           ■ 2010 - 2012         2002.344         Santa Fe Avenue at Main Street Traffic Signals         162           ■ 2011 - 2013         2006.053         Albers Road Widening Phase 3         138           ■ 2011 - 2013         2006.068         McHenry Avenue Widening Phase 1         157				
2008 - 2010       2006.085       Santa Fe Avenue at Hatch Road Traffic Signals       101         Pending Implementation         ■ 1997 - 2010       2006.011       Santa Fe Avenue at Tuolumne River Bridge Replacement       137         ■ 2009 - 2010       2006.092       Crows Landing Road at Grayson Road Traffic Signals       105         ■ 2009 - 2012       2006.094       Crows Landing Road at West Main Avenue Traffic Signals       105         Future Project/Master Planned         ■ 2007 - 2008       2006.157       Ladd Road at Carver Road Traffic Signals       156         ■ 2008 - 2010       2006.051       Crows Landing Road Widening Phase 2       147         ■ 2008 - 2010       2006.050       Albers Road Widening Phase 2       138         ■ 2009 - 2011       2006.065       McHenry Avenue Widening Phase 1       157         ■ 2010 - 2012       2002.344       Santa Fe Avenue at Main Street Traffic Signals       162         ■ 2011 - 2013       2006.068       McHenry Avenue Widening Phase 3       138         ■ 2011 - 2013       2006.069       Carpenter Road Widening Phase 1       141         ■ 2011 - 2013       2006.069       Carpenter Road Widening Phase 1       141         ■ 2011 - 2013       2006.069			ū	
Pending Implementation         ■ 1997 - 2010 2006.011 Santa Fe Avenue at Tuolumne River Bridge Replacement       137         ■ 2009 - 2010 2006.092 Crows Landing Road at Grayson Road Traffic Signals       105         ■ 2009 - 2012 2006.094 Crows Landing Road at West Main Avenue Traffic Signals       105         Future Project/Master Planned         ■ 2007 - 2008 2006.157 Ladd Road at Carver Road Traffic Signals       156         ■ 2008 - 2010 2006.051 Crows Landing Road Widening Phase 2       147         ■ 2008 - 2010 2006.050 Albers Road Widening Phase 2       138         ■ 2009 - 2011 2006.065 McHenry Avenue Widening Phase 1       157         ■ 2010 - 2012 2002.344 Santa Fe Avenue at Main Street Traffic Signals       162         ■ 2010 - 2012 2006.053 Albers Road Widening Phase 3       138         ■ 2011 - 2013 2006.068 McHenry Avenue Widening Phase 2       157         ■ 2011 - 2013 2006.069 Carpenter Road Widening Phase 1       141         ■ 2011 - 2013 2006.069 West Main Avenue at Faith Home Road Traffic Signals       174				
■ 1997 - 2010       2006.011       Santa Fe Avenue at Tuolumne River Bridge Replacement       137         ■ 2009 - 2010       2006.092       Crows Landing Road at Grayson Road Traffic Signals       105         ■ 2009 - 2012       2006.094       Crows Landing Road at West Main Avenue Traffic Signals       105         Future Project/Master Planned         ■ 2007 - 2008       2006.157       Ladd Road at Carver Road Traffic Signals       156         ■ 2008 - 2010       2006.051       Crows Landing Road Widening Phase 2       147         ■ 2008 - 2010       2006.050       Albers Road Widening Phase 2       138         ■ 2009 - 2011       2006.065       McHenry Avenue Widening Phase 1       157         ■ 2010 - 2012       2002.344       Santa Fe Avenue at Main Street Traffic Signals       162         ■ 2010 - 2012       2006.053       Albers Road Widening Phase 3       138         ■ 2011 - 2013       2006.068       McHenry Avenue Widening Phase 2       157         ■ 2011 - 2013       2006.069       Carpenter Road Widening Phase 1       141         ■ 2011 - 2013       2006.198       West Main Avenue at Faith Home Road Traffic Signals       174			•	101
<ul> <li>■ 2009 - 2010 2006.092 Crows Landing Road at Grayson Road Traffic Signals</li> <li>■ 2009 - 2012 2006.094 Crows Landing Road at West Main Avenue Traffic Signals</li> <li>■ 2007 - 2008 2006.157 Ladd Road at Carver Road Traffic Signals</li> <li>■ 2008 - 2010 2006.051 Crows Landing Road Widening Phase 2</li> <li>■ 2008 - 2010 2006.050 Albers Road Widening Phase 2</li> <li>■ 2009 - 2011 2006.065 McHenry Avenue Widening Phase 1</li> <li>■ 2010 - 2012 2002.344 Santa Fe Avenue at Main Street Traffic Signals</li> <li>■ 2011 - 2013 2006.068 McHenry Avenue Widening Phase 3</li> <li>■ 2011 - 2013 2006.069 Carpenter Road Widening Phase 1</li> <li>■ 2011 - 2013 2006.198 West Main Avenue at Faith Home Road Traffic Signals</li> <li>174</li> </ul>				137
■ 2009 - 2012       2006.094       Crows Landing Road at West Main Avenue Traffic Signals       105         Future Project/Master Planned         ■ 2007 - 2008       2006.157       Ladd Road at Carver Road Traffic Signals       156         ■ 2008 - 2010       2006.051       Crows Landing Road Widening Phase 2       147         ■ 2008 - 2010       2006.050       Albers Road Widening Phase 2       138         ■ 2009 - 2011       2006.065       McHenry Avenue Widening Phase 1       157         ■ 2010 - 2012       2002.344       Santa Fe Avenue at Main Street Traffic Signals       162         ■ 2011 - 2012       2006.053       Albers Road Widening Phase 3       138         ■ 2011 - 2013       2006.068       McHenry Avenue Widening Phase 2       157         ■ 2011 - 2013       2006.069       Carpenter Road Widening Phase 1       141         ■ 2011 - 2013       2006.198       West Main Avenue at Faith Home Road Traffic Signals       174			• •	
Future Project/Master Planned         ■ 2007 - 2008   2006.157   Ladd Road at Carver Road Traffic Signals       156         ■ 2008 - 2010   2006.051   Crows Landing Road Widening Phase 2       147         ■ 2008 - 2010   2006.050   Albers Road Widening Phase 2       138         ■ 2009 - 2011   2006.065   McHenry Avenue Widening Phase 1       157         ■ 2010 - 2012   2002.344   Santa Fe Avenue at Main Street Traffic Signals       162         ■ 2010 - 2012   2006.053   Albers Road Widening Phase 3       138         ■ 2011 - 2013   2006.068   McHenry Avenue Widening Phase 2       157         ■ 2011 - 2013   2006.069   Carpenter Road Widening Phase 1       141         ■ 2011 - 2013   2006.198   West Main Avenue at Faith Home Road Traffic Signals       174				
■ 2007 - 2008       2006.157       Ladd Road at Carver Road Traffic Signals       156         ■ 2008 - 2010       2006.051       Crows Landing Road Widening Phase 2       147         ■ 2008 - 2010       2006.050       Albers Road Widening Phase 2       138         ■ 2009 - 2011       2006.065       McHenry Avenue Widening Phase 1       157         ■ 2010 - 2012       2002.344       Santa Fe Avenue at Main Street Traffic Signals       162         ■ 2010 - 2012       2006.053       Albers Road Widening Phase 3       138         ■ 2011 - 2013       2006.068       McHenry Avenue Widening Phase 2       157         ■ 2011 - 2013       2006.069       Carpenter Road Widening Phase 1       141         ■ 2011 - 2013       2006.198       West Main Avenue at Faith Home Road Traffic Signals       174				100
■ 2008 - 2010       2006.051       Crows Landing Road Widening Phase 2       147         ■ 2008 - 2010       2006.050       Albers Road Widening Phase 2       138         ■ 2009 - 2011       2006.065       McHenry Avenue Widening Phase 1       157         ■ 2010 - 2012       2002.344       Santa Fe Avenue at Main Street Traffic Signals       162         ■ 2010 - 2012       2006.053       Albers Road Widening Phase 3       138         ■ 2011 - 2013       2006.068       McHenry Avenue Widening Phase 2       157         ■ 2011 - 2013       2006.069       Carpenter Road Widening Phase 1       141         ■ 2011 - 2013       2006.198       West Main Avenue at Faith Home Road Traffic Signals       174	•			156
■ 2008 - 2010       2006.050       Albers Road Widening Phase 2       138         ■ 2009 - 2011       2006.065       McHenry Avenue Widening Phase 1       157         ■ 2010 - 2012       2002.344       Santa Fe Avenue at Main Street Traffic Signals       162         ■ 2010 - 2012       2006.053       Albers Road Widening Phase 3       138         ■ 2011 - 2013       2006.068       McHenry Avenue Widening Phase 2       157         ■ 2011 - 2013       2006.069       Carpenter Road Widening Phase 1       141         ■ 2011 - 2013       2006.198       West Main Avenue at Faith Home Road Traffic Signals       174			Ç	
■ 2009 - 2011       2006.065       McHenry Avenue Widening Phase 1       157         ■ 2010 - 2012       2002.344       Santa Fe Avenue at Main Street Traffic Signals       162         ■ 2010 - 2012       2006.053       Albers Road Widening Phase 3       138         ■ 2011 - 2013       2006.068       McHenry Avenue Widening Phase 2       157         ■ 2011 - 2013       2006.069       Carpenter Road Widening Phase 1       141         ■ 2011 - 2013       2006.198       West Main Avenue at Faith Home Road Traffic Signals       174			-	
■ 2010 - 2012       2002.344       Santa Fe Avenue at Main Street Traffic Signals       162         ■ 2010 - 2012       2006.053       Albers Road Widening Phase 3       138         ■ 2011 - 2013       2006.068       McHenry Avenue Widening Phase 2       157         ■ 2011 - 2013       2006.069       Carpenter Road Widening Phase 1       141         ■ 2011 - 2013       2006.198       West Main Avenue at Faith Home Road Traffic Signals       174			G .	
■ 2010 - 2012       2006.053       Albers Road Widening Phase 3       138         ■ 2011 - 2013       2006.068       McHenry Avenue Widening Phase 2       157         ■ 2011 - 2013       2006.069       Carpenter Road Widening Phase 1       141         ■ 2011 - 2013       2006.198       West Main Avenue at Faith Home Road Traffic Signals       174				
■ 2011 - 2013       2006.068       McHenry Avenue Widening Phase 2       157         ■ 2011 - 2013       2006.069       Carpenter Road Widening Phase 1       141         ■ 2011 - 2013       2006.198       West Main Avenue at Faith Home Road Traffic Signals       174				
■ 2011 - 2013 2006.069 Carpenter Road Widening Phase 1 141 ■ 2011 - 2013 2006.198 West Main Avenue at Faith Home Road Traffic Signals 174			-	
■ 2011 - 2013 2006.198 West Main Avenue at Faith Home Road Traffic Signals 174			•	
S			· ·	
■ ZUII ZUIS ZUU0.USZ West Wain Widening Prase I 1/5	<b>2011 - 2013</b>	2006.052	West Main Widening Phase 1	175
■ 2011 - 2013 2006.093 Crows Landing Road at Keyes Road Traffic Signals 146		2006.093	-	

Project Start / Completion	CIP Proj. Nbr.	Project Title	Page Number
<b>2011 - 2013</b>	2006.103	Carpenter Road at Grayson Road Traffic Signals	140
<b>2011 - 2014</b>	2006.161	SR 219 (Kiernan Avenue) at SR 99 Structure Improvement	170
<b>2013 - 2015</b>	2006.054	Crows Landing Road Widening Phase 3	147
<b>2013 - 2015</b>	2006.061	Geer Road Widening Phase 1	152
<b>2014 - 2016</b>	2006.056	West Main Widening Phase 2	175
<b>2014 - 2016</b>	2006.104	Carpenter Road at Keyes Road Traffic Signals	140
<b>2014 - 2016</b>	2006.070	Carpenter Road Widening Phase 2	142
<b>2014 - 2016</b>	2006.097	Carpenter Road at West Main Avenue Traffic Signals	141
<b>2014 - 2016</b>	2006.160	SR 219 (Kiernan Avenue) at SR 99 Ramp Improvements	170
<b>2014 - 2017</b>	2006.213	SR 108/120 at Orange Blossom Road Traffic Signals	167
<b>2015 - 2017</b>	2006.107	Carpenter Road at Crows Landing Road Traffic Signals	139
<b>2015 - 2017</b>	2006.057	Crows Landing Road Widening Phase 4	148
<b>2015 - 2017</b>	2006.059	Geer Road Widening Phase 2	152
<b>2016 - 2018</b>	2006.058	West Main Widening Phase 3	176
<b>2016 - 2018</b>	2006.063	Golden State Boulevard Widening: Taylor Road to Keyes Road	153
<b>2016 - 2018</b>	2006.071	Carpenter Road Widening Phase 3	142
<b>2016 - 2018</b>	2006.105	SR 108/120 at Stearns Road Traffic Signals	167
<b>2016 - 2020</b>	2006.214	SR 132 (Maze Boulevard) at River/Kasson Road Traffic Signals	168
<b>2016 - 2020</b>	2006.212	SR 108/120 at Atlas Road Traffic Signals	166
<b>2016 - 2020</b>	2006.106	SR 108/120 at Dillwood Road Traffic Signals	166
<b>2017 - 2019</b>	2006.055	Geer Road Widening Phase 3	153
<b>2017 - 2019</b>	2006.060	Crows Landing Road Widening Phase 5	148
<b>2017 - 2023</b>	2006.204	SR 120 Widening San Joaquin County to Valley Home Road	168
<b>2018 - 2020</b>	2006.154	West Main Widening Phase 4	176
<b>2018 - 2020</b>	2006.072	Hatch Road Widening Phase 2	154
<b>2019 - 2021</b>	2006.062	Crows Landing Road Widening Phase 6	149
<b>2019 - 2022</b>	2006.100	Faith Home Road at Keyes Road Traffic Signals	150
<b>2019 - 2023</b>	2006.155	SR 99 at Keyes Road Interchange	173
<b>2020 - 2022</b>	2006.073	Santa Fe Avenue Widening Phase 1	163
<b>2020 - 2022</b>	2006.064	Keyes Road Widening: Faith Home Road to Highway 99	156
<b>2020 - 2024</b>	2006.066	Faith Home Road Widening: Keyes to Redwood	151
<b>2020 - 2024</b>	2006.206	SR 99 at Faith Home Road Overcrossing Widening	172
<b>2021 - 2023</b>	2006.075	Santa Fe Avenue Widening Phase 3	164
<b>2021 - 2023</b>	2006.074	Santa Fe Avenue Widening Phase 2	164
<b>2021 - 2023</b>	2006.108	Santa Fe Avenue at Service Road Traffic Signals	163
<b>2021 - 2023</b>	2006.109	Santa Fe Avenue at Keyes Road Traffic Signals	162
<b>2021 - 2023</b>	2006.098	SR 99 at Keyes Road Traffic Signals	174
<b>2021 - 2024</b>	2002.326	SR 33 at Crows Landing Road Traffic Signals	171
<b>2021 - 2024</b>	2006.067	Crows Landing Road Widening Phase 7	149
<b>2022 - 2024</b>	2006.077	Claus Road Widening: Terminal to Claribel Roads	143
<b>2022 - 2024</b>	2006.076	East Avenue Widening: Daubenberger to Gratton Roads	150
<b>2023 - 2024</b>	2006.110	Santa Fe Avenue at East Avenue Traffic Signals	161
<b>2023 - 2028</b>	2006.209	SR 108 Improvements SR 219 (Kiernan Road) to Crane Road	165

	oject art / Completion	CIP Proj. Nbr.	Project Title	Page Number
•	2023 <b>-</b> 2029	2006.207	SR 132 (Yosemite Boulevard) Widening Root Road to Geer Road	169
•	2024 - 2030	2006.208	SR 132 (Yosemite Blvd) Widening Geer/Albers Rd to Reinway Ave	169
	2028 <b>-</b> 2032	2006.205	SR 99 at Hatch Road Overcrossing Improvements	173
	<b>Future Proje</b>	ct/Pendin	g Analysis	
	2008 - 2028	2007.049	North County Transportation Corridor	179
•	2012 <b>-</b> 2016	2002.284	Interstate 5 at Sperry Road Interchange	178
<u>Sh</u>	<u>eriff</u>			
	Pending Imp	lementatio	on	
	2008 - 2009	2006.129	Remodel Evidence Room and Lobby at Sheriff's Operations Center	45
	2008 - 2010	2006.001	Coroner/Public Administrator Facility	44
	<b>Future Proje</b>	ct/Master	Planned	
	2007 - 2010	2007.020	High-Tech Crimes Facility	46
	2007 - 2010	2007.019	Expansion of Law Enforcement Facilities	46
	2008 - 2010	2007.018	Riverbank Joint City-County Law Enforcement Facility	47
	2008 - 2020	2006.004	Public Safety Center Capacity Expansion	47
	<b>Future Proje</b>	ct/Pendin	g Analysis	
	2007 - 2010	2002.356	Patterson Joint City-County Law Enforcement Facility	50
•	2010 <b>-</b> 2012	2007.016	Firearms Range and Facility	48
-	2010 <b>-</b> 2012	2007.017	Emergency Vehicle Operations Driving Course	48

# **Stanislaus County**



Appendices

Stanislaus County Facilities Inventory Deferred Maintenance Projects by Priority

Building	Address	City	Total Building Square Feet *	Occupiable County Square Feet	Vacant County Space	Leased Square Feet	Owned Sq. Ft. Leased Out
OFFICE SPACE							
12th Street Office Building *	832 12th Street	Modesto	89,491	45,000	5,100	-	-
Admin Annex IV (Former B of A)	1021 I Street	Modesto	42,000	42,000	-	-	-
AG Center-Stanislaus Building	3800 Cornucopia Way	Modesto	56,315	56,315	-	-	-
AG Center-Tuolumne Building	3800 Cornucopia Way	Modesto	18,184	-	-	-	18,184
Capital Projects Modular	12th Street	Modesto	2,100	2,100	-	-	_
Center III Building I	917 Oakdale Road	Modesto	23,544	6,278	-	-	17,266
Center III Building II (USPS)	921 Oakdale Rd	Modesto	25,720	-	-	-	25,720
Center IV-Main Building	1716 Morgan Road	Modesto	9,504	9,504	-	-	_
Center V-Juvenile Hall	2215 Blue Gum Avenue	Modesto	81,106	81,106	-	-	_
Children and Families Commission	930 15th Street	Modesto	-	-	-	3,200	-
City/County Emergency Svs Center *	3705 Oakdale Road	Modesto	18,600	9,300	-	-	-
Community Services Agency	251 E Hackett Road	Modesto	252,355	252,355	-	-	_
Community Services Agency-Kinship Center	421 E. Morris Avenue	Modesto	-	-	-	5,950	-
Community Services-StanWorks	2413 3rd Street, Rm D	Hughson	_	_	_	100	_
County Annex VI (Former City Hall)	801 11th Street	Modesto	47,525	47,525	-	_	_
CSA - Public Authority	305 Downey Ave	Modesto		-	-	1,200	_
CSA - Turlock	101 Lander Ave.	Turlock		_	_	15,400	_
Department of Child Support Services	2612 Crows Landing Road	Modesto	_	_	-	35,621	_
Dept of Aging & Veteran Services	121 Downey Ave, Ste 102	Modesto	_	_	-	6,000	_
Eastside Counseling Center	755 S. Yosemite, Ste 106	Oakdale	_	_	-	1,950	_
Empire Community Center	18 S. Abbie	Empire	5,760	1,920	3,840	-	_
Health Services Agency-Medical Arts	700 17th Street	Modesto	18,100	-	18,100	-	-
High Intensity Drug Trafficking Area							
Task Force	442 E. Hackett Road	Modesto	7,200	7,200	-	-	-
HSA Building I	830 Scenic Drive	Modesto	17,100	17,100	-	-	-
HSA Building II	830 Scenic Drive	Modesto	18,423	18,423	-	-	-
HSA Building III	830 Scenic Drive	Modesto	23,387	23,387	-	-	-
HSA Building IV	830 Scenic Drive	Modesto	19,318	19,318	-	-	-
HSA Business Office	1030 Scenic Drive	Modesto	16,252	16,252	-	-	-
HSA Central Unit	830 Scenic Drive	Modesto	84,110	76,610	7,500	-	-
HSA Family Practice	830 Scenic Drive	Modesto	15,667	10,467	5,200	-	-
HSA Public Health	820 Scenic Drive	Modesto	10,439	10,439	-	-	-
Hughson Library / Medical Office	2412 Third Street	Hughson	-	-	-	3,200	-
Law Library	1101 13th Street	Modesto	-	-	-	5,650	-
McHenry Medical Office	1209 Woodrow	Modesto	11,000	11,000	-	-	-
Mental Health	1917 Memorial Drive	Ceres	5,000	5,000	-	-	-
Mental Health Bldg A	800 Scenic Drive	Modesto	1,600	1,600	-	-	-
Mental Health Bldg B	800 Scenic Drive	Modesto	2,452	2,452	-	-	-
Mental Health Bldg C	800 Scenic Drive	Modesto	3,129	3,129	-	-	-
Mental Health Bldg D	800 Scenic Drive	Modesto	3,004	3,004	-	-	-
Mental Health Bldg E	800 Scenic Drive	Modesto	2,856	2,856	•	-	-
Mental Health Bldg F	800 Scenic Drive	Modesto	3,617	3,617	•	-	-
Mental Health Bldg G	800 Scenic Drive	Modesto	2,567	2,567	•	-	-
Mental Health Bldg H	800 Scenic Drive	Modesto	1,600	1,600	•	-	-
Mental Health Bldg I	800 Scenic Drive	Modesto	2,789	2,789	•	-	-
Modesto Counseling Center	1100 Kansas Ave	Modesto	-	-	-	2,400	-

Building	Address	City	Total Building Square Feet *	Occupiable County Square Feet	Vacant County Space	Leased Square Feet	Owned Sq. Ft. Leased Out
Modesto Main Library	1500 I Street	Modesto	62,000	62,000	-	-	-
Newman Branch Library	1305 Kern	Newman	2,613	2,613	-	-	-
Oakdale Branch Library	151 S. 1st Avenue	Oakdale	6,500	6,500	-	-	-
Oakdale Prenatal & Women's Health	190 S Oak Avenue	Oakdale	-	-	-	1,500	-
Paradise Medical Office	401 Paradise Road	Modesto	-	-	-	27,475	-
Patterson Branch Library	46 N. Salado Avenue	Patterson	4,070	4,070	-	-	-
Patterson Counseling	122 S 4th Street	Patterson	-	-	-	2,006	-
Patterson Yard-Public Works	301 South 1st Street	Patterson	800	800	-	-	-
Riverbank Branch Library	3442 Santa Fe	Riverbank	3,594	3,594	-	-	-
Ronda Ousdahl Wellness Recovery	1006 H Street	Modesto	5,800	5,800	-	_	-
Salida Regional Library	4385 Sisk Road	Modesto	61,000	52,000	9,000	-	-
Stanislaus County Job Center	1207   Street	Modesto	12,500	12,500	-	-	-
Stanislaus Recovery Center	1904 Richland Drive	Ceres	29,813	29,813	-	-	-
Teen Drop In Center	1208 9th Street	Modesto	-	-	-	1,800	-
Tenth Street Place *	1010 10th Street	Modesto	206,466	102,544		-	_
Turlock Branch Library	550 Minaret Avenue	Turlock	10,000	10,000	_	_	_
Turlock Counseling Center	2101 Geer Road Suite 120	Turlock	-	-	_	4,396	_
Turlock Medical Office	800 Delbon Ave. #A	Turlock	_	_	_	4,600	_
Turlock Superior Court	300 Starr	Turlock	4,068	4,068	-	-	_
Waterford Branch Library	324 F Street	Waterford	3,000	3,000	_	_	_
WIC Hughson	2007 6th Street	Hughson	-	-	_	500	_
WIC Turlock	1125 N Golden State Blvd	Turlock	_		_	4,500	_
WIC-Patterson	600 N 2nd Street, Ste. 6	Patterson	-		_	350	_
Youth and Family	1127 13th Street	Modesto	_	_	-	3,200	_
SUBTOTAL - Office Space			1,354,038	1,091,515	48,740	130,998	61,170
* Total building space includes other ov	wners within a partnership bui	ldina. such			12,1	,	21,112
SPECIALIZED-USE SPACE		3,					
AG Center-Harvest Hall	3800 Cornucopia Way	Modesto	12,544	12,544	-	-	-
Animal Services	2846 Finch Road	Modesto	26,540	26,540	-	-	-
Burbank / Paradise Hall-PAL Program	1325 Beverly Drive	Modesto	3,527	3,527	-	_	-
Center V-Juvenile Hall - Units 3 & 4	2215 Blue Gum Avenue	Modesto	16,500	16,500	-	-	-
Center V-Juvenile Hall - Units 5 & 6	2215 Blue Gum Avenue	Modesto	16,500	16,500	-	-	-
Center V-Juvenile Hall - Units 7 & 8	2215 Blue Gum Avenue	Modesto	16,000	16,500		_	_
Ceres Branch Library	2250 Magnolia	Ceres	5,000	5,000		_	_
Ceres Medical Center Office	3109 Whitmore	Ceres	6,000	6,000		_	_
Ceres Superior Court	2744 2nd Street	Ceres	2,500	2,500		_	_
Coroner	939 Oakdale Rd	Modesto	3,520	3,520		_	_
Courts Building	800   Street	Modesto	106,004	106,004	_	_	_
Denair Branch Library	4801 Kersey	Denair	1,750	1,750	_	_	_
Fink Road Landfill	4000 Fink Road	Crows Landing	500	500	_	_	_
Fleet Services	448 E. Hackett Road	Modesto	13,260	13,260	_	_	_
Gallo Center for the Arts	10th & I Streets	Modesto	90,141	-	_	_	90,141
Grayson Community Center	8900 Laird Street	Grayson	3,150	3,150	-	_	-
Honor Farm	8224 W. Grayson Road	Modesto	37,991	37,871	_	_	_
Honor Farm - Barracks I & II	8224 W. Grayson Road	Modesto	7,836	7,836	-	_	_
Honor Farm - Barracks III	8224 W. Grayson Road	Modesto	4,198	4,198	_	_	_
Honor Farm - Barracks IV	8224 W. Grayson Road	Modesto	8,500	8,500	_	_	_
HOHOL FAIHL - DALIACKS IV	0224 W. Grayson Road	Modesto	0,300	0,500	-	-	-

Building	Address	City	Total Building Square Feet *	Occupiable County Square Feet	Vacant County Space	Leased Square Feet	Owned Sq. Ft. Leased Out
Honor Farm - Clothing Room	8224 W. Grayson Road	Modesto	800	800	-	-	-
Honor Farm - Kitchen	8224 W. Grayson Road	Modesto	4,800	4,800	-	-	-
Honor Farm - Maint. Building	8224 W. Grayson Road	Modesto	853	853	-	-	-
Honor Farm - Medical Trailer	8224 W. Grayson Road	Modesto	500	500	-	-	-
Honor Farm - Old visiting Booth	8224 W. Grayson Road	Modesto	64	64	-	-	-
Honor Farm - Probation trailer	8224 W. Grayson Road	Modesto	720	720	-	-	-
Honor Farm - Programs Trailer	8224 W. Grayson Road	Modesto	1,440	1,440	-	-	-
Honor Farm - Shop	8224 W. Grayson Road	Modesto	4,800	4,800	-	-	-
Honor Farm - Staff Bathroom	8224 W. Grayson Road	Modesto	300	300	-	-	-
Honor Farm - Staff Breakroom	8224 W. Grayson Road	Modesto	720	720	-	-	-
Honor Farm - Staff Locker Room	8224 W. Grayson Road	Modesto	500	500	-	-	-
Honor Farm - Storage Sheds	8224 W. Grayson Road	Modesto	240	240	-	_	-
Honor Farm - Supply/Storage	8224 W. Grayson Road	Modesto	1,600	1,600	-	-	-
HSA-Hughson Clinic	2412 Third Street	Hughson	· -	-		2,750	_
Keyes Branch Library	4420 Maud	Keyes	-	_	_	1,200	_
Mancini Hall	718 Tuolumne Blvd	Modesto	3,824	3,824		-,=	_
Men's Jail	1115 H Street	Modesto	53,208	53,208	_	_	_
Mental Health Treatment Facility	1905 Memorial Dr	Ceres	41,932	-	_	_	41,932
Public Safety Center	200 E Hackett Road	Modesto	218,703	218,703	_	_	-1,502
Public Safety Center Equestrian	200 E Hackett Road	Modesto	755	755			_
Public Safety Center Evidence Bunker	200 E Hackett Road	Modesto	988	988		_	
·	200 E Hackett Road	Modesto	47,580	47,580	-		-
Public Safety Center Laundry & Kitchen Public Safety Center Minimum Housing	200 E Hackett Road	Modesto	47,360	47,360	-	-	-
Unit Ray Simon Criminal Justice Training	200 E Hackett Road	Modesto	35,600	35,600	-	-	-
Center	3805 Cornucopia Way	Modesto	22,615	22,615	-	-	-
Sheriff Hangar #5	Modesto Airport	Modesto	-	-	-	18,000	-
Sheriff's Airport Neighborhood Substation	530 S. Santa Cruz Ave	Modesto	2,490	2,490	-	-	-
Sheriff's Operations Center	250 E. Hackett Road	Modesto Crows	41,616	41,616	-	-	-
Sheriff's Substation-Crows Landing	22113 Highway 33	Landing	-	-	-	300	-
Sheriff's Substation-Denair	4326 E Main Street	Denair	-	-	-	600	-
Sheriff's Substation-Hughson	7018 Pine Street	Hughson	-	-	-	3,000	-
Sheriff's Substation-Keyes	5463 7th Street	Keyes	-	-	-	2,400	-
Sheriff's Substation-Salida	4602 Broadway	Salida	-	-	-	800	-
SO-Bureau of Admin Services	424 E. Hackett Road	Modesto	2,160	2,160	-	-	
SUBTOTAL - Specialized Use Space			870,769	739,076	-	29,050	132,073
SHOP SPACE							
Center IV- Morgan Shop Center IV-Carpenter/Paint Shop	1716 Morgan Road 1716 Morgan Road	Modesto Modesto	8,100 2,740	8,100 2,740	-	-	-
Center IV-Household Hazardous Waste							
Station Center IV-Parking Shed	1716 Morgan Road 1716 Morgan Road	Modesto Modesto	5,547 8,000	5,547 8,000	-	-	-
Center IV-Parks Shop/Pesticide Storage	1716 Morgan Road	Modesto	5,600	5,600	-	-	-
Center IV-Sign Shop	1716 Morgan Road	Modesto	2,500	2,500	-	-	-
Central Services	1018 Scenic Drive	Modesto	7,752	7,752	-	-	-
HSA Shop/Boiler Room	830 Scenic Drive	Modesto	17,320	17,320	-	-	-

Building	Address	City	Total Building Square Feet *	Occupiable County Square Feet	Vacant County Space	Leased Square Feet	Owned Sq. Ft. Leased Out
Oakdale Yard-Public Works	551 Center Street	Oakdale	9,600	9,600	-	_	-
Parks Shop	800 Scenic Drive	Modesto	400	400		_	_
Patterson Yard-Ag Commissioner	301 S 1st Street	Patterson	1,800	1,800	_	_	_
PSC- Maintenance Building	442 E. Hackett Road	Modesto	4,800	4,800	-	_	_
SUBTOTAL - Shop Space			74,159	74,159	-	-	-
WAREHOUSE SPACE							
AG Center-Enclosed Warehouse	3800 Cornucopia Way	Modesto	10,854	10,854	-	-	-
AG Center-Open Warehouse	3800 Cornucopia Way	Modesto	3,810	3,810	-	-	-
Center II Warehouse I	714 Scenic Drive	Modesto	1,200	1,200	-	-	-
Center II Warehouse II	714 Scenic Drive	Modesto	1,200	1,200	-	-	-
Ceres Storage Facility	1900 Memorial Drive	Ceres	34,000	34,000	-	_	-
Purchasing Warehouse I (Elections) Center III	909 County Center III	Modesto	13,600	13,600	-	_	_
SUBTOTAL - Warehouse Space	, , , , , , , , , , , , , , , , , , , ,		64,664	64,664	-	-	-
PARKING GARAGE							
12th Street Parking Garage	826 12th Street	Modesto	242,056	-	-	_	-
SUBTOTAL - Parking Garage			242,056	-	-	-	-
Total Occupied Space (Owned and Lea	sed)		2,765,734	2,129,462			
PARKS (List Only)							
Atlas Park	Atlas Court	Oakdale					
Basso Bridge Fishing Access	Route 132						
Bonita Park	Bonita & I St	Crows Landing					
Bonita Ranch Park	Washington Rd	Keyes					
Burbank-Paradise Park	Beverly Dr.	Modesto					
Country Stone Park	Whiatestone Way	Salida					
County Parks / Reservoirs							
Empire Community Park	5321 Yosemite Blvd	Empire					
Empire Tot Lot	G Street	Empire					
Fairview Park	Modoc Ave	Modesto					
Fox Grove Fishing Access	Geer Rd	Hughson					
Frank Raines	Del Puerto Canyon Rd	Patterson					
Grayson Park	Laird St.	Grayson					
Hatch Park	Jennie Ave	Keyes					
John Murphy Park	Murphy Rd.	Salida					
Kiwanis Camp	Lake Rd						
La Grange OHV	Highway 132	La Grange					
Laird Park	Grayson Rd	Grayson					
Las Palmas Fishing Access	Las Palmas	Patterson					
Leroy F. Fiztsimmons Memorial Park	Amelia St	Grayson					
Modesto Reservoir	18143 Reservoir	Waterford					

			Total Building	Occupiable County	Vacant		Owned Sq. Ft.
Building	Address	City	Square Feet *	Square Feet	County Space	Square Feet	Leased Out
Mono Park	Mono Dr.	Modesto					
Neil Hansen Fishing Access	Sperry Ave	Patterson					
Oregon Drive Park	Oregon Dr.	Modesto					
Orestimba Fishing Access	Orestimba Rd.	Patterson					
Parklawn Park	Parklawn Ave.	Modesto					
Riverdale Fishing Access	Parkdale Dr.	Modesto					
Salida Park	Magnolia St.	Salida					
Segesta Finney Park	Segesta Wy	Salida					
Shilo Fishing Access	Shilo Rd	Modesto					
Sterling Ranch Park	McCauley Ave	Denair					
Turlock Fishing Access	Turlock Lake Rd	Turlock					
United Community Park	Laird St.	Grayson					
Wincanton Park	Wincanton Wy	Salida					
Woodward Reservoir	14528 Twenty six Mile Rd	Oakdale					

Title	Building	Amount
Priority 1 Projects		
Replace Storefront Doors	Admin. Annex IV (Old B of A)	\$20,000.00
Re-roof	Admin. Annex IV (Old B of A)	\$100,000.00
Elevator Safety Single Bottom Cylinders (1 ea.)	Ag. Center (Bldg. A) Stanislaus Bldg.	\$30,000.00
Elevators Modernization	Ag. Center (Bldg. A) Stanislaus Bldg.	\$125,000.00
Re-carpet High Traffic Areas	Ag. Center (Bldg. A) Stanislaus Bldg.	\$30,000.00
Re-carpet Low Traffic Areas	Ag. Center (Bldg. A) Stanislaus Bldg.	\$120,000.00
Re-carpet High Traffic Areas	Ag. Center (Bldg. B) Harvest Hall	\$6,000.00
Install soft water treatment plant for boilers	Ag. Center (Bldg. C) Tuolumne Bldg.	\$2,500.00
Re-carpet High Traffic Areas	Ag. Center (Bldg. C) Tuolumne Bldg.	\$12,000.00
Re-carpet Low Traffic Areas	Ag. Center (Bldg. C) Tuolumne Bldg.	\$48,000.00
HVAC - Replace Exhaust Fans	Animal Services	\$7,000.00
Replace Freezer Coil/Condensing Unit	Animal Services	\$10,000.00
Replace Sump Pumps	Animal Services	\$3,000.00
Overhaul Air Handlers	Center IV Main Building	\$25,000.00
Re-carpet High Traffic Areas	Center IV Main Building	\$6,000.00
Re-carpet Low Traffic Areas	Center IV Main Building	\$29,000.00
Elevator Safety Single Bottom Cylinders (3 ea.)	Community Services Facility	\$85,000.00
Elevators Modernization	Community Services Facility	\$150,000.00
Exterior Painting	Coroner	\$40,000.00
Overlay Flat Roof Areas	Coroner	\$12,000.00
Exterior Painting	County Annex VI (Former City Hall)	\$70,000.00
Overhaul circulation pumps	County Annex VI (Former City Hall)	\$15,000.00
Re-carpet High Traffic Areas	County Annex VI (Former City Hall)	\$175,000.00
Re-carpet Low Traffic Areas	County Annex VI (Former City Hall)	\$75,000.00
Replace chiller	County Annex VI (Former City Hall)	\$300,000.00
Replace HVAC condenser plumbing and pumps	County Annex VI (Former City Hall)	\$150,000.00
Overhaul Central Chiller	Downtown Men's Jail	\$15,000.00
Replace hot water heaters	Downtown Men's Jail	\$60,000.00
Re-roof	Downtown Men's Jail	\$70,000.00
Replace Hot Water Heaters	Fleet Services	\$1,000.00
Exterior Painting Safety Non-Skid Surface on Ramps	Honor Farm	\$3,500.00
Replace domestic water pump, controls and fence	Honor Farm	\$40,000.00
Replace package air conditioners	Honor Farm Barracks 2	\$15,000.00
Re-carpet High Traffic Areas	HSA Building IV	\$15,000.00
Replace 2 HVAC Units	HSA Building IV	\$10,000.00
Replace Exhaust Fans	HSA Building IV	\$6,000.00
Jail Water Softner	Jail (Men's)	\$15,000.00
Energy Saving Lighting Project	Juvenile Justice Center	\$75,000.00
Overhaul Exhaust Fans	Juvenile Justice Center	\$15,000.00
Rebuild sewage grinder	Juvenile Justice Center	\$6,000.00
Re-carpet High Traffic Areas	Juvenile Justice Center	\$60,000.00
Re-carpet Low Traffic Areas	Juvenile Justice Center	\$240,000.00
Replace 8 Package Air Conditioners	Juvenile Justice Center	\$400,000.00
Replace Air Handlers	Juvenile Justice Center	\$1,500,000.00
Replace Elec. Heat Elements Units 3 & 4	Juvenile Justice Center	\$25,000.00
Replace Hot Water Heaters	Juvenile Justice Center	\$30,000.00
Replace Plumbing Fixtures	Juvenile Justice Center	\$75,000.00
Re-roof	Juvenile Justice Center	\$200,000.00
Re-Roof the Training Hall	Juvenile Justice Center	\$12,000.00
Re-carpet High Traffic Areas	Mental Health Complex	\$15,000.00
Replace Hot Water Heaters	Mental Health Complex  Mental Health Complex	\$18,000.00
Replace package HVAC units bldg. A & J	Mental Health Complex  Mental Health Complex	\$20,000.00
Repair Roof	Methadone Clinic	\$7,000.00
Nopuli Nooi	METHADORE OILLIO	Ψ1,000.00

Title	Building	Amount
Install Novar Energy Management System	Modesto Main Library	\$60,000.00
Replace HVAC System	Oakdale Branch Library	\$15,000.00
Overhaul Circulation Pumps	PSC Minimum Facility	\$6,000.00
Re-carpet High Traffic Areas	PSC Minimum Facility	\$50,000.00
Replace Damaged Carpet	PSC Minimum Facility	\$5,000.00
Replace Hot Water Heaters	PSC Minimum Facility	\$10,000.00
Overhaul Circulation Pumps	PSC Support Services	\$10,000.00
Re-carpet High Traffic Areas	PSC Support Services	\$2,500.00
Repair package air conditioner # 2	PSC Support Services	\$2,000.00
Replace Hot Water Heaters	PSC Support Services	\$5,000.00
Replace water softener RESIN tank 1	PSC Support Services	\$12,000.00
Overhaul Air Handlers	Public Health	\$15,000.00
Overhaul Exhaust Fans	Public Health	\$15,000.00
Overlay Roof	Public Health	\$10,000.00
Re-carpet High Traffic Areas	Public Health	\$6,000.00
Elevators Safety Repair Upgrade	Public Safety Center	\$7,000.00
Modify HVAC System Increase capacity	Public Safety Center	\$100,000.00
Overhaul Circulation Pumps	Public Safety Center	\$30,000.00
Re-carpet Low Traffic Areas	Public Safety Center	\$300,000.00
Re-carpet Main Jail Pods	Public Safety Center	\$100,000.00
Replace Water Pressure Reducing Valves	Public Safety Center	\$8,000.00
Install "Muffin Monster" to pregrind materials prior to PSC Lift	,	. ,
Station	Public Safety Center Complex	\$28,065.00
Replace existing controls and pumps on the PSC Domestic	, ,	. ,
Water System	Public Safety Center Complex	\$72,000.00
Re-carpet Low Traffic Areas	Ray Simon Training Center (Classrooms)	\$24,000.00
Slurry, Coat and Re-stripe Parking Lot	Salida Branch Library	\$100,000.00
Elevators Safety Repair Upgrade	Sheriff's Operations Center	\$7,000.00
Overhaul Circulation Pumps	Sheriff's Operations Center	\$10,000.00
Re-carpet High Traffic Areas	Sheriff's Operations Center	\$30,000.00
Replace HVAC systems	Stanislaus Regional 9-1-1	\$80,000.00
Subtotal - Priority 1 Projects	<u> </u>	\$5,713,565.00
•		. , ,
Priority 2 Projects		
Replace Storefront Doors at 801 11th Street	Admin Annex VI (801 11th Street, Former	\$10,000.00
Re-lamp Light Fixtures	Ag. Center (Bldg. B) Harvest Hall	\$5,000.00
Replace Hot Water Heaters	Ag. Center (Bldg. B) Harvest Hall	\$1,200.00
Re-lamp Light Fixtures	Ag. Center (Bldg. C) Tuolumne Bldg.	\$10,000.00
Replace Hot Water Heaters	Ag. Center (Bldg. C) Tuolumne Bldg.	\$1,000.00
Re-lamp Light Fixtures	Ag. Center (Bldg. D) Enclosed Warehouse	\$5,000.00
Re-lamp Light Fixtures	Ag. Center (Bldg. E) Open Warehouse	\$12,000.00
Ag Center Replace storefront doors with ADA doors	Agricultural Center, Stanislaus	\$66,000.00
Overhaul Exhaust Fans	Animal Services	\$2,000.00
Replace store front doors	Animal Services	\$8,000.00
Re-roof	Animal Services	\$50,000.00
Re-lamp Light Fixtures	Center IV Main Building	\$5,000.00
Overhaul Circulation Pumps	Community Services Facility	\$50,000.00
Re-carpet High Traffic Areas	Community Services Facility	\$150,000.00
Re-lamp Light Fixtures	Community Services Facility	\$125,000.00
Replace Hot Water Heater	Community Services Facility	\$25,000.00
Replace soft water Treatment Plant for Boilers	Community Services Facility	\$2,500.00
Replace Package HVAC Unit & Controls	Coroner	\$20,000.00
Overlay Roof	County Annex VI (Former City Hall)	\$50,000.00
Re-carpet High Traffic Areas	Fleet Services	\$6,000.00
		ψ0,000.00

Title	Building	Amount
Re-lamp Light Fixtures	Fleet Services	\$5,000.00
Replace showers & repair flooring	Honor Farm	\$125,000.00
Replace pumps at Honor Farm Lift Station	Honor Farm Shop Complex	\$50,000.00
Replace Package Air Conditioners	HSA Building IV	\$110,000.00
Re-lamp Light Fixtures	Juvenile Justice Center	\$50,000.00
Replace cooling towers	Juvenile Justice Center	\$80,000.00
Overhaul Circulation Pumps	Mental Health Complex	\$5,000.00
Re-lamp Light Fixtures	Mental Health Complex	\$10,000.00
Replace Circulation Pumps	Mental Health Complex	\$10,000.00
Replace Condensing Units	Mental Health Complex	\$90,000.00
Infrared Testing of Electrical Systems	Modesto Main Library	\$2,000.00
Paint Exterior Rear of Building	Modesto Main Library	\$10,000.00
Overhaul Exhaust Fans	PSC Minimum Facility	\$5,000.00
Replace domestic utility water piping	PSC Minimum Facility	\$150,000.00
Re-carpet Low Traffic Areas	Public Health	\$24,000.00
Re-lamp Light Fixtures	Public Health	\$5,000.00
Overhaul central chiller main unit 1	Public Safety Center	\$120,000.00
Re-roof Building A, D, G, and C-Central Corridor	Public Safety Center	\$120,000.00
Re-carpet High Traffic Areas	Ray Simon Training Center (Gym)	\$6,000.00
Re-carpet Low Traffic Areas	Ray Simon Training Center (Gym)	\$24,000.00
Replace Hot Water Heaters	Ray Simon Training Center (Gym)	\$5,000.00
Overlay roof sections 1 and 2	Sheriff's Operations Center	\$50,000.00
Re-carpet Low Traffic Areas	Sheriff's Operations Center	\$120,000.00
Re-lamp Light Fixtures	Sheriff's Operations Center	\$25,000.00
Repair and patch various roof areas	Sheriff's Operations Center	\$6,000.00
Replace hot water heaters 2ea.	Sheriff's Operations Center	\$5,000.00
Retrofit Exterior Lighting	Stanislaus Regional 9-1-1	\$25,000.00
Priority 3 Projects		
Re-carpet	Admin. Annex IV (Old B of A)	\$75,000.00
Replace Vinyl Floor Covering	Admin. Annex IV (Old B of A)	\$50,000.00
Re-lamp Light Fixtures	Ag. Center (Bldg. A) Stanislaus Bldg.	\$25,000.00
Replace Hot Water Heaters	Ag. Center (Bldg. A) Stanislaus Bldg.	\$10,000.00
Replace Vinyl Floor Covering	Ag. Center (Bldg. A) Stanislaus Bldg.	\$15,000.00
Interior Painting	Ag. Center (Bldg. B) Harvest Hall	\$7,500.00
Repair transformer & switchgear	Ag. Center (Bldg. B) Harvest Hall	\$2,500.00
Replace Vinyl Floor Covering	Ag. Center (Bldg. C) Tuolumne Bldg.	\$6,000.00
Paint Exterior of Building	Animal Services	\$20,000.00
Paint Interior of Building	Animal Services	\$15,000.00
Replace Vinyl Floor Covering	Animal Services	\$8,000.00
Replace Roof	Burbank Paradise Hall	\$18,000.00
Replace Plumbing Fixtures	Center IV Main Building	\$7,500.00
Replace Vinyl Floor Covering	Center IV Main Building	\$3,000.00
Replace 6 HVAC units	Central Services	\$36,000.00
Overhaul Exhaust Fans	Community Services Facility	\$38,000.00
Re-lamp Light Fixtures	HSA Building IV	\$10,000.00
Replace Hot Water Heaters	HSA Building IV	\$2,000.00
Replace Vinyl Floor Covering	HSA Building IV	\$6,000.00
Overhaul cooling towers (2)	Juvenile Justice Center	\$120,000.00
Replace Exhaust Fans	Juvenile Justice Center	\$150,000.00
Replace Exhaust Fans Replace Glass Doors		\$150,000.00 \$7,000.00
Replace Exhaust Fans	Juvenile Justice Center	

Title	Building	Amount
Replace roof	Patterson Yard Roads Trailer	\$5,000.00
Replace Pluming Fixtures	PSC Mini Housing Unit	\$25,000.00
Repair Transformer & Switchgear	PSC Minimum Facility	\$9,000.00
Waterproof exterior walls	PSC Minimum Facility	\$15,000.00
Interior Painting Kitchen	PSC Support Services	\$40,000.00
Overhaul Exhaust Fans	PSC Support Services	\$7,500.00
Re-lamp Light Fixtures	PSC Support Services	\$25,000.00
Replace Vinyl Floor Covering	Public Health	\$3,000.00
Re-roof	Public Health	\$20,000.00
Interior Painting	Public Safety Center	\$100,000.00
Overhaul Chiller "I" Pod Unit 2	Public Safety Center	\$80,000.00
Overhaul Exhaust Fans	Public Safety Center	\$20,000.00
Replace Hot Water Heaters	Public Safety Center	\$20,000.00
Re-lamp Light Fixtures	Ray Simon Training Center (Classrooms)	\$5,000.00
Replace Vinyl Floor Covering	Ray Simon Training Center (Classrooms)	\$3,000.00
Re-lamp Light Fixtures	Ray Simon Training Center (Gym)	\$5,000.00
Repair transformer & switchgear	Ray Simon Training Center (Gym)	\$5,000.00
Replace Vinyl Floor Covering	Ray Simon Training Center (Gym)	\$3,000.00
Replace Air Handlers	Salida Branch Library	\$150,000.00
Replace Vinyl Floor Covering	Sheriff's Operations Center	\$15,000.00
Subtotal - Priority 3 Projects	•	\$1,255,000.00
Priority 4 Project		
Exterior Painting	Ag. Center (Bldg. A) Stanislaus Bldg.	\$15,000.00
Interior Painting	Ag. Center (Bldg. A) Stanislaus Bldg.	\$35,000.00
Repair transformer & switchgear	Ag. Center (Bldg. A) Stanislaus Bldg.	\$12,500.00
Exterior Painting	Ag. Center (Bldg. B) Harvest Hall	\$3,500.00
Replace Vinyl Floor Covering	Ag. Center (Bldg. B) Harvest Hall	\$3,000.00
Exterior Painting	Ag. Center (Bldg. C) Tuolumne Bldg.	\$6,000.00
Overhaul Circulation Pumps	Ag. Center (Bldg. C) Tuolumne Bldg.	\$4,000.00
Repair transformer & switchgear	Ag. Center (Bldg. C) Tuolumne Bldg.	\$5,000.00
Exterior Painting	Ag. Center (Bldg. D) Enclosed Warehouse	\$3,000.00
Repair transformer & switchgear	Ag. Center (Bldg. D) Enclosed Warehouse	\$2,500.00
Repair transformer & switchgear	Ag. Center (Bldg. E) Open Warehouse	\$2,000.00
Replace automatic security gate	Animal Services	\$10,000.00
Replace package air conditioners (3ea.)	Animal Services	\$50,000.00
Exterior Painting	Center IV Main Building	\$3,000.00
Interior Painting	Center IV Main Building	\$7,500.00
Repair Transformers & Switchgear	Center IV Main Building	\$2,500.00
Replace Transformers & Switchgear	Center IV Main Building	\$20,000.00
Exterior Painting	Community Services Facility	\$75,000.00
Interior Painting	Community Services Facility	\$190,000.00
Repair Transformer & Switchgear	Community Services Facility	\$65,000.00
Replace Vinyl Floor Covering	Community Services Facility	\$75,000.00
Replace Hot Water Heaters	Coroner	\$1,500.00
Exterior Painting	Fleet Services	\$3,000.00
Interior Painting	Fleet Services	\$7,000.00
Repair transformer & switchgear	Fleet Services	\$2,500.00
Replace Vinyl Floor Covering	Fleet Services	\$3,000.00
Exterior Painting	Mental Health Complex	\$7,000.00
Interior Painting	Mental Health Complex	\$20,000.00
Replace Vinyl Floor Covering	Mental Health Complex	\$6,000.00
Re-lamp Light Fixtures	PSC Minimum Facility	\$15,000.00

Title	Building	Amount
Overlay Roof	Public Safety Center	\$135,000.00
Repair transformer & switchgear	Public Safety Center	\$30,000.00
Interior Painting	Ray Simon Training Center (Gym)	\$7,500.00
Overhaul Circulation Pumps	Ray Simon Training Center (Gym)	\$2,000.00
Overlay roof	Ray Simon Training Center (Modular Class	\$10,000.00
Replace Central Chillers	Salida Branch Library	\$150,000.00
Overhaul Exhaust Fans	Sheriff's Operations Center	\$7,500.00
Subtotal - Priority 4 Projects	•	\$1,009,000.00
Priority 5 Projects		
Electrical - Replace Wiring	Animal Services	\$50,000.00
Replace 1 Package Air Conditioner	Center III, Bldg. II	\$6,000.00
Re-roof	Center III, Bldg. II	\$10,000.00
Replace Electrical Circuit Panels	Center IV Main Building	\$10,000.00
Re-carpet Low Traffic Areas	Community Services Facility	\$600,000.00
Replace Circulation Pump	Coroner	\$2,000.00
Overhaul Exhaust Fans	Fleet Services	\$1,500.00
Replace Sump Pump	HSA Building II	\$2,000.00
Exterior Painting	HSA Building IV	\$6,000.00
Replace Entire HVAC System & Controls	HSA Business Office	\$66,666.00
Interior Painting	HSA Central Unit	\$3,000.00
Replace Vinyl Floor Covering	HSA Central Unit	\$5,000.00
Re-carpet High Traffic Areas	HSA Family Practice	\$10,000.00
Replace Hot Water Heaters	HSA Family Practice	\$1,000.00
Replace Entire HVAC System & Controls	HSA Medical Arts Building	\$330,000.00
Replace Lighting Fixtures	Juvenile Justice Center	\$150,000.00
Replace Vinyl Floor Covering	Juvenile Justice Center	\$30,000.00
Bird Control for 3 Buildings at Ag	Public Safety Center	\$15,000.00
Exterior Painting	Public Safety Center	\$40,000.00
Overhaul Exhaust Fans	Ray Simon Training Center (Classrooms)	\$1,500.00
Repair transformer & switchgear	Ray Simon Training Center (Classrooms)	\$2,500.00
Exterior Painting	Ray Simon Training Center (Gym)	\$3,000.00
Replace Hot Water Heaters	Salida Branch Library	\$1,000.00
Elevators Modernization	Sheriff's Operations Center	\$125,000.00
Replace Circulation Pumps	Sheriff's Operations Center	\$25,000.00
Subtotal - Priority 1 Projects	Chemica Operations Contor	\$1,496,166.00
Priority 6 Projects		
Overhaul Circulation Pumps	Ag. Center (Bldg. A) Stanislaus Bldg.	\$10,000.00
Overhaul Exhaust Fans	Ag. Center (Bldg. A) Stanislaus Bldg.	\$7,500.00
Overhaul Exhaust Fans	Ag. Center (Bldg. B) Harvest Hall	\$1,500.00
Replace Plumbing Fixtures	Ag. Center (Bldg. C) Tuolumne Bldg.	\$15,000.00
Exterior Painting	Ag. Center (Bldg. E) Open Warehouse	\$7,000.00
Asbestos abatement and replace flooring	Animal Services	\$13,000.00
Overhaul Circulation Pumps	Center IV Main Building	\$2,000.00
Replace Vinyl Floor Covering	Coroner	\$12,000.00
Overhaul circulation pumps	Downtown Men's Jail	\$2,000.00
Replace building energy management system (Novar)	Downtown Men's Jail	\$50,000.00
Replace Fixtures	Fleet Services	\$7,000.00
Overhaul Air Handlers	Mental Health Complex	\$90,000.00
Overlay 7 Roofs	Mental Health Complex  Mental Health Complex	\$175,000.00
Replace cooling tower	Modesto Main Library	\$30,000.00
Tropiado doding tower	Modesto Main Library	ψ50,000.00

Title	Building	Amount
Replace Air Handlers	Public Health	\$15,000.00
Replace Exhaust Fans	Public Health	\$10,000.00
Exterior painting	Salida Branch Library	\$75,000.00
Re-roof Section 2 Second Story	Sheriff's Operations Center	\$100,000.00
Subtotal - Priority 6 Projects	•	\$622,000.00
Priority 7 Projects		
Clean Interior Sound Board Walls	Ag. Center (Bldg. B) Harvest Hall	\$10,000.00
Overlay Roof	Ag. Center (Bldg. B) Harvest Hall	\$10,000.00
Replace Hot Water Heaters, Piping, Fixtures	Animal Services	\$81,000.00
Interior Painting	Juvenile Justice Center	\$75,000.00
Store Room Expansion/Addition	Mancini Hall	\$200,000.00
Replace Water Softener RESIN Tank 2	PSC Support Services	\$12,000.00
Replace Sump Pumps	Public Safety Center	\$20,000.00
Subtotal - Priority 7 Projects		\$408,000.00
Priority 8 Projects		
Exterior Painting	Admin. Annex IV (Old B of A)	\$60,000.00
Interior Painting	Admin. Annex IV (Old B of A)	\$100,000.00
Replace Plumbing Fixtures	Ag. Center (Bldg. B) Harvest Hall	\$7,500.00
Interior Painting	Ag. Center (Bldg. C) Tuolumne Bldg.	\$14,000.00
Replace Circulation Pumps	Ag. Center (Bldg. C) Tuolumne Bldg.	\$10,000.00
Overlay Roof	Center III, Bldg. II	\$6,000.00
Re-lamp Light Fixtures	Coroner	\$10,000.00
Replace Electrical Circuit Panels	Coroner	\$30,000.00
Replace Lighting Fixtures	Coroner	\$40,000.00
Upgrade Lighting	Newman Branch Library	\$10,000.00
Upgrade Lighting	Patterson Branch Library	\$15,000.00
Exterior Painting	PSC Minimum Facility	\$20,000.00
Interior Painting	PSC Minimum Facility	\$50,000.00
Replace Circulation Pumps	PSC Minimum Facility	\$20,000.00
Replace Exhaust Fans	PSC Minimum Facility	\$5,000.00
Interior Painting	Public Health	\$7,500.00
Replace Plumbing Fixtures	Public Health	\$7,500.00
Interior Painting	Ray Simon Training Center (Classrooms)	\$7,500.00
Overhaul Exhaust Fans	Ray Simon Training Center (Gym)	\$1,500.00
Replace Circulation Pumps	Ray Simon Training Center (Gym)	\$5,000.00
Replace Exhaust Fans	Ray Simon Training Center (Gym)	\$1,500.00
Replace Plumbing Fixtures	Ray Simon Training Center (Gym)	\$7,500.00
Upgrade Lighting	Riverbank Branch Library	\$10,000.00
Interior Painting	Sheriff's Operations Center	\$50,000.00
Re-roof Section 1 First Story	Sheriff's Operations Center	\$100,000.00
Re-coat roof	Stanislaus Regional 9-1-1	\$15,000.00
Subtotal - Priority 7 Projects		\$610,500.00
Priority 10 Projects		
Silver Coat Roof to extend warranty another 10 years	at 1021 I	
Street	1021   Street	\$100,000.00
Alley Utility Up-Grade	12th & I Office & Parking Structure	\$750,000.00
Elevators Safety Repair Upgrade	Admin. Annex IV (Old B of A)	\$35,000.00
Increase Size of Environmental Control Unit	Admin. Annex IV (Old B of A)	\$10,000.00
Replace Alarm and Control Systems	Admin. Annex IV (Old B of A)	\$22,000.00
Replace Exhaust Fans	Admin. Annex IV (Old B of A)	\$2,000.00
Replace Hot Water Heaters	Admin. Annex IV (Old B of A)	\$1,500.00
- I - I - I - I - I - I - I - I - I - I	,	<b>\$1,000.00</b>

Title	Building	Amount
Replace Lighting Fixtures	Admin. Annex IV (Old B of A)	\$150,000.00
Replace Plumbing Fixtures & Piping	Admin. Annex IV (Old B of A)	\$100,000.00
Replace Two Multizone HVAC Units	Admin. Annex IV (Old B of A)	\$150,000.00
Replace Alarm and Control Systems	Ag. Center (Bldg. A) Stanislaus Bldg.	\$50,000.00
Replace Circulation Pumps	Ag. Center (Bldg. A) Stanislaus Bldg.	\$25,000.00
Replace Deteriorated Plumbing	Ag. Center (Bldg. A) Stanislaus Bldg.	\$125,000.00
Replace Electrical Circuit Panels	Ag. Center (Bldg. A) Stanislaus Bldg.	\$50,000.00
Replace Entire HVAC System & Controls	Ag. Center (Bldg. A) Stanislaus Bldg.	\$500,000.00
Replace Exhaust Fans	Ag. Center (Bldg. A) Stanislaus Bldg.	\$7,500.00
Replace Lighting Fixtures	Ag. Center (Bldg. A) Stanislaus Bldg.	\$75,000.00
Replace Package Air Conditioners	Ag. Center (Bldg. A) Stanislaus Bldg.	\$30,000.00
Replace Plumbing Fixtures	Ag. Center (Bldg. A) Stanislaus Bldg.	\$35,000.00
Replace Transformer & Switchgear	Ag. Center (Bldg. A) Stanislaus Bldg.	\$100,000.00
Re-roof	Ag. Center (Bldg. A) Stanislaus Bldg.	\$100,000.00
Re-carpet Low Traffic Areas	Ag. Center (Bldg. B) Harvest Hall	\$24,000.00
Replace Alarm and Control Systems	Ag. Center (Bldg. B) Harvest Hall	\$12,000.00
Replace Deteriorated Plumbing	Ag. Center (Bldg. B) Harvest Hall	\$25,000.00
Replace Electrical Circuit Panels	Ag. Center (Bldg. B) Harvest Hall	\$12,000.00
Replace Entire HVAC System & Controls	Ag. Center (Bldg. B) Harvest Hall	\$100,000.00
Replace Exhaust Fan	Ag. Center (Bldg. B) Harvest Hall	\$1,500.00
Replace Lighting Fixtures	Ag. Center (Bldg. B) Harvest Hall	\$15,000.00
Replace Package Air Conditioners	Ag. Center (Bldg. B) Harvest Hall	\$10,000.00
Replace Transformer & Switchgear	Ag. Center (Bldg. B) Harvest Hall	\$20,000.00
Re-roof	Ag. Center (Bldg. B) Harvest Hall	\$20,000.00
Overhaul Exhaust Fans	Ag. Center (Bldg. C) Tuolumne Bldg.	\$300.00
Replace Alarm and Control Systems	Ag. Center (Bldg. C) Tuolumne Bldg.	\$20,000.00
Replace Deteriorated Plumbing	Ag. Center (Bldg. C) Tuolumne Bldg.	\$50,000.00
Replace Electrical Circuit Panels	Ag. Center (Bldg. C) Tuolumne Bldg.	\$20,000.00
Replace Entire HVAC System & Controls	Ag. Center (Bldg. C) Tuolumne Bldg.	\$200,000.00
Replace Exhaust Fans	Ag. Center (Bldg. C) Tuolumne Bldg.	\$3,000.00
Replace Lighting Fixtures	Ag. Center (Bldg. C) Tuolumne Bldg.	\$30,000.00
Replace Package Air Conditioners	Ag. Center (Bldg. C) Tuolumne Bldg.	\$15,000.00
Re-roof	Ag. Center (Bldg. C) Tuolumne Bldg.	\$40,000.00
Replace Alarm and Control Systems	Ag. Center (Bldg. D) Enclosed Warehouse	\$10,000.00
Replace Deteriorated Plumbing	Ag. Center (Bldg. D) Enclosed Warehouse	\$25,000.00
Replace Electrical Circuit Panels	Ag. Center (Bldg. D) Enclosed Warehouse	\$10,000.00
Replace Lighting Fixtures	Ag. Center (Bldg. D) Enclosed Warehouse	\$15,000.00
Replace Transformer & Switchgear	Ag. Center (Bldg. D) Enclosed Warehouse	\$20,000.00
Re-roof	Ag. Center (Bldg. D) Enclosed Warehouse	\$20,000.00
Replace Alarm and Control Systems	Ag. Center (Bldg. E) Open Warehouse	\$25,000.00
Replace Deteriorated Plumbing	Ag. Center (Bldg. E) Open Warehouse	\$12,000.00
Replace Electrical Circuit Panels	Ag. Center (Bldg. E) Open Warehouse	\$25,000.00
Replace Lighting Fixtures	Ag. Center (Bldg. E) Open Warehouse	\$30,000.00
Replace Transformer & Switchgear	Ag. Center (Bldg. E) Open Warehouse	\$50,000.00
Re-roof	Ag. Center (Bldg. E) Open Warehouse	\$50,000.00
Animal Services Replace Sewage Lift Pump	Animal Services	\$51,000.00
Electrical - Re-lamp	Animal Services	\$5,000.00
Electrical - Replace Lighting Fixtures	Animal Services	\$10,000.00
Overlay Roof	Animal Services	\$15,000.00
Clean, Patch and Seal Building 4 Roof, 820 Scenic	Building 4	\$37,000.00
Exterior Painting	Center III, Bldg. I	\$20,000.00
Interior Painting	Center III, Bldg. I	\$20,200.00
Overhaul Exhaust Fans	Center III, Bldg. I	\$1,800.00
Overlay Roof	Center III, Bldg. I	\$4,500.00

Title	Building	Amount
Re-carpet High Traffic Areas	Center III, Bldg. I	\$2,500.00
Re-lamp Light Fixtures	Center III, Bldg. I	\$2,100.00
Repair Roof	Center III, Bldg. I	\$40,000.00
Replace Alarm and Control Systems	Center III, Bldg. I	\$4,500.00
Replace Building Monitor System	Center III, Bldg. I	\$8,500.00
Replace Circulation Pumps	Center III, Bldg. I	\$2,100.00
Replace Deteriorated Plumbing	Center III, Bldg. I	\$10,000.00
Replace Electrical Circuit Panels	Center III, Bldg. I	\$4,500.00
Replace Entire HVAC System & Controls	Center III, Bldg. I	\$42,000.00
Replace Exhaust Fans	Center III, Bldg. I	\$1,800.00
Replace Hot Water Heater	Center III, Bldg. I	\$500.00
Replace Lighting Fixtures	Center III, Bldg. I	\$6,300.00
Replace Package Air Conditioners (15 units)	Center III, Bldg. I	\$86,000.00
Replace Plumbing Fixtures	Center III, Bldg. I	\$3,100.00
Replace Transformer & Switchgear	Center III, Bldg. I	\$8,500.00
Replace Vinyl Floor Covering	Center III, Bldg. I	\$1,200.00
Re-roof	Center III, Bldg. I	\$9,000.00
Exterior Painting	Center III, Bldg. II	\$2,000.00
Interior Painting	Center III, Bldg. II	\$20,200.00
Overhaul Exhaust Fans	Center III, Bldg. II	\$700.00
Re-carpet High Traffic Areas	Center III, Bldg. II	•
Re-carpet Low Traffic Areas	Center III, Bldg. II	\$3,000.00 \$12,000.00
Re-lamp Light Fixtures	Center III, Bldg. II	\$2,500.00
Replace 16 Package Air Conditioners	Center III, Bldg. II	\$80,000.00
Replace 9 A/C Units	. •	
Replace Alarm and Control Systems	Center III, Bldg. II Center III, Bldg. II	\$40,000.00 \$5,000.00
Replace Building Monitor System	. •	\$10,000.00
Replace Deteriorated Plumbing	Center III, Bldg. II Center III, Bldg. II	\$11,000.00
Replace Electrical Circuit Panels	Center III, Bldg. II	\$5,000.00
Replace Entire HVAC System & Controls	Center III, Bldg. II	\$44,000.00
Replace Exhaust Fans	Center III, Bldg. II	\$2,000.00
Replace Hot Water Heater	Center III, Bldg. II	\$600.00
Replace Lighting Fixtures	Center III, Bldg. II	\$7,000.00
Replace Plumbing Fixtures	Center III, Bldg. II	\$4,000.00
Replace Transformers & Switchgear	Center III, Bldg. II	\$50,000.00
Replace UPS Batteries	Center III, Bldg. II	\$15,000.00
Replace Vinyl Floor Covering	Center III, Bldg. II	\$2,000.00
Overhaul Exhaust Fans	Center IV Main Building	\$1,500.00
Overlay Roof	Center IV Main Building	\$10,000.00
Replace Air Handlers	Center IV Main Building	\$25,000.00
Replace Alarm and Control Systems	Center IV Main Building	\$10,000.00
Replace Circulation Pumps	Center IV Main Building	\$5,000.00
Replace Condensing Units	Center IV Main Building	\$20,000.00
Replace Deteriorated Plumbing	Center IV Main Building	\$25,000.00
Replace Entire HVAC System & Controls	Center IV Main Building	\$100,000.00
Replace Exhaust Fans	Center IV Main Building	\$1,500.00
Replace Lighting Fixtures	Center IV Main Building	\$15,000.00
Re-roof	Center IV Main Building	\$200,000.00
Re-roof	Central Services	\$15,000.00
Install Novar-HVAC computer	Community Services Facility	\$3,900.00
Repair Roof	Community Services Facility	\$80,000.00
Replace Alarm and Control System	Community Services Facility	\$250,000.00
Replace Circulation Pumps	Community Services Facility	\$125,000.00
Replace Deteriorated Plumbing	Community Services Facility  Community Services Facility	\$750,000.00
Topiaco Dotolloratoa Flambilig	Community Convided Lability	ψ, 50,000.00

Title	Building	Amount
Replace Electrical Wiring	Community Services Facility	\$250,000.00
Replace Elevator Controls	Community Services Facility	\$500,000.00
Replace Emergency Generator	Community Services Facility	\$125,000.00
Replace Entire HVAC System & Controls	Community Services Facility	\$2,500,000.00
Replace evaporative cooler	Community Services Facility	\$3,600.00
Replace Exhaust Fans	Community Services Facility	\$45,000.00
Replace Lighting Fixtures	Community Services Facility	\$375,000.00
Replace Package Air Conditioners	Community Services Facility	\$150,000.00
Replace Plumbing Fixtures	Community Services Facility	\$190,000.00
Replace Sump Pumps	Community Services Facility	\$25,000.00
Replace Transformer & Switchgear	Community Services Facility	\$500,000.00
Re-roof	Community Services Facility	\$500,000.00
Retrofit/Upgrade A/C Units	Community Services Facility	\$100,000.00
Replace asphalt in areas as needed, seal and stripe lot	•	
Coroner Facility	Coroner	\$10,000.00
Replace Split System AC unit	Coroner	\$25,000.00
Re-roof	Coroner	\$70,000.00
Elevators Safety Repair Upgrade	County Annex VI (Former City Hall)	\$5,000.00
Interior Painting	County Annex VI (Former City Hall)	\$100,000.00
Overhaul Air Handlers	County Annex VI (Former City Hall)	\$25,000.00
Overhaul Cooling Tower	County Annex VI (Former City Hall)	\$15,000.00
Overhaul Exhaust Fans	County Annex VI (Former City Hall)	\$5,000.00
Replace Air Handlers	County Annex VI (Former City Hall)	\$250,000.00
Replace Alarm and Control Systems	County Annex VI (Former City Hall)	\$25,000.00
Replace Electrical Circuit Panels	County Annex VI (Former City Hall)	\$150,000.00
Replace Elevator Controls	County Annex VI (Former City Hall)	\$150,000.00
Replace Exhaust Fans	County Annex VI (Former City Hall)	\$25,000.00
Replace Hot Water Heaters	County Annex VI (Former City Hall)	\$5,000.00
Replace Plumbing Fixtures	County Annex VI (Former City Hall)	\$100,000.00
Replace Sewer Sump Pump	County Annex VI (Former City Hall)	\$30,000.00
Replace Vinyl Floor Covering	County Annex VI (Former City Hall)	\$30,000.00
Re-roof	County Annex VI (Former City Hall)	\$100,000.00
Replace Alarm and Control Systems	Fleet Services	\$10,000.00
Replace Electrical Circuit Panels	Fleet Services	\$20,000.00
Replace Exhaust Fans	Fleet Services	\$1,500.00
Replace Lighting Fixtures	Fleet Services	\$15,000.00
Replace Package Air Conditioners	Fleet Services	\$5,000.00
Replace Piping	Fleet Services	\$20,000.00
Replace Sump Pumps	Fleet Services	\$10,000.00
Replace Transformer & Switchgear	Fleet Services	\$20,000.00
Re-roof	Fleet Services	\$20,000.00
Replace Roof on Barracks 3	Honor Farm	\$25,000.00
Replace Vehicle Entry Gate	Honor Farm	\$5,000.00
Overhaul Circulation Pumps	HSA Family Practice	\$3,000.00
Overlay Roof	HSA Family Practice	\$16,000.00
Replace Circulation Pumps	HSA Family Practice	\$8,000.00
Replace Electric Circuit Panels	HSA Family Practice	\$16,000.00
Replace Exhaust Fans	HSA Family Practice	\$22,000.00
Replace HVAC Unit	HSA Family Practice	\$18,000.00
Replace Lighting Fixtures	HSA Family Practice	\$25,000.00
Replace Vinyl Floor Covering	HSA Family Practice	\$5,000.00
Exterior Painting	Juvenile Justice Center	\$30,000.00
Overhaul Circulation Pumps	Juvenile Justice Center	\$80,000.00
Replace Alarm and Control Systems	Juvenile Justice Center	\$100,000.00
. top. accor manni and control cyclomo	Caronino Cacado Conto	Ψ100,000.00

Title	Building	Amount
Replace Chiller Units	Juvenile Justice Center	\$130,000.00
Replace Emergency Generator	Juvenile Justice Center	\$50,000.00
Replace Emergency Generator (new addition)	Juvenile Justice Center	\$50,000.00
Replace Sump Pumps	Juvenile Justice Center	\$10,000.00
Overhaul Exhaust Fans	Mental Health Complex	\$20,000.00
Replace Deteriorated Plumbing	Mental Health Complex	\$60,000.00
Replace Exhaust Fans	Mental Health Complex	\$36,000.00
Replace Lighting Fixtures	Mental Health Complex	\$40,000.00
Replace Plumbing Fixtures	Mental Health Complex	\$20,000.00
Re-roof 7 Buildings	Mental Health Complex	\$350,000.00
Replace 2 A/C Unit	Newman Branch Library	\$15,000.00
Replace 3 A/C Units	Paterson Branch Library	\$20,000.00
Replace Front Glass Doors	Patterson Branch Library	\$4,000.00
Re -Roof Minimum Housing	PSC Mini Housing Unit	\$57,000.00
Overlay Roof	PSC Minimum Facility	\$30,000.00
Replace Alarm and Control Systems	PSC Minimum Facility	\$35,000.00
Replace Electrical Wiring	PSC Minimum Facility	\$35,000.00
Replace Emergency Generator	PSC Minimum Facility	\$50,000.00
Replace Entire HVAC System & Controls	PSC Minimum Facility	\$300,000.00
Replace Lighting Fixtures	PSC Minimum Facility	\$50,000.00
Replace Package Air Conditioners	PSC Minimum Facility	\$20,000.00
Replace Transformer & Switchgear	PSC Minimum Facility	\$7,000.00
Exterior Painting	PSC Support Services	\$15,000.00
Replace Alarm and Control Systems	PSC Support Services	\$50,000.00
Replace Circulation Pumps	PSC Support Services	\$25,000.00
Replace Deteriorated Plumbing	PSC Support Services	\$125,000.00
Replace Electrical Circuit Panels	PSC Support Services	\$50,000.00
Replace Emergency Generator	PSC Support Services	\$25,000.00
Replace Entire HVAC System & Controls	PSC Support Services	\$500,000.00
Replace Exhaust Fans	PSC Support Services	\$7,500.00
Replace Lighting Fixtures	PSC Support Services	\$75,000.00
Replace Package Air Conditioners	PSC Support Services	
Replace Pluming Fixtures	PSC Support Services	\$25,000.00 \$35,000.00
Replace Fransformer & Switchgear	PSC Support Services  PSC Support Services	
Re-roof	PSC Support Services	\$100,000.00 \$100,000.00
Exterior Painting Overhaul Circulation Pumps	Public Health Public Health	\$3,000.00 \$2,000.00
Overlay roof at Public Health Facility		
	Public Health	\$32,000.00
Replace Circulation Pumps	Public Health	\$5,000.00
Replace Electrical Circuit Panels	Public Health	\$10,000.00
Replace Lighting Fixtures	Public Health	\$15,000.00
Replace Piping	Public Health	\$25,000.00
Elevators Modernization	Public Safety Center	\$330,000.00
Overhaul air handlers	Public Safety Center	\$70,000.00
Re-lamp Light Fixtures	Public Safety Center	\$70,000.00
Repair Security Fencing	Public Safety Center	\$3,500.00
Replace Air Handlers	Public Safety Center	\$70,000.00
Replace Alarm and Control Systems	Public Safety Center	\$135,000.00
Replace Electrical Circuit Panels	Public Safety Center	\$135,000.00
Replace Elevator Controls	Public Safety Center	\$270,000.00
Replace Emergency Generator	Public Safety Center	\$68,000.00
Replace Entire HVAC System & Controls	Public Safety Center	\$1,400,000.00
Replace Exhaust Fans	Public Safety Center	\$20,000.00
Replace Lighting Fixtures	Public Safety Center	\$200,000.00

Title	Building	Amount
Replace Plumbing Fixtures	Public Safety Center	\$100,000.00
Replace sewer lift station pump # 1	Public Safety Center	\$45,000.00
Replace sewer lift station pump # 2	Public Safety Center	\$45,000.00
Replace sewer lift station trolley & winch	Public Safety Center	\$10,000.00
Replace Transformer & Switchgear	Public Safety Center	\$270,000.00
Re-roof	Public Safety Center	\$270,000.00
Re-roof building B, E, F, and I	Public Safety Center	\$120,000.00
Overlay Roof at PSC Pods E, F, G, and I	Public Safety Center Complex	\$63,200.00
Re-carpet High Traffic Areas	Ray Simon Center (Classrooms)	\$20,000.00
Exterior Painting	Ray Simon Training Center (Classrooms)	\$3,000.00
Overlay Roof	Ray Simon Training Center (Classrooms)	\$10,000.00
Replace Alarm and Control Systems	Ray Simon Training Center (Classrooms)	\$10,000.00
Replace Electrical Circuit Panels	Ray Simon Training Center (Classrooms)	\$10,000.00
Replace Entire HVAC System & Controls	Ray Simon Training Center (Classrooms)	\$100,000.00
Replace Exhaust Fans	Ray Simon Training Center (Classrooms)	\$1,500.00
Replace Hot Water Heaters	Ray Simon Training Center (Classrooms)	\$2,000.00
Replace Lighting Fixtures	Ray Simon Training Center (Classrooms)	\$15,000.00
Replace Package Air Conditioners	Ray Simon Training Center (Classrooms)	\$20,000.00
Replace Plumbing Fixtures	Ray Simon Training Center (Classrooms)	\$7,500.00
Re-roof	Ray Simon Training Center (Classrooms)	\$20,000.00
Replace Alarm and Control Systems	Ray Simon Training Center (Gym)	\$10,000.00
Replace Deteriorated Plumbing	Ray Simon Training Center (Gym)	\$25,000.00
Replace Electrical Circuit Panels	Ray Simon Training Center (Gym)	\$10,000.00
Replace Entire HVAC System & Controls	Ray Simon Training Center (Gym)	\$100,000.00
Replace Lighting Fixtures	Ray Simon Training Center (Gym)	\$15,000.00
Replace Package Air Conditioners	Ray Simon Training Center (Gym)	\$10,000.00
Replace Transformer & Switchgear	Ray Simon Training Center (Gym)	\$20,000.00
Re-roof	Ray Simon Training Center (Gym)	\$20,000.00
Replace 1 A/C Unit	Riverbank Branch Library	\$6,000.00
Interior Painting	Salida Branch Library	\$100,000.00
Overhaul Air Handlers	Salida Branch Library	\$50,000.00
Overhaul Central Chillers	Salida Branch Library	\$36,000.00
Overhaul Cooling Towers	Salida Branch Library	\$25,000.00
Re-carpet	Salida Branch Library	\$100,000.00
Replace Building Monitor System (Alerton)	Salida Branch Library	\$30,000.00
Replace Circulation Pumps	Salida Branch Library	\$30,000.00
Replace Exhaust Fans	Salida Branch Library	\$10,000.00
Replace Vinyl Floor Covering	Salida Branch Library	\$35,000.00
Re-roof	Salida Branch Library	\$120,000.00
Upgrade Lighting	Salida Branch Library	\$50,000.00
Replace 2 Vehicle Gates	Sheriff's Operation Center	\$16,000.00
Replace Entrance Doors with Sliding Type	Sheriff's Operation Center	\$17,000.00
Exterior Painting	Sheriff's Operations Center	\$15,000.00
Repair Transformer & Switchgear	Sheriff's Operations Center	\$12,500.00
Replace Alarm and Control System	Sheriff's Operations Center	\$50,000.00
Replace Deteriorated Plumbing	Sheriff's Operations Center	\$125,000.00
Replace Electrical Wiring	Sheriff's Operations Center	\$50,000.00
Replace Entire HVAC System & Controls	Sheriff's Operations Center	\$500,000.00
Replace Exhaust Fans	Sheriff's Operations Center	\$7,500.00
Replace Lighting Fixtures	Sheriff's Operations Center	\$75,000.00
Replace Package Air Conditioners	Sheriff's Operations Center  Sheriff's Operations Center	\$25,000.00
Replace Pluming Fixtures	Sheriff's Operations Center	\$35,000.00
Replace Transformer & Switchgear	Sheriff's Operations Center	\$100,000.00
Re-roof	Stanislaus Regional 9-1-1	\$150,000.00
1/6-1001	Statilistaus incytotial 3-1-1	φ150,000.00

Title	Building	Amount
Slurry Seal Parking Lots & re-stripe	Stanislaus Regional 9-1-1	\$20,000.00
Energy Saving Lighting Project	Turlock Branch Library	\$30,000.00
Paint Exterior of Building	Turlock Branch Library	\$5,000.00
Replace A/C Units	Turlock Branch Library	\$30,000.00
Replace Exhaust Fans	Turlock Branch Library	\$500.00
Replace Hot Water Heaters	Turlock Branch Library	\$500.00
Replace Vinyl Floor Covering	Turlock Branch Library	\$12,000.00
Re-Roof	Turlock Branch Library	\$50,000.00
Subtotal - Priority 10 Projects		\$21 101 100 00