# THE BOARD OF SUPERVISORS OF THE COUNTY OF STANISLAUS ACTION AGENDA SUMMARY

ACTION AGENDA SUMMA	RY
DEPF Public Works	BOARD AGENDA # C-3
Urgent	AGENDA DATE October 20, 2015
CEO Concurs with Recommendation YES NO (Information Attached)	4/5 Vote Required YES ☐ NO ■
SUBJECT:	
Approval of the Public Access Feasibility Study Prepared Avenue over Tuolumne River Bridge Replacement Projec Agreement with the State Lands Commission	
STAFF RECOMMENDATIONS:	
<ol> <li>Accept the Feasibility Study prepared by Dokken Engineer River Bridge Replacement Project.</li> </ol>	ing for the Santa Fe Avenue over Tuolumne
<ol><li>Find that construction of a public access facility to the Tuol over Tuolumne River Bridge Replacement Project is not feat</li></ol>	· ·
<ol> <li>Determine that a public access facility to the Tuolumne F Tuolumne River Bridge Replacement Project will not be pro</li> </ol>	
	(Continued on Page 2)
FISCAL IMPACT:	
The cost to prepare the Feasibility Study was \$8,000 are engineering contract with Dokken Engineering.	nd was paid through the existing design
The required application fee for the General Lease Agr Commission for the Santa Fe Avenue Bridge over Tuolumne Lands Commission estimated staff time for review of the n non-refundable processing fee).	River is \$3,025 (\$3,000 for California State
BOARD ACTION AS FOLLOWS:	
	<b>No.</b> 2015-483
On motion of Supervisor O'Brien , Second and approved by the following vote,  Ayes: Supervisors: O'Brien, Chiesa, Monteith, DeMartini, and Chairn Noes: Supervisors: None  Excused or Absent: Supervisors: None  Abstaining: Supervisor: None  1) X Approved as recommended  2) Denied  3) Approved as amended  4) Other:	nan Withrow
MOTION:	

Mustani Tennako
Christine Ferraro Tallman, Clerk

ATTEST:

File No.

Approval of the Public Access Feasibility Study Prepared by Dokken Engineering for the Santa Fe Avenue over Tuolumne River Bridge Replacement Project and Approval of a New General Lease Agreement with the State Lands Commission

#### STAFF RECOMMENDATIONS (CONTINUED):

4. Authorize the Director of Public Works to negotiate and execute a new General Lease Agreement with the State Lands Commission.

#### FISCAL IMPACT (CONTINUED):

Any fund not expended by the California State Lands Commission will be refunded. The application fee covers the General Lease Agreement term of 40 years, effective August 19, 2015 through August 18, 2055. The application fee has been paid to the State Lands Commission.

#### **DISCUSSION:**

The California State Lands Commission ("Commission") has jurisdiction and management control over public lands of the State received by the State upon its admission to the United States in 1850 ("sovereign lands"). Generally, these sovereign lands include all ungranted tidelands and submerged lands, beds of navigable rivers, streams, lakes, bays, estuaries, inlets, and straits. The Commission manages these sovereign lands for the benefit of all the people of the State, subject to Public Trust uses. In addition, the State manages land received after Statehood including swamp and overflow lands and schools lands. The Commission's Land Management Division in Sacramento administers the surface leasing, sand and gravel extractions, and dredging or disposal of dredge material on these lands.

As such, the Commission is requiring the County comply with California Streets and Highway Code section 991 which states, "Before any bridge on a county highway is constructed over any navigable river, the Board of Supervisors, after a study and public hearing on the question, shall determine and shall prepare a report on the feasibility of providing public access to the river for recreational purposes and a determination as to whether such public access shall be provided".

The current Santa Fe Avenue Bridge is on a County highway route that crosses the Tuolumne River, which is navigable water way. As a result, California Streets and Highway Code section 991 applies to the bridge replacement project. To satisfy the California Streets and Highway Code Section 991, a Feasibility Study has been prepared by Dokken Engineering.

If public access to the Tuolumne River is to be provided, Public Works will have to amend the approved environmental documents and update environmental permits. Additional right of way will need to be acquired from private property owners, as well as extensive improvements such as; paving, grading, and retaining walls to be constructed to provide Americans with Disabilities Act (ADA) compliant access to the river. The revisions to the environmental documents, additional right of way acquisition, and design changes will delay the project approximately two years, and will cost a minimum of \$550,000. There are currently no additional funds available to pay for these improvements.

Based upon the cost and potential delays, the Feasibility Study concludes that providing public access to the river as a part of the Santa Fe Avenue Bridge Replacement Project is not feasible.

Approval of the Public Access Feasibility Study Prepared by Dokken Engineering for the Santa Fe Avenue over Tuolumne River Bridge Replacement Project and Approval of a New General Lease Agreement with the State Lands Commission

Therefore, Public Works staff recommends that the Board of Supervisors approves the Feasibility Study determination that the construction of a public access facility to the Tuolumne River as part of the Santa Fe Avenue over Tuolumne River Bridge Replacement Project is neither practical nor recommended.

The Commission is requiring the County to execute a new General Lease Agreement to allow the replacement of the Santa Fe Avenue Bridge over the Tuolumne River. A new lease is required as the footprint of the new bridge is wider than the existing bridge. As a result, the County will be encroaching onto more land controlled by the State Lands Commission. The General Lease Agreement is the vehicle used by the state to allow encroachments for bridge crossings over land controlled by the Commission. This lease will be effective on the date of approval by the Board of Supervisors for a term of 40 years. There is a \$3,000 administrative charge for the Commission's staff time and a \$25 non-refundable processing fee.

#### **POLICY ISSUES:**

The recommended actions are consistent with the Board's priorities of providing A Safe and Healthy Community by replacing a functionally obsolete bridge in Stanislaus County.

#### STAFFING IMPACT:

Public Works staff is overseeing the design of this project.

#### **CONTACT PERSON:**

Matt Machado, Public Works Director. Telephone: (209) 525-4153.

#### ATTACHMENTS:

- 1. Resolution Authorizing the General Lease
- 2. State Lands Commission General Lease Agreement
- 3. Public Access Feasibility Study

SC:djd

L:\BRIDGES\9254 SANTA FE-TUOLUMNE\Design\BOS\9254-BOS Item 10-27-15

# THE BOARD OF SUPERVISORS OF THE COUNTY OF STANISLAUS STATE OF CALIFORNIA

Date: October 20, 2015			2015-483
_	)'Brien	Seconded by Supervisor	Monteith
Ayes: Supervisors:	O'Brien, Chiesa	, Monteith, DeMartini and	l Chairman Withrow
Noes: Supervisors:	None		
Excused or Absent: Supervisor	s: None		
Abstaining: Supervisor:	None		
THE FOLLOWING RESOLU	JTION WAS ADOPTED:		Item # *C-3

# A RESOLUTION AUTHORIZING THE DIRECTOR OF PUBLIC WORKS TO EXECUTE AN AGREEMENT WITH THE STATE LANDS COMMISION

BE IT RESOLVED, that the Board of Supervisors of the County of Stanislaus, State of California hereby finds and determines as follows:

THAT the County hereby authorizes the Director of Public Works, identified as Matt Machado, to execute a new General Lease agreement with the State Lands Commission, for the property located in Tuolumne River, adjacent to Lakewood Memorial Park, near Empire, CA

ATTEST: CHRISTINE FERRARO TALLMAN, Clerk Stanislaus County Board of Supervisors, State of California

Christenix Ferraso

RECORDED AT THE REQUEST OF AND WHEN RECORDED MAIL TO: STATE OF CALIFORNIA California State Lands Commission Attn: Title Unit 100 Howe Avenue, Suite 100-South Sacramento, CA 95825-8202

#### STATE OF CALIFORNIA **OFFICIAL BUSINESS**

Document entitled to free recordation pursuant to Government Code Section 27383

SPACE ABOVE THIS LINE FOR RECORDER'S USE

County: Stanislaus APN:

#### **LEASE NO. PRC 7183.1**

This Lease consists of this summary and the following attached and incorporated parts:

Section 1	Basic Provisions
Section 2	Special Provisions Amending or Supplementing Section 1 or 3
Section 3	General Provisions
Exhibit A	Land Description
Exhibit B	Location and Site Map

#### **SECTION 1**

#### **BASIC PROVISIONS**

THE STATE OF CALIFORNIA, hereinafter referred to as Lessor acting by and through the CALIFORNIA STATE LANDS COMMISSION (100 Howe Avenue, Suite 100-South, Sacramento, California 95825-8202), pursuant to Division 6 of the Public Resources Code and Title 2, Division 3 of the California Code of Regulations, and for consideration specified in this Lease, does hereby lease, demise and let to the County of Stanislaus, hereinafter referred to as Lessee, those certain lands described in Exhibit A subject to the reservations, terms, covenants and conditions of this Lease.

MAILING ADDRESS: Stanislaus County

Department of Public Works

1716 Morgan Road Modesto, CA 95358

LEASE TYPE: General

General Lease - Public Agency Use

LAND TYPE: Sovereign

**LOCATION:** Tuolumne River at Santa Fe Avenue, near Empire, Stanislaus County

**LAND USE OR PURPOSE:** The construction, use, and maintenance of a new bridge with utility

conduits and municipal water & sewer mains at Santa Fe Avenue on the Tuolumne River; the use of a temporary construction easement; the temporary use and maintenance of the existing Santa Fe Avenue Bridge; and the demolition and removal of the existing bridge including bents and

piles in the river.

**TERM:** 40 years; beginning August 19, 2015; ending August 18, 2055 unless

sooner terminated as provided under this Lease.

**CONSIDERATION:** Bridge: The public use and benefit, subject to modification by Lessor as

specified in Paragraph 2(b) of Section 3 - General Provisions.

**AUTHORIZED IMPROVEMENTS:** 

**EXISTING:** Approximately 495-foot long by 27-foot wide two-lane bridge with

five concrete bents to be completely removed during construction of

the new bridge.

**TO BE CONSTRUCTED:** Approximately 520-foot long by 52-foot wide three span cast-in-

place pre-stressed concrete box girder bridge with two support bents consisting of two, seven (7) foot diameter columns, accommodating three-lanes (two through lanes and a turn lane), pedestrian and bicycle access on both sides of the bridge, and utility conduits and municipal utilities as described in Section 2, Paragraphs 1 & 2.

**CONSTRUCTION MUST BEGIN BY:** January 2, 2016

AND BE COMPLETED BY: December 30, 2018

**LIABILITY INSURANCE:** Liability coverage of no less than \$1,000,000; or equivalent staff-

approved self-insurance program; and as specified in Paragraph 3(c)

of Section 2 – Special Provisions.

#### **SECTION 2**

#### **SPECIAL PROVISIONS**

# BEFORE THE EXECUTION OF THIS LEASE, ITS PROVISIONS ARE AMENDED, REVISED, OR SUPPLEMENTED AS FOLLOWS:

- 1. Lessor acknowledges and endorses existing Franchise and Licensing Agreements (Agreements) previously entered into between the County and several utilities to be located within the new bridge. Such Agreements will be considered as Subleases for Lease purposes unless such Agreements include terms and/or rights extending beyond those conveyed to the Lessee in this Lease. Such utilities proposed for placement within the new bridge include the following:
  - a. Pacific Gas and Electric Company 4-6" diameter high pressure gas line;
  - b. Charter Communications 2-4" diameter conduits.

Lessor also acknowledges and endorses existing Franchise Agreements previously entered into between the state of California and the following utilities to be located within the new bridge:

- c. AT&T 6-4" diameter conduits.
- 2. Lessee shall not install, attach, or authorize the placement or expansion of any utilities or other improvements on the bridge or within the Lease Premises, other than the as-planned municipal utility 10-inch diameter sewer main and 14-inch diameter water main pipes, and those described in Section 2, Paragraph 1 herein, without the Lessor's prior review and consideration. Separate Leases may be required for any utilities to be placed on the bridge or within the Lease Premises not subject to Franchise and Licensing Agreements described in Section 2, Paragraphs 1 & 2 herein, and/or any utilities operating under such Agreements that include terms and/or grant rights extending beyond those conveyed to the Lessee in this Lease.
- 3. Lessee is authorized to self-insure for General Liability coverage of no less than \$5,000,000 and may satisfy all or part of the insurance coverage requirement of Section 1 through maintenance of self-insurance programs, provided that:
  - a. Commission staff is satisfied that the self-insurance program adopted and maintained provides coverage equivalent to that required under Section 1 and Section 3;
  - b. For any line of self-insurance that is regulated by the State, Lessee shall provide documentation demonstrating qualification and compliance with all applicable rules and regulations, including self-insurance certificates;
  - c. Each year of this Lease, no later than the anniversary date of this Lease, Lessee shall provide Lessor's staff with any and all evidence that each self-insurance program is being maintained; and
  - d. Should Lessee elect to terminate all or any line or lines of its self-insurance, Lessee shall, at least 60 days prior to such termination, provide Lessor with written notice of such termination, accompanied by written evidence of new insurance coverage required by Section 1 and Section 3.
- 4. Prior to the start of construction, Lessee shall provide to Lessor documentation that proves Lessee has the right to access the uplands adjacent to the Lease Premises.

- 5. Prior to the start of construction, Lessee shall obtain all permits and authorizations from all federal, state, and local agencies having jurisdiction over the project.
- 6. All construction activities shall be carried out in accordance with all applicable safety regulations, permits, and conditions of other involved agencies.
- 7. Within 30 days prior to commencement of any construction activities, Lessee shall provide to Lessor a construction schedule showing all significant work activities that will take place during the course of the bridge removal and replacement project. Additionally, Lessee shall submit, for Lessor's staff review and comment, a copy of the construction contractor's work execution plan that provides the details of the manpower, equipment, construction methods and procedures to be employed for each significant activity, safety procedures, etc.
- 8. Prior to the start of construction, Lessee shall provide to Lessor a project specific hazardous spill contingency plan, with specific designation, including direct contact information, of the onsite person who will have responsibility for implementing the plan. The plan will also provide for the call out of additional spill containment and clean up resources in the event of an incident that exceeds the rapid clean up capability of the onsite work force.
- 9. Lessee shall place warning signage and/or buoys clearly visible from the shore and in the water both upstream and downstream of the construction site to provide notice of the new bridge replacement and existing bridge demolition projects, and to advise the public to exercise caution. Such signage shall conform to the requirements specified in California Code of Regulations (CCR) Title 14, Section 7000, et seq. and shall be in place and maintained by Lessee at all times during bridge removal and construction activities.
- 10. Lessee shall notify the California Department of Boating and Waterways of the location, description, and purpose of such warning signage and/or buoys upon their installation and removal pursuant to CCR Title 14. Section 7003(c).
- 11. The Temporary Construction Easements described as Parcel 3 and Parcel 4 in Exhibit A, Land Description, and Lessee's use of such easements shall terminate within 90 days of the actual completion date of the bridge construction and demolition project.
- 12. Lessee agrees to remove all existing bridge improvements in their entirety and shall immediately notify Lessor in writing should Lessee be unable to completely remove any bridge improvements. Notification shall include a written narrative of the removal efforts, the conditions prohibiting such removal, and the location and a general description of the improvements not removed. In the event any of the improvements cannot be removed completely, Lessee shall remove all portions of the remaining improvements to a minimum depth of five feet below the existing mud line.
- 13. Lessee expressly acknowledges responsibility to indemnify and hold harmless Lessor, as provided in Section 3, Paragraph 7, INDEMNITY, for any and all liability, claims, damages or injuries of any kind arising from any remaining/abandoned improvements. Lessee's responsibility to indemnify Lessor as aforementioned for any remaining/abandoned improvements will survive the expiration of this Lease and continue indefinitely until such time as such improvements are entirely removed from the Lease Premises.

- 14. Lessee shall, at its sole risk and expense, remove any or all portions of any improvements not removed if Lessor at any time determines such improvements to be adverse to the public interest. All removal activities shall be carried out in accordance with all applicable safety regulations, permits and conditions of other agencies having jurisdiction in the area of such improvements. Upon notice from Lessor that any improvements not removed are adverse to the public interest and within 90 days following the issuance of all necessary permits and authorizations, Lessee shall complete removal of such improvements, unless such removal period is otherwise extended by Lessor.
- 15. Within 90 days of written notification as discussed in Section 2, Paragraph 13 herein, Lessee shall submit to Lessor's staff for review and comment an action plan detailing how Lessee will remedy, at Lessor's option, any potential hazards, nuisances, or other conditions arising from or related to any improvements not removed that Lessor determines to be adverse to public interest, including, but not limited to, the subsequent exposure of any such improvements.
- 16. Lessee agrees to respond in a responsible and timely manner to any claims arising from or related to any improvements not removed and shall immediately notify Lessor of any accident, injury, casualty, or claim arising out of or related in any way to the bridge removal and replacement project.
- 17. In the event good faith efforts fail to remove all the existing bridge improvements, Lessee agrees to apply to Lessor for a Lease Amendment to implement an Abandonment Agreement within 90 days of completion of the demolition of the existing bridge as described in Section 1, AUTHORIZED IMPROVEMENTS. Such Amendment and Agreement will require authorization by Lessor and will apply only to that portion of the existing bridge right-of-way described as Parcel 2 in Exhibit A, Land Description.
- 18. In the event all existing bridge improvements are successfully removed in their entirety during demolition or at any time thereafter, Lessee agrees to apply to Lessor for a Lease Amendment to remove from the Lease Premises that portion of the existing bridge right-of-way described as Parcel 2 in Exhibit A, Land Description, and to submit for Lessor's review and acceptance a Quitclaim Deed relinquishing any right, title, or interest Lessee may possess with respect to Parcel 2 as described herein.
- 19. Lessee shall require the contractor(s) to maintain a logbook during construction operations conducted under the Lease to keep track of all debris created by objects of any kind that fall into the water. The logbook should include the type of debris, date, time, and location to facilitate identification and location of debris for recovery and site clearance verification. All waste material and debris created by Lessee shall be promptly and entirely removed from the Lease Premises and lands subject to Lessor's jurisdiction.
- 20. Any vehicles, equipment, or machinery to be used on the Lease Premises are limited to those which are directly required to perform the authorized use and shall not include any vehicles, equipment, or machinery that may cause damage to the Lease Premises or lands subject to Lessor's jurisdiction.
- 21. No vehicle or equipment refueling, maintenance, or repairs will be permitted within the Lease Premises or lands subject to Lessor's jurisdiction.
- 22. All vehicles, equipment, machinery, tools or other property taken onto or placed within the Lease Premises or lands subject to Lessor's jurisdiction shall remain the property of the Lessee and/or its

- authorized contractors. Such property shall be promptly and properly removed by Lessee, at its sole risk and expense.
- 23. Lessor accepts no responsibility for any damages to any property, including any vehicles, equipment, machinery, or tools within the Lease Premises or lands subject to Lessor's jurisdiction.
- 24. Within 90 days of completion of all bridge construction activities authorized under this Lease, Lessee shall provide a set of as-built construction plans to include the location and depth below the mud line of any improvements not removed within the Lease Premises.
- 25. All future repairs, structural modifications, or the abandonment/removal of any improvements within the Lease Premises shall require prior review and approval by Lessor. In the event of an urgent repair requiring immediate action, telephone contact can be made through the Lessor's 24-hour emergency response number (562) 590-5201.
- 26. Lessee acknowledges that the land described in Exhibit A of this Lease is subject to the Public Trust and is presently available to members of the public for recreation, waterborne commerce, navigation, fisheries, open space, and any other recognized Public Trust uses. Lessee also agrees that any proposed construction activities and subsequent use of the Lease Premises shall not unreasonably interfere with or limit Public Trust rights, and shall do so only to the extent necessary to protect public health and safety during construction activities authorized by Lessor, or when imminent threats to public health and safety are present.
- 27. Lease Section 3, Paragraph 9 SURETY BOND is deleted in its entirety.
- 28. Lessee agrees to submit no later than two years prior to the expiration of this lease either: (a) an application and minimum expense deposit for a new lease for the continued use of the Lease Premises, or (b) a plan for the restoration of the Lease Premises to be completed prior to the expiration of the lease term, pursuant to Paragraph 12 of Section 3, General Provisions, of this Lease. Failure to submit the application and minimum expense deposit or the restoration plan shall be deemed a default of the Lease under Paragraph 11(b) of Section 3, General Provisions, of this Lease.

In the event of any conflict between the provisions of Section 2 and Section 3 of this Lease, the provisions of Section 2 shall prevail.

Remainder of page to remain blank

#### **SECTION 3**

#### **GENERAL PROVISIONS**

#### 1. GENERAL

In the case of any conflict between these General Provisions and Special Provisions found in Section 2, the Special Provisions control.

#### 2. **DEFINITIONS**

For the purposes of this Lease, the following terms shall be defined as stated below:

- "Additions" shall be defined as any use or Improvements other than those expressly authorized in this Lease.
- "Alterations" shall be defined as any material change in the size, scope, density, type, nature, or intensity of Improvements on the Lease Premises from what is authorized in this Lease. Alterations shall also include any modifications, alterations, or renovations of the land or waterways on the Lease Premises other than those authorized by this Lease.
- "Breach" shall be defined as a party's unjustified or unexcused nonperformance of a contractual duty the party is required to immediately perform.
- "Damages" shall include all liabilities, demands, claims, actions or causes of action whether regulatory, legislative or judicial in nature; all assessments, levies, losses, fines, penalties, damages, costs and expenses, including, without limitation: (i) reasonable attorneys', accountants', investigators', and expenses sustained or incurred in connection with the defense or investigation of any such liability, and (ii) costs and expenses incurred to bring the Lease Premises into compliance with Environmental Laws, a court order, or applicable provisions of a Regulatory Agency. The term "Damages" also includes, expressly, those Damages that arise as a result of strict liability, whether arising under Environmental Laws or otherwise.
- "Default" shall be defined as a material Breach of magnitude sufficient to justify termination of the Lease.
- "Environmental Law" shall be defined as and include all federal, state, and local environmental, health, and safety laws, statutes, ordinances, regulations, rules, judgments, orders, and notice requirements, which were in effect as of the date of execution of this Lease or are subsequently enacted and lawfully applied hereto, which regulate or relate to (a) the protection or clean-up of the environment; (b) the use, treatment, storage, transportation, handling or disposal of hazardous, toxic or otherwise dangerous substances, wastes or materials; (c) the quality of the air and the discharge of airborne wastes, gases, particles, or other emissions; (d) the preservation or protection of waterways, groundwater, or drinking water; (e) the health and safety of persons or property; or (f) impose liability with respect to any of the foregoing, including without limitation, the California Environmental Quality Act (CEQA) [PRC §§ 21000 et seq.]; the Comprehensive Environmental Response, Compensation and Liability Act of 1980 (CERCLA) [42 USCS §§ 9601 et seq.]; the Resource Conservation and Recovery Act of 1976 (RCRA) [42 USCS §§ 6901 et seq.]; the Clean Water Act, also known as the Federal Water Pollution Control Act (FWPCA) [33 USCS §§ 1251 et seq.]; the Toxic Substances Control Act (TSCA) [15 USCS §§ 2601 et seq.]; the Hazardous Materials Transportation Act (HMTA) [49 USCS §§ 1801 et seq.]; the Insecticide, Fungicide, Rodenticide Act [7 USCS §§ 136 et seq.]; the Superfund Amendments and Reauthorization Act [42 USCS §§ 6901 et seq.]; the Clean Air Act [42 USCS §§ 7401 et seq.]; the Safe Drinking Water Act [42 USCS §§ 300f et seq.]; the Solid Waste Disposal Act [42 USCS §§ 6901 et seq.]; the Surface Mining Control and Reclamation Act [30 USCS §§ 1201 et seq.]; the Emergency Planning and Community Right to Know Act [42 USCS §§ 11001 et seq.]; the Occupational Safety and Health Act [29 USCS §§ 655 and 657]; the California Underground Storage of Hazardous Substances Act [H & S C §§ 25280 et seq.]; the California Hazardous Substances Account Act [H & S C §§ 25300 et seq.]; the California Hazardous Waste Control Act [H & S C §§ 25100 et seq.]; the California Safe Drinking Water and Toxic Enforcement Act [H & S C §§ 24249.5 et seq.]; the Porter-Cologne Water Quality Act [Water C §§ 13000 et seq.] together with any amendments of or regulations promulgated under the statutes cited above.
- "Hazardous Material" shall be defined as and include any substance which falls within the definition of hazardous substance, hazardous waste, hazardous material, toxic substance, solid waste, pollutant, or contaminant, under any Environmental Law.
- "Improvements" shall be defined as any modification, alteration, addition, or removal of any material, and any other action which serves to change the condition of the Lease Premises from the natural state whether situated above, on, or under the Lease Premises. Improvements include, but are not limited to buildings, structures, facilities, decks, docks, wharves, piers, walks, curbs, bridges, buoys, landscaping, roadways, shoreline protective structures of all types, foundations, pilings or similar support structures whether above or below the water line, fences, utilities, pipelines, and any other construction of any type situated on the Lease Premises.
- "Lease" shall be defined as this lease contract together with all amendments and exhibits.
- "Lease Premises" shall be defined as the area of land, together with any improvements located thereon, the use and occupancy of which

is authorized by this Lease.

"Lessor" shall be defined as the state of California, acting by and through the California State Lands Commission, including the Commissioners, their alternates and designates, the Executive Officer, and the staff of the California State Lands Commission.

"Regulatory Agency" shall include any Federal, State, County, Municipal, or Local agency having jurisdiction over the Lease Premises.

"Repairs" shall be defined as all work of any kind made to maintain, change, restore, strengthen, replace, alter, or otherwise affect any Improvement on the Lease Premises.

"Residence" shall be defined as any Improvement, whether permanent, movable, or temporary, or a portion thereof, which is for the time being a home or place of lodging. A Residence includes any Improvement affixed to the land such as trailers or cabins, built on a raised foundation such as stilts or pilings, and floating residences such as boats, barges, arks, and houseboats, and any combination of such Improvements which provide residential accommodations to the Lessee or others. "Residence" shall not include transitory, intermittent, recreational use of facilities such as campgrounds.

"Residential Use" shall be defined as Improvements such as, but not limited to, sundecks, and sunrooms which are extensions of, or additions to, the upland property and are not water-dependent uses. Although the various uses or Improvements which may fall under this definition may vary by geographic area, lease type, or other factors, it is the intention of the parties to include in this definition all uses and Improvements which are not water-dependent but residential in nature, or those uses and Improvements which are not consistent with common law public trust principles and values.

#### 3. CONSIDERATION

#### (a) Absolute Triple Net Lease

This Lease is an absolute triple net lease, pursuant to which Lessor has no obligation with respect to the payment of taxes, insurance, the cost of maintenance, utilities and repairs or other costs or obligations associated with the Leased Premises, except as expressly stated herein.

#### (b) Rent

Lessee agrees to pay Lessor rent as stated in this Lease, in annual installments, for the use and occupancy of the Lease Premises. The first installment shall be due on or before the beginning date of this Lease and all subsequent installments shall be due on or before each anniversary of its beginning date during each year of the Lease term, or as otherwise provided in this Lease. Said sums shall be paid in lawful money of the United States of America. Lessee shall send said rent to the mailing address of Lessor. Timeliness of receipt of remittances sent by mail shall be governed by the postmark date as stated in Government Code Section 11002. Invoices for rent due may be provided by Lessor as a courtesy. Lessor's failure to, or delinquency in, providing invoices shall neither excuse Lessee from paying rent, nor extend the time for paying rent.

#### (c) Modification

Lessor may modify the method, amount, or rate of consideration effective on each fifth anniversary of the beginning date of this Lease. Should Lessor fail to exercise such right effective on any fifth anniversary it may do so effective on any one (1) of the next four (4) anniversaries following such fifth anniversary, without prejudice to its right to effect such modification on the next or any succeeding fifth anniversary of the beginning date. No such modification shall become effective unless Lessee is given at least thirty (30) days' notice prior to the date of the Commission meeting wherein the rent modification is considered, or thirty (30) days' notice prior to the effective date of the increase, whichever provides a greater notice period.

If the consideration for this Lease is based on a percentage of income, royalties, profits, or any similar business performance indicators, Lessee shall provide Lessor with financial statements and all other documents necessary to determine the relevant basis for income.

#### (d) Penalty and Interest

Any installments of rent accruing under this Lease not paid when due shall be subject to a delinquency charge equal to five percent (5%) of the principal sum due. Annual payments shall bear interest as specified in Public Resources Code Section 6224 and the Lessor's then existing administrative regulations governing penalty and interest.

#### (e) Non-Monetary Consideration

If the consideration to Lessor for this Lease is the public use, benefit, health, or safety, Lessor shall have the right to review such consideration at any time and set a monetary rental if the Lessor, at its sole discretion, determines that such action is in the best interest of the State. Lessee's assignment or transfer of this Lease pursuant to Section 3 Paragraph 11 below to any third party

Form51.16 (Rev. 10/14)

which results in royalties, profits, or any form of compensation, whether monetary or otherwise, shall give Lessor the right to reevaluate the requirements of this Lease as stated in Section 3 Paragraph 11. Lessee shall be given at least thirty (30) days' notice prior to the date of the Commission meeting wherein the rent modification is considered, or thirty (30) days' notice prior to the effective date that this Lease is converted to a monetary rental, whichever provides more notice.

#### (f) Place for Payment of Rent

All rent that becomes due and payable under this Lease shall be paid to Lessor in person or by United States mail at the Sacramento Offices of the California State Lands Commission, currently at 100 Howe Avenue, Suite 100-South, Sacramento, CA 95825-8202, or at any other place or places that Lessor may designate by written notice to Lessee. Alternately, Lessee may contact Lessor's accounting department for Lessor's current practices for payment by credit card or electronic fund transfer.

#### 4. BOUNDARIES

This Lease is not intended to establish the State's boundaries and is made without prejudice to either party regarding any boundary or title claims which may be asserted presently or in the future.

#### 5. LAND USE

#### (a) General

- (1) Lessee shall use the Lease Premises only for the purpose or purposes stated in this Lease and only for the operation and maintenance of the Improvements expressly authorized in this Lease. Lessee shall commence use of the Lease Premises within ninety (90) days of the beginning date of this Lease or within ninety (90) days of the date set for construction to commence as set forth in this Lease, whichever is later.
- (2) All demolition, construction, remodeling, reconstruction, maintenance, repairs, removal, or remediation performed on the Lease Premises at any time by Lessee shall first be authorized by all appropriate Regulatory Agencies. Lessee is solely responsible for determining what approvals, authorizations, or certifications are required, and shall be solely responsible for all costs incurred thereby. In addition, Lessee shall obtain and comply with preventative or remedial measures required by any environmental reports, assessments, or inspections, including, but not limited to those required by the California Environmental Quality Act and/or the National Environmental Policy Act, or as otherwise required by law or reasonably requested by Lessor. Nothing in this Lease shall be interpreted as a pre-approval of any permit, certification, or any other precondition required for the use of the Lease Premises.

#### (b) Continuous Use

Lessee's use of the Lease Premises shall be continuous from commencement of the Lease until its expiration. Lessee's discontinuance of such use for a period of ninety (90) days shall be presumed to be an abandonment unless Lessee demonstrates to Lessor's satisfaction that Lessee's use of the Lease Premises is consistent with similarly situated properties. In the event of an abandonment, Lessor may elect to terminate the Lease as provided in Paragraph 12(a)(3). Abandonment of the Lease Premises shall not relieve Lessee of any obligations under this Lease.

#### (c) Repairs and Maintenance

- (1) Lessor shall not be required to make any Repairs in, on, or about all or part of the Lease Premises. Lessee shall, at all times during the term of this Lease and without any cost or expense to Lessor, keep and maintain the Lease Premises, including all Improvements, in good order and repair and in a clean, safe, sanitary, and orderly condition.
- (2) Lessee shall make, or cause to be made, any Repairs which may be required by any Regulatory Agency. Lessee shall observe and comply with, any law, statute, ordinance, plan, regulation, resolution, or policy applicable to the Lease Premises in making such Repairs. All work shall be performed with reasonable diligence, completed within a reasonable time, and performed at the sole cost and expense of Lessee.
- (3) Lessee expressly accepts the Lease Premises "as is" and expressly acknowledges that:
  - (i) Lessor has made no representations or warranties as to the suitability of the Lease Premises for any Improvements. Lessee shall conduct all tests necessary to determine the suitability of the Lease Premises for any proposed use or Improvements authorized; and
  - (ii) Lessor has made no representations or warranties as to the quality or value of any Improvements found on the Lease Premises, or of their conformity to any applicable building codes, zoning ordinances, or other regulations. Lessee agrees to inspect any preexisting Improvements at its own cost to determine whether such Improvements are safe and suitable for

the Lessee's intended use; and

- (iii) Lessee shall neither be entitled to any reduction in rent, nor any extension of the terms of this Lease because of damage to or destruction of any Improvements on the Lease Premises.
- (iv) Lessee and Lessor agree that any Improvements on the Lease Premises constitute the personal property of Lessee and that fixture law does not apply.
- (4) In the event that the Lease Premises is partly, or in whole, comprised of tidal, submerged, or waterfront property, Lessee expressly accepts the hazards involved in using or improving such lands. Lessor is not responsible for, and Lessee shall not be reimbursed for nor receive any offset of rent for, any damages or reduced use of the Lease Premises caused by: local or invasive flora or fauna, flooding, erosion, sea level rise, storms, freezing, inclement weather of any kind, acts of god, maintenance or failure of protective structures, and any other such hazards.

#### (d) Additions, Alterations, and Removal

No Improvements other than those expressly authorized in this Lease shall be constructed by the Lessee on the Lease Premises without the prior written consent of Lessor. Any Additions or Alterations are expressly prohibited. Lessee is also prohibited from any Additions or Alterations which cause a material change to the environmental impact on or around the Lease Premises.

#### (e) Enjoyment

This Lease is non-exclusive, and is subject to the provisions of Section 3, Paragraph 6 below. Lessee shall have the right to exclude persons from the Lease Premises only when their presence or activity constitutes a material interference with Lessee's use and enjoyment of the Lease Premises.

#### (f) Discrimination

Lessee, in its use of the Lease Premises, shall not discriminate against any person or class of persons on any basis protected by federal, state, or local law, including: race, color, creed, religion, national origin, sex, sexual orientation, gender identity, age, marital/parental status, veteran status, or disability.

#### (g) Residential Use

Unless otherwise provided for in this Lease, no portion of the Lease Premises shall be used as a location for a Residence, for the purpose of mooring or maintaining a structure which is used as a Residence, or for Residential Uses.

#### (h) Commercial Use

Unless otherwise provided for in this Lease, the Lease Premises is to be used by Lessee and Lessee's invitees or guests only. Use of the Lease Premises for commercial purposes; conducting a business, whether for profit or otherwise; and any subleasing, rental, or any transaction whereby Lessee directly or indirectly receives compensation from a third party in exchange for use of the Lease Premises shall constitute an immediate Default of this lease with no cure period.

#### 6. RESERVATIONS, ENCUMBRANCES, AND RIGHTS-OF-WAY

#### (a) Reservations

- (1) Lessor expressly reserves all natural resources in or on the Lease Premises, including but not limited to timber, minerals, and geothermal resources as defined under Public Resources Code sections 6401, 6407, and 6903, respectively; the right to grant and transfer the same; as well as the right to grant leases in and over the Lease Premises which may be necessary or convenient for the extraction of such natural resources. Such leasing shall be neither inconsistent nor incompatible with the rights or privileges of Lessee under this Lease.
- (2) Lessor expressly reserves a right to go on the Lease Premises and all Improvements for any purposes associated with this Lease or for carrying out any function required by law, or the rules, regulations, or management policies of the State Lands Commission. Lessor shall have a right of reasonable access to the Lease Premises across Lessee owned or occupied lands adjacent to the Lease Premises for any purpose associated with this Lease.
- (3) Lessor expressly reserves to the public an easement for convenient access across the Lease Premises to other State-owned lands located near or adjacent to the Lease Premises and a right of reasonable passage across and along any right-of-way granted by this Lease; however, such easement or right-of-way shall be neither inconsistent nor incompatible with the rights or privileges of Lessee under this Lease.

(4) Lessor expressly reserves the right to lease, convey, or encumber the Lease Premises, in whole or in part, during the Lease term for any purpose not inconsistent or incompatible with the rights or privileges of Lessee under this Lease.

#### (b) Encumbrances

The Lease Premises may be subject to pre-existing contracts, leases, licenses, easements, encumbrances, and claims and is made without warranty by Lessor of title, condition, or fitness of the land for the stated or intended purpose.

#### 7. RULES, REGULATIONS, AND TAXES

- (a) Lessee shall comply with and be bound by all presently existing or subsequently enacted rules, regulations, statutes or ordinances of the State Lands Commission or any Regulatory Agency. Occupancy or use of the Lease Premises provides no exemption from applicable regulations including, but not limited to, federal, state, county and local regulations, regulations promoting public health, safety, or welfare, building codes, zoning ordinances, and sanitation regulations. Lessee expressly acknowledges that Regulatory Agencies have jurisdiction over the Lease Premises unless such laws are in direct conflict with state law or public trust principles.
- (b) Lessee understands and agrees that a necessary condition for the granting and continued existence of this Lease is that Lessee obtains and maintains all permits or other entitlements. Lessee expressly acknowledges that issuance of this Lease does not substitute for, or provide preference in obtaining authorizations from other Regulatory Agencies.

#### (c) Taxes

- (1) In addition to the rent due under this Lease, Lessee accepts responsibility for and shall pay any and all real and personal property taxes, including possessory interest taxes, assessments, special assessments, user fees, service charges, and other charges of any description levied, imposed on, assessed, or associated with the leasehold interest, Improvements on the Lease Premises, any business or activity occurring on the Lease Premises, the Lease Premises itself, or any portion thereof, levied by any governmental agency or entity. Such payment shall not reduce rent due Lessor under this Lease and Lessor shall have no liability for such payment.
- (2) In the event that this Lease commences, terminates or expires during a tax year, Lessee shall pay the taxes for the period of such year during which this Lease was in effect.
- (3) Any and all taxes and assessments and installments of taxes and assessments required to be paid by Lessee under this Lease shall be paid when due and the official and original receipt for the payment of such tax, assessment, or installment shall be delivered to Lessor upon request.
- (4) Lessee shall indemnify and hold Lessor, the Lease Premises, and any Improvements now or hereafter located thereon, free and harmless from any liability, loss, or Damages resulting from any taxes, assessments, or other charges required by this Lease to be paid by Lessee and from all interest, penalties, and other sums imposed thereon and from any sales or other proceedings to enforce collection of any such taxes, assessments, or other charges.

#### 8. INDEMNITY

- (a) Lessee's use of the Lease Premises and any Improvements thereon is at Lessee's sole and exclusive risk.
- (b) In addition to any other obligation to indemnify Lessor as otherwise provided in this Lease, except to the extent caused by the sole negligence and/or willful misconduct of the Lessor, Lessee shall indemnify, hold harmless, and, at the option of Lessor, defend Lessor, its officers, agents, and employees from any and all Damages resulting from Lessee's occupation and use of the Lease Premises. Lessee shall reimburse Lessor in full for all reasonable costs and attorneys' fees, specifically including, without limitation, any Damages arising by reason of: (1) The issuance, enjoyment, interpretation, Breach, or Default of this Lease; (2) The challenge to or defense of any environmental review upon which the issuance of this Lease is based; (3) The death or injury of any person, or damage to or destruction of any property from any cause whatever in any way connected with the Lease Premises, or with any of the Improvements or personal property on the Lease Premises; (4) The condition of the Lease Premises, or Improvements on the Lease Premises; (5) An act or omission on the Lease Premises by Lessee or any person in, on, or about the Lease Premises; (6) Any work performed on the Lease Premises or material furnished to the Lease Premises; (7) Lessee's failure to comply with any material legal or other requirement validly imposed on Lessee or the Lease Premises by a Regulatory Agency.
- (c) The reimbursement provisions of this Paragraph 8 shall not apply to any claims, litigation, or other actions which may be brought by either Lessee or Lessor against each other.
- (d) Nothing in this paragraph shall be construed as requiring that Lessor defend itself against all or any aspect of any challenge to Form51.16 (Rev. 10/14)

this Lease or any associated environmental review. However, Lessee may take whatever legal action is available to it to defend this Lease or any associated environmental review against any challenge by a third party, whether or not Lessor chooses to raise a defense against such a challenge.

(e) Lessee shall notify Lessor immediately in case of any accident, injury, or casualty on the Lease Premises.

#### 9. INSURANCE

- (a) Lessee shall obtain and maintain in full force and effect during the term of this Lease comprehensive general liability insurance and property damage insurance, with such coverage and limits as may be reasonably requested by Lessor from time to time, but in no event for less than the sum(s) specified against any and all claims or liability arising out of the ownership, use, occupancy, condition, or maintenance of the Lease Premises and all Improvements.
- (b) The insurance policy shall identify the Lease by its assigned number. The specific Improvements shall also be generally identified, as well as their location on state owned property. The coverage provided shall be primary and non-contributing. Lessee shall keep such policy current. Lessor shall be named as a "certificate holder" and/or an "additional interest" on the policy. Lessee shall provide Lessor with a current certificate of insurance at all times. At Lessor's request, Lessee shall provide a full copy of the current insurance policy, along with any and all endorsements or other such documents affecting the coverage. Lessor will not be responsible for any premiums or other assessments on the policy.
- (c) The insurance coverage specified in this Lease shall be in effect at all times during the Lease term and subsequently until Lessor has either accepted all of the Lease Premises as improved or restored by Lessee as provided elsewhere in this Lease. Lessee shall notify Lessor within five (5) business days if the insurance is canceled for any reason.

#### 10. SURETY BOND

- (a) When required by Section 1 of this Lease, Lessee shall provide a surety bond or other security device acceptable to Lessor, for the specified amount, and naming the State of California, California State Lands Commission as the assured, to guarantee to Lessor the faithful observance and performance by Lessee of all of the terms, covenants, and conditions of this Lease.
- (b) Lessor may require an increase in the amount of the surety bond or other security device to cover any additionally authorized Improvements, any modification of consideration, or to provide for inflation or other increased need for security. The surety bond or other security device may be increased on each fifth anniversary of the beginning date of this Lease. Should Lessor fail to exercise such right effective on any fifth anniversary, it may do so effective on any one (1) of the next four (4) anniversaries following such fifth anniversary without prejudice to its right to effect such modification on the next or any succeeding fifth anniversary. No such modification shall become effective unless Lessee is given at least thirty (30) days' notice prior to the date of the Commission meeting wherein the modification of the bond or security is considered, or thirty (30) days' notice prior to the effective date of the increase, whichever provides more notice.
- (c) The surety bond or other security device shall be maintained in full force and effect at all times during the Lease term and subsequently until Lessor has either accepted all of the Lease Premises as improved or restored by Lessee as provided elsewhere in this Lease. Lessee must first seek approval of Lessor before changing the type of security device used, or the bond holder.

#### 11. ASSIGNMENT, ENCUMBRANCING OR SUBLETTING

- (a) Lessee shall not either voluntarily or by operation of law, assign, transfer, mortgage, pledge, hypothecate or encumber this Lease and shall not sublet the Lease Premises, in whole or in part, or allow any person other than the Lessee's employees, agents, servants and invitees to occupy or use all or any portion of the Lease Premises without the prior written consent of Lessor, which consent shall not be unreasonably withheld.
  - (1) Notwithstanding the foregoing prohibition against transfer and assignment, the Lease may be transferred by Lessee if the transfer is caused by the death of a spouse and the full interest of the deceased spouse is transferred to a surviving spouse; or the transfer is caused by the dissolution of the marriage of Lessee and the full interest of one of the spouses is transferred to the other spouse. In the event of such a transfer, Lessor shall be notified in writing within 30 days of the transfer.
  - (2) Notice to Lessor of Successor Trustee(s): In the event this Lease is held in trust, and the Lessee is a trustee thereof, the substitution or succession of a new trustee shall not be an assignment or transfer for the purposes of this Paragraph. Lessee (and by operation of law, any successor trustee) agrees to provide prompt notice to Lessor of any succession or substitution of trustee in accordance with Paragraph 16(c) of General Provisions, no later than sixty (60) days after the named trustee as appears on the face of this Lease becomes unable or ceases to serve as trustee for any reason.
- (b) The following shall be deemed to be an assignment or transfer within the meaning of this Lease:

- (1) If Lessee is a business entity, any dissolution, merger, consolidation or other reorganization of Lessee, or the sale or other transfer of substantially all the assets of Lessee. If Lessee is a publicly traded entity, transfers of interests in Lessee shall not constitute an assignment requiring the consent of Lessor.
- (2) If Lessee is a partnership, a transfer of any interest of a general partner, a withdrawal of any general partner from the partnership, or the dissolution of the partnership.
- (c) If this Lease is for sovereign lands appurtenant to adjoining littoral or riparian land, Lessee shall not transfer or assign its ownership interest or use rights in such adjoining lands separately from the leasehold rights granted herein without the prior written consent of Lessor.
- (d) If Lessee desires to assign, sublet, encumber or otherwise transfer all or any portion of the Lease Premises, Lessee shall do all of the following:
  - (1) Give not less than 90 days' prior written notice to Lessor;
  - (2) Provide the name, complete business organization, operational structure, and formation documents of the proposed assignee, sublessee, secured third party, or other transferee; and the nature of the use of and interest in the Lease Premises proposed by the assignee, sublessee, secured third party or other transferee.
  - (3) Provide the terms and conditions of the proposed assignment, sublease, or encumbrance or other transfer;
  - (4) Provide audited financial statements for the two most recently completed fiscal years of the proposed assignee, sublessee, secured party or other transferee; and provide pro forma financial statements showing the projected income, expense and financial condition resulting from use of the Lease Premises; and
  - (5) Provide such additional or supplemental information as Lessor may reasonably request concerning the proposed assignee, sublessee, secured party or other transferee.
  - (6) Lessor will evaluate proposed assignees, sublessees, secured third parties and other transferees and grant approval or disapproval according to standards of commercial reasonableness considering the following factors within the context of the proposed use: the proposed party's financial strength and reliability, their business experience and expertise, their personal and business reputation, their managerial and operational skills, their proposed use and projected rental, as well as other relevant factors.
- (e) Lessor shall have a reasonable period of time from the receipt of all documents and other information required under this provision to grant or deny its approval of the proposed party. Lessor may reevaluate the rent, insurance and/or bond provisions of this Lease, and may condition its approval of the proposed assignment, sublease, hypothecation, mortgage, or other transfer on the party's acceptance of the new terms. Lessee's rights stated in this paragraph shall apply regardless of whether the proposed transfer coincides with a regular rent review period as stated in Section 3 Paragraph 3(c) above.
- (f) Lessee's mortgage or hypothecation of this Lease, if approved by Lessor, shall be subject to terms and conditions imposed by a separately negotiated encumbrancing agreement.
- (g) Upon the express written assumption of all obligations and duties under this Lease by an assignee approved by Lessor, the Lessee may be released from all liability under this Lease arising after the effective date of assignment and not associated with Lessee's use, possession or occupation of or activities on the Lease Premises; except as to any hazardous wastes, substances or materials as defined under federal, state or local law, regulation, or ordinance manufactured, generated, used, placed, disposed, stored or transported on the Lease Premises during Lessee's tenancy.
- (h) If the Lessee files a petition or an order for relief is entered against Lessee, under Chapters 7, 9, 11 or 13 of the Bankruptcy Code (11 USC Sect. 101, et seq.) then the trustee or debtor-in-possession must elect to assume or reject this Lease within sixty (60) days after filing of the petition or appointment of the trustee, or the Lease shall be deemed to have been rejected, and Lessor shall be entitled to immediate possession of the Lease Premises. No assumption or assignment of this Lease shall be effective unless it is in writing and unless the trustee or debtor-in-possession has cured all Defaults under this Lease (monetary and non-monetary) or has provided Lessor with adequate assurances (1) that within ten (10) days from the date of such assumption or assignment, all monetary Defaults under this Lease will be cured; and (2) that within thirty (30) days from the date of such assumption, all non-monetary Defaults under this Lease will be cured; and (3) that all provisions of this Lease will be satisfactorily performed in the future.

(i) In the event of any transfer or assignment, under this Paragraph 11 or by any other means authorized by this Lease, the Lease terms shall be for the remaining years existing on the Lease prior to the transfer or assignment. A transfer or assignment shall not extend the term of this Lease.

#### 12. DEFAULT AND REMEDIES

#### (a) Default

The occurrence of any one or more of the following events shall immediately and without further notice constitute a Default of this Lease:

- (1) Lessee's failure to make any payment of rent, royalty, or other consideration as required under this Lease; or
- (2) Lessee's failure to obtain or maintain liability insurance or a surety bond or other security device as required under this Lease; or
- (3) Lessee's abandonment of the Lease Premises (including the covenant for continuous use as provided for in Paragraph 5(b)) during the Lease term; or
- (4) Lessee's failure to obtain and maintain all necessary governmental permits or other entitlements; or
- (5) The maintenance of the Lease Premises in violation of, or failure to comply with, any applicable provisions of any Regulatory Agency, Environmental Law, or maintenance of the Lease Premises in a condition constituting nuisance; or
- (6) Lessee's Failure to commence to construct and to complete construction of the Improvements authorized by this Lease within the time limits specified in this Lease.
- (7) Lessee is found to sublet or otherwise surrender daily management and control of the Lease Premises to a third party without the knowledge, expressed written consent or authorization of the Lessor.
- (b) Lessee's failure to observe or perform any other term, covenant, or condition of this Lease when such failure shall continue for a period of thirty (30) days after Lessor's giving written notice shall constitute a Default of this lease. However, if the nature of Lessee's Default under this paragraph is such that more than thirty (30) days are reasonably required for its cure, then Lessee shall not be deemed to be in Default if Lessee commences such cure within such thirty (30) day period and diligently proceeds with such cure to completion.
- (c) Should Lessee Breach any term, covenant, or condition of this Lease under Paragraph 12(b) above three (3) times in any three hundred and sixty-five (365) day period, the third Breach will be a Default under this Lease and Lessor will be entitled to immediately terminate this Lease, and take other appropriate action. Lessor will provide written notice of each Breach as provided above, and provide written notice that future Breaches will constitute immediate Default with no cure period.

#### (d) Remedies

In the event of a Default by Lessee and Lessee's failure to cure such Default if such a cure period is applicable, Lessor may at any time and with or without notice do any one or more of the following in addition to any rights or remedies permitted by law:

- (1) Re-enter the Lease Premises, remove all persons and property, and repossess and enjoy such premises; or
- (2) Terminate this Lease and Lessee's right of possession of the Lease Premises by any lawful means. The termination shall not relieve Lessee of any obligation, monetary or otherwise, which has accrued prior to the date of termination. Such termination shall be effective upon Lessor's giving written notice and upon Lessee's receipt of such notice. Lessee shall immediately surrender possession of the Lease Premises to Lessor. Lessor shall be entitled to recover from Lessee all amounts to which Lessor is entitled pursuant to Section 1951.2 of the California Civil Code, or any other provision of law, including any necessary Repair, renovation, alteration, remediation, or removal of Improvements; or
- (3) Maintain this Lease in full force and effect and recover any rent, royalty, or other consideration as it becomes due without terminating Lessee's right of possession regardless of whether Lessee shall have abandoned the Lease Premises, subject to the conditions imposed by Cal. Civil Code § 1951.2; or

(4) Exercise any other right or remedy which Lessor may have at law or equity.

#### (e) Determination of Rental Value

If rent under this Lease is calculated as a percentage of Lessee's income attributable to the Lease Premises and Lessee abandons the Lease Premises during some or all of the applicable period, then the reasonable rental value shall be the percentage of proceeds Lessor would have received had Lessee operated the Lease Premises in the usual and customary manner.

#### (f) Waiver of Rights

The failure or delay of either party to exercise any right or remedy shall not be construed as a waiver of such right or remedy or any Breach by the other party. Lessor's acceptance of any rent shall not be considered a waiver of any preexisting Breach by Lessee other than the failure to pay the particular rent accepted regardless of Lessor's knowledge of the preexisting Breach at the time rent is accepted.

#### 13. RESTORATION OF LEASE PREMISES AND ENVIRONMENTAL MATTERS

#### (a) Restoration of Lease Premises

- (1) Upon expiration or sooner termination of this Lease, Lessee must immediately surrender possession of the Lease Premises to Lessor. Prior to the time of surrender, Lessee must remove all or any Improvements together with the debris and all parts of any such Improvements at its sole expense and risk, regardless of whether Lessee actually constructed or placed the Improvements on the Lease Premises; or Lessor, at its sole and absolute discretion, may itself remove or have removed all or any portion of such Improvements at Lessee's sole expense. Lessor may waive all or any part of this obligation in its sole discretion if doing so is in the best interests of the State.
- (2) As a separate and related obligation, Lessee shall restore the Lease Premises as nearly as possible to the conditions existing prior to the installation or construction of any Improvements. For purposes of this Lease, restoration includes removal of any landscaping; removal of any Hazardous Materials; and to the extent possible, undoing any grading, fill, excavation, or similar alterations of the natural features of the Lease Premises. Lessor may waive all or any part of this obligation in its sole and absolute discretion.
- (3) Unless otherwise provided for in this Lease, Lessee shall submit to Lessor no later than one (1) year prior to the expiration of this Lease either: (a) an application and minimum expense deposit for a new lease for the continued use of the Lease Premises, or (b) a plan for the restoration of the Lease Premises to be completed prior to the expiration of the lease term together with a timeline for obtaining all necessary permits and conducting the work prior to the expiration of this Lease.
- (4) In removing any or all Improvements, or conducting any restoration work, Lessee shall be required to obtain any permits or other governmental approvals as may then be required by any Regulatory Agency, including, without limitation, any Environmental Law.
- (5) Lessor may, upon written notice, in its sole and absolute discretion, accept title to any or all Improvements at the termination of this Lease. Lessor shall notify Lessee that Lessor intends to take title to any or all Improvements within six (6) months of Lessee submitting a plan for restoration under Paragraph 13(a)(3)(b) above. If Lessor elects to take title to any such Improvements, Lessee shall deliver to Lessor such documentation as may be necessary to convey title to such Improvements to Lessor free and clear of any liens, mortgages, loans, or any other encumbrances. Lessor shall not pay, and Lessee shall not be entitled to compensation for Lessor's taking title to such property.

#### (b) Environmental Matters

- (1) Lessee's Obligations:
  - (i) Lessee will not use, occupy, or permit any portion of the Lease Premises to be used or occupied in violation of any Environmental Law. Lessee shall not manufacture or generate or store Hazardous Material on the Lease Premises unless specifically authorized under other terms of this Lease.
  - (ii) Lessee shall practice conservation of water, energy, and other natural resources.
  - (iii) Lessee shall notify Lessor and the appropriate governmental emergency response agency, or agencies immediately in the event of any release or threatened release of any Hazardous Material.
- (2) Lessor may at any time during the Lease term require Lessee to conduct at its own expense and by a contractor approved Form51.16 (Rev. 10/14)

by Lessor an independent environmental site assessment or inspection for the presence or suspected presence of Hazardous Material generated, used, placed, disposed, stored, or transported on the Lease Premises during the term of the Lease. Lessee shall provide the results of the assessment or inspection to Lessor and the appropriate governmental response agency or agencies and shall further be responsible for removing or taking other appropriate remedial action regarding such Hazardous Material in accordance with applicable Environmental Law.

#### (3) Environmental Indemnity.

Lessee shall indemnify, defend, and hold Lessor and Lessor's, officer, appointees, volunteers, employees, agents, successors and assigns free and harmless from and against all Damages that may at any time be imposed upon, incurred by, or asserted or awarded against Lessor in connection with or arising from any Breach of Lessee's obligations hereunder; or out of any violation by Lessee of any Environmental Law; or resulting in the imposition of any lien or claim for the recovery of any costs for environmental cleanup or other response costs relating to the release or threatened release of Hazardous Materials on the Lease Premises during the Lessee's tenancy. This obligation shall include any prior leases between Lessor and Lessee and will continue through any periods Lessee is in holdover, unlawful detainer, or any subsequent month-to-month tenancies created by operation of law. Lessee's obligations hereunder will survive the expiration or sooner termination of this Lease.

(4) Violation of this section shall constitute grounds for termination of the Lease. Lessor, shall notify Lessee when, in Lessor's opinion, Lessee has violated the provisions of this section. Lessee shall immediately discontinue the conduct and respond within five (5) business days. Lessee shall take all measures necessary to remedy the condition.

#### 14. QUITCLAIM

Lessee shall, upon the early termination of this Lease and at Lessor's request, execute and deliver to Lessor in a form provided by Lessor a good and sufficient release of all rights under this Lease. Should Lessee fail or refuse to deliver such a release, Lessor may record a written notice reciting such failure or refusal. This written notice shall, from the date of its recordation, be conclusive evidence against Lessee of the termination of this Lease and all other claimants.

#### 15. HOLDING-OVER

- (a) This Lease shall terminate without further notice upon the expiration of the term of this Lease. Lessee shall have removed any Improvements and completed any restoration as required by Lessor prior to the expiration of this Lease, and shall surrender possession of the Lease Premises. Any failure by the Lessee to remove Improvements, restore the Lease Premises, and/or surrender possession of the Lease Premises at the expiration or sooner termination of this Lease shall not constitute a renewal or extension and shall not give Lessee any rights in or to the Lease Premises or any part thereof except as expressly provided in this Lease. Lessee shall be deemed in unlawful detainer of the Lease Premises and Lessor shall be entitled to all resulting legal remedies.
- (b) Lessor may, in its sole discretion, choose to accept Rent for the Lease Premises instead of immediately taking legal action to recover possession of the Lease Premises. Any tenancy created by operation of law on Lessor's acceptance of rent shall be deemed a month-to-month tenancy regardless of what sum or sums Lessee delivers to Lessor. Except as set forth below, any subsequent tenancy created in this manner shall be on the same terms, covenants, and conditions set forth in this Lease insofar as such terms, covenants, and conditions can be applicable to a month-to-month tenancy
- (c) In recognition of the increased accounting, land management, and supervisory staff time required for month-to-month tenancies, the rent for each month or any portion thereof during such holdover period may be an amount equal to one hundred fifty percent (150%) of one-twelfth (1/12) of the total compensation for the most recent year paid. In the event this Lease does not require monetary compensation, Lessor shall have the right to establish rent based on the fair market value of the Lease Premises. The month-to-month tenancy may be terminated by Lessee or Lessor upon thirty (30) calendar days' prior written notice to the other.

#### 16. ADDITIONAL PROVISIONS

#### (a) Waiver

- (1) No term, covenant, or condition of this Lease and no omission, neglect, Default or Breach of any such term, covenant or condition shall be deemed to have been waived by Lessor's acceptance of a late or nonconforming performance or otherwise, unless such a waiver is expressly acknowledged by Lessor in writing. No delay or omission of Lessor to exercise any right or power arising from any omission, neglect, Default or Breach of term, covenant, or condition of this Lease shall be construed as a waiver or any acquiescence therein.
- (2) Any such waiver shall not be deemed to be a waiver of any other term, covenant or condition; of any successive Breaches of the same term, covenant, or condition; or of any other Default or Breach of any term, covenant or condition of this Lease.

#### (b) Time

Time is of the essence for this Lease and each and all of its terms, covenants or conditions in which performance is a factor.

#### (c) Notice

All notices required to be given under this Lease shall be given in writing, sent by U.S. Mail with postage prepaid, to Lessor at the offices of the State Lands Commission and the Lessee at the address specified in this Lease. Lessee shall give Lessor notice of any change in its name or address.

#### (d) Consent

Where Lessor's consent is required under this Lease its consent for one transaction or event shall not be deemed to be a consent to any subsequent occurrence of the same or any other transaction or event.

#### (e) Changes

This Lease may be terminated and its term, covenants, and conditions amended, revised, or supplemented only by mutual written agreement of the parties.

#### (f) Successors

The terms, covenants, and conditions of this Lease shall extend to and be binding upon and inure to the benefit of the heirs, successors, and assigns of the respective parties.

#### (g) Joint and Several Obligation

If more than one Lessee is a party to this Lease, the obligations of the Lessees shall be joint and several.

#### (h) Captions

The section and paragraph captions used in this Lease are for the convenience of the parties. The captions are not controlling and shall have no effect upon the construction or interpretation of this Lease.

#### (i) Severability

If any term, covenant or condition of this Lease is determined by a court of competent jurisdiction to be invalid or unenforceable, the remainder of this Lease shall not be affected thereby, and each term and provision of this Lease shall remain valid and enforceable to the fullest extent permitted by law.

#### (i) Representations

Lessee agrees that no representations have been made by Lessor or by any person or agent acting for Lessor. Lessor and Lessee agree and acknowledge that this document contains the entire agreement of the parties, that there are no verbal agreements, representations, warranties or other understandings affecting this Lease, and Lessor and Lessee, as a material part of the consideration of this Lease, waive all claims against the other for rescission, damages, or otherwise by reason of any alleged covenant, agreement or understanding not contained in this Lease.

#### (k) Gender and Plurality

In this Lease, the masculine gender includes both the feminine and neuter, and the singular number includes the plural whenever the context so requires.

#### (1) Survival of Certain Covenants

All covenants pertaining to bond, insurance, indemnification, restoration obligations, Breach, Default, and remedies shall survive the expiration or earlier termination of this Lease until Lessee has fulfilled all obligations to restore the Lease Premises as required by this Lease.

#### (m) Counterparts

This agreement may be executed in any number of counterparts and by different parties in separate counterparts. Each counterpart when so executed shall be deemed to be an original and all of which together shall constitute one and the same agreement.

#### (n) Delegation of Authority

Lessor and Lessee acknowledge Lessor as defined herein includes the Commission Members, their alternates or designees, and the staff of the Commission. The ability of staff of the Commission to give consent, or take other discretionary actions described herein will be as described in the then-current delegation of authority to Commission staff. All other powers are reserved to the Commission.

#### STATE OF CALIFORNIA - STATE LANDS COMMISSION

#### LEASE NO. PRC

This Lease shall become effective only when approved by and executed on behalf of the State Lands Commission of the State of California and a duly executed copy has been delivered to Lessee. The submission of this Lease by Lessor, its agent, or representative for examination by Lessee does not constitute an option or offer to lease the Lease Premises upon the terms and conditions contained herein, or a reservation of the Lease Premises in favor of Lessee. Lessee's submission of an executed copy of this Lease to Lessor shall constitute an offer to Lessor to lease the Lease Premises on the terms and conditions set forth herein.

IN WITNESS WHEREOF, the parties hereto have executed this Lease as of the date hereafter affixed.

LESSEE: STANISLAUS COUNTY	LESSOR: STATE OF CALIFORNIA STATE LANDS COMMISSION
By:	By:
Title:	Title:
Date:	Date:
ATTACH ACKNOWLEDGMENT	Execution of this document was authorized by the California State Lands Commission on
	(Month Day Year)


APPROVED AS TO FORM: STANISLAUS COUNTY COUNSEL

DATE: 10/27/2015

Form51.16 (Rev. 10/14)

# PUBLIC ACCESS FEASIBILITY STUDY

# SANTA FE AVENUE OVER TUOLUMNE RIVER BRIDGE REPLACEMENT PROJECT



# STANISLAUS COUNTY, CALIFORNIA

Federal Project No.: BRLSZ-5938 (188) State Bridge No.: 38C-0003

> Prepared For: COUNTY OF STANISLAUS 1716 Morgan Road Modesto, CA 95358

Prepared By:
DOKKEN ENGINEERING
110 Blue Ravine Road, Suite 200
Folsom, CA 95630

July 2015

# **Table of Contents**

Attachment 5: Cost Estimates

I.	Introduction	1			
II.	Project Purpose	1			
III.	Project Description	1			
IV.	Physical Environment at Project Site	2			
V.	Existing Access Conditions	2			
VI.	Future Access Opportunities	3			
	Northwest Quadrant (Q1)	3			
	Southwest Quadrant (Q2)	3			
	Northeast Quadrant (Q3)	4			
	Southeast Quadrant (Q4)	4			
VII.	Impact Assessment	4			
	Northwest Quadrant (Q1)	4			
	Southwest Quadrant (Q2)	5			
	Northeast Quadrant (Q3)	6			
	Southeast Quadrant (Q4)	6			
VIII	. Coordination with Other Agencies	7			
IX.	Findings	7			
Atta	chments				
Attac	chment 1: Project Vicinity				
Attac	chment 2: Project Location Map				
Attac	chment 3: Quadrant Map				
Attac	achment 4: Conceptual Access Exhibits				

#### I. Introduction

This study examines the feasibility of providing public access to the Tuolumne River at the Santa Fe Avenue Bridge in conformance with *California Streets and Highways Code 991*, due to the widening of the Santa Fe Avenue Bridge across a navigable river.

California Streets and Highway Code 991 states: "Before any bridge on a county highway is constructed over any navigable river, the Board of Supervisors, after a study and public hearing on the question, shall determine and shall prepare a report on the feasibility of providing public access to the river for recreational purposes and a determination as to whether such public access shall be provided."

# **II.** Project Purpose

The purpose of the Santa Fe Avenue Bridge Replacement Project is to replace a seismically deficient and Functionally Obsolete bridge by:

- Replacing the bridge with a structure that can withstand seismically induced soil liquefaction and associated lateral spreading; and,
- Widening the bridge to include standard lanes, shoulders, and bridge railing.

# **III.** Project Description

The Santa Fe Avenue Bridge, which crosses the Tuolumne River just east of Modesto, connects the nearby communities of Empire and Hughson in central Stanislaus County (Attachment 1: Project Vicinity and Attachment 2: Project Location). The Burlington Northern Santa Fe Railroad is located immediately west and parallel to Santa Fe Avenue. The Lakewood Memorial Park cemetery is southeast of the Santa Fe Avenue Bridge and residential and light industrial properties lie northeast and southwest of the bridge.

The Santa Fe Avenue Bridge, constructed in 1947, spans the Tuolumne River in a north-south direction with the river flowing in an east to west direction. Santa Fe Avenue has two travel lanes (approximately 10 feet wide each). The existing bridge is an eight-span, reinforced concrete T-girder structure with concrete piers. Each span is approximately 75 feet long with a total bridge length of approximately 495 feet.

Previous structural and geotechnical analysis of the bridge, prepared by Dokken Engineering through the State's Local Agency Seismic Retrofit program in 1997, determined that the bridge is seismically deficient and should be replaced. Additionally, Caltrans maintenance inspection records show that the bridge is Functionally Obsolete due to its non-standard width and non-crash rated railing. In response, Stanislaus County Department of Public Works proposes to replace the bridge and secure a combination of Local Bridge Seismic Safety Retrofit Program and

Highway Bridge Program funds for preliminary engineering, environmental, right of way acquisition, and construction.

The proposed bridge replacement is a three span, 520-foot long by 55-foot wide, cast-in-place pre-stressed concrete box girder bridge. The bridge will accommodate two 12-foot lanes, two 8-foot shoulders, a 12-foot center median, and two 1.5-foot bridge railings. The bridge will be supported by a total of four 7-foot diameter columns (2 columns per pier). The proposed roadway will include approximately 1,025 feet of roadway south of the bridge, 820 feet of roadway north of the bridge, and modification of three driveways due to the revised horizontal and vertical alignment of Santa Fe Avenue.

## IV. Physical Environment at Project Site

At the project site, the Tuolumne River occupies a large, slightly entrenched, mildly meandering channel with a slope less than 2% toward the west. The banks of the river channel are broken by relatively flat terraces, joined by steeper slopes ranging in inclination from approximately 5H:1V (horizontal to vertical) to 3H:1V. At the bridge site, the top of both north and south banks is at an elevation of approximately 95 feet NAVD 88 and the elevation of the river channel bottom is approximately 40 feet NAVD 88. The existing bridge deck elevation is approximately 94 feet NAVD 88. The river banks are heavily vegetated with shrubs, grasses, and mature trees, including Valley Elderberry shrubs which provide habitat for the Federally Listed Endangered Species, the Valley Elderberry Longhorn Beetle (VELB).

# V. Existing Access Conditions

The current project site does not have formal pedestrian/bicycle access as there are no sidewalks or bike lanes leading to the bridge from the north or the south. The site is generally accessed by car. For evaluation purposes, the site is divided into four quadrants (Attachment 3: Quadrant Layout).

In the northwest quadrant (Q1), there is evidence of the public parking on the wide dirt shoulder between the existing roadway and BNSF Railroad. At this location, there is a BNSF access road that is gated and posted with "No Trespassing" signs. However, the public has been observed walking around the gate and traversing BNSF property to access the river. The grades are too steep within County right of way to safely walk down to the river.

In the southwest quadrant (Q2), there is a driveway leading to agricultural properties and an access gate to BNSF property. The driveway has a steep grade that is not conducive to parking. Although posted with "No Trespassing" signs, bicycle and pedestrians can gain access to the river by walking around the BNSF gate. The grades within the County's right of way are too steep to safely access the river from Santa Fe Avenue or the residential driveway.

In the northeast quadrant (Q3), there is evidence of the public parking on the wide dirt shoulder. Pedestrian access to the river is across private property, as grades are too steep within County right of way to safely walk down to the river.

In the southeast quadrant (Q4), there are no parking opportunities close to the bridge due to the existing narrow shoulder. Farther south is a cemetery driveway and parking lot, which are limited to customers of the cemetery. Pedestrian access to the river is across private property, as grades are too steep within County right of way to safely walk down to the river.

Approximately 3.6 miles east of the Santa Fe Avenue Bridge there is public access to the Tuolumne River, including a boat launch, at the Fox Grove Park in Hughson, CA.

# VI. Future Access Opportunities

In the post-project condition, pedestrian and bicycle access to the bridge crossing will continue to be limited as the proposed roadway will not have sidewalks leading to the bridge from north or south, nor will the bridge have sidewalks crossing over the Tuolumne River. As such, formal public access to the Tuolumne River at the Santa Fe Avenue Bridge would need to accommodate both vehicular and bicycle/pedestrians.

The following concepts provide the minimal improvements necessary to provide access to the river at the four corners of the bridge.

## **Northwest Quadrant (Q1)**

Vehicular access at this location would be limited to the wide shoulder along southbound Santa Fe Avenue, as the terrain cannot accommodate a parking area west of the BNSF overhead tracks. In the post-project condition, Santa Fe Avenue will continue to have a wide shoulder in this location, providing an area for public parking. From this point, pedestrian/ bicycle access would be in the form of a paved path that would lead west from the parking area under the BNSF tracks. The path would lead down to the river with a switchback configuration in order to meet ADA grade requirements (See Attachment 4, Figure 1).

# Southwest Quadrant (Q2)

At this location, vehicular access would be provided via the existing residential driveway located at the southwest corner of the bridge. The easterly segment of this existing driveway would become a shared use roadway for residents and the public. The access road would continue to the northwest, leading to a paved parking lot. A paved pathway would lead from the parking lot down to the river, aligned in a switchback configuration to meet ADA grade requirements (See Attachment 4, Figure 2).

## Northeast Quadrant (Q3)

Vehicular access at this location would be limited to shoulder parking along northbound Santa Fe Avenue, as the terrain cannot accommodate a parking area east of the roadway. Since the roadway will have a standard 8 foot shoulder in the post-project condition, the shoulder would have to be widened an additional 4 feet to provide enough width for safe parking. The existing driveway leading to residential property would become a shared use driveway for residents and public access to the river. From there, a paved pathway would lead down to the river with a switchback configuration in order to meet ADA grade requirements (See Attachment 4, Figure 3).

## Southeast Quadrant (Q4)

At this location, vehicular access would be provided via the existing commercial driveway located southeast of the bridge. The easterly segment of this existing driveway would become a shared use roadway for cemetery patrons and the public. The access road would continue to the north, leading to a paved parking lot. A paved pathway would lead from the parking lot down to the river, aligned in a switchback configuration to meet ADA grade requirements (See Attachment 4, Figure 4).

# VII. Impact Assessment

Based on the concepts described above, following is an evaluation of the impacts that the public access improvements will have on the environment, adjacent properties, finances, schedule, and funding.

# **Northwest Quadrant (Q1)**

The following impacts were identified in association with providing public access to the Tuolumne River from the northwest quadrant of the Santa Fe Avenue Bridge.

**Environmental:** Environmentally sensitive areas were identified within the original project limits. If public access were constructed at this location there would be additional impacts to VELB and additional mitigation would be required. As a result, the environmental document would have to be updated and reapproved and the environmental permits would have to be modified.

**Right of Way:** To provide ADA compliant pedestrian/ bicycle access to the Tuolumne River, an additional 1.16 acres of right of way would need to be acquired: a 0.06 acre easement from BNSF and a 1.10 acre easement from industrial property, in order to provide public access.

**Schedule:** Revisions to the environmental document and permits, additional right of way acquisition, coordination with the railroad, and design changes would add over two years to the project schedule.

<u>Cost</u>: This bridge replacement project is funded through Local Bridge Seismic Safety Retrofit Program and the Highway Bridge Program. Public access improvements would not be eligible for funding from these sources. As a result, the public access improvements would need to be funded through the County's local funds.

Public access improvements at this location would cost approximately \$1,020,000 (See Attachment 5, Table 1). The County's current budget has been reviewed and there are currently no additional monetary resources to fund these improvements.

### Southwest Quadrant (Q2)

The following impacts were identified in association with providing public access to the Tuolumne River from the southwest quadrant of the Santa Fe Avenue Bridge.

**Environmental:** Environmentally sensitive areas were identified within the original project limits. If public access were constructed at this location there would be additional impacts to VELB and additional mitigation would be required. As a result, the environmental document would have to be updated and reapproved and the environmental permits would have to be modified.

**Right of Way:** To provide public access to the river, the County would have to purchase easements from private property northwest of the existing driveway. The driveway itself would also have to be converted to a shared access roadway in the form of an easement. An additional 0.87 acres of right of way would need to be acquired: 0.07 acres of easement from BNSF and 0.80 acres of easement from agricultural property, in order to construct access improvements to the Tuolumne River.

<u>Schedule</u>: Revisions to the environmental document and permits, coordination with the railroad, additional right of way acquisition, and design changes would add over two years to the project schedule.

<u>Cost</u>: This bridge replacement project is funded through Local Bridge Seismic Safety Retrofit Program and the Highway Bridge Program. Public access improvements would not be eligible for funding from these sources. As a result, the public access improvements would need to be funded through the County's local funds.

Public access improvements at this location would cost approximately \$700,000 (See Attachment 5, Table 2). The County's current budget has been reviewed and there are currently no funds available to pay for these improvements.

### Northeast Quadrant (Q3)

The following impacts were identified in association with providing public access to the Tuolumne River from the northeast quadrant of the Santa Fe Avenue Bridge.

**Environmental:** Environmentally sensitive areas were identified within the original project limits. If public access were constructed at this location there would be additional impacts to VELB and additional mitigation would be required. As a result, the environmental document would have to be updated and reapproved and the environmental permits would have to be modified.

<u>Right of Way</u>: In order to provide public access to the river, the County would have to acquire an additional 0.05 acres of right of way in fee and 1.34 acres in easements from residential property in the northeast quadrant. The driveway itself would also have to be converted to a shared access roadway.

<u>Design</u>: Due to existing steep terrain, the pedestrian/ bicycle facilities in this quadrant would require extensive improvements, including paving, grading, and retaining walls to provide parallel parking on Santa Fe Avenue and ADA compliant access to the river.

**Schedule:** Revisions to the environmental document and permits, additional right of way acquisition, and design changes would add approximately two years to the project schedule.

<u>Cost</u>: This bridge replacement project is funded through Local Bridge Seismic Safety Retrofit Program and the Highway Bridge Program. Public access improvements would not be eligible for funding from these sources. As a result, the public access improvements would need to be paid for through the County's local funds.

Public access improvements at this location would cost approximately \$820,000 (See Attachment 5, Table 3). The County's current budget has been reviewed and there are currently no additional monetary resources to fund these improvements.

# Southeast Quadrant (Q4)

The following impacts were identified in association with providing public access to the Tuolumne River from the southeast quadrant of the Santa Fe Avenue Bridge.

**Environmental:** Environmentally sensitive areas were identified within the original project limits. If public access were constructed at this location there would be additional impacts to VELB and additional mitigation would be required. As a result, the environmental document would have to be updated and reapproved and the environmental permits would have to be modified.

<u>Right of Way</u>: Providing public access to the Tuolumne River at this location would require the acquisition of 0.89 acres of additional easements from the Lakewood Memorial Park Cemetery, including provisions for a shared access driveway. In addition, extensive improvements such as paving, grading, and retaining walls, would have to be constructed to provide ADA compliant access to the river, due to areas of steep terrain.

**Schedule:** Revisions to the environmental document and permits, additional right of way acquisition, and design changes would add approximately two years to the project schedule.

<u>Cost</u>: This bridge replacement project is funded through Local Bridge Seismic Safety Retrofit Program and the Highway Bridge Program. Public access improvements would not be eligible for funding from these sources. As a result, the public access improvements would need to be funded through the County's local funds.

Public access improvements at this location would cost approximately \$550,000 (See Attachment 5, Table 4). The County's current budget has been reviewed and there are currently no additional funds available to pay for these improvements.

# VIII. Coordination with Other Agencies

Coordination with many agencies would be required to obtain review, approval and permitting for construction of public access facilities, including:

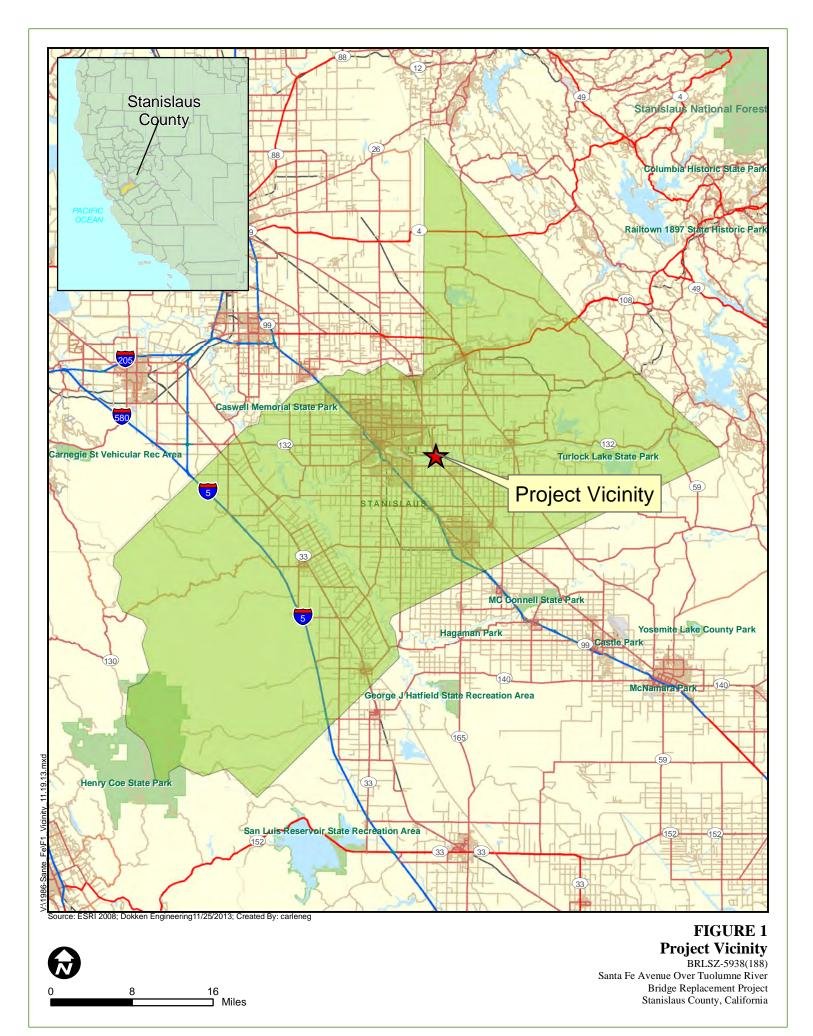
- California Regional Water Quality Control Board
- United States Army Corp of Engineers
- California Department of Fish and Wildlife
- Central Valley Flood Protection Board
- State Lands Commission
- BNSF Railway

# IX. Findings

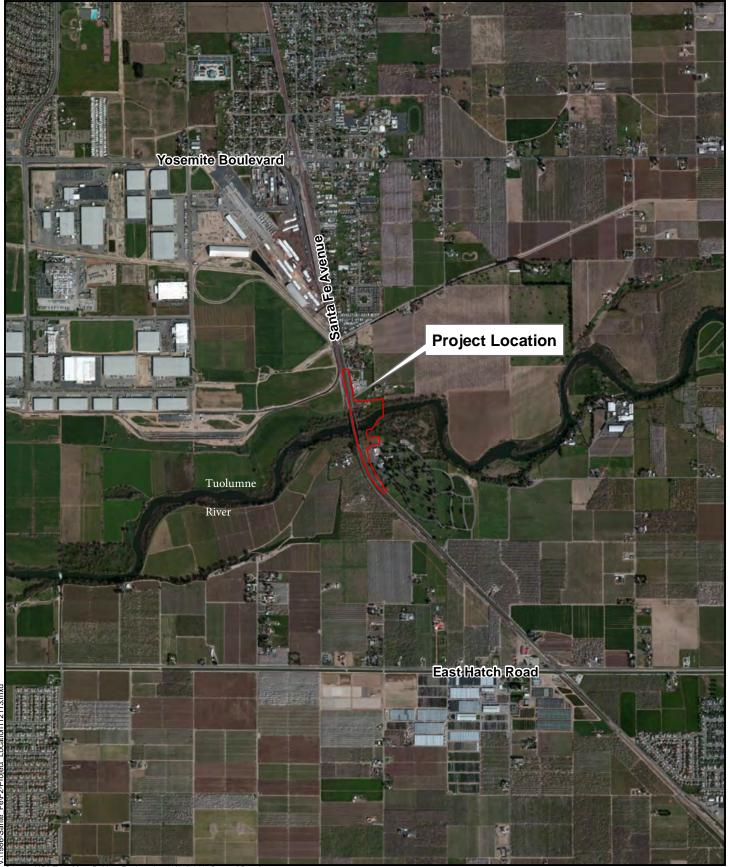
It is not practical to construct new public access facilities within County right of way at the new bridge. The combination of land acquisition, environmental impacts, and funding constraints make this site impractical for construction of a new public access.

Current access areas to the river, including Fox Grove Park, should continue to be advertised as viable access points to the river.

# ATTACHMENT 1 Project Vicinity



# ATTACHMENT 2 Project Location Map



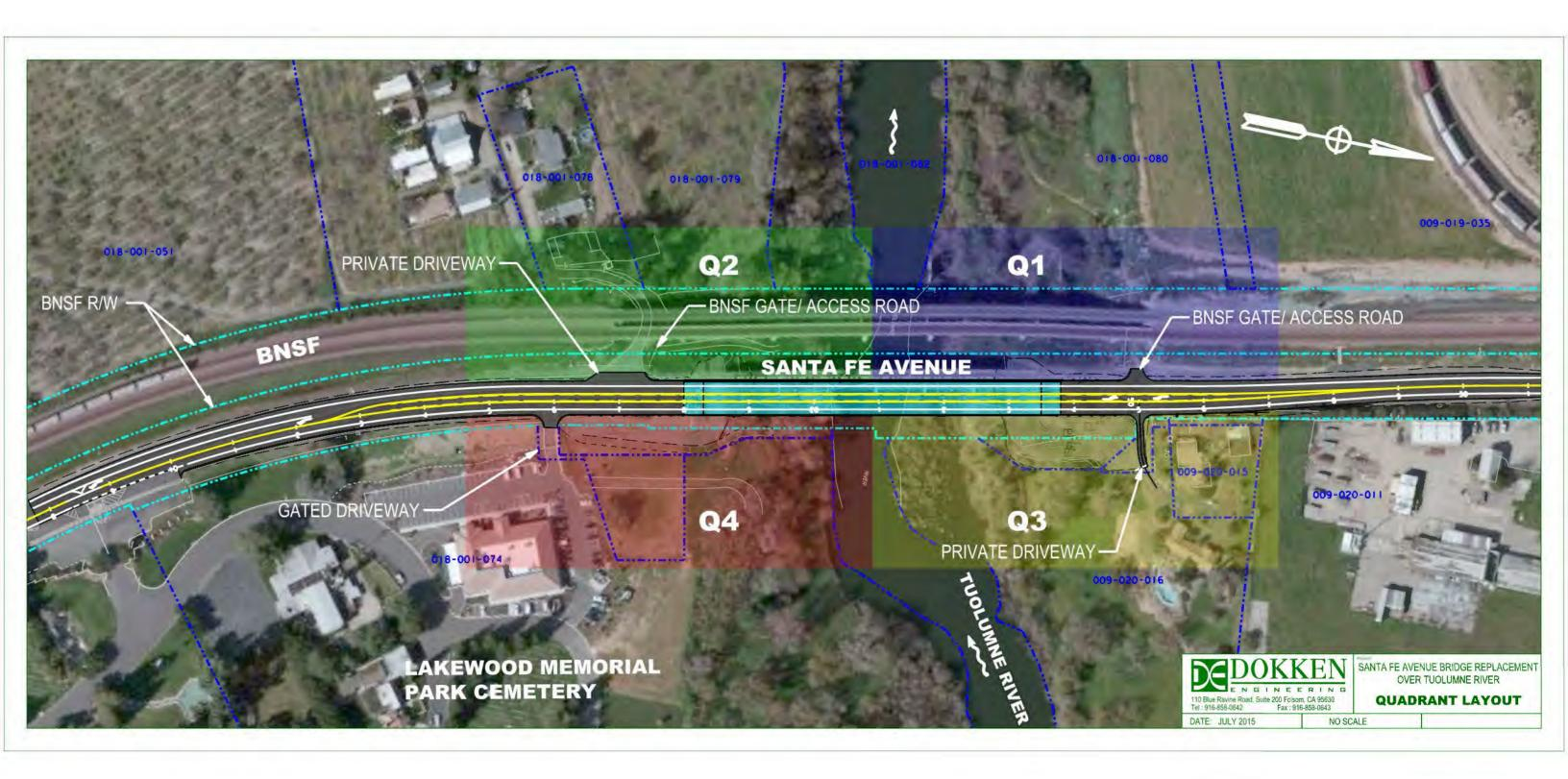
ource: USA Topo Map; Dokken Engineering 11/25/2013; Created By: cherryz



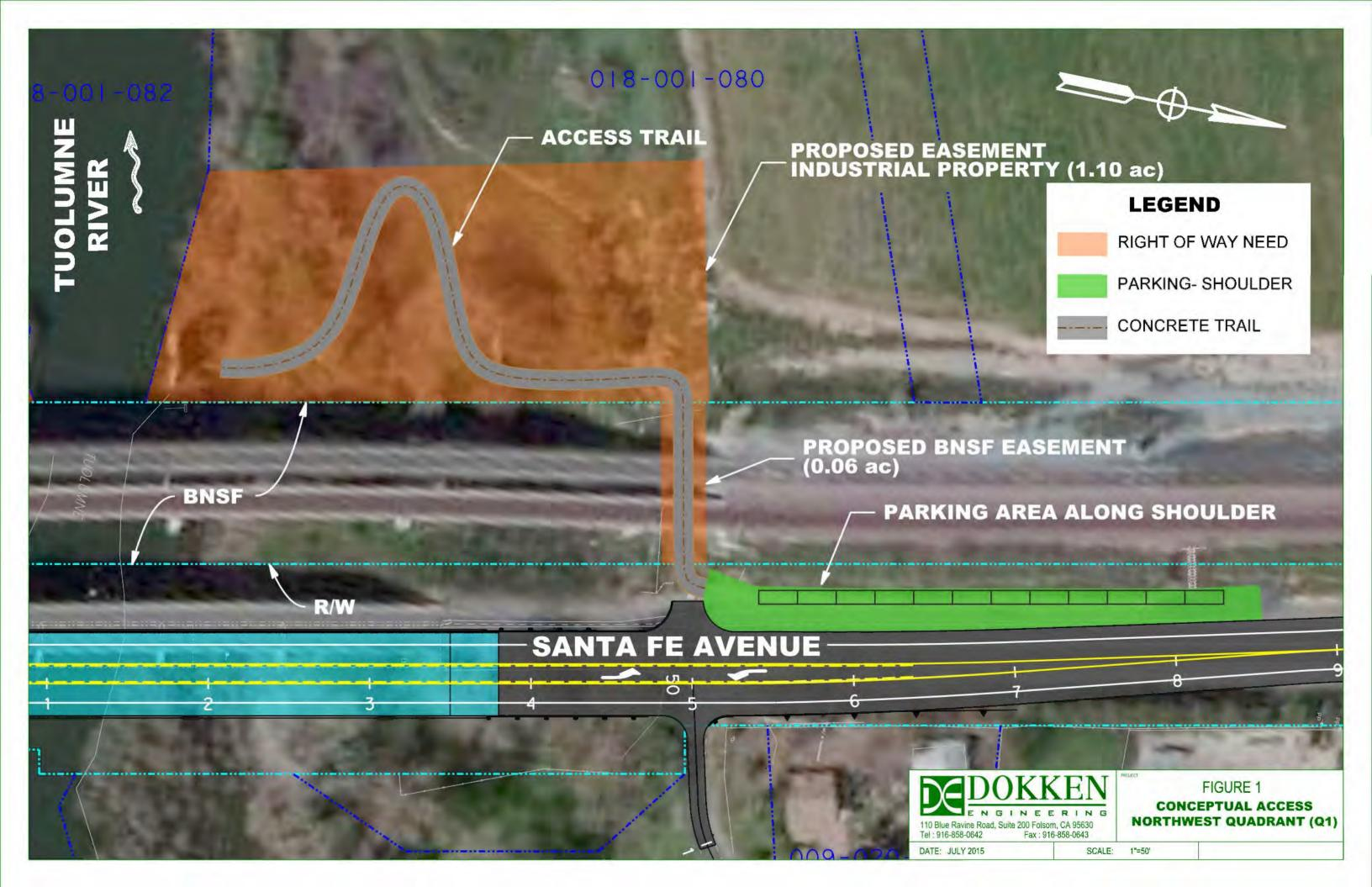
# FIGURE 2 **Project Location**

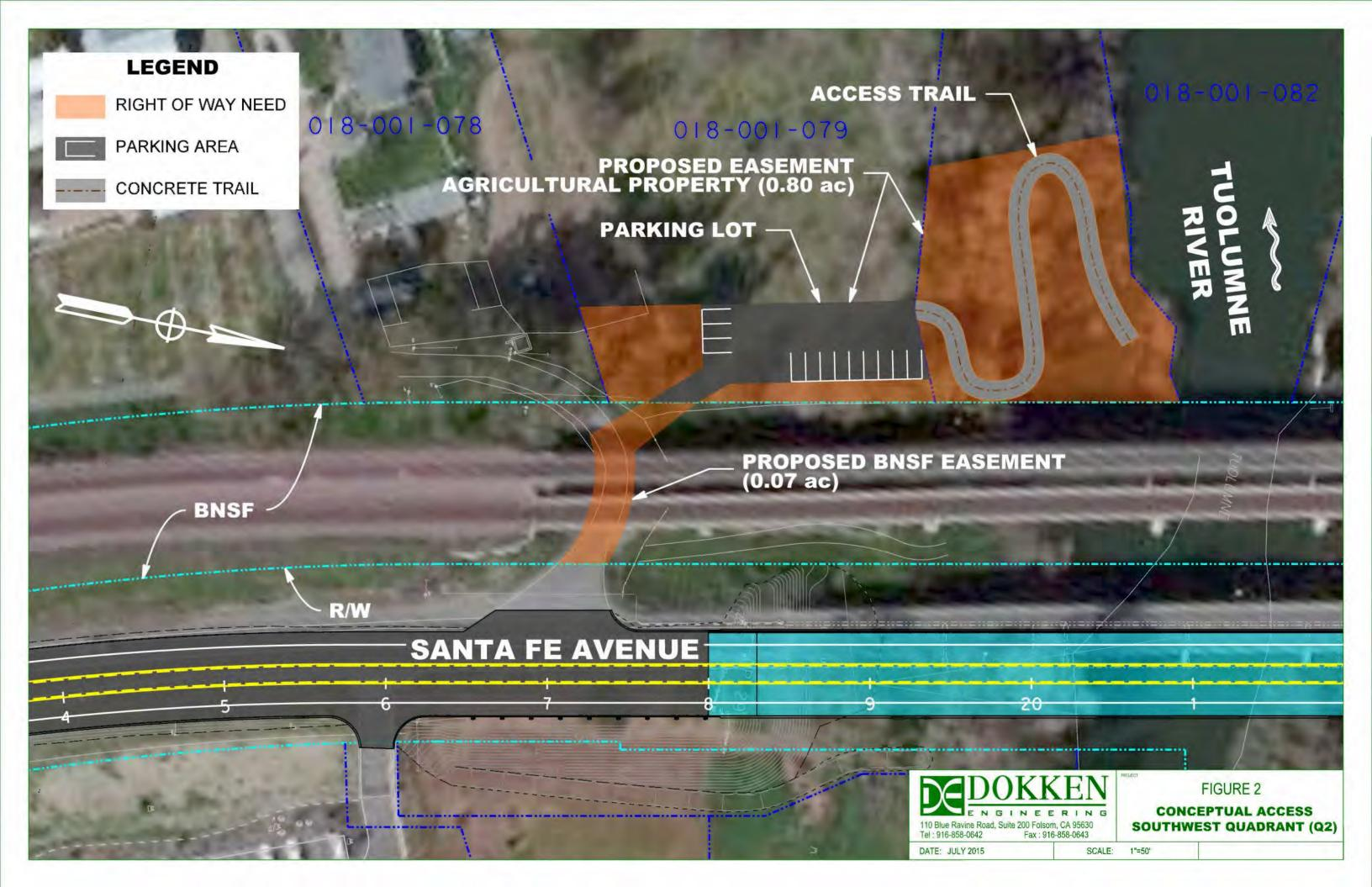
BRLSZ-5938(188) Santa Fe Avenue Over Tuolumne River Bridge Replacement Project Stanislaus County, California

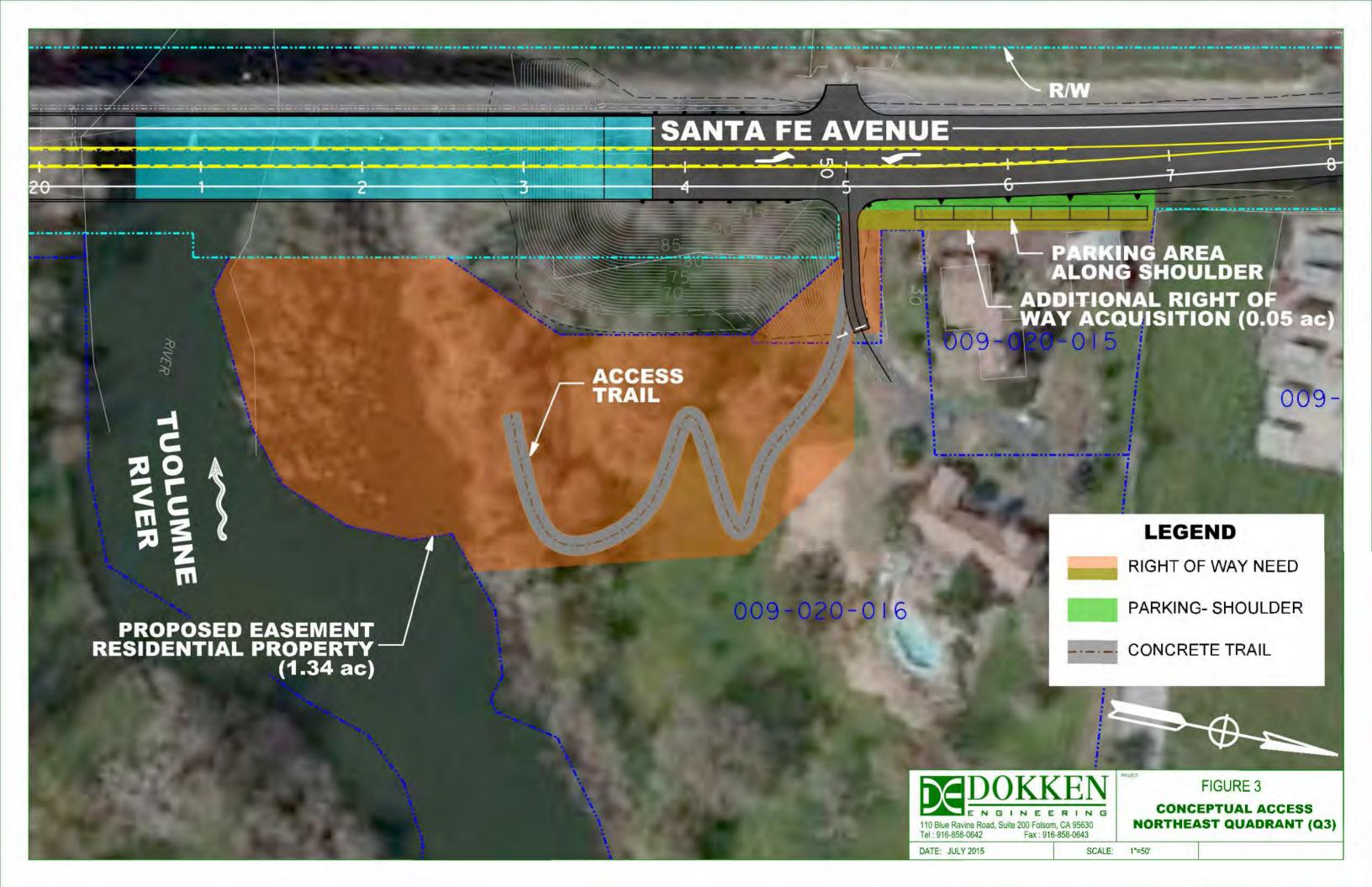
# ATTACHMENT 3 Quadrant Map

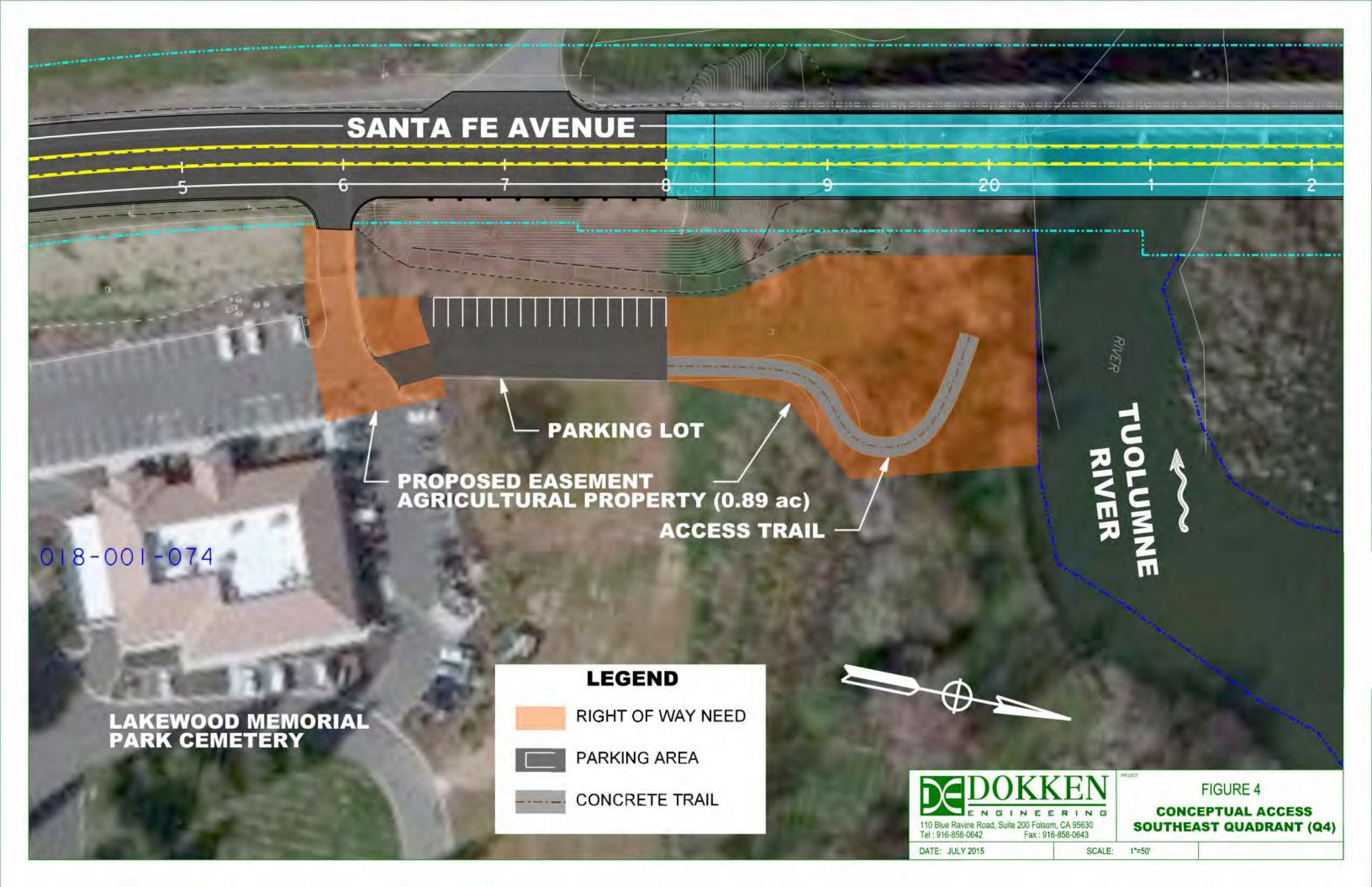


# ATTACHMENT 4 Conceptual Access Exhibits









# ATTACHMENT 5 Cost Estimates



#### Table 1 Santa Fe Avenue Bridge Northwest Quadrant

#### **PROJECT SCOPE:**

Construct a pedestrian/ bicycle trail underneath BNSF Railway overhead tracks, which meets ADA requirements.

CONSTRUCTION MATERIALS  Roadwork (Parking Area)  Roadwork (New Roadway)	0 0 0 6,820 0 0 1 0 0	SF SF SF LF SF EA EA LF LS	\$5 \$15 \$50 \$35 \$50 \$250,000 \$4,000 \$0 \$0	SF SF LF SF EA EA LF	\$100,000 \$50,000 \$0 \$0 \$341,000 \$0 \$0 \$4,000 \$0
Environmental Document & PS&E  ENVIRONMENTAL MITIGATION  Environmental Mitigation  CONSTRUCTION MATERIALS  Roadwork (Parking Area)  Roadwork (New Roadway)  Roadwork (Trail)  Curb and Gutter  Retaining Walls  Signals  Lighting (Cobra Head)  Supplemental Drainage	0 0 6,820 0 0 0 1	SF SF SF LF SF EA EA	\$5 \$15 \$50 \$35 \$50 \$250,000 \$4,000 \$0	SF SF SF LF SF EA	\$50,000 \$0 \$0 \$341,000 \$0 \$0 \$0 \$4,000
Environmental Mitigation  CONSTRUCTION MATERIALS  Roadwork (Parking Area)  Roadwork (New Roadway)  Roadwork (Trail)  Curb and Gutter  Retaining Walls  Signals  Lighting (Cobra Head)  Supplemental Drainage	0 0 6,820 0 0 0 1	SF SF SF LF SF EA EA	\$5 \$15 \$50 \$35 \$50 \$250,000 \$4,000 \$0	SF SF SF LF SF EA	\$50,000 \$0 \$0 \$341,000 \$0 \$0 \$0 \$4,000
CONSTRUCTION MATERIALS  Roadwork (Parking Area)  Roadwork (New Roadway)  Roadwork (Trail)  Curb and Gutter  Retaining Walls  Signals  Lighting (Cobra Head)  Supplemental Drainage	0 0 6,820 0 0 0 1	SF SF SF LF SF EA EA	\$5 \$15 \$50 \$35 \$50 \$250,000 \$4,000 \$0	SF SF SF LF SF EA	\$0 \$0 \$341,000 \$0 \$0 \$0 \$0 \$4,000
CONSTRUCTION MATERIALS  Roadwork (Parking Area)  Roadwork (New Roadway)  Roadwork (Trail)  Curb and Gutter  Retaining Walls  Signals  Lighting (Cobra Head)  Supplemental Drainage	0 6,820 0 0 0 1 0	SF SF LF SF EA LA LF	\$15 \$50 \$35 \$50 \$250,000 \$4,000 \$0	SF SF LF SF EA EA	\$0 \$0 \$341,000 \$0 \$0 \$0 \$0 \$4,000
Roadwork (New Roadway) Roadwork (Trail) Curb and Gutter Retaining Walls Signals Lighting (Cobra Head) Supplemental Drainage	0 6,820 0 0 0 1 0	SF SF LF SF EA LA LF	\$15 \$50 \$35 \$50 \$250,000 \$4,000 \$0	SF SF LF SF EA EA	\$0 \$341,000 \$0 \$0 \$0 \$0 \$4,000
Roadwork (Trail)  Curb and Gutter  Retaining Walls  Signals  Lighting (Cobra Head)  Supplemental Drainage	6,820 0 0 0 1 0 0	SF LF SF EA LF	\$50 \$35 \$50 \$250,000 \$4,000 \$0	SF LF SF EA EA	\$341,000 \$0 \$0 \$0 \$0 \$4,000
Curb and Gutter Retaining Walls Signals Lighting (Cobra Head) Supplemental Drainage	0 0 0 1 0	LF SF EA EA LF	\$35 \$50 \$250,000 \$4,000 \$0	LF SF EA EA	\$0 \$0 \$0 \$4,000
Retaining Walls Signals Lighting (Cobra Head) Supplemental Drainage	0 0 1 0	SF EA EA LF	\$50 \$250,000 \$4,000 \$0	SF EA EA	\$0 \$0 \$4,000
Signals Lighting (Cobra Head) Supplemental Drainage	0 1 0 0	EA EA LF	\$250,000 \$4,000 \$0	EA EA	\$0 \$4,000
Lighting (Cobra Head) Supplemental Drainage	1 0 0	EA LF	\$4,000 \$0	EA	\$4,000
Supplemental Drainage	0	LF	\$0		
	0		•	LF	<b>የ</b> በ
Sunnlemental Structures		LS	40		ΦU
Supplemental Structures	0		ΦU	LS	\$0
Supplemental Earthwork	0	CY	\$22	CY	\$0
Supplemental Erosion Control	1	LS	\$10,000	LS	\$10,000
Landscaping	0	SF	\$2	SF	\$0
	subtotal				\$355,000
Minor Items	15%				\$53,250
Mobilization	10%				\$40,825
Contingency	10%				\$44,907.50
	Construction Items subtotal				<i>\$493,983</i>
RIGHT OF WAY					
Temporary Construction Easement (Residential Property)	0.00	Acre	\$30,000	Acre	<b>\$0</b>
Easement (Residential Property)	0.00	Acre	\$70,000	Acre	<b>\$0</b>
Temporary Construction Easement (Commercial Property)	0.00	Acre	\$100,000	Acre	<b>\$0</b>
Easement (Industrial Property)	1.10	Acre	\$262,000	Acre	\$288,200
BNSF Easement	0.06	Acre	\$262,000	Acre	\$15,720
Utility Relocations	0.00	LS	\$60,000	LS	\$0
			Su	ıbtotal	\$303,920
ADMINISTRATION					
Construction Administration	15%				\$74,097
					\$0
			Su	ıbtotal	\$74,097
TOTAL PROJECT COST	\$1,020,000				



# Table 2 Santa Fe Avenue Bridge Southwest Quadrant

#### **PROJECT SCOPE:**

Construct a parking area and pedestrian/ bicycle trail underneath BNSF Railway overhead tracks, which meets ADA requirements.

ITEM	QUANT	ΙΤΥ	UNIT CO	ST	ITEM COST
PRELIMINARY ENGINEERING					
Environmental Document & PS&E					\$100,000
ENVIRONMENTAL MITIGATION					,,
Environmental Mitigation	Environ	mentall	y Sensitive Ar	rea	\$50,000
CONSTRUCTION MATERIALS			,	Į.	. ,
Roadwork (Parking Area)	7,135	SF	\$5	SF	\$35,675
Roadwork (Modify Roadway)	4,325	SF	\$9	SF	\$38,925
Roadwork (Trail)	4,450	SF	\$50	SF	\$222,500
Curb and Gutter	0	LF	\$35	LF	\$0
Retaining Walls	0	SF	\$50	SF	\$0
Signals	0	EA	\$250,000	EA	\$0
Lighting (Cobra Head)	1	EA	\$4,000	EA	\$4,000
Supplemental Drainage	100	LF	\$100	LF	\$10,000
Supplemental Structures	0	LS	\$0	LS	\$0
Supplemental Earthwork	0	CY	\$22	CY	\$0
Supplemental Erosion Control	1	LS	\$10,000	LS	\$10,000
Landscaping	0	SF	\$2	SF	\$0
	subtotal				\$321,100
Minor Items	15%				\$48,165
Mobilization	10%				\$36,927
Contingency	10%				\$40,619.15
	Construction Items subtotal				\$446,811
RIGHT OF WAY					
Temporary Construction Easement (Residential Property)	0.00	Acre	\$30,000	Acre	<b>\$0</b>
Easement (Residential Property)	0.00	Acre	\$70,000	Acre	<b>\$0</b>
Temporary Construction Easement (Commercial Property)	0.00	Acre	\$100,000	Acre	\$0
Easement (Agricultural Property)	0.80	Acre	\$25,000	Acre	\$20,000
BNSF Easement	0.07	Acre	\$262,000	Acre	\$18,340
Utility Relocations	0.00	LS	\$60,000	LS	<b>\$0</b>
			Su	btotal	\$38,340
ADMINISTRATION					
Construction Administration	15%				\$67,022
					<b>\$0</b>
	Subtotal				\$67,022
TOTAL PROJECT COST	\$700,000				



# Table 3 Santa Fe Avenue Bridge Northeast Quadrant

#### **PROJECT SCOPE:**

Construct a pedestrian/ bicycle trail within residential propoerty, which meets ADA requirements.

ITEM	QUANT	ITY	UNIT CO	ST	ITEM COST
PRELIMINARY ENGINEERING		'			
Environmental Document & PS&E					\$150,000
ENVIRONMENTAL MITIGATION					,
Environmental Mitigation	Environmentally Sensitive Area				\$50,000
CONSTRUCTION MATERIALS					
Roadwork (Parking Area)	0	SF	\$5	SF	\$0
Roadwork (New Roadway)	0	SF	\$15	SF	\$0
Roadwork (Trail)	5,400	SF	\$50	SF	\$270,000
Curb and Gutter	0	LF	\$35	LF	\$0
Retaining Walls	880	SF	\$50	SF	\$44,000
Signals	0	EA	\$250,000	EA	\$0
Lighting (Cobra Head)	1	EA	\$4,000	EA	\$4,000
Supplemental Drainage	0	LF	\$0	LF	\$0
Supplemental Structures	0	LS	\$0	LS	\$0
Supplemental Earthwork	0	CY	\$22	CY	\$0
Supplemental Erosion Control	1	LS	\$10,000	LS	\$10,000
Landscaping	0	SF	\$2	SF	\$0
	subtotal				\$328,000
Minor Items	15%				\$49,200
Mobilization	10%				\$37,720
Contingency	10%				\$41,492.00
	Construction Items subtotal				\$456,412
RIGHT OF WAY					
Temporary Construction Easement (Residential Property)	0.00	Acre	\$30,000	Acre	\$0
Easement (Residential Property)	1.39	Acre	\$70,000	Acre	\$97,300
Temporary Construction Easement (Commercial Property)	0.00	Acre	\$100,000	Acre	\$0
Easement (Agricultural Property)	0.00	Acre	\$25,000	Acre	\$0
BNSF Easement	0.00	Acre	\$25,000	Acre	\$0
Utility Relocations	0.00	LS	\$60,000	LS	\$0
			Su	ıbtotal	\$97,300
ADMINISTRATION					
Construction Administration	15%				\$68,462
					\$0
	Subtotal				\$68,462
TOTAL PROJECT COST	\$820,000				



# Table 4 Santa Fe Avenue Bridge Southeast Quadrant

#### **PROJECT SCOPE:**

Construct a parking area and pedestrian/ bicycle trail within private property, which meets ADA requirements.

ITEM	QUANT	ITY	UNIT CC	OST	ITEM COST
PRELIMINARY ENGINEERING					
Environmental Document & PS&E					\$100,000
ENVIRONMENTAL MITIGATION					, ,
Environmental Mitigation	Environ	mentall	y Sensitive Aı	ea	\$20,000
CONSTRUCTION MATERIALS				***	ŕ
Roadwork (Parking Area)	7,530	SF	\$5	SF	\$37,650
Roadwork (Modify Roadway)	4,870	SF	\$9	SF	\$43,830
Roadwork (Trail)	2,985	SF	\$50	SF	\$149,250
Curb and Gutter	0	LF	\$35	LF	<b>\$0</b>
Retaining Walls	0	SF	\$50	SF	<b>\$0</b>
Signals	0	EA	\$250,000	EA	\$0
Lighting (Cobra Head)	1	EA	\$4,000	EA	\$4,000
Supplemental Drainage	100	LF	\$100	LF	\$10,000
Supplemental Structures	0	LS	\$0	LS	<b>\$0</b>
Supplemental Earthwork	0	CY	\$22	CY	<b>\$0</b>
Supplemental Erosion Control	1	LS	\$10,000	LS	\$10,000
Landscaping	0	SF	\$2	SF	\$0
		ıbtotal	\$254,730		
Minor Items	15%				\$38,210
Mobilization	10%				\$29,294
Contingency	10%				\$32,223.35
	Construction Items subtotal				\$354,457
RIGHT OF WAY					
Temporary Construction Easement (Residential Property)	0.00	Acre	\$30,000	Acre	<b>\$0</b>
Easement (Residential Property)	0.00	Acre	\$70,000	Acre	<b>\$0</b>
Temporary Construction Easement (Commercial Property)	0.00	Acre	\$100,000	Acre	\$0
Easement (Agricultural Property)	0.89	Acre	\$25,000	Acre	\$22,250
BNSF Easement	0.00	Acre	\$25,000	Acre	\$0
Utility Relocations	0.00	LS	\$60,000	LS	\$0
		•	Sı	ıbtotal	\$22,250
ADMINISTRATION					
Construction Administration	15%				\$53,169
					\$0
	Subtotal \$53				
TOTAL PROJECT COST	\$550,000				





# Santa Fe Avenue Bridge Replacement Project Public Access Feasibility Study

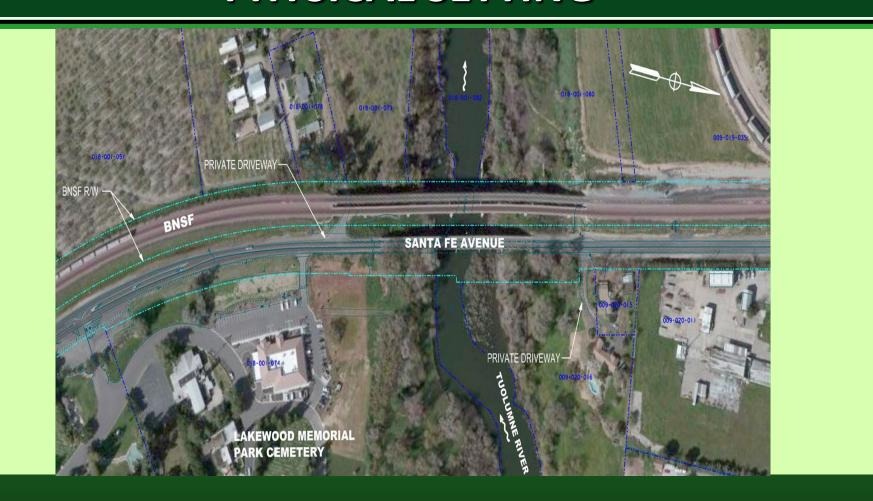


### **PURPOSE OF STUDY**

- Support renewal of State Land Commission lease.
- California Streets and Highway Code 991.



# **PHYSICAL SETTING**





# **PHYSICAL SETTING**





# **FOCUS OF STUDY**


Pedestrian, Bicycle, and Vehicle Access

























### IMPACTS

- Environmental: Impacts to VELB = additional mitigation.
- Right of Way: Additional 1.16 ac (0.06 BNSF easement + 1.10 industrial easement).
- Schedule: Adds two years to the project schedule.

### COST

- Approximately \$1,020,000.
- Not reimbursable from bridge funding.







#### IMPACTS

- Environmental: Impacts to VELB and additional mitigation would be required.
- Right of Way: Additional 0.87 ac (0.07 BNSF easement + 0.80 agricultural property easement).
- Schedule: Adds two years to the project schedule.

### COST

- Approximately \$700,000.
- Not reimbursable from bridge funding.







### IMPACTS

- Environmental: Impacts to VELB and additional mitigation would be required.
- Right of Way: Additional 0.05 ac residential right of way and 1.34 ac residential easement.
- Schedule: Adds two years to the project schedule.

#### DESIGN

Improvements of pedestrian/bicycle facilities.

#### COST

Approximately \$820,000 (non-reimbursable).







### IMPACTS

- Environmental: Impacts to VELB and additional mitigation would be required.
- Right of Way: Additional 0.89 ac of Lakewood Memorial Park Cemetery easement.
- Schedule: Adds approximately two years to the project schedule.

### COST

- Approximately \$550,000.
- Not reimbursable from bridge funding.



### **CONCLUSION**

The Santa Fe Avenue Bridge across the Tuolumne River is an impractical location for the creation of new public access due to the combined effects of:

- Land Acquisition
- Environmental Impacts
- Schedule Extensions
- Funding Constraints



### RECOMMENDATION

The public access to the Tuolumne River at Fox Grove Park should remain the County's primary public access point.

