THE BOARD OF SUPERVISORS OF THE COUNTY OF STANISLAUS ACTION AGENDA SUMMARY

DEPT: Planning and Community Development	BOARD AGENDA # *D-1
Urgent ┌── Routine ┌──	AGENDA DATE December 11, 2012
CEO Concurs with Recommendation YES NO (Information Attached)	4/5 Vote Required YES ☐ NO ■
SUBJECT:	
Approval of 2013 Williamson Act Contracts	
STAFF RECOMMENDATIONS:	
 Approve the listed 2013 Williamson Act Contracts subject 2012, action to approve the Implementation of AB 1265. 	at to the Board of Supervisor's November 6,
2. Authorize the Chairman to sign the listed contracts.	
 Direct the Clerk of the Board to forward the listed contract January 1, 2013, for recording. 	cts to the Clerk-Recorder's Office prior to
FISCAL IMPACT:	
The parcels requesting entrance into the Williamson Act are of \$13,388,048. Under the Williamson Act, the base land va The direct impact to the County General Fund for entering i approximately \$10,269.00. With the implementation of AB to only \$934.00.	llue of these parcels is reduced by \$9,133,461 nto these contracts as defined will be a loss of
BOARD ACTION AS FOLLOWS:	No . 2012-600
On motion of Supervisor Chiesa , Second and approved by the following vote, Ayes: Supervisors: Chiesa, Monteith, De Martini and Chairman O'Brish Noes: Supervisors: None Excused or Absent: Supervisors: None Abstaining: Supervisor: Withrow	en
1) X Approved as recommended 2) Denied 3) Approved as amended 4) Other: MOTION:	

This Item was removed from the consent calendar for discussion and consideration.

Christine Ferrare

ATTEST: CHRISTINE FERRARO TALLMAN, Clerk

File No.

DISCUSSION:

Applications requesting to establish thirteen (13) new Williamson Act Contracts with a combined acreage of approximately 942.45 acres have been received for 2013. These new parcels are being enrolled by owners wishing to take advantage of the property tax benefit applied to restricted parcels. All parcels are zoned A-2-40 (General Agriculture) and meet the parcel size and use requirements necessary to be in compliance with State law and County Uniform Rules.

Regulations for the formation of a Williamson Act Contract are set forth in California State Government Code and are listed as follows:

51240. Any city or county may by contract limit the use of agricultural land for the purpose of preserving such land pursuant and subject to the conditions set forth in the contract and in this chapter. A contract may provide for restrictions, terms, and conditions, including payments and fees, more restrictive than or in addition to those required by this chapter.

51241. If such a contract is made with any landowner, the city or county shall offer such a contract under similar terms to every other owner of agricultural land within the agricultural preserve in question. However, except as required by other provisions of this chapter, the provisions of this section shall not be construed as requiring that all contracts affecting land within a preserve be identical, so long as such differences as exist are related to differences in location and characteristics of the land and are pursuant to uniform rules adopted by the county or city.

51242. No city or county may contract with respect to any land pursuant to this chapter unless the land: (a) Is devoted to agricultural use. (b) Is located within an area designated by a city or county as an agricultural preserve.

51243. Every contract shall do both of the following: (a) Provide for the exclusion of uses other than agricultural, and other than those compatible with agricultural uses, for the duration of the contract. (b) Be binding upon, and inure to the benefit of, all successors in interest of the owner. Whenever land under a contract is divided, the owner of any parcel may exercise, independent of any other owner of a portion of the divided land, any of the rights of the owner in the original contract, including the right to give notice of nonrenewal and to petition for cancellation. The effect of any such action by the owner of a parcel created by the division of land under contract shall not be imputed to the owners of the remaining parcels and shall have no effect on the contract as it applies to the remaining parcels of the divided land. Except as provided in Section 51243.5, on and after the effective date of the annexation by a city of any land under contract with a county, the city shall succeed to all rights, duties, and powers of the county under the contract.

On January 1, 2004, Assembly Bill 1492 (Laird) took effect and should also be considered when entering property into the Williamson Act. Specifically, AB1492 limits the amount of non-agriculturally related structures on contracted lands which may also include residences.

On November 6, 2012, the Board of Supervisors approved the continued implementation of AB 1265 which provides an opportunity for counties to offset a portion of the loss of Williamson Act Subvention funds by establishing a local self-help subvention program. AB 1265 allows counties to voluntarily implement new contracts that are ten percent shorter in return for a ten percent reduction in the landowner's property tax relief. The increased revenue resulting from the reduction in the landowner's property tax relief is transferred directly in the County's General Fund. The proposed new contracts are subject to AB 1265, and, if approved, will be nine year contracts.

The Planning and Community Development Department has reviewed the applications and determined that all uses listed as being on the properties are consistent with agricultural use of the land. Therefore, Department staff recommends approval of all the applications being presented this year for 2013 Williamson Act Contracts.

POLICY ISSUES:

All of the proposals for Williamson Act Contracts are consistent with policies of the County. The General Plan Land Use and Agricultural Elements both encourage the use of the Williamson Act to help preserve agriculture as the primary industry of the County. The Agricultural Element specifically states that the County shall continue to participate in the Williamson Act program while supporting reasonable measures to strengthen the act and make it more effective. By providing a means to keep property taxes based on an agricultural income level rather than a market value which may be at a level based on speculation of future use, the Williamson Act helps agriculturists remain in production without premature conversion to urban uses. The Williamson Act program is consistent with the Board's goals and priorities of A Strong Agricultural Economy/Heritage.

STAFFING IMPACTS:

There are no staffing impacts associated with this item.

ATTACHMENTS AVAILABLE FROM CLERK

CONTACT PERSON:

Angela Freitas, Planning & Community Development Director

Telephone: (209) 525-6330

ATTACHMENTS:

List of 2013 Williamson Act Contracts

ATTACHMENT 1

NEW WILLIAMSON ACT CONTRACTS

CONTRACT NO.	APPLICANT/ PROPERTY OWNER(S)	SITE ADDRESS	ASSESSOR'S PARCEL NUMBER (APN) AND EXISTING USE	ACREAGE	
TBA	Charles and Beverly Golding	15337 Mellor Road, in the Hickman area.	019-012-026 Two single-family dwellings, outbuilding, and almond orchard.	29.72	
Additional Info	ormation: None.				
TBA	Matthew and Lynn	Howard Road, southeast corner	021-014-031	40.5	
	Maring	of Stark and Howard Roads, in the Westley area.	Row crops.		
Additional Info	ormation: None.		Property of the second second	14. 72	
TBA	Edward and Mildred	Howard Road, east of Stark	021-014-030	66.46	
	Maring	Road, in the Westley area.	Row crops.		
Addition Infor	mation: None.			S Part	
TBA	Thomas and Nancy	Howard Road, east of Stark	021-014-029	40.9	
	Maring	Road, in the Westley area.	Row crops.		
Additional Infe	ormation: None.)	rion diopo.	37 10	
TBA	Steve McManis	4500 Maze Boulevard, east of	007-041-003	214.7	
		Stone Avenue, in the Modesto area.	One house, one tank house, almond orchard.		
Additional Info	ormation: None.	Turou.			
TBA	Cathleen T. Grzanich,	Howard Road, west of Highway	009-012-042	51.29	
	Christen M. Withrow, Carolyn A. Stremfel, Matthew D. Maring, Sarah N. Brooks, Jon E. Maring, Thomas J. Maring, and Joel A.	33 and east of Stark Road, in the Westley area.	Almond orchard.		
Additional Info	ormation: None.				
TBA	Scot and Cari Olson	624 N. Verduga Road, west of	024-044-010	24.62	
	Door and Gan Gloon	N. Gratton, in the Turlock area.	Single-family dwelling, shed, barn and alfalfa.	202	
Additional Info	ormation: Looking at planti				
TBA	Gerald and Rosemary	5731 Downie Road, north of E.	019-034-048	38.53	
	Wagner	Keyes and south of Hamlow Roads, in the Denair area.	Two single-family dwellings, milk barn (not in use), corrals (not in use), silage pit (not in use), and almond orchard.	00.00	
Additional Info	ormation: None.				
TBA	Luis Rodriguez Ramos,	15479 26-Mile Road, in the	002-001-062	59.3	
1.30	Maria Rodriguez, Louis Cardenas, Jr., and Aida Cardenas	Oakdale area.	Irrigated pasture.		
Additional Info	ormation: None.				
ТВА	Steven and Melissa Scheuber	4873 Pioneer Road, in the Hughson area.	045-003-013 Single-family dwelling and row crops.	28.95	
		ng almond orchard in 2013.			
TBA	Steven and Gari Sperry	Warnerville Road, east of Emery Road, in the Oakdale	010-084-001, 010-084-002, 010-084-003, 010- 084-004, and 010-084-005 Almond orchards and oat hay.	260.02	
Additional Info	ormation: All parcels are lo	larea.	Allifolid dichards and dat flay.		
TBA	te Velde San Joaquin	2101 Costner Road, south of	003-022-010	50.19	
	County West Properties,	Ladd and east of Stoddard Roads, in the Modesto area.	Row crops.	00.10	
Additional Info	ormation: None.	III IVILIO, III BIC MOUCOLO GICG.			
TBA	Armelim and Maria de Sousa	3013 S. Moffett Road, east of S. Central Avenue and south of	058-017-004 Single-family dwelling and row crops.	37.27	
A -1-61411.1. *		Simmons Road, in the Turlock.			
additional Info	ormation: None.				
				942.45	

CALIFORNIA LAND CONSERVATION CONTRACT NO. 2013-01

RECORDED AT REQUEST OF STANISLAUS COUNTY BOARD OF SUPERVISORS

WHEN RECORDED RETURN TO STANISLAUS COUNTY PLANNING DEPARTMENT



Stanislaus, County Recorder Lee Lundrigan Co Recorder Office DOC- 2012-0113126-00

Acct 402-Counter Customers

Thursday, DEC 13, 2012 08:19:46

Tt1 Pd \$0.00

Rcpt # 0003309282

LLP/R2/1-6

THIS CALIFORNIA LAND CONSERVATION CONTRACT is made and entered into <u>December 11, 2012</u>, by and between the County of Stanislaus, a political subdivision of the State of California, hereinafter referred to as "County" and the undersigned landowners or the successors thereof, hereinafter referred to as "Owner" as follows:

The recitals and paragraphs 1 through 14, inclusive, of a certain Fictitious California Land Conservation Contract, recorded on February 1, 1979, as Instrument Number 48604, Book 3151, Page 132, in the Office of Recorder of the County of Stanislaus, State of California, are incorporated herein as if specifically set forth.

Owner and holders of security interests designate the following persons as the Agent for Notice to receive any and all notices and communications from County during the life of the Contract. Owner will notify County in writing of any change of designated persons or change of address for him.

DESIGNATED AGENT:

Charles G. Golding

Name

15930 Lampley Road

Address

Hickman, CA 95323

(209) 874-9435

City, State Zip

Phone Number

(16) Owner desires to place the following parcels of real property under Contract:

ASSESSORS PARCEL NUMBER	CODE AREA	ACREAGE	SITUS ADDRESS (If none, please provide Legal Description)
019-012-026	065-015	29.72	15337 Mellor Road, Hickman
		· · · · · · · · · · · · · · · · · · ·	

- (17) The effective date of this Contract shall be January 1, 2013.
- Uses on the subject property are limited to those specifically described in Chapter 21.20 of the Stanislaus County Code General Agriculture District (A-2), as effective each year upon renewal of the contract, which is herein incorporated by reference.

IN WITNESS WHEREOF, t	he parties hereto have executed t	he within Contract the day and ye	ear first above written.
OWNER(S) NAME (print or type)	SIGNATURE (all to be notarized)	DATE	SIGNED AT (city)
CHARLES G. GOLDI	ino Charles 19	dling 7-24-2012	
BEVERLY A. COL	DING Blundy A. C.	Seling 7-24-2012	EAKDALE
SECURITY HOLDERS:			
OWNER(S) NAME (print or type)	SIGNATURE (all to be notarized)	DATE	SIGNED AT (city)
Oak Valley Community Senior Vice Presia	Bank front	7/24/12	oakdale
Chedit Administr Gary Stephe	cator		
ATTACHMENTS:		See Nortary	Attached
(1) Legal description of	f Parcel covered under contract		
COUNTY: Stanislaus Count	ty		
12/11/12		hel	handen
Dated		Chairman, William	Board of Supervisors n O'Brien

I:\PLANNING.FRM\Applications\WordPerfect Forms\williamson act application packet.wpd



CALIFORNIA ALL-PURPOSE ACKNOWLEDGMENT

	344444444444444444444444444444444444444
State of California	· ·
County of Stauris aus	
On 7/24/2012 before me, B	etzy D Mangre
personally appeared	Here insert Name and little of the Officer
	Nature(s) of Signer(s)
	who proved to me on the basis of satisfactory evidence to be the person(s) whose name(s) is/are subscribed to the within instrument and acknowledged to me that he/she/they executed the same in his/her/their authorized capacity(ies), and that by his/her/their signature(s) on the instrument the person(s), or the entity upon behalf of which the person(s) acted, executed the instrument.
BETSY D. MAMONE Commission # 1848324 Notary Public - California Stanislaus County My Comm. Expires May 9, 2013	I certify under PENALTY OF PERJURY under the laws of the State of California that the foregoing paragraph is true and correct. WITNESS my hand and official seal.
Place Notary Seal Above	Signature Signature of Notary Aubility
Though the information below is not required by law	r, it may prove valuable to persons relying on the document of this form to another document.
Description of Attached Document	
Title or Type of Document:	d Conservation Contract
Document Date: 7-24-12	Number of Pages:
Signer(s) Other Than Named Above:	
Capacity(ies) Claimed by Signer(s)	
Signer's Name: Individual Corporate Officer — Title(s): Partner — Limited General Attorney in Fact Trustee Guardian or Conservator Other:	☐ Individual ☐ Corporate Officer ☐ Title(s): ☐ ☐ Partner ─ ☐ Limited ☐ General ☐ Attorney in Fact ☐ Attorney in Fact
Signer Is Representing:	Signer Is Representing:

© 2007 National Notary Association • 9350 De Soto Ave., P.O. Box 2402 • Chatsworth, CA 91313-2402 • www.NationalNotary.org | Item #5907 | Reorder: Call Toll-Free 1-800-876-6827

CALIFORNIA ALL-PURPOSE ACKNOWLEDGMENT

State of California	}
County of Staries alls	
on 07 24 2012 before me, But	34 D. Manual Here Insert Name and Title of the Officer
personally appeared Charles 6.	bolding +
- Beverly A	Name(s) of State(s)
	who proved to me on the basis of satisfactory evidence to be the person(s) whose name(s) is/are subscribed to the within instrument and acknowledged to me that he/she/they executed the same in his/her/their authorized capacity(ies), and that by his/her/their signature(s) on the instrument the person(s), or the entity upon behalf of which the person(s) acted, executed the instrument.
BETSY D. MAMONE Commission # 1848324 Notary Public - California Stanislaus County My Comm. Expires May 9, 2013	I certify under PENALTY OF PERJURY under the laws of the State of California that the foregoing paragraph is true and correct.
Place Notary Seal Above	Signature Signature of Motaly Audic
Though the information below is not required by law, it	may prove valuable to persons relying on the document eattachment of this form to another document.
Description of Attached Document	N
Title or Type of Document: CA Land	conservation Contract
Document Date:	Number of Pages:
Signer(s) Other Than Named Above:	
Capacity(ies) Claimed by Signer(s)	
Signer's Name: Individual Corporate Officer — Title(s): Partner — Limited General Attorney in Fact Trustee Guardian or Conservator Other:	☐ Attorney in Fact OF SIGNER
Signer Is Representing:	Signer Is Representing:

© 2007 National Notary Association • 9350 De Soto Ave., P.O. Box 2402 • Chatsworth, CA 91313-2402 • www.NationalNotary.org | Item #5907 | Reorder: Call Toll-Free 1-800-876-6827

Escrow No.: 11-51122977-JW

Locate No.: CACTI7750-7750-4511-0051122977

Title No.: 11-51122977-RB

THE LAND REFERRED TO HEREIN BELOW IS SITUATED UNINCORPORATED AREA OF THE COUNTY OF STANISLAUS, STATE OF CALIFORNIA, AND IS DESCRIBED AS FOLLOWS:

Parcel 3 as shown on Parcel Map filed for record January 14, 1972 in Book 13 of Parcel Maps, at Page 54, Stanislaus County Records.

APN: 019-012-026

APN: 019-012-026

19 - 12 065 00I 065 0IO SECTIONS 1 & 2 T. 4 S. R. II E. M. D. B. & M. ALL OF JEFFERSON SUBDIVISION THIS MAP FOR ASSESSMENT PURPOSES ONLY JEFFERSON SUBD SO'AUE. 1 78.25 Ac. 5 23.724c 4 42) 22-30-21 Ac. ۳ a 800 9.15 Ac. (10) 660.00 5-5-**35** 47-PM-36 **Æ** 25) 39.75Ac 1c4 29.72 Ac. 131.25 Ac. 37) 35.92 Ac. (BK.20 262 Ac. 5 59.30 Ac. 15. 39 2 16.0 Ac 1307-157 (33) 10 Ac. (Π) 39 21.53 Ac. 153.60 Ac. 47-PM-36 (11) 43 Ac. : COGSWEL 3976.96 1960.12 FROM 19-03 R.M. 3-35 R.S. 5-35,36 Copyright 2001 Stanislaus County All rights reserved 19 - 12 UPDATED 7-21-95,9-26-95,10-11-95,11-26-95,3-17-08 DH

CALIFORNIA LAND CONSERVATION CONTRACT NO. 2013-02

RECORDED AT REQUEST OF STANISLAUS COUNTY BOARD OF SUPERVISORS

WHEN RECORDED RETURN TO STANISLAUS COUNTY PLANNING DEPARTMENT



Stanislaus, County Recorder
Lee Lundrigan Co Recorder Office
DOC- 2012-0113127-00

Acct 402-Counter Customers
Thursday, DEC 13, 2012 08:19:58

Ttl Pd \$0.00

Rcpt # 0003309286 LLP/R2/1-6

THIS CALIFORNIA LAND CONSERVATION CONTRACT is made and entered into <u>December 11, 2012</u>, by and between the County of Stanislaus, a political subdivision of the State of California, hereinafter referred to as "County" and the undersigned landowners or the successors thereof, hereinafter referred to as "Owner" as follows:

The recitals and paragraphs 1 through 14, inclusive, of a certain Fictitious California Land Conservation Contract, recorded on February 1, 1979, as Instrument Number 48604, Book 3151, Page 132, in the Office of Recorder of the County of Stanislaus, State of California, are incorporated herein as if specifically set forth.

Owner and holders of security interests designate the following persons as the Agent for Notice to receive any and all notices and communications from County during the life of the Contract. Owner will notify County in writing of any change of designated persons or change of address for him.

DESIGNATED AGENT: Matthew Maring
Name

436 Elfers Road

Address

Patterson, CA 95363

City, State Zip

Phone Number

(16) Owner desires to place the following parcels of real property under Contract:

ASSESSORS
PARCEL NUMBER

CODE AREA
PARCEL NUMBER

ACREAGE
SITUS ADDRESS
(If none, please provide Legal Description)

Howard Road, Patterson

(17) The effective date of this Contract shall be January 1, 2013.



Uses on the subject property are limited to those specifically described in Chapter 21.20 of the Stanislaus County Code
 General Agriculture District (A-2), as effective each year upon renewal of the contract, which is herein incorporated by reference.

OWNER(S) NAME (print or type)	SIGNATURE (all to be notarized)	DATE	SIGNED AT (city)
HATTHEW DMARING	Malle no	10/10/12	Patterson
Lynn A MARING	Sym an for	10/10/12	Patterson
SECURITY HOLDERS:			
OWNER(S) NAME (print or type)	SIGNATURE (all to be notarized)	DATE	SIGNED AT (city)
ATTACHMENTS:			
(1) Legal description of Pa	rcel covered under contract		
12/11/12			Milla Du
Dated		Chairma Willi	n, Board of Supervisors am O'Brien

1:\PLANNING.FRM\Applications\WordPerfect Forms\williamson act application packet.wpd



State of California	1
	}
County of Stavislaus	J
On <i>October 10,2012</i> before me, _	NANCY A ANDERS NOTARY PUBLIC Hore Insert Name and Title of the Officer
personally appeared MATTHE	F(I) D. MARING
porcentary appeared	Name(s) of Signer(s)
	who proved to me on the basis of satisfacton evidence to be the person(e) whose name(e) is/are
	subscribed to the within instrument and acknowledged
	to me that he/she/they executed the same in
	his/her/their-authorized capacity(iee), and that by his/her/their signature(e) on the instrument the
NANCY A. ANDERS	person(a), or the entity upon behalf of which the
Commission # 1921505	person(e) a cted, executed the instrument.
Notary Public - California Stanislaus County	PENALTY OF PEDILIPY
My Comm. Expires Feb 8, 2015	I certify under PENALTY OF PERJURY under the laws of the State of California that the foregoing
	paragraph is true and correct.
	WITNESS my hand and official seal.
	1 Charles della days
Place Notary Seal Above	Signature: / //// Signature of Notary Public
	OPTIONAL — — — — — — — — — — — — — — — — — — —
	ed by law, it may prove valuable to persons relying on the document noval and reattachment of this form to another document.
Description of Attached Document	and Dal
Title or Type of Document:	amson Het
	Number of Pages:
Signer(s) Other Than Named Above:	YNN A MARING
Capacity(ies) Claimed by Signer(s)	·
Signer's Name:	
Corporate Officer — Title(s):	
Individual RIGHT TH	HUMBPRINT Individual RIGHT THUMBPRINT OF SIGNER
ļ '	humb here Partner — Limited General Top of thumb here
Attorney in Fact	☐ Attorney in Fact
Trustee	☐ Trustee
Guardian or Conservator	☐ Guardian or Conservator
Other:	Other:
Signer Is Representing:	Signer Is Representing:
	}

State of California)
County of Stanislaus	}
County of <u>JT HOISCHUS</u>	
On October 16, 2017 before me,	NAVY A ANTERS, Notary Public Here Insert Name and Title of the Officer
personally appearedA	MAPING
personally appeared	Name(s) of Signer(s)
	who proved to me on the basis of satisfactory
	evidence to be the person(s) whose name(s) is/are
	subscribed to the within instrument and acknowledged to me that he/she/they executed the same in
	his/her/their authorized capacity(ies), and that by
NANCY A. ANDERS	his/her/their signature(s) on the instrument the
Commission # 1921505 Notary Public - California	person(s), or the entity upon behalf of which the person(s) acted, executed the instrument.
Stanislaus County	porosing, asies, oxobated the menument.
My Comm. Expires Feb 8, 2015	I certify under PENALTY OF PERJURY under the
	laws of the State of California that the foregoing paragraph is true and correct.
	paragraph is true and correct.
	WITNESS my hand and official seal.
•	Ma All day
Place Notary Seal Above	Signature: Macy Advance of Notary Public
_	PPTIONAL ——
	d by law, it may prove valuable to persons relying on the document oval and reattachment of this form to another document.
Description of Attached Document	
	amson Act
Document Date:	Number of Pages:
Signer(s) Other Than Named Above:	latthew D Maring
Capacity(ies) Claimed by Signer(s)	
Signer's Name:	
☐ Corporate Officer — Title(s):	
	JMBPRINT Individual RIGHT THUMBPRINT OF SIGNER OF SIGNER Top of thumb here
☐ Partner — ☐ Limited ☐ General Top of the Top of the	umb here ☐ Partner — ☐ Limited ☐ General ☐ Top of thumb here ☐ Attorney in Fact
☐ Trustee	☐ Trustee
☐ Guardian or Conservator	☐ Guardian or Conservator
□ Other:	☐ Other:
Signer Is Representing:	Signer Is Representing:

ATTACHMENT 1

. No.: 09-51115992-REG

ce No.: CACTI7750-7750-4511-0051115991

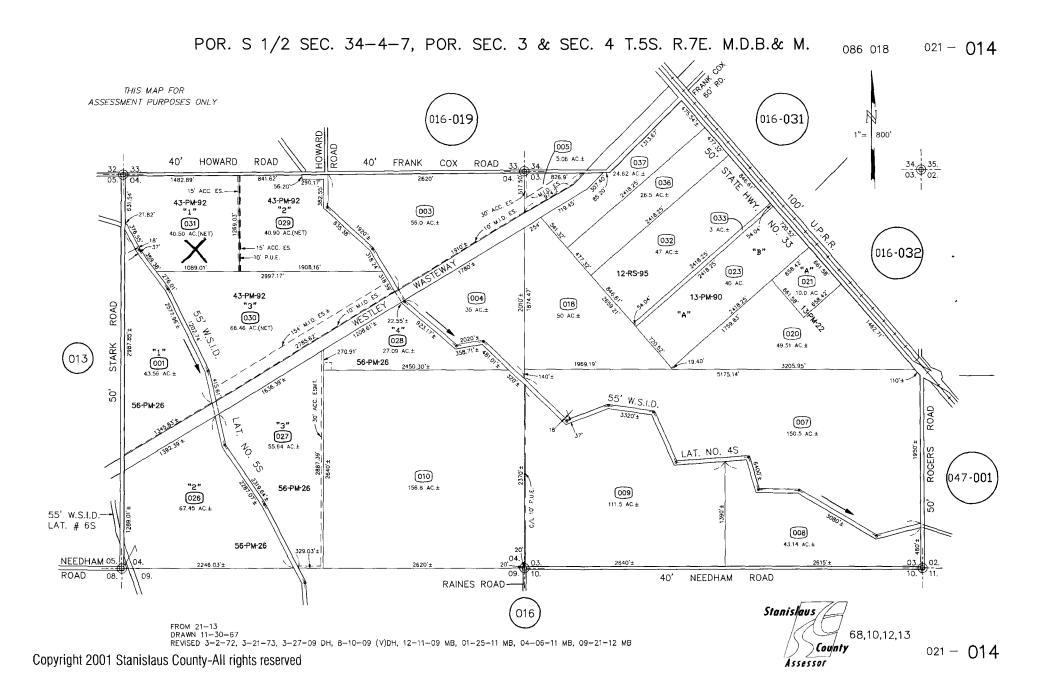
.e No.: 09-51115992-RB

THE LAND REFERRED TO HEREIN BELOW IS SITUATED UNINCORPORATED AREA, COUNTY OF STANISLAUS, STATE OF CALIFORNIA, AND IS DESCRIBED AS FOLLOWS:

Parcel 1 as shown on that certain Parcel Map filed for record January 30, 1991 in Volume 43 of "Parcel Maps", at Page 92, as Instrument No. 007070, Stanislaus County Record.

Excepting therefrom an undivided 1/2 interest in and to all oil, gas and other hydrocarbons in and to any minerals lying 500 feet or more below the surface of the subject property grantor's right of surface entry is limited to one square acre parcel situated in the Southwest corner of the subject property, by deed from Helen Harris, et ux, recorded December 23, 1988, as Instrument No. 088120.

APN: 021-014-002



CALIFORNIA LAND CONSERVATION CONTRACT NO. 2013-03

RECORDED AT REQUEST OF STANISLAUS COUNTY BOARD OF **SUPERVISORS**

WHEN RECORDED RETURN TO STANISLAUS COUNTY PLANNING DEPARTMENT



Stanislaus, County Recorder Lee Lundrigan Co Recorder Office DOC- 2012-0113128-00

Acct 402-Counter Customers

Thursday, DEC 13, 2012 08:20:10 Rcpt # 0003309289 \$0.00 Ttl Pd LLP/R2/1-5

THIS CALIFORNIA LAND CONSERVATION CONTRACT is made and entered into December 11, 2012, by and between the County of Stanislaus, a political subdivision of the State of California, hereinafter referred to as "County" and the undersigned landowners or the successors thereof, hereinafter referred to as "Owner" as follows:

The recitals and paragraphs 1 through 14, inclusive, of a certain Fictitious California Land Conservation Contract, recorded on February 1, 1979, as Instrument Number 48604, Book 3151, Page 132, in the Office of Recorder of the County of Stanislaus. State of California, are incorporated herein as if specifically set forth.

(15)Owner and holders of security interests designate the following persons as the Agent for Notice to receive any and all notices and communications from County during the life of the Contract. Owner will notify County in writing of any change of designated persons or change of address for him.

DESIGNATED AGENT: Edward J. Maring Name 1536 E. Frank Cox Road Address Patterson, CA 95363 (209) 894-3781 City, State Zip Phone Number

(16)Owner desires to place the following parcels of real property under Contract:

ASSESSORS PARCEL NUMBER	CODE AREA	ACREAGE	SITUS ADDRESS (If none, please provide Legal Description)
021-014-030	086-018	66.46	Howard Road, Patterson

- (17)The effective date of this Contract shall be January 1, 2013.
- Uses on the subject property are limited to those specifically described in Chapter 21.20 of the Stanislaus County Code (18)- General Agriculture District (A-2), as effective each year upon renewal of the contract, which is herein incorporated by reference.

COUNTY: Stanislaus County

12/11/12

Dated

Chairman, Board of Supervisors William O'Brien

I:\PLANNING.FRM\Applications\WordPerfect Forms\williamson act application packet.wpd



State of California)
County of Stavislaus	}
	J
On Sopt. 20, 2012 before me,/	Here Insert Name and Title of the Officer MARING & Mildred C MARING Name(s) of Signer(s)
personally appeared <u>Edwarb</u>	MARING & Mildred C MARING
	Name(s) of Signer(s)
	who proved to me on the basis of satisfactory
	evidence to be the person(s) whose name(s) is/are subscribed to the within instrument and acknowledged
	to me that he/ehe/they executed the same in
NANCY A. ANDERS	his/her/their authorized capacity(ies), and that by
Commission # 1921505	his/her/their signature(s) on the instrument the person(s), or the entity upon behalf of which the
Motary Public - California Stanislaus County	person(s) acted, executed the instrument.
My Comm. Expires Feb 8, 2015	I certify under PENALTY OF PERJURY under the
	laws of the State of California that the foregoing
	paragraph is true and correct.
	WITNESS my hand and official seal.
	Signature: Multander
Place Notary Seal Above OF	PTIONAL Signature of Notary Public
	by law, it may prove valuable to persons relying on the document al and reattachment of this form to another document.
Description of Attached Document	
Title or Type of Document:	on Het Contract
Document Date:	Number of Pages:
Signer(s) Other Than Named Above:	
Capacity(ies) Claimed by Signer(s)	1111
Signer's Name: Eduard T Marmo	Signer's Name: Milbred C Maring Corporate Officer — Title(s):
☐ Corporate Officer — Title(s): ✓ Individual RIGHT THUM	
OF SIGN □ Partner — □ Limited □ General Top of thum	OF SIGNER
☐ Attorney in Fact	☐ Attorney in Fact
☐ Trustee	☐ Trustee
☐ Guardian or Conservator	☐ Guardian or Conservator
☐ Other:	□ Other:
Signer Is Representing:	Signer Is Representing:
· · · · · · · · · · · · · · · · · · ·	

ATTACHMENT 1

Escrow No.: 09-51115992-REG

Locate No.: CACTI7750-7750-4511-0051115992

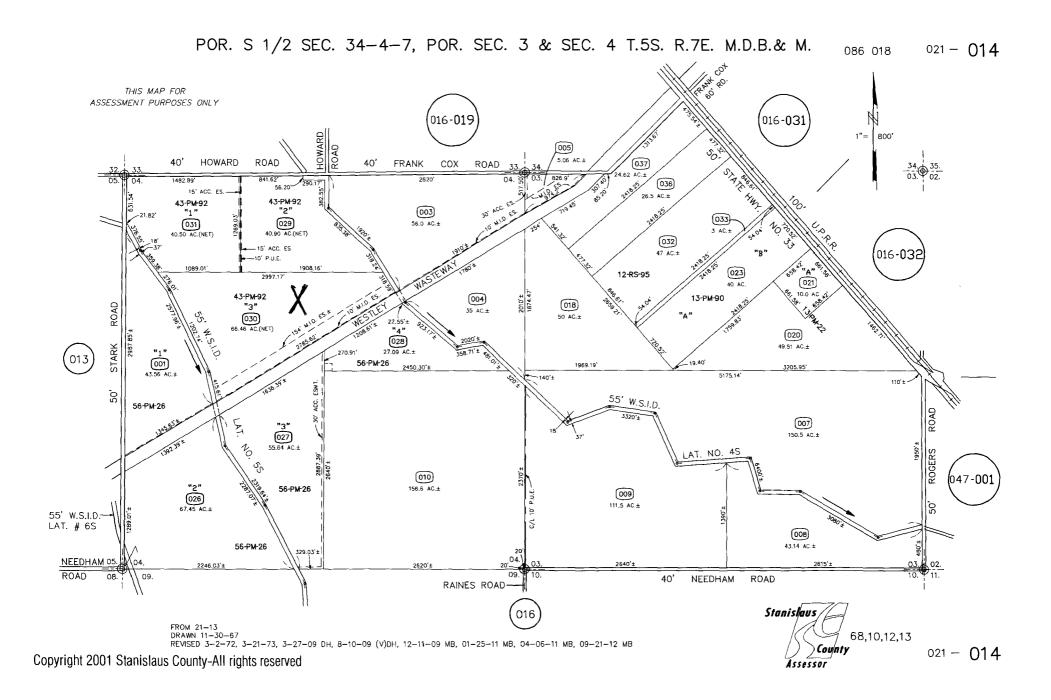
Title No.: 09-51115992-RB

THE LAND REFERRED TO HEREIN BELOW IS SITUATED UNINCORPORATED AREA, COUNTY OF STANISLAUS, STATE OF CALIFORNIA, AND IS DESCRIBED AS FOLLOWS:

Parcel 3 as shown on that certain Parcel Map filed for record January 30, 1991 in Volume 43 of "Parcel Maps", at Page 92, as Instrument No. 007070, Stanislaus County Record.

Excepting therefrom an undivided 1/2 interest in and to all oil, gas and other hydrocarbons in and to any minerals lying 500 feet or more below the surface of the subject property grantor's right of surface entry is limited to one square acre parcel situated in the Southwest corner of the subject property, by deed from Helen Harris, et ux, recorded December 23, 1988, as Instrument No. 088120.

APN: 021-014-002



CALIFORNIA LAND CONSERVATION CONTRACT NO. 2013-04

RECORDED AT REQUEST OF STANISLAUS COUNTY BOARD OF SUPERVISORS

WHEN RECORDED RETURN TO STANISLAUS COUNTY PLANNING DEPARTMENT

DESIGNATED AGENT:



Stanislaus, County Recorder
Lee Lundrigan Co Recorder Office
DOC- 2012-0113129-00

Acct 402-Counter Customers
Thursday, DEC 13, 2012 08:20:19
Ttl Pd \$0.00 Rcpt # 0003309292
LLP/R2/1-5

THIS CALIFORNIA LAND CONSERVATION CONTRACT is made and entered into <u>December 11, 2012</u>, by and between the County of Stanislaus, a political subdivision of the State of California, hereinafter referred to as "County" and the undersigned landowners or the successors thereof, hereinafter referred to as "Owner" as follows:

The recitals and paragraphs 1 through 14, inclusive, of a certain Fictitious California Land Conservation Contract, recorded on February 1, 1979, as Instrument Number 48604, Book 3151, Page 132, in the Office of Recorder of the County of Stanislaus, State of California, are incorporated herein as if specifically set forth.

(15)	Owner and holders of security interests designate the following persons as the Agent for Notice to receive any and
	all notices and communications from County during the life of the Contract. Owner will notify County in writing of any
	change of designated persons or change of address for him.

Thomas J. Maring

Name

P.O. Box 1007 Address Westley, CA 95387 (209) 602-0730 City, State Zip Phone Number (16)Owner desires to place the following parcels of real property under Contract: **ASSESSORS** CODE AREA **ACREAGE** SITUS ADDRESS PARCEL NUMBER (If none, please provide Legal Description) 40.9 021-014-029 086-018 Howard Road, Patterson

(17) The effective date of this Contract shall be January 1, 2013.

Uses on the subject property are limited to those specifically described in Chapter 21.20 of the Stanislaus County Code
 General Agriculture District (A-2), as effective each year upon renewal of the contract, which is herein incorporated by reference.

IN WITNESS WHEREOF, the pa	rties hereto have executed th	e within Contract the day and	l year first above written.
OWNER(S) NAME (print or type)	SIGNATURE (all to be notarized)	DATE	SIGNED AT (city)
Thomas J. Maring	Thomas 1 Ma	10/5/12	Patterson, CA
Nancy E Maring	Manay EM	Marin 10/5/12	Patterson, CA
	7		
SECURITY HOLDERS:	-		
OWNER(S) NAME (print or type)	SIGNATURE (all to be notarized)	DATE	SIGNED AT (city)
ATTACHMENTS:			
(1) Legal description of Parc	cel covered under contract		
COUNTY: Stanislaus County		•	
12/11/12		h	March
Dated			an, Board of Supervisors Lam O'Brien

I:\PLANNING.FRM\Applications\WordPerfect Forms\williamson act application packet.wpd



State of California	}
County of Stanislans	}
0.11. 5.20.2	Vancon D. Amoras Metron Prom
On <u>Ottober 3, Wiz</u> before me,	Here Insert Name and Title of the Officer
personally appeared Thomas	Marina Name and Title of the Officer TMarina Name (s) of Signer(s) Marina Name (s) of Signer(s)
	who proved to me on the basis of satisfactory
	evidence to be the person(s) whose name(s) ie/are subscribed to the within instrument and acknowledged
	to me that he/she/they executed the same in
	his/her/their authorized capacity(ies), and that by
	his/her/their signature(s) on the instrument the person(s), or the entity upon behalf of which the
NAME AND ASSESSED.	person(s) acted, executed the instrument.
NANCY A. ANDERS Commission # 1921505	I certify under PENALTY OF PERJURY under the
Notary Public - California Stanislaus County	laws of the State of California that the foregoing
My Comm. Expires Feb 8, 2015	paragraph is true and correct.
	WITNESS my hand and official seal.
	Signature: Many Adulers
<u> </u>	PTIONAL — /
	by law, it may prove valuable to persons relying on the document val and reattachment of this form to another document.
Description of Attached Document	Λ ,
Title or Type of Document:	son Act
Document Date:	Number of Pages:
Capacity(ies) Claimed by Signer(s)	O't and Name
Signer's Name: Corporate Officer — Title(s):	
Individual RIGHT THU	
☐ Partner — ☐ Limited ☐ General Top of thur	NER OF SIGNER
☐ Attorney in Fact	☐ Attorney in Fact
Trustee	☐ Trustee
Guardian or Conservator	☐ Guardian or Conservator
□ Other:	☐ Other:
	Signer Is Representing:
Signer Is Representing:	
Signer Is Representing:	

ATTACHMENT 1

Escrow No.: 09-51115992-REG

Locate No.: CACTI7750-7750-4511-0051115992

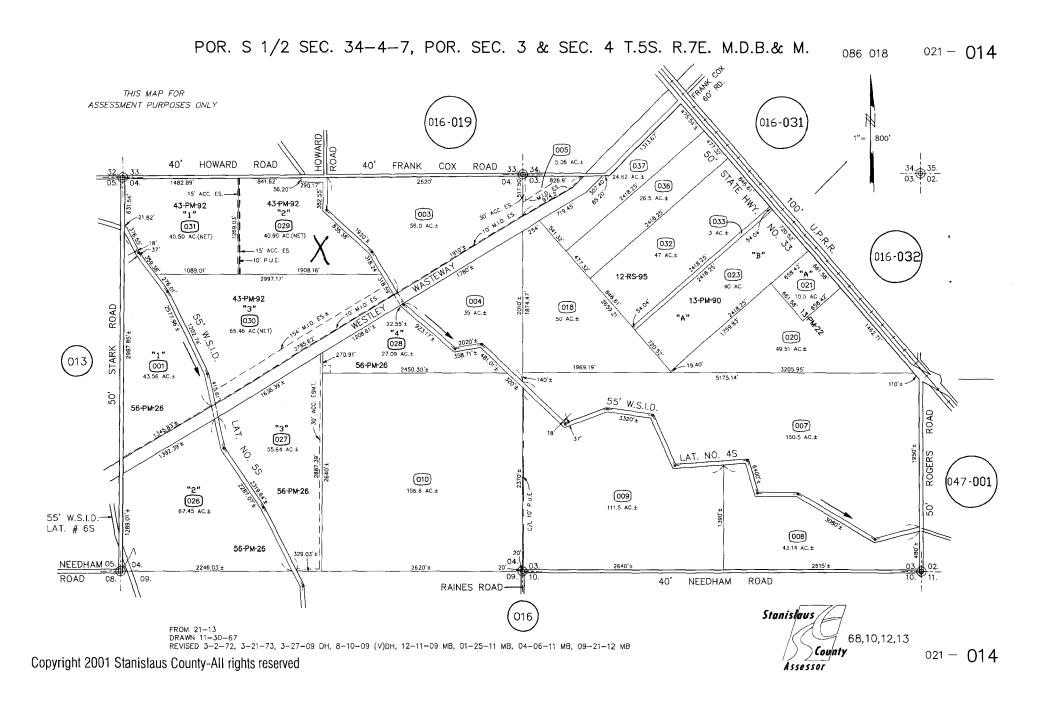
Title No.: 09-51115992-RB

THE LAND REFERRED TO HEREIN BELOW IS SITUATED UNINCORPORATED AREA, COUNTY OF STANISLAUS, STATE OF CALIFORNIA, AND IS DESCRIBED AS FOLLOWS:

Parcel 2 as shown on that certain Parcel Map filed for record January 30, 1991 in Volume 43 of "Parcel Maps", at Page 92, as Instrument No. 007070, Stanislaus County Record.

Excepting therefrom an undivided 1/2 interest in and to all oil, gas and other hydrocarbons in and to any minerals lying 500 feet or more below the surface of the subject property grantor's right of surface entry is limited to one square acre parcel situated in the Southwest corner of the subject property, by deed from Helen Harris, et ux, recorded December 23, 1988, as Instrument No. 088120.

APN: 021-014-002



CALIFORNIA LAND CONSERVATION CONTRACT NO. 2013-05

RECORDED AT REQUEST OF STANISLAUS COUNTY BOARD OF SUPERVISORS

WHEN RECORDED RETURN TO STANISLAUS COUNTY PLANNING DEPARTMENT

DESIGNATED AGENT:



Stanislaus, County Recorder Lee Lundrigan Co Recorder Office DOC- 2012-0113130-00

Acct 402-Counter Customers

Thursday, DEC 13, 2012 08:20:28
Ttl Pd \$0.00 Rcpt # 0003309293
LLP/R2/1-6

THIS CALIFORNIA LAND CONSERVATION CONTRACT is made and entered into <u>December 11, 2012</u>, by and between the County of Stanislaus, a political subdivision of the State of California, hereinafter referred to as "County" and the undersigned landowners or the successors thereof, hereinafter referred to as "Owner" as follows:

The recitals and paragraphs 1 through 14, inclusive, of a certain Fictitious California Land Conservation Contract, recorded on February 1, 1979, as Instrument Number 48604, Book 3151, Page 132, in the Office of Recorder of the County of Stanislaus, State of California, are incorporated herein as if specifically set forth.

(15) Owner and holders of security interests designate the following persons as the Agent for Notice to receive any and all notices and communications from County during the life of the Contract. Owner will notify County in writing of any change of designated persons or change of address for him.

Steve McManis

		Name		
		6303 Be Address	ckwith Road	
		Modesto	o, CA 95358	(209) 543-9450
		City, Sta	te Zip	Phone Number
(16) Owner desires	to place the follo	owing parc	els of real prop	perty under Contract:
ASSESSORS PARCEL NUMBER	CODE AREA		ACREAGE	SITUS ADDRESS (If none, please provide Legal Description)
007-041-003	097-001	:	214.7	4500 Maze Blvd., Modesto
		•		
		•		
		•	W. 1 (1) (1) (1) (1) (1) (1) (1) (1) (1) (
				

(17) The effective date of this Contract shall be January 1, 2013.



Uses on the subject property are limited to those specifically described in Chapter 21.20 of the Stanislaus County Code - General Agriculture District (A-2), as effective each year upon renewal of the contract, which is herein incorporated by reference.

E/PLANNING.FRM/Applications/WordPerfect Forms/williamson act application packet wpd



Supervisors

Charman, Board of Supe William O'Brien

ACKNOWLEDGMENT

State of California County of Haruffour
On /O 30 /2 before me, Sherri A. Beavers, Notary Public
(insert name and title of the officer)
personally appeared How + McManes —,
who proved to me on the basis of satisfactory evidence to be the person(s) whose name(s) is/are subscribed to the within instrument and acknowledged to me that he/she/they executed the same in his/her/their authorized capacity(ies), and that by his/her/their signature(s) on the instrument the person(s), or the entity upon behalf of which the person(s) acted, executed the instrument.
I certify under PENALTY OF PERJURY under the laws of the State of California that the foregoing paragraph is true and correct.
WITNESS my hand and official seal. SHERRI A. BEAVERS COMM. #1934914 NOTARY PUBLIC-CALIFORNIA STANISLAUS COUNTY My Comm. Expires May 31, 2015
Signature (Seal) Sherri A. Beavers, Notary Public COMM. #1934914, Exp.May 31, 2015 Stanislaus County, California

+ Ch. Lord. Conseverin Contract. No.

CALIFORNIA ALL-PURPOSE ACKNOWLEDGMENT

State of California	
County of Fresho	}
county of	1 A T I NH DII
On 18/25/12 before me, 1	Missy Ann Tewnsend Notary Public Here Insert Name and Mile of the Officer
personally appeared Terry S	ninkawa - Catry
(Name(s) of Signer(s)
	who proved to me on the basis of satisfactory evidence to be the <u>person(s)</u> whose name(s) is/are subscribed to the within instrument and acknowledged
	to me that he/she/they executed the same in
	his/her/their authorized capacity(ies), and that by his/her/their signature(s) on the instrument the
MISSY ANN TOWNSEND COMM. #1827497 NOTARY PUBLIC - CALIFORNIA	person(s), or the entity upon behalf of which the person(s) acted, executed the instrument.
FRESNO COUNTY My Comm. Expires December 19, 2012	I certify under PENALTY OF PERJURY under the laws of the State of California that the foregoing
	paragraph is true and correct.
	WITNESS my hand and official seal.
Place Notary Seal Above	Signature: Muse Wan Hounser
	OPTIONAL
nough the information below is not requir and could prevent fraudulent rei	red by law, it may prove valuable to persons relying on the document
	moval and realiacriment of this form to another document.
Description of Attached Document	
Title or Type of Document:	
Title or Type of Document: Document Date:	Number of Pages:
Title or Type of Document: Document Date: Signer(s) Other Than Named Above:	
Title or Type of Document: Document Date: Signer(s) Other Than Named Above: Capacity(ies) Claimed by Signer(s)	Number of Pages:
Title or Type of Document: Document Date: Signer(s) Other Than Named Above: Capacity(ies) Claimed by Signer(s) Signer's Name:	Number of Pages: Signer's Name:
Title or Type of Document: Document Date: Signer(s) Other Than Named Above: Capacity(ies) Claimed by Signer(s) Signer's Name: Corporate Officer — Title(s):	Number of Pages: Signer's Name: Corporate Officer — Title(s):
Title or Type of Document: Document Date: Signer(s) Other Than Named Above: Capacity(ies) Claimed by Signer(s) Signer's Name: Corporate Officer — Title(s): Individual	Number of Pages: Signer's Name: Corporate Officer — Title(s):
Title or Type of Document: Document Date: Signer(s) Other Than Named Above: Capacity(ies) Claimed by Signer(s) Signer's Name: Corporate Officer — Title(s): Individual	Number of Pages: Number of Pages: Signer's Name: Corporate Officer — Title(s): HUMBPRINT GIGNER
Title or Type of Document: Document Date: Signer(s) Other Than Named Above: Capacity(ies) Claimed by Signer(s) Signer's Name: Corporate Officer — Title(s): Individual	Number of Pages: Signer's Name: Corporate Officer — Title(s): HUMBPRINT SIGNER humb here Partner — Limited General Top of thumb here
Title or Type of Document: Document Date: Signer(s) Other Than Named Above: Capacity(ies) Claimed by Signer(s) Signer's Name: Corporate Officer — Title(s): Individual Partner — _ Limited _ General Attorney in Fact	Number of Pages: Signer's Name: Corporate Officer — Title(s): Individual FIGHT THUMBPRINT SIGNER humb here Partner — Limited General Attorney in Fact
Title or Type of Document: Document Date: Signer(s) Other Than Named Above: Capacity(ies) Claimed by Signer(s) Signer's Name: Corporate Officer — Title(s): Individual	Number of Pages: Signer's Name: Corporate Officer — Title(s): Individual Individual Partner — Limited General Attorney in Fact Trustee
Title or Type of Document: Document Date: Signer(s) Other Than Named Above: Capacity(ies) Claimed by Signer(s) Signer's Name: Corporate Officer — Title(s): Individual	Number of Pages: Signer's Name: Corporate Officer — Title(s): Individual Individual Partner — Limited General Attorney in Fact Trustee Guardian or Conservator

ATTACHMENT 1

Escrow No.: 11-51123046-KH

Locato No.: CACTI7750-7750-4511-0051123046

Title No.: 11-51123046-MG

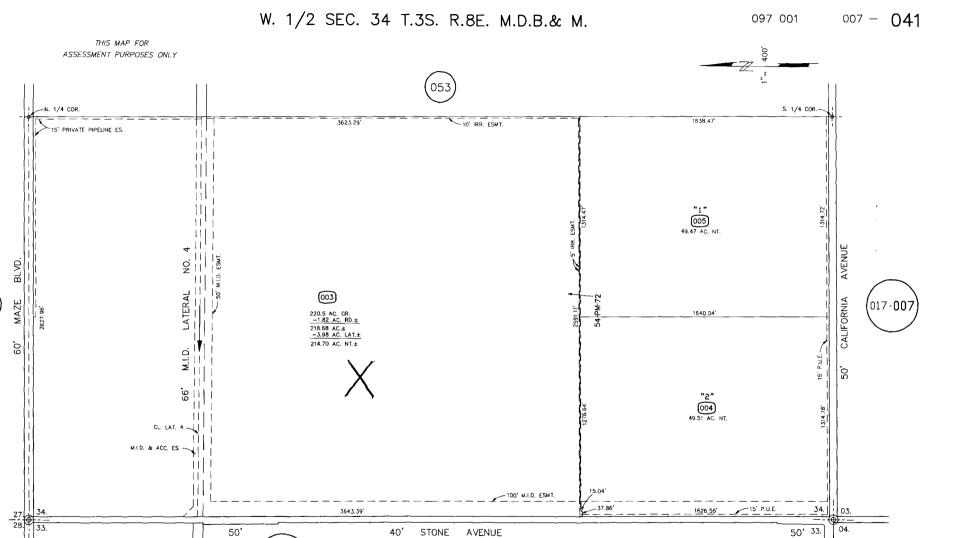
THE LAND REFERRED TO HEREIN BELOW IS SITUATED UNINCORPORATED AREA OF THE COUNTY OF STANISLAUS, STATE OF CALIFORNIA, AND IS DESCRIBED AS FOLLOWS:

The West one-half of Section 34, Township 3 South, Range 8 East, Mount Diablo Base and Meridian, according to the Official Plat thereof.

EXCEPTING THEREFROM Parcels 1 and 2 as shown on that certain Parcel Map filed for record August 14, 2006, in Book 54 of Parcel Maps, at Page 72, Stanislaus County Records.

APN: 007-041-003

APN: 007-041-003



(012-**055**)

Stanislaus

007 - 041

Copyright 2001 Stanislaus County-All rights reserved

012-054

FROM E-55 DRAWN REVISED 8-25-06 MB, 11-3-06 (V)DH, 07-14-10 MB, 10-17-12 MB



RECORDED AT REQUEST OF STANISLAUS COUNTY BOARD OF **SUPERVISORS**

WHEN RECORDED RETURN TO STANISLAUS COUNTY PLANNING DEPARTMENT

ASSESSORS



Stanislaus, County Recorder
Lee Lundrigan Co Recorder Office
DOC- 2012-0113131-00

Acct 402-Counter Customers

Thursday, DEC 13, 2012 08:20:41

Ttl Pd \$0.00 Rcpt # 0003309295

LLP/R2/1-13

THIS CALIFORNIA LAND CONSERVATION CONTRACT is made and entered into December 11, 2012, by and between the County of Stanislaus, a political subdivision of the State of California, hereinafter referred to as "County" and the undersigned landowners or the successors thereof, hereinafter referred to as "Owner" as follows:

The recitals and paragraphs 1 through 14, inclusive, of a certain Fictitious California Land Conservation Contract, recorded on February 1, 1979, as Instrument Number 48604, Book 3151, Page 132, in the Office of Recorder of the County of Stanislaus, State of California, are incorporated herein as if specifically set forth.

(15)Owner and holders of security interests designate the following persons as the Agent for Notice to receive any and all notices and communications from County during the life of the Contract. Owner will notify County in writing of any change of designated persons or change of address for him.

	DESIGNATED AGENT:	Thomas Maring		
		Name		
		P. O Box 1007		
		Address		
		Westley, CA 95387	(209) 602-0730	
		City, State Zip	Phone Number	
(16)	Owner desires to place the f	following parcels of real property under	Contract:	

SITUS ADDRESS

ACREAGE

PARCEL NUMBER	CODE ANEA	AONLAOL	(If none, please provide Legal Description)
016-019-062	086-018	51.29	Howard Road, Westley
		<u></u>	
	11877		
			

(17)The effective date of this Contract shall be January 1, 2013.

CODE AREA

Uses on the subject property are limited to those specifically described in Chapter 21.20 of the Stanislaus County Code (18)- General Agriculture District (A-2), as effective each year upon renewal of the contract, which is herein incorporated by reference.

IN WITNESS WHEREOF, the pa	arties hereto have executed t	he within Contract the day and	year first above written.
OWNER(S) NAME (print or type)	SIGNATURE (all to be notarized)	DATE	SIGNED AT (city)
Thomas J Marin		10/5/12	Patterion, CA
MATTHEW D MARINE	Mulle on	70/5/12	PATITESON, CA
Sarah N. Brooks	Sujuko / 8100	ke 10/5/12	Patterson, CA
JON E. MARING	And I	08-12	PATTERSON, CA.
Carolyn A. Strem	tel Carolifell	Margele 10/8/12	Patterson CA
SECURITY HOLDERS:	Jul a. M	any 10/8/12	2 Patterson, CA
OWNER(S) NAME (print or type)	SIGNATURE (all to be notarized)	DATE	SIGNED AT (city)
ATTACHMENTS:			
(1) Legal description of Pare	cel covered under contract		
COUNTY: Stanislaus County			
12/11/12		We	Dear On
Dated			n, Board of Supervisors am O'Brien

I:\PLANNING.FRM\Applications\WordPerfect Forms\williamson act application packet.wpd



OWNER(S) NAME (print or type)	SIGNATURE (all to be notarized)	DATE	SIGNED AT (city)
athleen T	Drzanich Ca	thlen How	zuniet 10/16/20 Durh
SECURITY HOLDERS: OWNER(S) NAME	SIGNATURE	DATE	SIGNED AT
(print or type)	(all to be notarized)		(city)
ATTACHMENTS:			
(1) Legal description of COUNTY: Stanislaus Count	Parcel covered under contract		
		1.4	Marika

I:\PLANNING.FRM\Applications\WordPerfect Forms\williamson act application packet.wpd



State of California)
County of Stanislaus	}
	Margue A Parties Nation Provide
Date Date	Wavey A ANDERS Notary Public Here Insert Name and Title of the Officer
personally appearedThoma	Name(s) of Signer(s)
NANCY A. ANDERS Commission # 1921505 Notary Public - Galifornia Stanislaus County My Comm. Expires Feb 8, 2015	who proved to me on the basis of satisfactory evidence to be the person(s) whose name(s) is/are subscribed to the within instrument and acknowledged to me that he/she/they executed the same in his/her/their authorized capacity(ies), and that by his/her/their signature(s) on the instrument the person(s), or the entity upon behalf of which the person(s) acted, executed the instrument. I certify under PENALTY OF PERJURY under the laws of the State of California that the foregoing paragraph is true and correct.
	WITNESS my hand and official seal.
	Signature: Vancy Adviders
_	OPTIONAL Synattire of Notary Public
and could prevent fraudulent ren	ed by law, it may prove valuable to persons relying on the document noval and reattachment of this form to another document.
Description of Attached Document. Title or Type of Document:	year Act Contract
	Number of Pages:
	<u> </u>
Capacity(ies) Claimed by Signer(s)	
Signer's Name:	
Corporate Officer — Title(s):	
	UMBPRINT Individual RIGHT THUMBPRINT OF SIGNER OF SIGNER Top of thumb here
☐ Attorney in Fact	numb here Partner — Limited General Top of thumb here Attorney in Fact
☐ Trustee	☐ Trustee
☐ Guardian or Conservator	☐ Guardian or Conservator
□ Other:	□ Other:
Signer Is Representing:	Signer Is Representing:

State of California)
County of Stavislaus	}
Male La F 2012	Maria Ana -as Mala Para
On (VCTOBEY 3, 2012) before me, _	Here Insert Name and Title of the Officer
personally appeared <u>Ma#he</u>	WANCY A ANDERS Notary Public Here Insert Name and Title of the Officer WD MARNS Name(s) of Signer(s)
A STATE OF THE STA	
NANCY A. ANDERS Commission # 1921505 Notary Public - California Stanislaus County My Comm. Expires Feb 8, 2015	who proved to me on the basis of satisfactory evidence to be the person(e) whose name(e) is/are subscribed to the within instrument and acknowledged to me that he/she/they executed the same in his/her/their authorized capacity(iee), and that by his/her/their signature(e) on the instrument the person(s), or the entity upon behalf of which the person(e) acted, executed the instrument. I certify under PENALTY OF PERJURY under the laws of the State of California that the foregoing paragraph is true and correct. WITNESS my hand and official seal.
	WITNESS my hand and official seal.
	Signature: Much Adviders
Place Notary Seal Above	OPTIONAL Signature of Notary Public
	red by law, it may prove valuable to persons relying on the document moval and reattachment of this form to another document.
Description of Attached Document	1
Title or Type of Document: Wulld	emson Het - Maxing Partners
Document Date:	Number of Pages:
	,
Signer(s) Other Than Named Above:	
Signer(s) Other Than Named Above: Capacity(ies) Claimed by Signer(s)	Ciana da Noma.
Capacity(ies) Claimed by Signer(s) Signer's Name:	
Capacity(ies) Claimed by Signer(s) Signer's Name: Corporate Officer — Title(s):	Corporate Officer — Title(s):
Capacity(ies) Claimed by Signer(s) Signer's Name: Corporate Officer — Title(s): Individual	☐ Corporate Officer — Title(s):
Capacity(ies) Claimed by Signer(s) Signer's Name: Corporate Officer — Title(s): Individual Partner — Limited General	Corporate Officer — Title(s):
Capacity(ies) Claimed by Signer(s) Signer's Name: Corporate Officer — Title(s): Individual Partner — Limited General Attorney in Fact	☐ Corporate Officer — Title(s): ☐ Individual ☐ Individual ☐ Partner — ☐ Limited ☐ General ☐ Attorney in Fact ☐ Corporate Officer — Title(s): ☐ Individual ☐ FIGHT THUMBPRINT OF SIGNER ☐ Top of thumb here
Capacity(ies) Claimed by Signer(s) Signer's Name: Corporate Officer — Title(s): Individual Partner — Limited General Attorney in Fact Trustee	Corporate Officer — Title(s):
Capacity(ies) Claimed by Signer(s) Signer's Name: Corporate Officer — Title(s): Individual Partner — Limited General Attorney in Fact Trustee Guardian or Conservator	☐ Corporate Officer — Title(s): ☐ Individual ☐ Partner — ☐ Limited ☐ General ☐ Attorney in Fact ☐ Trustee ☐ Guardian or Conservator ☐ Government
Capacity(ies) Claimed by Signer(s) Signer's Name: Corporate Officer — Title(s): Individual Partner — Limited General Attorney in Fact Trustee	Corporate Officer — Title(s):
Capacity(ies) Claimed by Signer(s) Signer's Name: Corporate Officer — Title(s): Individual Partner — Limited General Attorney in Fact Trustee Guardian or Conservator	☐ Corporate Officer — Title(s): ☐ Individual ☐ Partner — ☐ Limited ☐ General ☐ Attorney in Fact ☐ Trustee ☐ Guardian or Conservator

State of California	1
County of Stanislaus	}
	J
On October 5, 2012 before me,	NANCY A ANDERS NOTARY PUBLIC,
personally appeared	Here Insert Name and Title of the Officer
personally appeared	Name(s) of Signer(s)
	who proved to me on the basis of satisfactory
	evidence to be the person(e) whose name(e) is/are
	subscribed to the within instrument and acknowledged
	to me that he /she/ they executed the same in his/her/ thei r authorized capacity(ies), and that by
	his/her/their signature(e) on the instrument the
••••	person (s) , or the entity upon behalf of which the
NANCY A. ANDERS	person(s) acted, executed the instrument.
Commission # 1921505 Notary Public - California	I certify under PENALTY OF PERJURY under the
Stanislaus County	laws of the State of California that the foregoing
My Comm. Expires Feb 8, 20	paragraph is true and correct.
	WITNESS my hand and official seal.
	1 A A I
	Signature: ANULAS MOSS
Place Notary Seal Above	Signature of Notary Public
	uired by law, it may prove valuable to persons relying on the document
Description of Attached Description	removal and reattachment of this form to another document.
Description of Attached Document	amson Act - Maring Partners
	Number of Pages:
Capacity(ies) Claimed by Signer(s)	
Signer's Name: □ Corporate Officer — Title(s):	
	•
0	OF SIGNER OF SIGNER
Attorney in Fact	of thumb here Partner — Limited General Top of thumb here Attorney in Fact
□ Trustee	☐ Trustee
Guardian or Conservator	☐ Guardian or Conservator
Other:	☐ Other:
Signer Is Representing:	Signer Is Representing:

State of California)
County of Stavislaus	}
On <u>(Ctober 8, 201</u> 2 before me, _	NANCY A. ANDERS Notary Public Here Insert Name and Title of the Officer MARING
personally appeared	MARING Name(s) of Signer(s)
NANCY A. ANDERS Commission # 1921505 Notary Public - California Stanislaus County	who proved to me on the basis of satisfactor evidence to be the person(s) whose name(e) is/arc subscribed to the within instrument and acknowledged to me that he/she/they executed the same in his/her/their- authorized capacity(ies), and that by his/her/their signature(s) on the instrument the person(s), or the entity upon behalf of which the person(s) acted, executed the instrument.
My Comm. Expires Feb 8, 2015	I certify under PENALTY OF PERJURY under the laws of the State of California that the foregoing paragraph is true and correct.
	WITNESS my hand and official seal.
Place Notary Seal Above	Signature: /////Signature of Notary Public
	OPTIONAL red by law, it may prove valuable to persons relying on the document
and could prevent fraudulent re	moval and reattachment of this form to another document.
Description of Attached Document Title or Type of Document:	amson Het - Maring Partners
Document Date:	Number of Pages:
Capacity(ies) Claimed by Signer(s)	
Signer's Name:	Signer's Name:
☐ Corporate Officer — Title(s):	
	THUMBPRINT Individual RIGHT THUMBPRINT OF SIGNER
	thumb here Partner — Limited General Top of thumb here
☐ Attorney in Fact☐ Trustee	☐ Attorney in Fact ☐ Trustee
☐ Guardian or Conservator	☐ Guardian or Conservator
☐ Other:	☐ Other:
Signer Is Representing:	Signer Is Representing:

State of California)
County of Stavisiaus	}
on Ontober 8 2017 hotors ma	NANCY A ANDERS NOTARY PUBLIC
Date Defore me,	Here Insert Name and Title of the Officer
personally appeared <u>Carolyn</u>	Name(s) of Signer(s)
NANCY A. ANDERS Commission @ 1921505 Notary Public - California Stanislaus County My Comm. Expires Feb 8, 2015	who proved to me on the basis of satisfactor evidence to be the person(e) whose name(e) is/ar subscribed to the within instrument and acknowledge to me that he/she/they executed the same is his/her/their authorized capacity(iee), and that be his/her/their signature(e) on the instrument the person(e), or the entity upon behalf of which the person(s) acted, executed the instrument. I certify under PENALTY OF PERJURY under the laws of the State of California that the foregoin paragraph is true and correct.
	WITNESS my hand and official seal.
Place Notary Seal Above	Signature: ANCHARD Public
	OPTIONAL irred by law, it may prove valuable to persons relying on the document
and could prevent fraudulent re	emoval and reattachment of this form to another document.
Description of Attached Document Title or Type of Document:	lamson Act - Maring Partners
	Number of Pages:
Capacity(ies) Claimed by Signer(s)	
Signer's Name:	Signer's Name:
☐ Corporate Officer — Title(s):	·
☐ Individual RIGHT OF	THUMBPRINT Individual RIGHT THUMBPRIN OF SIGNER
☐ Partner — ☐ Limited ☐ General Top o	f thumb here
☐ Attorney in Fact	☐ Attorney in Fact
☐ Trustee	☐ Trustee
Guardian or Conservator	☐ Guardian or Conservator
□ Other:	☐ Other:
}	Signer Is Representing:
Signer Is Representing:	Cignor to Propressiving.

State of California	ì
County of Staniscaus	}
	Alama A Amara Aldan Pan
	MANCY A. ANDERS Motary Public A MARING
personally appeared	Name(s) of Signer(s)
	who proved to me on the basis of satisfactor evidence to be the person(e) whose name(e) is/are
	subscribed to the within instrument and acknowledged
	to me that he/she/they executed the same in
NANCY A. ANDERS	his/her/their authorized capacity(ies), and that by his/her/their signature(e) on the instrument the
Commission # 1921505 Notary Public - California	person(s) , or the entity upon behalf of which the
Stanislaus County	person (s) acted, executed the instrument.
My Comm. Expires Feb 8, 2015	I certify under PENALTY OF PERJURY under the
	laws of the State of California that the foregoing paragraph is true and correct.
	paragraph is true and correct.
	WITNESS my hand and official seal.
	Show Alderday
Place Notary Seal Above	Signature: ANCH AMALIA
	Signature of Notary Public
	OPTIONAL Signalure of Notary Public Property
Though the information below is not require and could prevent fraudulent rea	red by law, it may prove valuable to persons relying on the document moval and reattachment of this form to another document.
Though the information below is not requir and could prevent fraudulent rei Description of Attached Document	red by law, it may prove valuable to persons relying on the document moval and reattachment of this form to another document.
Though the information below is not require and could prevent fraudulent release and could be seen to be a first fraudule frau	red by law, it may prove valuable to persons relying on the document moval and reattachment of this form to another document. AUSON ACT — Manng Partners
Though the information below is not require and could prevent fraudulent red Description of Attached Document Title or Type of Document: Document Date:	ned by law, it may prove valuable to persons relying on the document moval and reattachment of this form to another document. Australy Tarkers Number of Pages:
Though the information below is not require and could prevent fraudulent released prevent fraudulent fraudul	red by law, it may prove valuable to persons relying on the document moval and reattachment of this form to another document. AUSON ACT — Manng Partners
Though the information below is not require and could prevent fraudulent red Description of Attached Document Title or Type of Document: Document Date:	anson Act — Marng fartners Number of Pages:
Though the information below is not require and could prevent fraudulent red Description of Attached Document Title or Type of Document:	red by law, it may prove valuable to persons relying on the document moval and reattachment of this form to another document. AMSON ACT — Managlarhurs Number of Pages: Signer's Name:
Though the information below is not require and could prevent fraudulent red Description of Attached Document Title or Type of Document: Document Date: Signer(s) Other Than Named Above: Capacity(ies) Claimed by Signer(s) Signer's Name: Corporate Officer — Title(s): Individual	Signer's Name: Corporate Officer — Title(s): Individual Corporate Officer Individual Corporate Officer Individual Corporate Officer Individual Corporate Officer Corporate Off
Though the information below is not require and could prevent fraudulent red Description of Attached Document Title or Type of Document:	Signer's Name: Corporate Officer — Title(s): HUMBPRINT SIGNER Thumb here The document of this form to another document. Author Act — Mangfartners Number of Pages: Number of Pages: RIGHT THUMBPRINT OF SIGNER Top of thumb here
Though the information below is not require and could prevent fraudulent red Description of Attached Document Title or Type of Document: Document Date: Signer(s) Other Than Named Above: Capacity(ies) Claimed by Signer(s) Signer's Name: Corporate Officer — Title(s): Individual Partner — Limited General Attorney in Fact	Signer's Name: Corporate Officer — Title(s): Individual Partner — Limited General Attorney in Fact
Though the information below is not require and could prevent fraudulent red Description of Attached Document Title or Type of Document:	Signer's Name: Corporate Officer — Title(s): HUMBPRINT SIGNER Humb here Take Description of the document moval and reattachment of this form to another document. Number of Pages: Number of Pages: RIGHT THUMBPRINT OF SIGNER Top of thumb here
Though the information below is not require and could prevent fraudulent red Description of Attached Document Title or Type of Document:	Signer's Name: Corporate Officer — Title(s): Individual Partner — Limited General Attorney in Fact
Though the information below is not require and could prevent fraudulent red Description of Attached Document Title or Type of Document:	Signer's Name: Corporate Officer — Title(s): HUMBPRINT SIGNER thumb here Guardian or Conservator Guardian or Conservator Other: Guardian or Conservator Guardian or Conservator Guardian or Conservator
Though the information below is not require and could prevent fraudulent red Description of Attached Document Title or Type of Document:	Signer's Name: Corporate Officer — Title(s): Individual Partner — Limited General Attorney in Fact Guardian or Conservator

State of California)
	}
County of Staviscaus	J
on Ortober 9.2012 before me	NANGU A ANDERS Notary PURIC
Date	NANCY A ANDERS Notary Public. Here Insert Name and Title of the Officer Sten M Withrow
personally appearedChris	Name(s) of Signer(s)
	who proved to me on the basis of satisfactory evidence to be the person(a) whose name(a) is/are
	subscribed to the within instrument and acknowledged
	to me that he/ she/ they executed the same in
NANCY A. ANDERS	-his/her/their authorized capacity(ies), and that by his/her/their signature(s) on the instrument the
Commission # 1921505	person(e), or the entity upon behalf of which the
Notary Public - California	person(s) acted, executed the instrument.
Stanislaus County My Comm. Expires Feb 8, 201	15
	I certify under PENALTY OF PERJURY under the laws of the State of California that the foregoing
	paragraph is true and correct.
	WITH TOO I I I I I I I I I I
	WITNESS my hand and official seal.
	Marin School)
Place Notary Seal Above	Signature: ////////////////////////////////////
	OPTIONAL —
	red by law, it may prove valuable to persons relying on the document moval and reattachment of this form to another document.
Description of Attached Document	no Nat Mai att
Title or Type of Document: Wull	. 1
Document Date:	Number of Pages:
Signer(s) Other Than Named Above:	
Capacity(ies) Claimed by Signer(s)	
Signer's Name:	
Corporate Officer — Title(s):	
☐ Individual RIGHT T	HUMBPRINT Individual RIGHT THUMBPRINT OF SIGNER
,	thumb here
☐ Attorney in Fact	☐ Attorney in Fact
☐ Trustee	☐ Trustee
☐ Guardian or Conservator	☐ Guardian or Conservator
☐ Other:	☐ Other:
Signer Is Representing:	Signer Is Representing:

CALIFORNIA ALL-PURPOSE ACKNOWLEDGMENT

State of California)
State of California	}
County of Sie He	J
On Och ber 16,212 before me, Nan	
personally appeared with Pew T	LKZanich
	Name(s) of Signer(s)
NANCY S. TALLEY Commission # 1969769 Notary Public - California Butte County My Comm. Expires Mar 15, 2016	who proved to me on the basis of satisfactory evidence to be the person(s) whose name(s) is/as subscribed to the within instrument and acknowledged to me that he/she/these executed the same in his/her/these authorized capacity(test), and that by his/her/these signature(s) on the instrument the person(s), or the entity upon behalf of which the person(s) acted, executed the instrument. I certify under PENALTY OF PERJURY under the laws of the State of California that the foregoing paragraph is true and correct. WITNESS my hand and official seal.
	Signature Vans Colley
Place Notary Seal Above	Signature of Notary Public
Though the information below is not required by law, it	t may prove valuable to persons relying on the document eattachment of this form to another document.
Description of Attached Document	/ William
Title or Type of Document:	A. Land Conservation Contract (Act
Document Date: 2111979 P&1-5	01-5 Blank, Number of Pages: 12+7 Acknowledge
Document Date: 111979, pg1-5, 209 Signer(s) Other Than Named Above: The many Council of A. Str.	A. Land Conservation Contract Act 21-5 Blank, Number of Pages: 12+7 Acknowledges with Sid nature D Wayra, Savah N Brook T Maxing Mathen D Wayra, Savah N Brook
Jon E Maring, Carolyn A. Str	emfel, Teel A. Mouing, Christen M. Withre
Signer's Name: Call Rew T Record Reco	Signer's Name: Individual Corporate Officer — Title(s): Partner — Limited General Attorney in Fact Signer's Name: Individual RIGHT THUMSPRINT OF SIGNER
Signer Is Representing:	Signer Is Representing:

© 2007 National Notary Association • 9350 De Soto Ave., P.O. Box 2402 • Chatsworth, CA 91313-2402 • www.NationalNotary.org | Item #5907 | Reorder: Call Toll-Free 1-800-876-6827

ATTACHMENT 1

Recording requested by:
Damrell Nelson Schrimp Pallios Pacher & Siwa

When recorded mail to: Steven G. Pallios 1601 I Street, Fifth Floor Modesto, CA 95354

The Undersigned Declares That
The Documentary Transfer Tax is \$-0This is a bonafide gift under Revenue & Taxation Code
Section 11911 and 11930

Stanislaus, County Recorder
Lee Lundrigan Co Recorder Office
DOC- 2012-0005035-00
Check Number 44902
Thursday, JAN 19, 2012 10:53:20
Itl Pd \$14.00 Rcpt # 0003157445
OVP/RZ/1-1

GIFT DEED

Edward J. Maring and Mildred C. Maring, husband and wife, THE UNDERSIGNED GRANTORS DECLARE:

For and in consideration of the love and affection which Grantor has and bears unto Cathleen T. Grzanich, a married woman, as her sole and separate property; Christen D. Withrow, a married woman, as her sole and separate property; Jon E. Maring, a married man, as his sole and separate property; Carolyn A. Stremfel, a married woman, as her sole and separate property; Matthew D. Maring, a single man, as his sole and separate property; Thomas J. Maring, a married man, as his sole and separate property; Sarah N. Brooks, aka Sarah Brooks, a married woman, as her sole and separate property; and Joel A. Maring, a married man, as his sole and separate property, ("Grantees"), and also for the better support, maintenance, protection, and livelihood of said Grantees, do hereby grant to Grantees, and to their heirs and assigns, a forty-seven (47%) percent interest in and to the whole of the real property in the City of Modesto, County of Stanislaus, State of California, more particularly described as follows:

Parcel A as shown and designated on that certain map filed in the office of the County Recorder of Stanislaus County, California, on December 28, 1987 in Volume 40 of Parcel Maps at Page 34.

The foregoing conveyance does not include any irrigation system or trees located on the subject real property.

This deed was executed in 2011, but will not be recorded or delivered until 2012.

A.P.N.: 016-019-062-000

Dated: December 13, 2011

EDWARDS MARING

MILDRED C. MARING

STATE OF CALIFORNIA
COUNTY OF STANISLAUS

On December 13, 2011, before me, Janice Segars, a Notary Public, personally appeared EDWARD J. MARING and MILDRED C. MARING, who proved to me on the basis of satisfactory evidence to be the person(s) whose name(s) is/are subscribed to the within instrument and acknowledged to me that he/she/they executed the same in his/her/their authorized capacity(ies), and that by his/her/their signature(s) on the instrument the person(s), or the entity upon behalf of which the person(s) acted, executed the instrument.

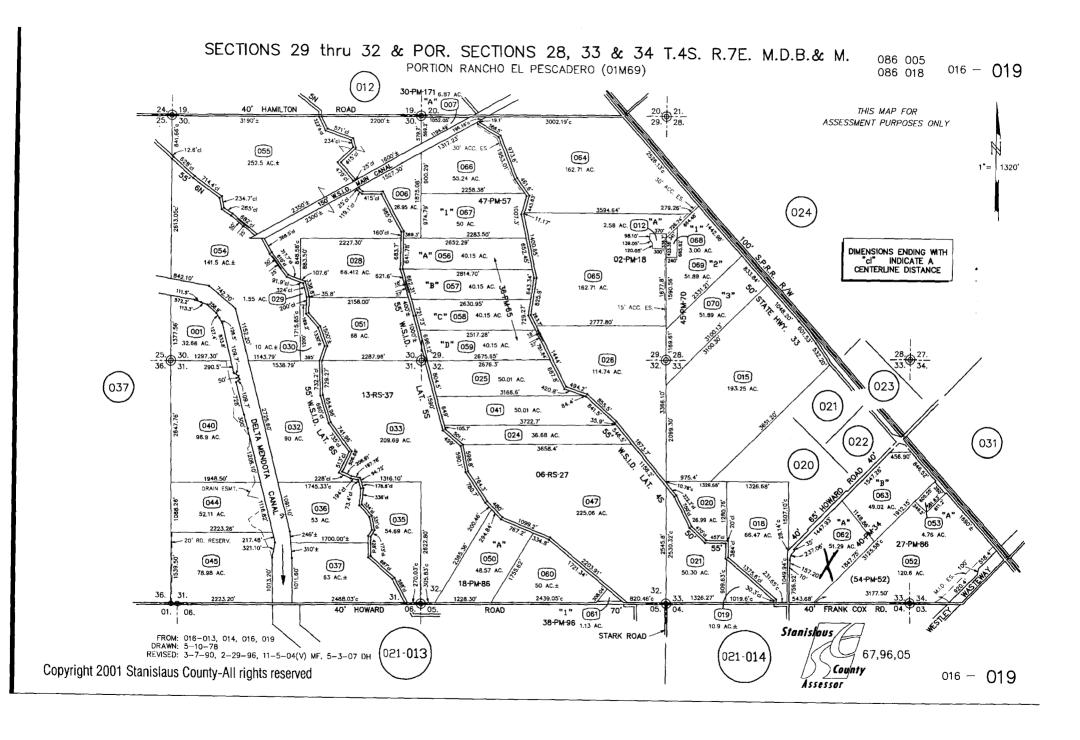
I certify under penalty of perjury under the laws of the State of California that the foregoing paragraph is true and correct.

WITNESS my hand and official seal.

JANICE SEGARS
COMM. #1921475
NOTARY PUBLIC-CALIFORNIA
STANISLAUS COUNTY
My Comm. Expires Feb. 7, 2015

Mail Tax Statements to: Edward J. Maring, 1536 Frank Cox Road, Patterson, California 95363

WP



RECORDED AT REQUEST OF STANISLAUS COUNTY BOARD OF SUPERVISORS

WHEN RECORDED RETURN TO STANISLAUS COUNTY PLANNING DEPARTMENT



Stanislaus, County Recorder
Lee Lundrigan Co Recorder Office
DOC- 2012-0113132-00

Acct 402-Counter Customers

Thursday, DEC 13, 2012 08:20:50
Itl Pd \$0.00 Rcpt # 0003309296

LLP/R2/1-6

THIS CALIFORNIA LAND CONSERVATION CONTRACT is made and entered into <u>December 11, 2012</u>, by and between the County of Stanislaus, a political subdivision of the State of California, hereinafter referred to as "County" and the undersigned landowners or the successors thereof, hereinafter referred to as "Owner" as follows:

The recitals and paragraphs 1 through 14, inclusive, of a certain Fictitious California Land Conservation Contract, recorded on February 1, 1979, as Instrument Number 48604, Book 3151, Page 132, in the Office of Recorder of the County of Stanislaus, State of California, are incorporated herein as if specifically set forth.

Owner and holders of security interests designate the following persons as the Agent for Notice to receive any and all notices and communications from County during the life of the Contract. Owner will notify County in writing of any change of designated persons or change of address for him.

(16) Owner desires to place the following parcels of real property under Contract:

CODE AREA	ACREAGE	SITUS ADDRESS (If none, please provide Legal Description)
101-005	24.62	624 N. Verduga Road., Turlock

- (17) The effective date of this Contract shall be January 1, 2013.
- (18) Uses on the subject property are limited to those specifically described in Chapter 21.20 of the Stanislaus County Code General Agriculture District (A-2), as effective each year upon renewal of the contract, which is herein incorporated by reference.

IN WITNESS WHEREOF, the parties her	eto have executed the within Co	ntract the day and year fir	st above written.
OWNER(S) NAME (print or type) (all to	SIGNATURE o be notarized)	DATE	SIGNED AT (city)
Scot Olson) Cari Olson (aci Clan	8-29-12	Turlock Herlock
SECURITY HOLDERS:			
OWNER(S) NAME (print or type) (all to be	SIGNATURE pemptarized)	DATE	SIGNED AT (city)
Charles Crivelli II	atlant:	2 8-29-2012	Tuy Lock
Castaine Crivelli ((Parents)	Talleni Cruedi	. 8/29/12 \	Genlæk —————
ATTACHMENTS:	ÁPN-02	14-044-010	
(1) Legal description of Parcel cover	ed under contract 624	N. Verduga	Kd)
COUNTY: Stanislaus County	Turk	14-044-010 N. Verduga ock, CA 95380	
12/11/12		Wholean	Bu
Dated		Chairman, Boar William O'	d of Supervisors Brien

I:\PLANNING.FRM\Applications\WordPerfect Forms\williamson act application packet.wpd



State of CALIFORNIA County of STANISLAUS)
On August <u>29</u> , 2012, before me	,

On August 29, 2012, before me, ROSEMARY HUGHES, a Notary Public, personally appeared **SCOT OLSON**, who proved to me on the basis of satisfactory evidence to be the person whose name is subscribed to the within instrument and acknowledged to me that he executed the same in his authorized capacity, and that by his signature on the instrument the person, or the entity upon behalf of which the person acted, executed the instrument.

I certify under PENALTY OF PERJURY under the laws of the State of California that the foregoing paragraph is true and correct.

WITNESS my hand and official seal.

Notary Public

My Commission Expires: Feb. 26, 2016



(SEAL)

State of CALIFORNIA)
County of STANISLAUS)

On August <u>39</u>, 2012, before me, ROSEMARY HUGHES, a Notary Public, personally appeared **CARI OLSON**, who proved to me on the basis of satisfactory evidence to be the person whose name is subscribed to the within instrument and acknowledged to me that she executed the same in her authorized capacity, and that by her signature on the instrument the person, or the entity upon behalf of which the person acted, executed the instrument.

I certify under PENALTY OF PERJURY under the laws of the State of California that the foregoing paragraph is true and correct.

WITNESS my hand and official seal.

Notary Public

My Commission Expires: Feb. 26, 2016



State of CALIFORNIA)
County of STANISLAUS)

On August <u>21</u>, 2012, before me, ROSEMARY HUGHES, a Notary Public, personally appeared **CHARLES CRIVELLI III**, who proved to me on the basis of satisfactory evidence to be the person whose name is subscribed to the within instrument and acknowledged to me that he executed the same in his authorized capacity, and that by his signature on the instrument the person, or the entity upon behalf of which the person acted, executed the instrument.

I certify under PENALTY OF PERJURY under the laws of the State of California that the foregoing paragraph is true and correct.

WITNESS my hand and official seal.

Notary Public

My Commission Expires: Feb. 26, 2016

ROSEMARY HUGHES COMM. # 1968020 STANISLAUS COUNTY COMM. EXPIRES FEB. 26, 2016

(S E A L)

State of CALIFORNIA County of STANISLAUS

On August <u>21</u>, 2012, before me, ROSEMARY HUGHES, a Notary Public, personally appeared **EARLAINE CRIVELLI**, who proved to me on the basis of satisfactory evidence to be the person whose name is subscribed to the within instrument and acknowledged to me that she executed the same in her authorized capacity, and that by her signature on the instrument the person, or the entity upon behalf of which the person acted, executed the instrument.

I certify under PENALTY OF PERJURY under the laws of the State of California that the foregoing paragraph is true and correct.

WITNESS my hand and official seal.

Notary Public

My Commission Expires: Feb. 26, 2016



ATTACHMENT 1

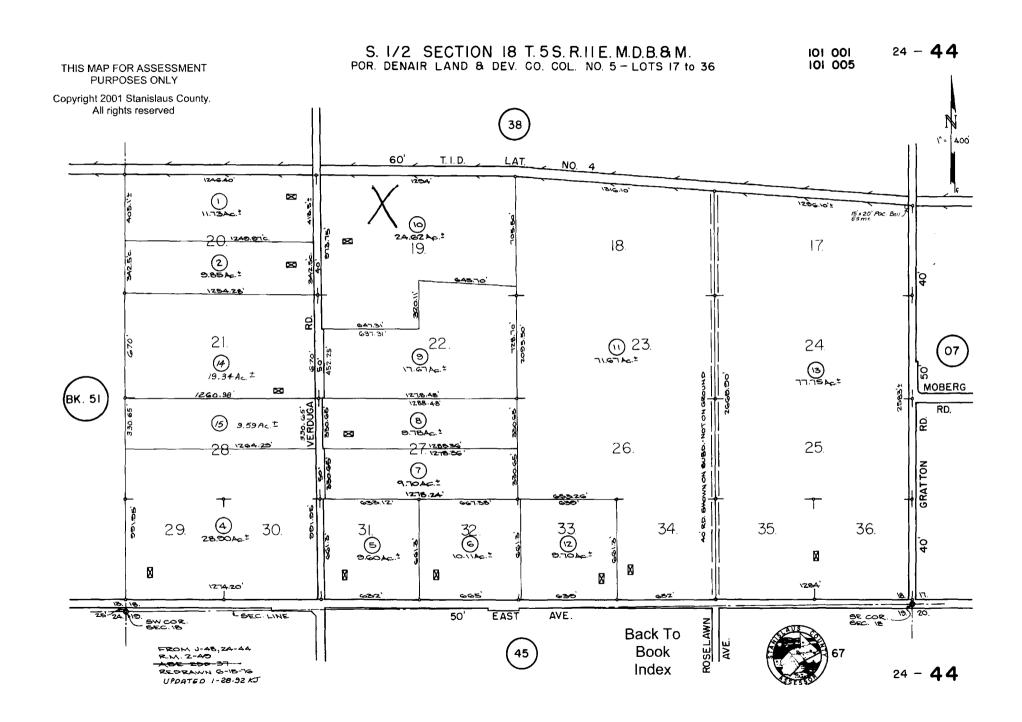
Lots 19 and 22 in the Denair Land and Development Colony Number 5 as per Map thereof filed April 12, 1907, in Book 2 of Maps, Page 49 for record in the office of the County Recorder of said County of Stanislaus, State of California,

EXCEPTING therefrom that portion described as:

Beginning at the true southwest corner of Lot 22 of aforesaid Colony #5, said corner being on the center-line of a 40 foot county road known as Verduga Road running thence North 0° 28' 30" West along the centerline of Verduga Road and the West line of Lot 22, a distance of 452.25 feet, thence South 89° 59' East 667.31 feet to a point on the West toe of an irrigation ditch, thence North 0° 28' 30" West 320.11 feet to the centerline of a concrete lined irrigation ditch, thence South 86° 06' 30" East 645.70 feet along the centerline of said ditch to a point on the East line of Lot 19 of Denair Land and Development Company's Colony Number 5, thence South 0° 16' 30" East along the East line of Lots 19 and 22, a distance of 728.70 feet to the Southeast corner of Lot 22, thence North 89° 59" West 1308.62 feet to the Southwest corner of Lot 22 and the point of beginning; TOGETHER WITH the hereditaments and appurtenances thereunto belonging or appertaining.

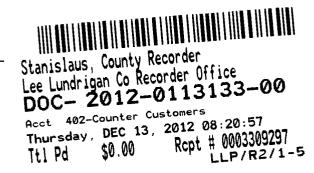
 $\frac{1}{2} \frac{1}{4\pi^{12}} \frac{1}{\sqrt{2}}$

Apn: 024-044-010-000



RECORDED AT REQUEST OF STANISLAUS COUNTY BOARD OF SUPERVISORS

WHEN RECORDED RETURN TO STANISLAUS COUNTY PLANNING DEPARTMENT



THIS CALIFORNIA LAND CONSERVATION CONTRACT is made and entered into <u>December 11, 2012</u>, by and between the County of Stanislaus, a political subdivision of the State of California, hereinafter referred to as "County" and the undersigned landowners or the successors thereof, hereinafter referred to as "Owner" as follows:

The recitals and paragraphs 1 through 14, inclusive, of a certain Fictitious California Land Conservation Contract, recorded on February 1, 1979, as Instrument Number 48604, Book 3151, Page 132, in the Office of Recorder of the County of Stanislaus, State of California, are incorporated herein as if specifically set forth.

Owner and holders of security interests designate the following persons as the Agent for Notice to receive any and all notices and communications from County during the life of the Contract. Owner will notify County in writing of any change of designated persons or change of address for him.

DESIGNATED AGENT: Gerald Wagner
Name

11801 Doerksen Road
Address

Denair, CA 95316 (209) 883-0220

City, State Zip Phone Number

(16) Owner desires to place the following parcels of real property under Contract:

ASSESSORS PARCEL NUMBER	CODE AREA	ACREAGE	SITUS ADDRESS (If none, please provide Legal Description)
019-034-048	056-001	38.53	5731 Downie Road, Denair
			

- (17) The effective date of this Contract shall be January 1, 2013.
- Uses on the subject property are limited to those specifically described in Chapter 21.20 of the Stanislaus County Code General Agriculture District (A-2), as effective each year upon renewal of the contract, which is herein incorporated by reference.

IN WITNESS WHEREOF, th	e parties hereto have executed the	within Contract the day an	nd year first above written	
OWNER(S) NAME (print or type)	SIGNATURE) (all to be notarized)	DATE	SIGNED AT (city)	
Gerald A. Na	gner Model	To vrustee	8/31/12	_ Vueloe 2 Turi
Rosemary JU	Righer Tosmal	Olelagan T.	Trustu 8/31/16	2 Tur
	·			
SECURITY HOLDERS:		pleas	se su attack	ed oc
OWNER(S) NAME	SIGNATURE	DATE	SIGNED AT	
(print or type)	(all to be notarized)		(city)	
	And the second of the second o			
			· · · · · · · · · · · · · · · · · · ·	
ATTACHMENTS:				
(1) Legal description of	Parcel covered under contract			
COUNTY: Stanislaus County	1			
1.1		1/1	In New	
\2\1\12\		Chairm	nan, Board of Supervisors	
Daisu			iam O'Brien	•
I:\PLANNING.FRM\Applications\WordPerfect	Forms/williamson act application packet.wpd		OF SUPERI	

State of California)
County of Stanis Laus	}
County or Stants vaus	
On Hug 31,2012 before me,	Paula C. Hi polito, Wotary Pub
personally appeared Gerald	A. (1) a a NeC
i)	Name(s) of Signer(s)
Rosema	ary J. Wagner
	who proved to me on the basis of satisfacto
	evidence to be the person(s) whose name(s) 🗷 a
	subscribed to the within instrument and acknowledge to me that he/she/they executed the same
	his/her/their authorized capacity(ies), and that I
PAULA C. HIPOLITO	hjs/hg/r/their signature(s) on the instrument the
COMM. #1956255 NOTARY PUBLIC - CALIFORNIA	person(s), or the entity upon behalf of which the person(s) acted, executed the instrument.
STANISLAUS COUNTY My Comm. Expires October 13, 2015	
(I certify under PENALTY OF PERJURY under the
	laws of the State of California that the foregoir paragraph is true and correct.
	•
	WITNESS my hand and official seal.
Place Notary Seal Above	Signature: Signature of Notary Public
—	OPTIONAL and the prove valuable to persons relying on the document
and could prevent fraudulent rem	noval and reattachment of this form to another document.
Title or Type of Document:	Villiamson Act contract
Document Date:	Number of Pages:
Signer(s) Other Than Named Above: Capacity(ies) Claimed by Signer(s)	
Signer's Name: Gerald A. Wa	agnersigner's Name: Rosemary J. Was
□ Corporate Officer — Title(s):	☐ Corporate Officer — Title(s):
Individual RIGHT THE	UMBPRINT Individual RIGHT THUMBPRINGNER OF SIGNER
□ Partner — □ Limited □ General Top of the	numb here Partner — Limited General Top of thumb here
Attorney in Fact	☐ Attorney in Fact
☐ Trustee	Lirustee
☐ Guardian or Conservator ☐ Other:	☐ Guardian or Conservator ☐ Other:
Signer Is Representing:	Signer Is Representing:
Selt	Set
	<u>WXWXWXXXXXXXXXXXXXXXXXXXXXXXXXXXXXXXX</u>

MARTIN MORTGAGE CORPORATION 1520 H STREET/P. O. BOX 965 MODESTO CA 95353-0965

LEGAL DESCRIPTION

Trustee's Deed Upon Sale

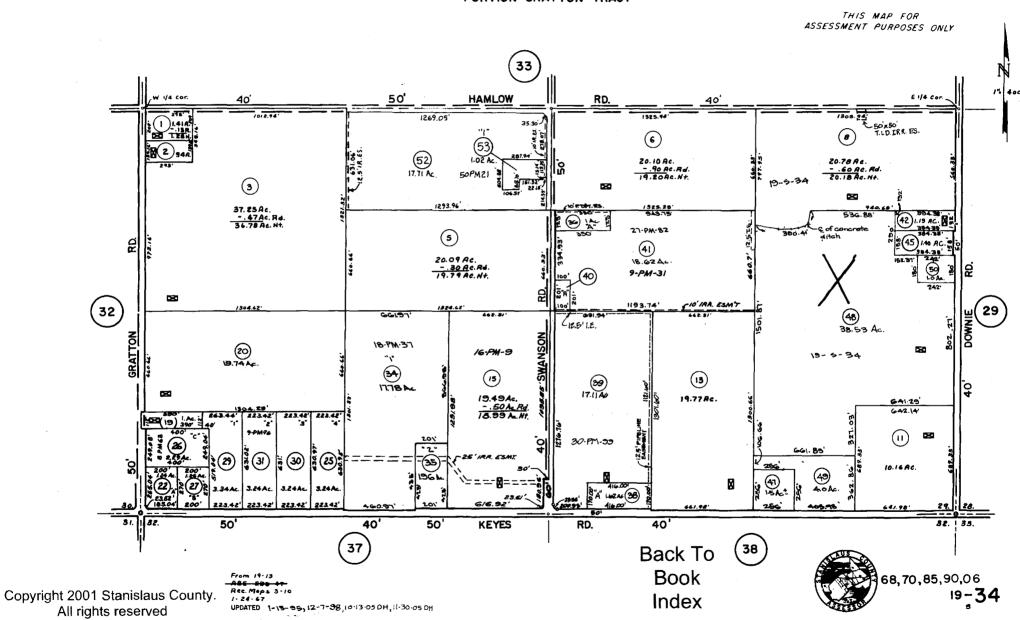
5731 Downie Rd. Denair. CA 95316

ALL THAT CERTAIN REAL PROPERTY BEING A PORTION OF THE EAST HALF OF THE SOUTHEAST QUARTER OF SECTION 29, TOWNSHIP 4 SOUTH, RANGE 11 EAST, MOUNT DIABLO BASE AND MERIDIAN, AS PER THE APPROVED U.S. GOVERNMENT SURVEY, AND AS PER LOT LINE ADJUSTMENT RECORDED MAY 25,1994, AS INSTRUMENT NO. 94-0052773-00. MORE PARTICULARLY DESCRIBED AS FOLLOWS:

COMMENCING AT THE SOUTHWEST CORNER OF THE EAST ONE-HALF OF THE SOUTHEAST QUARTER OF SECTION 29, TOWNSHIP 4 SOUTH, RANGE 9 EAST, AS SHOWN ON THE MAP FILED IN BOOK 19 OF SURVEYS. AT PAGE 34, STANISLAUS COUNTY RECORDS; THENCE NORTH 0 DEGREES 55' 02" WEST, ALONG THE WEST LINE OF SAID EAST ONE-HALF OF THE SOUTHEAST QUARTER OF SECTION 29. A DISTANCE OF 382.66 FEET TO THE POINT OF BEGINNING OF THIS DESCRIPTION: THENCE CONTINUING NORTH 0 DEGREES 55' 02" WEST ALONG SAID WEST LINE, A DISTANCE OF 1501.87 FEET, MORE OR LESS, TO THE CENTER OF A CONCRETE DITCH; THENCE IN A NORTHEASTERLY DIRECTION ALONG SAID CENTER OF CONCRETE DITCH, THE FOLLOWING SIX COURSES: (1) THENCE SOUTH 82 DEGREES 01: 33" EAST, 137.09 FEET; (2) THENCE SOUTH 88 DEGREES 17' 46" EAST, 89.80 FEET; (3) THENCE NORTH 80 DEGREES 34' 46" EAST, 47.35 FEET; (4) THENCE NORTH 69 DEGREES 31' 24" EAST, 45.62 FEET; (5) NORTH 46 DEGREES 37' 43" EAST, 41.05 FEET; (6) NORTH 19 DEGREES 52' 56" EAST, 76.85 FEET TO A POINT ON THE NORTH LINE OF THE SOUTH ONE-HALF OF THE NORTHEAST QUARTER OF THE SOUTHEAST QUARTER OF SECTION 29; THENCE NORTH 89 DEGREES 15' 57" EAST ALONG SAID NORTH LINE. A DISTANCE OF 536.88 FEET TO THE NORTHWEST CORNER OF THAT CERTAIN PROPERTY DESCRIBED IN DEED RECORDED IN VOLUME 3797 AT PAGE 194. OFFICIAL RECORDS OF STANISLAUS COUNTY: THENCE SOUTH 0 DEGREES 55' 00" EAST ALONG THE WEST BOUNDARY OF SAID (VOLUME 3797, PAGE 194, OFFICIAL RECORDS) AND THE SOUTHERLY PROLONGATION. A DISTANCE OF 290.00 FEET: THENCE NORTH 89 DEGREES 15' 57" EAST. 152.37 FEET. MORE OR LESS, TO THE NORTHWEST CORNER OF THE LAND DESCRIBED AS EXHIBIT "B-2" IN THE DEED RECORDED DECEMBER 27, 1994, AS INSTRUMENT NO. 94-0120759-00; THENCE SOUTH 0 DEGREES 55' 11" EAST, 180,00 FEET; THENCE NORTH 89 DEGREES 15' 57" EAST, 262.00 FEET TO THE EAST LINE OF SAID SECTION 29: THENCE SOUTH 0 DEGREES 55' 00" EAST, ALONG SAID EAST LINE OF SECTION 29, A DISTANCE OF 802.27 FEET, MORE OR LESS, TO THE NORTHEAST CORNER OF THE LAND DESCRIBED IN THE DEED RECORDED OCTOBER 18, 1943 IN VOLUME 780 OF OFFICIAL RECORDS, AT PAGE 124, AS INSTRUMENT NO. 15982; THENCE SOUTH 89 DEGREES 15: 20" WEST, 661.89 FEET TO A POINT ON THE EAST LINE OF THE WEST ONE-HALF OF THE SOUTHEAST QUARTER OF THE SOUTHEAST QUARTER OF SECTION 29: THENCE SOUTH 0 DEGREES 55" 02" EAST, ALONG SAID EAST LINE, A DISTANCE OF 327.03 FEET: THENCE SOUTH 89 DEGREES 15' 02" WEST, PARALLEL WITH THE SOUTH LINE OF SAID SECTION 29. A DISTANCE OF 661.89 FEET TO THE POINT OF BEGINNING

APN: 019-034-048

S 1/2 SECTION 29 T.4 S.R.IIE. M.D.B.& M. PORTION GRATTON TRACT



RECORDED AT REQUEST OF STANISLAUS COUNTY BOARD OF SUPERVISORS

WHEN RECORDED RETURN TO STANISLAUS COUNTY PLANNING DEPARTMENT

DESIGNATED AGENT:



Stanislaus, County Recorder Lee Lundrigan Co Recorder Office DOC- 2012-0113134-00

Acct 402-Counter Customers
Thursday, DEC 13, 2012 08:21:04
Ttl Pd \$0.00 Rcpt # 0003309298
LLP/R2/1-5

THIS CALIFORNIA LAND CONSERVATION CONTRACT is made and entered into <u>December 11, 2012</u>, by and between the County of Stanislaus, a political subdivision of the State of California, hereinafter referred to as "County" and the undersigned landowners or the successors thereof, hereinafter referred to as "Owner" as follows:

The recitals and paragraphs 1 through 14, inclusive, of a certain Fictitious California Land Conservation Contract, recorded on February 1, 1979, as Instrument Number 48604, Book 3151, Page 132, in the Office of Recorder of the County of Stanislaus, State of California, are incorporated herein as if specifically set forth.

(15)	Owner and holders of security interests designate the following persons as the Agent for Notice to receive any and
	all notices and communications from County during the life of the Contract. Owner will notify County in writing of any
	change of designated persons or change of address for him.

Luis Rodriquez Ramos

Name

		15479 26 Mile Road	
		Address	
		Oakdale, CA 95361	(209) 406-9926
		City, State Zip	Phone Number
(16) Owner desires	to place the follow	wing parcels of real prop	erty under Contract:
ASSESSORS PARCEL NUMBER	CODE AREA	ACREAGE	SITUS ADDRESS (If none, please provide Legal Description)
002-001-062	103-009	59.3	15479 26 Mile Road, Oakdale
			

(17) The effective date of this Contract shall be January 1, 2013.

(18) Uses on the subject property are limited to those specifically described in Chapter 21.20 of the Stanislaus County Code - General Agriculture District (A-2), as effective each year upon renewal of the contract, which is herein incorporated by reference.

IN WITNESS WHEREOF, the	parties hereto have executed the v	vithin Contract the day and y	ear first above written.
OWNER(S) NAME (print or type)	SIGNATURE (all to be notarized)	DATE	SIGNED AT (city)
LUIS RODRIGUEZ RAMOS	Lois Kodo 305 2	#UGUST 25, 2012	STOCKTON, CA
MARIA RODRIGUEZ (aria Rodrisu	AUGUST 25, 2012	STOCKTON, CA
LOUIS CARDENAS, JR.	Me med	AUGUST 25, 2012	STOCKTON, CA
AIDA CARDENAS AIda	Condenas	AUGUST 25, 2012	STOCKTON, CA
SECURITY HOLDERS:			
OWNER(S) NAME SIGNATURE (print or type) (all to be notarized)		DATE	SIGNED AT (city)
ATTACHMENTS:			
(1) Legal description of P	arcel covered under contract		
COUNTY: Stanislaus County			
w/11/12		W	Mar Oliv
Dated			Board of Supervisors O'Brien

I:\PLANNING.FRM\Applications\WordPerfect Forms\williamson act application packet.wpd



State of California)
	}
County of SAN JOAQUIN	J
On H UGUST 25, 2012 before me, K	OUARDO ARAYA - NOTARY PUBLIC Here Insert Name and Title of the Officer
personally appeared AIIIS Revenue	Here Insert Name and Title of the Officer VEZ RAMAS, MARIA RODRIGUEZ, Name(s) of Signer(s)
LOUIS CARDENAS JR. +	AIDA CARDENAS
EDUARDO ARAYA Commission # 1946774 Notary Public - California San Joaquin County My Comm. Expires Aug 5, 2015	who proved to me on the basis of satisfactors evidence to be the person(s) whose name(s) is/are subscribed to the within instrument and acknowledged to me that he/she/they executed the same in his/her/their authorized capacity(ies), and that by his/her/their signature(s) on the instrument the person(s), or the entity upon behalf of which the person(s) acted, executed the instrument. I certify under PENALTY OF PERJURY under the laws of the State of California that the foregoing paragraph is true and correct. WITNESS my hand and official seal.
Though the information below is not required	Signature Signature of Noyary Public PTIONAL by law, it may prove valuable to persons relying on the document
and could prevent fraudulent remo Description of Attached Document	val and reattachment of this form to another document.
Title or Type of Document: New WILL	IAMSON ACT CONTRACT
A .	Number of Pages: 20
Signer(s) Other Than Named Above:	
Capacity(ies) Claimed by Signer(s)	
Signer's Name: AS ABOVE	Signer's Name:
☐ Corporate Officer — Title(s):	Corporate Officer — Title(s):
✓ Individual RIGHT THUM OF SIGN	MBPRINT Individual RIGHT THUMBPRINT OF SIGNER
☐ Partner — ☐ Limited ☐ General Top of thur	mb here Partner — Limited General Top of thumb here
☐ Attorney in Fact	☐ Attorney in Fact /
☐ Trustee	/ □ Trustee /
☐ Guardian or Conservator	Guardian or Conservator
□ Other:	□ Other:
/	
Signer Is Representing:	Signer Is Representing:

74

RECORDING REQUESTED BYFirst American Title Company

AND WHEN RECORDED MAIL TO: LOUIS CARDENAS, JR and AIDA CARDENAS 1601 South Sutter Rd Stockton,CA 95206

Stanisl	we Taimty Pecorder
Lee Lun	drigan Co Recorder Office

DOC- 2004-0190278-00

Acct 503-First American Title Co
Wednesday, NOV 17, 2004 08:00:00

Ttl Pd \$526.00 Nbr-0001637528

MJH/R3/1-2

Space Above	This Line	for Recorder's Use (Only

A.P.N.: ptn 2-61-627

SURVEY MONUMENT FEE \$10

File No.: 5002-1101179 (SZ)

GRANT DEED

The Undersigned Grantor(s) Declare(s): DOCUMENTARY TRANSFER TAX \$506.00; CITY TRANSFER TAX \$0.00; SURVEY MONUMENT FEE \$

- computed on the consideration or full value of property conveyed, OR
- computed on the consideration or full value less value of liens and/or encumbrances remaining at time of sale,
- unincorporated area; [] City of OAKDALE, and

FOR A VALUABLE CONSIDERATION, receipt of which is hereby acknowledged, **Kendall D. Moll and Barbara D. Moll, as Trustees of the Kendall and Barbara Moll 1992 Revocable Trust dated April 13, 1992**

hereby GRANTS to LOUIS CARDENAS, JR and AIDA CARDENAS, Husband and Wife and LUIS RODRIGUEZ RAMOS and MARIA RODRIGUEZ, husband and wife, all as tenants in common

Â,

the following described property in the City of OAKDALE, County of STANISLAUS, State of California:

Real property situated in the County of Stanislaus, State of California, described as follows:

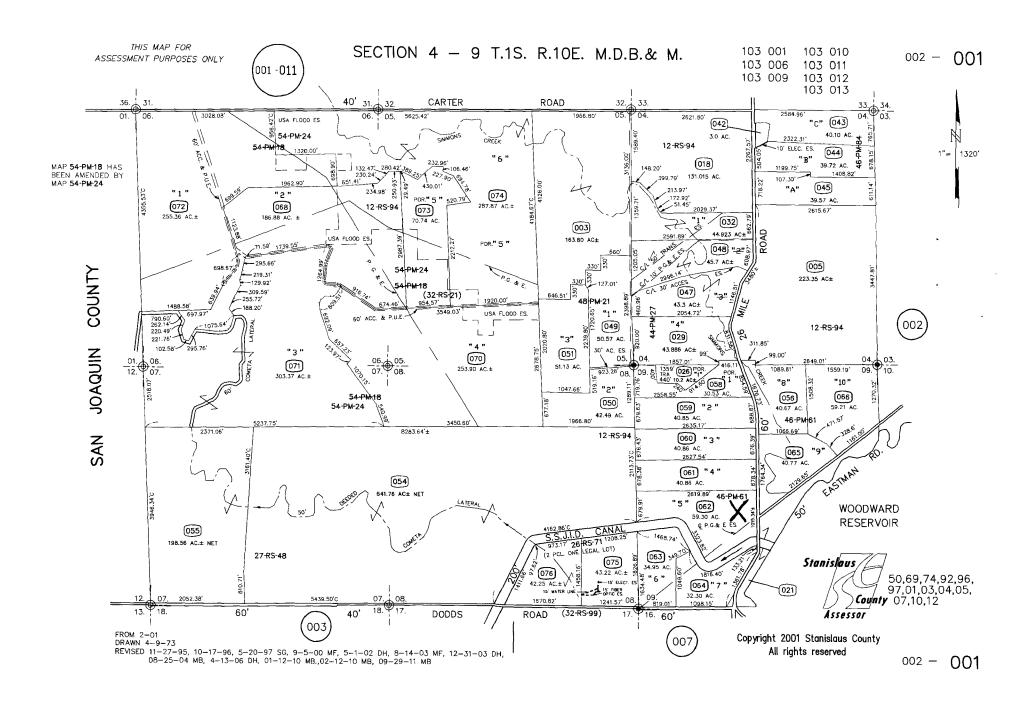
PARCEL 5 as shown on that certain Parcel Map filed in the office of the Recorder of Stanislaus County, State of California on June 6, 1994 in Book 46 of Parcel Maps, Page 61.

APN: 2-01-27 Affects Portion with other land APN: 2-01-28 Affects Portion with other land

Dated: 11-11-04

Mail Tax Statements To: SAME AS ABOVE





RECORDED AT REQUEST OF STANISLAUS COUNTY BOARD OF SUPERVISORS

WHEN RECORDED RETURN TO STANISLAUS COUNTY PLANNING DEPARTMENT



Stanislaus, County Recorder Lee Lundrigan Co Recorder Office DOC- 2012-0113135-00

Acct 402-Counter Customers

LLP/R2/1-6

THIS CALIFORNIA LAND CONSERVATION CONTRACT is made and entered into <u>December 11, 2012</u>, by and between the County of Stanislaus, a political subdivision of the State of California, hereinafter referred to as "County" and the undersigned landowners or the successors thereof, hereinafter referred to as "Owner" as follows:

The recitals and paragraphs 1 through 14, inclusive, of a certain Fictitious California Land Conservation Contract, recorded on February 1, 1979, as Instrument Number 48604, Book 3151, Page 132, in the Office of Recorder of the County of Stanislaus, State of California, are incorporated herein as if specifically set forth.

Owner and holders of security interests designate the following persons as the Agent for Notice to receive any and all notices and communications from County during the life of the Contract. Owner will notify County in writing of any change of designated persons or change of address for him.

DESIGNATED AGENT:

Steven P. Scheuber

Name

5637 Mountain View Road

Address

Hughson, CA 95326

(209) 531-5065

City, State Zip

Phone Number

(16) Owner desires to place the following parcels of real property under Contract:

ASSESSORS PARCEL NUMBER	CODE AREA	ACREAGE	SITUS ADDRESS (If none, please provide Legal Description)
045-003-013	067-002	28.95	4373 Pioneer Road, Hughson
		-	

- (17) The effective date of this Contract shall be January 1, 2013.
- (18) Uses on the subject property are limited to those specifically described in Chapter 21.20 of the Stanislaus County Code General Agriculture District (A-2), as effective each year upon renewal of the contract, which is herein incorporated by reference.



- 0 -	(all to be notarized	0 . ,	SIGNED AT (city)
STENEN P. SCHEUB	so Stime P.	WM 10-25-12	HUBHION
STENENS P. SCHEUB MELISSA A. SCHEUI	· · · · · · · · · · · · · · · · · · ·	L. Schent 10/2	
			7 1 3.
ECURITY HOLDERS:			
WNER(S) NAME (print or type)	SIGNATURE (all to be notarized) a marananan	SIGNED AT (city)
Bank of the West	Johna	Water I vice	President
John A. Matuszeski	0		
			· · · · · · · · · · · · · · · · · · ·
TTACHMENTS:		· · · · · · · · · · · · · · · · · · ·	
) Legal description of Parcel	covered under contr	act · · · · · · · · · · · · · · · · · · ·	unnasses nietes symme
OUNTY: Stanislaus County			
		•	

I:\PLANNING.FRM\Applications\WordPerfect Forms\williamson act application packet.wpd

CALIFORNIA ALL-PURPOSE ACKNOWLEDGMENT

State of California County of Stanislaus De 10/25/12 before me
On 10/25/12 before me, B- Lerno, Notary Public, personally appeared Steven P and Melissa A Scheuber Name(s) of Signer(s)
who proved to me on the basis of satisfactory evidence to be the person(s) whose name(s) is/are subscribed to the within instrument and acknowledged to me that be be left be left be executed the same in bis/ber/their authorized capacity(ies), and that by bis/ber/their signature(s) on the instrument the person(s), or the entity upon behalf of which the person(s) acted, executed the instrument. I certify under PENALTY OF PERJURY under the laws of the State of California that the foregoing paragraph is true and correct.
WITNESS my hand and official seal. Signature Signature of Notary Public Ph. 209-183-
Though the information below is not required by law, it may prove valuable to persons relying on the document and could prevent fraudulent removal and reattachment of this form to another document.
Description of Attached Document
Title or Type of Document: New Williamson Act Contract Application Checklist Document Date: 10/25/12 Number of Pages:
Document Date: $0/25//2$ Number of Pages:
Signer(s) Other Than Named Above:
Capacity(ies) Claimed by Signer(s)
Signer's Name: Signer's Name: Individual
Signer Is Representing: Signer Is Representing:

INDIVIDUAL ACKNOWLEDGMENT	######################################
State/Commonwealth of Mebraska County of	} ss.
On this the 23 day of October Can 1 A. Sunte	, the underlighed Notary Fubile,
personally appeared $\overline{Jbhn}A$.	Matuszeski
	Name(s) of Signer(s) □ personally known to me – OR – □ proved to me on the basis of satisfactory
	evidence
CAROL A. GUNTER General Notary State of Nebraska My Commission Expires Apr 26, 2014	to be the person(s) whose name(s) is/are subscribed to the within instrument, and acknowledged to me that he/she/they executed the same for the purposes therein stated.
	WITNESS my hand and official seal.
	Signature of Notary Public
	Carol A. Gunter
	4.26-14
Place Notary Seal/Stamp Above	Any Other Required Information (Printed Name of Notary, Expiration Date, etc.)
	TIONAL RIGHT RIGHT
Not required by law, this information can be useful to those and prevent fraud.	OF SIGNER #1 OF SIGNER #2
Description of Any Attached Document	Top of thumb here Top of thumb here
Title or Type of Document: <u>New Williamsor</u>	Act Contract
Title or Type of Document: New WILLIAMSOF Application Check Document Date: 10-23-12 Number	r of Pages: 21
Signer(s) Other Than Named Above:	

ATTACHMENT 1

LEGAL DESCRIPTION

Parcel No. 1

The South half of the North Half of the Southeast quarter of the Northwest quarter of Section 20 Township 4 South, Range 10 East Mount Diablo Base and Meridian

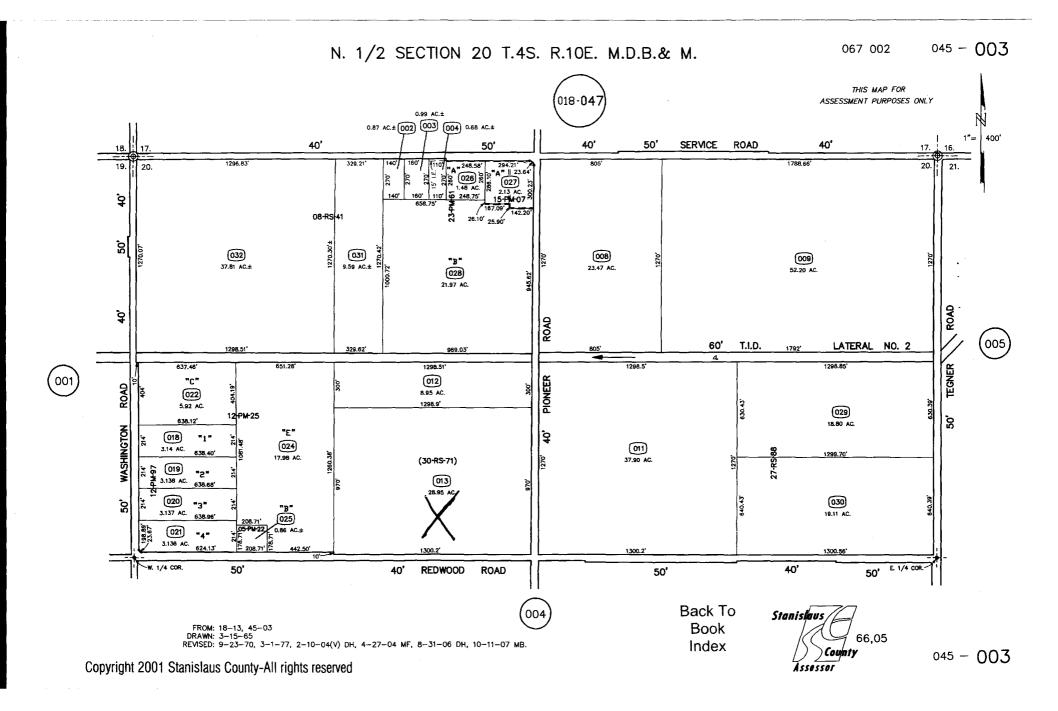
Parcel No. 2

The South half of the Southeast quarter of the Northwest quarter of Section 20 Township 4 South, Range 10 East Mount Diablo Base and Meridian

Also shown on Record of Survey filed September 21, 2007, in Vol. 30 of Survey Maps, page 71, Stanislaus County Records

APN: 045-003-013-000

Description: Stanislaus, CA Document-Year.DocID 2012.35342 Page: 3 of 3 Order: c Comment:





RECORDED AT REQUEST OF STANISLAUS COUNTY BOARD OF SUPERVISORS

WHEN RECORDED RETURN TO STANISLAUS COUNTY PLANNING DEPARTMENT

Stanislaus, County Recorder Lee Lundrigan Co Recorder Office DOC- 2012-0113136-00

Acct 402-Counter Customers

THIS CALIFORNIA LAND CONSERVATION CONTRACT is made and entered into <u>December 11, 2012</u>, by and between the County of Stanislaus, a political subdivision of the State of California, hereinafter referred to as "County" and the undersigned landowners or the successors thereof, hereinafter referred to as "Owner" as follows:

The recitals and paragraphs 1 through 14, inclusive, of a certain Fictitious California Land Conservation Contract, recorded on February 1, 1979, as Instrument Number 48604, Book 3151, Page 132, in the Office of Recorder of the County of Stanislaus, State of California, are incorporated herein as if specifically set forth.

Owner and holders of security interests designate the following persons as the Agent for Notice to receive any and all notices and communications from County during the life of the Contract. Owner will notify County in writing of any change of designated persons or change of address for him.

DESIGNATED AGENT:	George te Velde Jr.	
	Name	
	3301 Ladd Road	
	Address	
	Modesto, CA 95356	(209) 545-1708
	City State Zin	Phone Number

(16) Owner desires to place the following parcels of real property under Contract:

ASSESSORS PARCEL NUMBER	CODE AREA	ACREAGE	SITUS ADDRESS (If none, please provide Legal Description)
003-022-010	098-001	50.19	2101 Costner Road, Modesto

(17) The effective date of this Contract shall be January 1, 2013.

AX.

(18) Uses on the subject property are limited to those specifically described in Chapter 21.20 of the Stanislaus County Code - General Agriculture District (A-2), as effective each year upon renewal of the contract, which is herein incorporated by reference.

CALIFORNIA LAND CONSERV	ATION CONTRACT NO.		Page 2
IN WITNESS WHEREOF, the pa	arties hereto have executed the w	ithin Contract the day	and year first above
OWNER(S) NAME (print or type)	SIGNATURE (all to be notarized)	DATE	SIGNED AT (city)
te Velde Son Jo	oquin County mag	st Propert	ies L.P.
George te	Tele D' Ja	a flet	1 19/10/10
Manager		of Mode	2310, (4
SECURITY HOLDERS:			
OWNER(S) NAME (print or type)	SIGNATURE (all to be notarized)	DATE	SIGNED AT (city)
None			
ATTACHMENTS:			
(1) Legal description of P	arcel covered under contract		
COUNTY: Stanislaus County			
12/11/12		William Ohn	<i>)</i>
Dated		, Board of Supervis	ors SUPFE

CALIFORNIA ALL-PURPOSE ACKNOWLEDGMENT

State of California County of Stanis aus On 10 12 - 2012 before me, Saylo	A V Patel, Notary Public Here Insert Name and Title of the Officer
personally appeared George Teveld	
k N I C	who proved to me on the basis of satisfactory evidence to be the person(s) whose name(s) is/a/e subscribed to the within instrument and acknowledged to me that he/she/they executed the same in his/he/r/their authorized capacity(ies), and that by his/he/r/their signature(s) on the instrument the person(s), or the entity upon behalf of which the person(s) acted, executed the instrument.
Commission # 1965801 Notary Public - California Stanislaus County My Comm Expires Feb 2, 2016	certify under PENALTY OF PERJURY under the laws of the State of California that the foregoing paragraph is true and correct. WITNESS my hand and official seal.
Place Notary Seal Above OPTIC	Signature Signature of Notary Public
Though the information below is not required by law, it n and could prevent fraudulent removal and rea	nay prove valuable to persons relying on the document ttachment of this form to another document.
Description of Attached Document	
Title or Type of Document: Application - Ca	lifornia Leud Conservation Act of 1965 Number of Pages:
Document Date: 10 -12 - 2012	Number of Pages:
Signer(s) Other Than Named Above:	
Capacity(ies) Claimed by Signer(s)	
Signer's Name. Peorge Tevelde, Tx. Individual Corporate Officer — Title(s): Partner — Limited General Attorney in Fact Trustee Guardian or Conservator Other:	Signer's Name: Individual Corporate Officer — Title(s): Partner — Limited General Attorney in Fact Trustee Guardian or Conservator Other:
Signer Is Representing:	Signer Is Representing:

Escrow No.: 11-51120859-REG

Locate No.: CACTI7750-7750-4511-0051120859

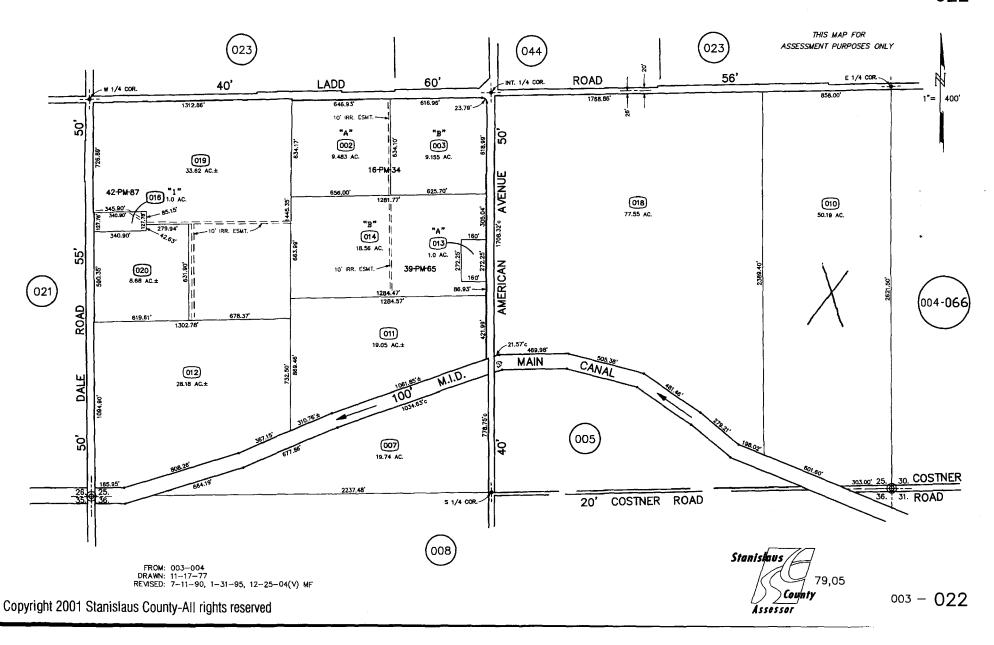
Title No.: 11-51120859-RB

THE LAND REFERRED TO HEREIN BELOW IS SITUATED IN AN UNINCORPORATED AREA, COUNTY OF STANISLAUS, STATE OF CALIFORNIA AND IS DESCRIBED AS FOLLOWS:

All that portion of the Southeast quarter of Section 25, Township 2 South, Range 8 East, Mount Diablo Base and Meridian, as per the Official Plat thereof and particularly described as follows:

BEGINNING at the Northeast corner of the Southeast quarter of Section 25, Township 2 South, Range 8 East, Mount Diablo Base and Meridian; thence Westerly along the quarter Section line 858.00 feet to the East line of the land conveyed by deed from Jasper N. Connor and Helen Connor, his wife, to M. Dienstag, dated April 15, 1912 and recorded June 25, 1912 in Vol. 168 of Deeds, at page 433; thence Southerly 2415.40 to a point on the North side of the main canal of the Modesto Irrigation District, said point being Westerly 851.87 feet from the East line of said Section 25; thence Southeasterly along the North line of said canal 601.60 feet to the South line of said Section 25; thence East along the Section line 303.00 feet to the Southeast corner of said Section 25; thence North along the east line of said Section 25; 2647.52 feet to the Place of Beginning.

APN: 003-022-010



CALIFORNIA LAND CONSERVATION CONTRACT NO. 2013-12

RECORDED AT REQUEST OF STANISLAUS COUNTY BOARD OF SUPERVISORS

WHEN RECORDED RETURN TO STANISLAUS COUNTY PLANNING DEPARTMENT

Stanislaus, County Recorder
Lee Lundrigan Co Recorder Office
DOC- 2012-0113137-00

Acct 402-Counter Customers

LLP/R2/1-6

THIS CALIFORNIA LAND CONSERVATION CONTRACT is made and entered into <u>December 11, 2012</u>, by and between the County of Stanislaus, a political subdivision of the State of California, hereinafter referred to as "County" and the undersigned landowners or the successors thereof, hereinafter referred to as "Owner" as follows:

The recitals and paragraphs 1 through 14, inclusive, of a certain Fictitious California Land Conservation Contract, recorded on February 1, 1979, as Instrument Number 48604, Book 3151, Page 132, in the Office of Recorder of the County of Stanislaus, State of California, are incorporated herein as if specifically set forth.

Owner and holders of security interests designate the following persons as the Agent for Notice to receive any and all notices and communications from County during the life of the Contract. Owner will notify County in writing of any change of designated persons or change of address for him.

DESIGNATED AGENT:

Steven F. Sperry

Name

4131 E. Redwood Road

Address

Ceres, CA 95307

City, State Zip

Phone Number

(16) Owner desires to place the following parcels of real property under Contract:

ASSESSORS PARCEL NUMBER	CODE AREA	ACREAGE	SITUS ADDRESS (If none, please provide Legal Description)
010-084-001	084-008	40.42	Warnerville Road, Oakdale
010-084-002	084-008	53.45	Warnerville Road, Oakdale
010-084-003	084-008	57.3	Warnerville Road, Oakdale
010-084-004	084-008	61.256	Warnerville Road, Oakdale
010-084-005	084-008	47.599	Warnerville Road, Oakdale

(17) The effective date of this Contract shall be January 1, 2013.



⁽¹⁸⁾ Uses on the subject property are limited to those specifically described in Chapter 21.20 of the Stanislaus County Code - General Agriculture District (A-2), as effective each year upon renewal of the contract, which is herein incorporated by reference.

IN WITNESS WHEREOF, the	parties hereto have executed the wi	thin Contract the day and y	ear first above written.
OWNER(S) NAME (print or type)	SIGNATURE (all) be notarized)	DATE	SIGNED AT (city)
Steven F. Sperry	Mus 7 ffun	10-16-201	2 Modestel
Gari L. Sperry	Jari L'Sperry	10 -26 - 20	2 Modestor
SECURITY HOLDERS:			
OWNER(S) NAME (print or type)	SIGNATURE (all to be notarjzed)	DATE	SIGNED AT (city)
Yosemite Land Bank, FLCA	Jan hance Jusst, Branch Me	10-26-12 arages	Modesto, Ot
ATTACHMENTS:			
(1) Legal description of Pa	rcel covered under contract		
COUNTY: Stanislaus County			
12/11/12		Ho	a de
Dated '			, Board of Supervisors m O'Brien



State of California) County of Stanislaus
On
I certify under PENALTY OF PERJURY under the laws of the State of California that the foregoing paragraph is true and correct.
WITNESS my hand and official seal. Signature Rosie A. ALVARES Commission # 1961014 Notary Public - California Stanislaus County My Comm. Expires Nov 19, 2015
State of California) County of Stanislaus)
On 10-26-12 before me, Rosie A. Alvares,, a notary public, personally appeared Stan Chance, who proved to me on the basis of satisfactory evidence to be the person(s) whose name(s) is/are subscribed to the within instrument and acknowledged to me that he/she/they executed the same in his/her/their authorized capacity(ies), and that by his/her/their signature(s) on the instrument the person(s), or the entity upon behalf of which the person(s) acted, executed the instrument.
I certify under PENALTY OF PERJURY under the laws of the State of California that the foregoing paragraph is true and correct.
WITNESS my hand and official seal. ROSIE A. ALYARES Commission # 1961014
Signature Osie a. Alvares Signature Motary Public - California Stanislaus County My Comm. Expires Nov 19, 2015

•

Page 2 of 2

LEGAL DESCRIPTION

Real property situated in the Unincorporated Area in the County of Stanislaus, State of California, more particularly described as follows:

Parcel 1 as shown on that certain Parcel Map filed for record on January 17, 2008, in Book 55 of Parcel Maps, at Page 74, Stanislaus County Records.

(Previously APN: 010-015-058)

(APN: 010-084-001)

Parcel 2 as shown on that certain Parcel Map filed for record on January 17, 2008, in Book 55 of Parcel Maps, at Page 74, Stanislaus County Records.

(Previously APN: 010-015-058)

(APN: 010-084-002)

Parcel 3 as shown on that certain Parcel Map filed for record on January 17, 2008, in Book 55 of Parcel Maps, at Page 74, Stanislaus County Records.

(Previously APN: 010-015-058)

APN: 010-84-003

(Commonly known as: Warnerville N of Road, Oakdale, California)

LEGAL DESCRIPTION

Real property situated in the Unincorporated Area in the County of Stanislaus, State of California, more particularly described as follows:

Parcel 4 as shown on that certain Parcel Map filed for record on January 17, 2008, in Book 55 of Parcel Maps, at Page 74, Stanislaus County Records.

(Previously 010-020-021) APN: 010-084-004

Parcel 5 as shown on that certain Parcel Map filed for record on January 17, 2008, in Book 55 of Parcel Maps, at Page 74, Stanislaus County Records.

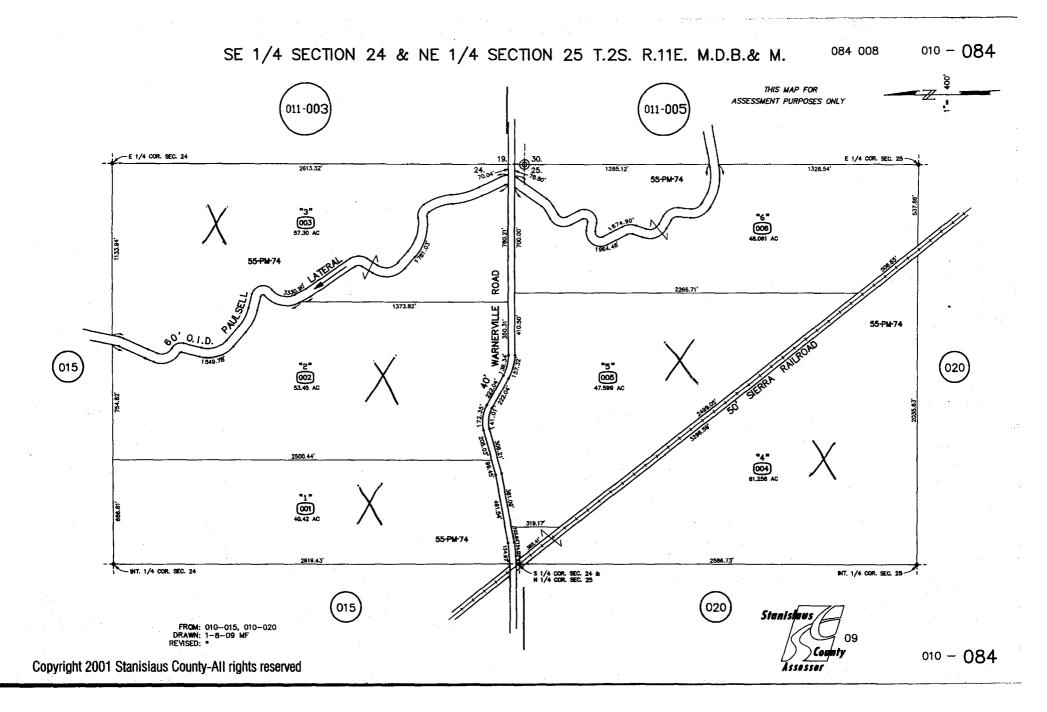
(Previously 010-020-021) APN: 010-084-005

Parcel 6 as shown on that certain Parcel Map filed for record on January 17, 2008, in Book 55 of Parcel Maps, at Page 74, Stanislaus County Records.

(Previously APN: 010-020-021 & 010-020-006)

APN: 010-084-006)

(Commonly known as: 15550 Warnerville Road, Oakdale, California)



RECORDED AT REQUEST OF STANISLAUS COUNTY BOARD OF SUPERVISORS

WHEN RECORDED RETURN TO STANISLAUS COUNTY PLANNING DEPARTMENT

Stanislaus, County Record Lee Lundrigan Co Record DOC - 2012-6	6113138-00
Acct 402-Counter Cu Thursday, DEC 13, Itl Pd \$0.00	2012 08:21:42 Rcpt # 0003309302 LLP/R2/1-6

THIS CALIFORNIA LAND CONSERVATION CONTRACT is made and entered into <u>December 11, 2012</u>, by and between the County of Stanislaus, a political subdivision of the State of California, hereinafter referred to as "County" and the undersigned landowners or the successors thereof, hereinafter referred to as "Owner" as follows:

The recitals and paragraphs 1 through 14, inclusive, of a certain Fictitious California Land Conservation Contract, recorded on February 1, 1979, as Instrument Number 48604, Book 3151, Page 132, in the Office of Recorder of the County of Stanislaus, State of California, are incorporated herein as if specifically set forth.

Owner and holders of security interests designate the following persons as the Agent for Notice to receive any and all notices and communications from County during the life of the Contract. Owner will notify County in writing of any change of designated persons or change of address for him.

DESIGNATED AGENT:

Armelim de Sousa
Name

3030 S. Central Avenue
Address

Turlock, CA 95380 (209) 632-5845
City, State Zip Phone Number

(16) Owner desires to place the following parcels of real property under Contract:

ASSESSORS PARCEL NUMBER	CODE AREA	ACREAGE	SITUS ADDRESS (If none, please provide Legal Description)
058-017-004	079-000	37.27	3013 S. Moffett Road, Turlock
			

- (17) The effective date of this Contract shall be January 1, 2013.
- (18) Uses on the subject property are limited to those specifically described in Chapter 21.20 of the Stanislaus County Coc General Agriculture District (A-2), as effective each year upon renewal of the contract, which is herein incorporate by reference.

IN WITNESS WHEREOF, the pa	arties hereto have executed the w	ithin Contract the day and y	ear first above written.
OWNER(S) NAME (print or type)	SIGNATURE (all to be notarized)	DATE	SIGNED AT (city)
Armelim de Sousa	- Armelin de Co	eura 10/30/12	Turlock
Maria de Sousa	- aprira de Se	Wa 10/30/12	Turlock
SECURITY HOLDERS:			
OWNER(S) NAME (print or type)	SIGNATURE (all to be notarized)	DATE	SIGNED AT (city)
Yosemite Farm Credit,		10/30/12	Turlock
	By: Brian J. Lemons Vice President		
ATTACHMENTS:			
(1) Legal description of Parc	cel covered under contract		
COUNTY: Stanislaus County			
		1 .	_
12/11/m		lille	n Sun
Dated			Board of Supervisors O'Brien
		WIIIIdi	1 O DITEIL

I:\PLANNING.FRM\Applications\WordPerfect Forms\williamson act application packet.wpd



County of Stanislaus)			
On October 30, 2012 befor			, a notary public,
me on the basis of satisfactory evidence to be the pand acknowledged to me that he/she/they execute his/her/their signature(s) on the instrument the percentage of the pand acknowledged to me that he/she/they executed his/her/their signature(s) on the instrument the percentage of th	person(s) whose named the same in his/	me(s) is/are subscribed to the //her/their authorized capacity	(ies), and that by
I certify under PENALTY OF PERJURY under the true and correct.	he laws of the State	e of California that the forego	oing paragraph is
WITNESS my hand and official seal. Signature	(Seal)	PENNY WARD Commission # 195 Notary Public - Calif Stanislaus Count My Comm. Expires Dec	iornia 💈 ty 🙎
State of California) County of Stanislaus)			
On October 30, 2012 befor personally appeared *Maria de Sousa* me on the basis of satisfactory evidence to be the pand acknowledged to me that he/she/they execute his/her/their signature(s) on the instrument the perexecuted the instrument.	person(s) whose named the same in-his/	me(s) is/ are subscribed to the holds her/their authorized capacity	within instrument (ies), and that by
I certify under PENALTY OF PERJURY under the true and correct.	ne laws of the State	e of California that the forego	oing paragraph is
WITNESS my hand and official seal. Signature Enny ((Seal)	PENNY WARD Commission # 1959455 Notary Public - Californic Stanislaus County My Comm. Expires Dec 3, 2	
State of California) County of Stanislaus)			
On October 30, 2012 befor personally appeared *Brian J. Lemons* me on the basis of satisfactory evidence to be the pand acknowledged to me that he/she/they execute his/her/their signature(s) on the instrument the perexecuted the instrument.	ed the same in his/-	me(s) is/are-subscribed to the har/their authorized capacity	(ies), and that by
I certify under PENALTY OF PERJURY under the true and correct.	he laws of the State	e of California that the foreg	oing paragraph is
WITNESS my hand and official seal.	•	•	
Signature Kenny World ((Seal)	PENNY WARD Commission # 195 Notary Public - Calif Stanislaus Count My Comm. Expires Dec	9455 E fornia E tv A

ATTACHMENT 1

RECORDING REQUESTED BY

First American Title Company

AND WHEN RECORDED MAIL DOCUMENT AND TAX STATEMENT TO:

Armelim F. De Sousa and Maria Madalena De Sousa 3030 South Central Avenue Turlock, CA 95380

Stanislaus, County Recorder Lee Lundrigan Co Recorder Office DOC-2008-0134399-00 Acct 503-First American Title Co
Wednesday, DEC 24, 2008 08:00:00 Ttl Pd Nbr-0002652187 OCE/R1/1-2

Space Above This Line for Recorder's Use Only

see attached RIT code Sec. 11937-11933

A.P.N.: 058-017-004-000

File No.: 5007-3156715 (CK)

GRANT DEED

The Undersigned Grantor(s) Declare(s): DOCUMENTARY TRANSFER TAX \$ ** ; CITY TRANSFER TAX \$; SURVEY MONUMENT FEE \$10.00

| x | 1 computed on the consideration or full value of property conveyed, OR

omputed on the consideration or full value less value of liens and/or encumbrances remaining at time of sale,

[x] unincorporated area; [] City of **Turlock**, and

FOR A VALUABLE CONSIDERATION, receipt of which is hereby acknowledged, **Richard Elwood Swanson**, **also known as Richard E. Swanson and Andrea B. Swanson**, **husband and wife**, **as community property**

hereby GRANTS to **Armelim F. De Sousa and Maria Madalena De Sousa, husband and wife as community property**

the following described property in the unincorporated area of **Turlock**, County of **Stanislaus**, State of **California**:

THE SOUTHEAST QUARTER OF THE SOUTHWEST QUARTER OF SECTION 26, TOWNSHIP 5 SOUTH, RANGE 9 EAST, M.D.B. & M.

EXCEPTING THEREFROM THE SOUTH 80 FEET AS CONVEYED BY LEE MUSTOE, TO TURLOCK IRRIGATION DISTRICT, BY DEED DATED JULY 6, 1937 AND RECORDED JULY 9, 1937 IN VOLUME 623, OFFICIAL RECORDS, PAGE 448, AS INSTRUMENT NO. 7701.

3/

Mail Tax Statements To: SAME AS ABOVE

W 1/2 SECTION 26 T.5S. R.9E. M.D.B. & M.

079 000

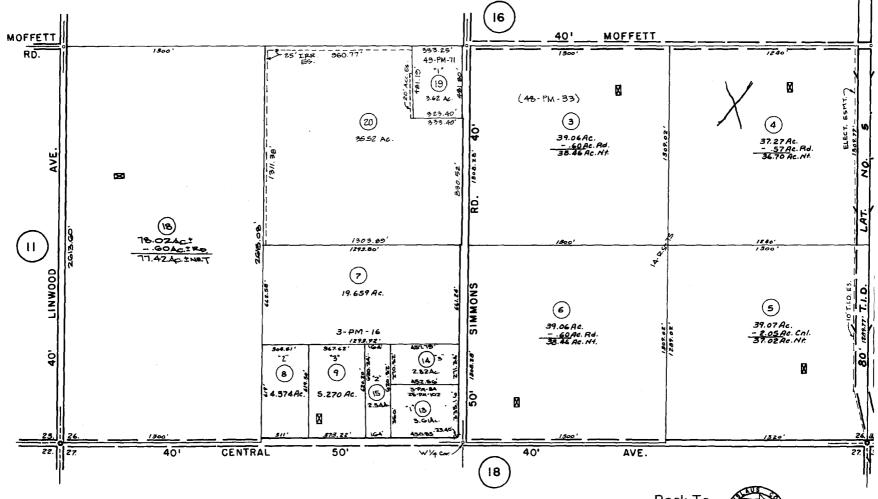
58

THIS MAP FOR ASSESSMENT PURPOSES ONLY

Copyright 2001 Stanislaus County.
All rights reserved

THIS MAP FOR ASSESSMENT PURPOSES ONLY

400.



 Back To Book Index

68,86,00